


Infrastruct CS Ltd 26a High Street Eynsham Oxon OX29 4HB Tel: 01865 880909 Email: info@infrastructcs.co.uk Web: www.infrastructcs.co.uk



Flood Risk Assessment & Drainage Strategy

Site reference

The Red Lion Wendlebury Bicester, Oxon OX25 2PW

Client

The Red Lion

Report Ref - 14-1570.07.01

Revision	Compiled by	Checked by	Approved by	Issue date
-	R J White BSc Hons Design Engineer	D. JEFFERY I.Eng FIHE	T. S. TROTMAN M.Eng (Hons) C.Eng CWEM MCIWEM FIHE	Aug 2014

This document has been prepared solely as a Flood Risk Assessment for The Red Lion, Wendlebury. No responsibility or liability will be accepted for any use that is made of this document other than by the Client for the purpose it was written. The conclusions resulting from this study and contained within this report are not necessarily indicative of future conditions or operating practices at or adjacent to the site. No person other than the client may copy use or rely on the contents of this document without prior permission. Some of the information presented within this report is based on third party information which is believed to be correct; no liability will be accepted for any discrepancies in accuracy, mistakes or omissions in such information. The report also assesses the flood risk in relation to the requirements of the Environment Agency and as such assesses the site for a specific flood event and not all flood events.



Table of Contents

Contents

1.0 SUMMARY & RECOMMENDATIONS	4
2.0 Level Of FRA Required	6
3.0 Introduction	7
3.1 Commission	7
3.2 GUIDANCE	7
3.3 AIMS AND OBJECTIVES	7
4.0 SITE DETAILS	8
4.1 LOCATION	8
4.2 Proposed development	8
4.3 Grid reference	8
4.4 Topography and site description	8
4.5 Existing Surface Water Drainage description	8
5.6 Local rivers and water courses	9
5.7 Existing Foul Drainage description.	
5.8 Vulnerability classification	
5.0 FLOOD RISK POLICY	10
5.1 Environment Agency Flood Map - Fluvial Flooding	
5.2 Environment Agency Flood Map — Flood levels	10
5.3 Environment Agency Flood Map – Surface water flooding	
5.5 National Planning Policy Framework -NPPF	
5.6 Flood zone definition	
5.7 Other Flooding Mechanisms	
5.8 National Planning Policy Framework: Flood zones definition (table 1 of NPPF)	
5.9 NPPF - FLOOD RISK COMPATIBILITY CLASSIFICATION	
5.10 FLOOD RISK VULNERABILITY AND FLOOD ZONE COMPATIBILITY TABLE	
5.11 Strategic Flood Risk Assessment	
6.0 FLOOD RISK TO THE DEVELOPMENT	
6.1 FLOODING FROM FLUVIAL SOURCES	
6.2 FLOODING FROM OVERLAND FLOW TO THE SITE	
6.3 FLOODING FROM RISING GROUNDWATER	
6.4 FLOODING FROM THE LOCAL SEWERAGE NETWORK	
6.5 FLOODING FROM RESERVOIRS, CANALS AND OTHER ARTIFICIAL SOURCES	
7.0 RECOMMENDATIONS AND CONCLUSION	
7.1 FINISHED FLOOD LEVELS	
7.2 FLOOD RESISTANT MEASURES	
REFERENCES & BIBLIOGRAPHY	
APPENDIX A – PROPOSED DEVELOPMENT	
APPENDIX B – TOPOGRAPHIC SURVEY	21



APPENDIX C – BOREHOLE LOGS FROM NO 15 RECTORY CLOSE WEND	LEBURY22
APPENDIX D - ENVIRONMENT AGENCY FLOOD DATA	24
APPENDIX E - HISTORIC FLOOD LEVELS DWH	25
APPENDIX F – PHOTOS	26



1.0 Summary & Recommendations

This FRA is to support the proposed development of the existing pub and grounds and finds the following –

SOURCE OF FLOODING	RISK
Fluvial Flooding	Low – The EA flood maps and levels for the development site show the majority of the site (98%+) is Flood Zone 1 which is defined in NPPF as comprising land at low risk of flooding. There is a small area immediately adjacent to the road that is flood zone 2. There are no habitable dwellings proposed in this area
Overland Flow to the Site	Low – To the west is the Wendlebury Road and associated un-named watercourse, both of which are lower than the site. To the north and south are residential developments which by its nature will not generate 'sheet' overland flows. To the east is are Alchester Stables, whilst these are slightly higher than the site, any flows generated are anticipated to be low and will be arrested by the permeable paving before reaching any dwellings.
Rising Groundwater	Low – A ground investigation has not been undertaken for this site, however, a bore hole taken at 15 Wendlebury Road indicated no ground water seepage over a 24 hour test period.
The Local Sewerage Network	Low – The sewerage network is owned and maintained by Thames Water. The risk of flooding by surcharging is considered low. Locally the surface water appears to drain to the un-named watercourse opposite, as this is lower than the site it is not considered a risk.
Reservoirs, Canals And Other Artificial Sources	Low – No artificial sources that present a risk to the site.



1) Nature Of Development

The proposed development (Appendix A) consists of proposed extensions to the existing public house building, and new accommodation building within the existing gardens.

2) Proposed surface water drainage

The implementation of suitable SUDS sustainable drainage techniques and mitigation measures, will address any potential risks associated with surface water runoff generated from the development. These will be controlled and managed to a safe and suitable level to ensure downstream areas are not affected by flooding. Roof runoff and private hardstanding will be discharged into cellular soakaways or permeable paving. Drainage designed to accommodate the peak storm event for a 1 in 30 year storm.

The property owners should be issued with a maintenance manual that details the type and frequency of maintenance required for the sustainable techniques utilised.

3) Hardstanding drainage

The car park/hardstanding area will be constructed using permeable paving sized to accommodate the highway authority design requirements of a 1 in 30 year storm.

4) Proposed foul drainage

Foul drainage from the site will discharge via the existing connection from the public house.

5) Floor levels

The development site levels and floor levels are to be set 300mm above the 2001 flood level of 62.706mAOD. At a minimum of 63.006mAOD

6) Exceedance

In the event of design storm exceedance the levels are designed to direct flows to the proposed highway and into the un-names watercourse to the west of the development site.



2.0 Level Of FRA Required

FRA LEVEL	Description of Report Content	
Level 1 Screening study	The level 1 FRA is intended to identify any flooding or surface water management issues related to the development site that may require further investigation, the study should be based on readily available existing information including: • SFRA • Environment Agency Flood Maps • Standing advice	
	The level of the FRA will determine the need for a Level 2 or 3 FRA	
Level 2 Screening study	Where the level 1 FRA indicates that the site may lie in an area of risk of flooding or may increase flood risk elsewhere due to runoff, a Level 2 FRA should be carried out. This report will confirm sources of flooding which may affect the site and should include the following:	
	 Appraisal of the flood risk posed to the site, the potential impact of the development on flood risk on and off the site. An appraisal of the scope of possible measures to reduce the flood risk to acceptable levels. 	
	This level may identify that sufficient quantitive information is already available to complete a FRA appropriate to the scale and nature of the development.	
Level 3	Undertaken if the level 2 FRA concludes that further quantitive analysis is required in order to assess flood risk issues related to the	
Detailed study	development site.	
310019	This level to include:	
	 Quantitive appraisal of the flood risk to the development Quantitive appraisal of the potential impact of development on the site under investigation on flood risk on and off the site. Quantitive demonstration of the effectiveness of any proposed mitigation measures. 	



3.0 Introduction

3.1 Commission

The Red Lion have commissioned Infrastruct CS Ltd to prepare a Flood Risk Assessment (FRA) to support the proposed extensions to the existing building, and new accommodation building.

3.2 Guidance

This flood risk assessment has been compiled in accordance with the recommendations of the National Planning Policy Framework (NPPF).

3.3 Aims and Objectives

The purpose of this flood risk assessment is to assess the potential for flood risk caused as a result of, and to the proposed development. It will identify the flood risk zone, potential sources of flood risk, consider the proposed drainage and will be used to support the proposed planning application.



4.0 Site Details

4.1 Location

The development site is situated on arable land situated in the centre of the Oxfordshire village of Wendlebury. The site accessed is from the Barrets Row/Wendlebury Road.

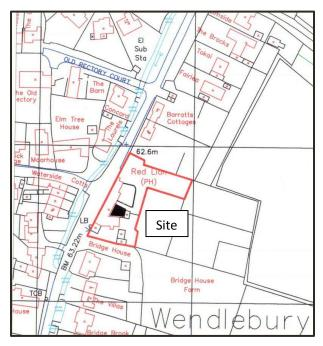


Fig 4.1 – Site Location Plan – reproduced under licence WL 1005534

4.2 Proposed development

The proposed development (Appendix A) is for the proposed extensions to the existing building, and new accommodation building.

4.3 Grid reference

The approximate ordnance survey national grid reference for the site is 456164E,219672N.

4.4 Topography and site description

A topographic survey (Appendix B) was undertaken in August 2014. The site is an existing pub and associated car park.

The development site is accessed off the Barrets Row/Wendlebury Road to the east of the development site.

The topography of the site is relatively flat with an overall fall of **2.83**m from the east to the west giving an approximate gradient of 1 in 20. To the west is an unnames *un-named watercourse*. To the east is the farm land and to the north and south are residential properties and associated gardens.

4.5 Existing Surface Water Drainage description

There appears to be no formal drainage for the existing development, with roof drainage discharging directly to the road and parking before discharging into the un-named water course fronting the properties.



5.6 Local rivers and water courses

Immediately to the west and at a lower level is an un-named water course. The difference in levels between the pub floor level and the river bed is just over 1.0m

5.7 Existing Foul Drainage description

The proposed extensions to the existing building, and new accommodation building are to utilise the existing foul water connections.

5.8 Vulnerability classification

The vulnerability classification is 'more vulnerable'. See Section 6.10 for vulnerability descriptions.



5.0 Flood Risk Policy

5.1 Environment Agency Flood Map - Fluvial Flooding

The Environment Agency Flood Zone maps and product 4 flood level information (appendix D) show the majority of the site (approx 98%) to be flood zone 1. There is a small area adjacent to the entrance that is flood zone 2.

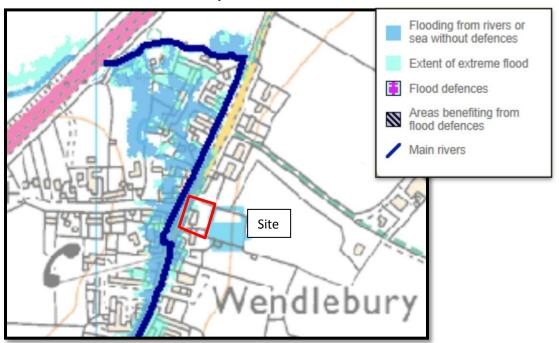


Fig 5.1 Environment Agency Flood Zone Map

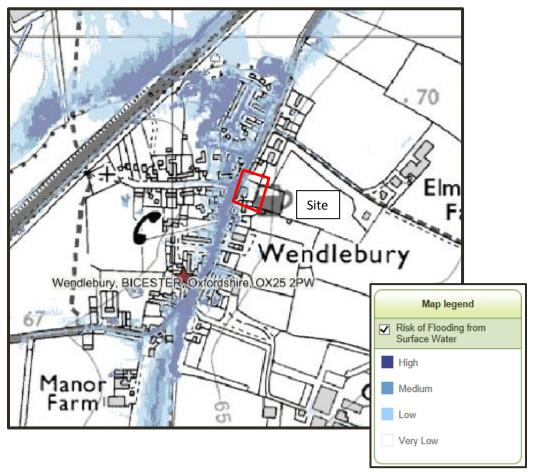
5.2 Environment Agency Flood Map – Flood levels

Product 4 flood level information was requested from the Environment Agency. However this has not been modelled by them and accurate flood level information is not available. The Environment Agency has provided plans showing the 2008 flood event, Basic flood map and a Risk of surface water flooding map (appendix D) and inspection of the records when compared to the topographic survey gives and approximate flood level of 63.00mAOD. A review of the flood maps indicates roughly 95% of the site to be above the 1 in 100 year plus climate change allowance flood level of 63.00mAOD. No habitable development is shown in the flood zone 2 area. It should be noted that a minor part of the area shown for the kitchen extension is below the 63.00m level, however this is not linked to the fluvial flood map.



5.3 Environment Agency Flood Map – Surface water flooding

The Environment Agency surface water flooding map reproduced below shows localised flooding associated with the un-named watercourse and some localized flooding in Barrets Row/Wendlebury Road. There is some limited low level flooding in the entrance to the site which is an existing issue, which unfortunately cannot be remedied, due to the levels of the adjacent road.



5.5 National Planning Policy Framework - NPPF

The National Planning Policy Framework Development and Flood Risk however the accompanying practice guide gives guidance for development with respect to flooding. A sequential approach is adopted in order to encourage development away from areas that may or are susceptible to flooding. In doing so it categorises flood zones in the context of their probability of flooding.



5.6 Flood zone definition

National Planning Policy Framework Definition of Flood Zones

Flood	Fluvial	Tidal	Probability of flooding
1	< 1 in 1000 year (<0.1 %)	<1 in 1000 year (<0.1 %)	Low probability
2	Between < 1 in 1000 year (<0.1 %) and 1 in 100 year 1%	Between <1 in 1000 year (<0.1 %) and 1 in 200 year 0.5%	Medium Probability
3a	> 1 in 100 year 1% (>1.0%)	> 1 in 200 year (>0.5%)	High probability
3b	Either > 1 in 20 (5%) or as agreed between the EA and the LPA	Either > 1 in 20 (5%) or as agreed between the EA and the LPA	Functional flood plain

5.7 Other Flooding Mechanisms

In addition to the potential for assessing flooding from fluvial and tidal sources NPPF also requires that consideration is given to other mechanisms for flooding -

- Flooding from land intense rainfall, often in short duration, that is unable
 to soak into the ground or enter drainage systems, can run rapidly off land
 and result in local flooding.
- Flooding from groundwater occurs when water levels in the ground rise above the surface elevations.
- Flooding from sewers In urban areas, rainwater is frequently drained into surface water sewers or sewers containing both surface and waste water sewers known as combined sewers. Flooding can result causing surcharging when the sewer is overwhelmed by heavy rainfall
- Flooding from reservoirs, canals and other artificial sources Non-natural or artificial sources of flooding can result from sources such as reservoirs, canals lakes etc., where water is held above natural ground levels.



5.8 National Planning Policy Framework: Flood zones definition (table 1 of NPPF)

(Note: These Flood Zones refer to the probability of river and sea flooding, ignoring the presence of defenses)

Zone 1 - Low Probability

Definition

This zone comprises land assessed as having a less than 1 in 1000 annual probability of river or sea flooding in any year (<0.1%).

Appropriate uses

All uses of land are appropriate in this zone.

FRA requirements

For development proposals on sites comprising one hectare or above the vulnerability to flooding from other sources as well as from river and sea flooding, and the potential to increase flood risk elsewhere through the addition of hard surfaces and the effect of the development on surface water run-off, should be incorporated in a FRA. This need only be brief unless the factors above or other local considerations require particular attention. See Annex E for minimum requirements.

Policy aims

In this zone, developers and local authorities should seek opportunities to reduce the overall level of flood risk in the area and beyond through the layout and form of the development, and the appropriate application of sustainable drainage techniques

Zone 2 - Medium Probability

Definition

This zone comprises land assessed as having between a 1 in 100 and 1 in 1000 annual probability of river flooding (1% - 0.1%) or between a 1 in 200 and 1 in 1000 annual probability of sea flooding (0.5% - 0.1%) in any year.

Appropriate uses

Essential infrastructure and the water-compatible, less vulnerable and more vulnerable uses of land and essential infrastructure in (Table 2 NPPF) are appropriate in this zone. Subject to the Sequential Test being applied, the highly vulnerable uses in Table 2 are only appropriate in this zone if the Exception Test is passed.

FRA requirements

All development proposals in this zone should be accompanied by a FRA.

Policy aims

In this zone, developers and local authorities should seek opportunities to reduce the overall level of flood risk in the area through the layout and form of the development, and the appropriate application of sustainable drainage techniques.

Zone 3a - High Probability

Definition

This zone comprises land assessed as having a 1 in 100 or greater annual probability of river flooding (>1%) or a 1 in 200 or greater annual probability of flooding from the sea (>0.5%) in any year.

Appropriate uses

The water-compatible and less vulnerable uses of land in (Table.2 NPPF) are appropriate in this zone. The highly vulnerable uses should not be permitted in this zone.

The more vulnerable uses and essential infrastructure permitted in this zone if the Exception Test is passed. Essential infrastructure permitted in this zone should be designed and constructed to remain operational and safe for users in time of flood.

FRA requirements

All development proposals in this zone should be accompanied by a FRA.

Policy aims

In this zone, developers and local authorities should seek opportunities to: reduce the overall level of flood risk in the area through the layout and form of the development and the appropriate application of sustainable drainage techniques; and relocate existing development to land with a lower probability of flooding.



Zone 3b - The Functional Floodplain

Definition

This zone comprises land where water has to flow or be stored in times of flood. Local planning authorities should identify in their SFRAs areas of functional floodplain and its boundaries accordingly, in agreement with the Environment Agency. The identification of functional floodplain should take account of local circumstances and not be defined solely on rigid probability parameters. But land which would flood with an annual probability of 1 in 20 (5%) or greater in any year, or is designed to flood in an extreme (0.1%) flood, should provide a starting point for consideration and discussions to identify the functional floodplain.

Appropriate uses

Only the water-compatible uses and the essential infrastructure listed in Table D.2 that has to be there should be permitted in this zone. It should be designed and constructed to:

- remain operational and safe for users in times of flood;
- result in no net loss of floodplain storage;
- not impede water flows; and
- not increase flood risk elsewhere.

Essential infrastructure in this zone should pass the Exception Test.

FRA requirements

All development proposals in this zone should be accompanied by a FRA.

Policy aims

In this zone, developers and local authorities should seek opportunities to: reduce the overall level of flood risk in the area through the layout and form of the development and the appropriate application of sustainable drainage techniques; and relocate existing development to land with a lower probability of flooding.

5.9 NPPF - Flood Risk Compatibility Classification

Essential Infrastructure

- Essential transport infrastructure (including mass evacuation routes) which has to cross the
 area at risk.
- Essential utility infrastructure which has to be located in a flood risk area for operational reasons, including electricity generating power stations and grid and primary substations; and water treatment works that need to remain operational in times of flood.
- Wind turbines.

Highly Vulnerable

- Police stations, Ambulance stations and Fire stations and Command Centre's and telecommunications installations required to be operational during flooding.
- Emergency dispersal points.
- Basement dwellings.
- Caravans, mobile homes and park homes intended for permanent residential use.
- Installations requiring hazardous substances consent. (Where there is a demonstrable need to locate such installations for bulk storage of materials with port or other similar facilities, or such installations with energy infrastructure or carbon capture and storage installations, that require coastal or water-side locations, or need to be located in other high flood risk areas, in these instances the facilities should be classified as 'Essential Infrastructure').

More Vulnerable

- Hospitals.
- Residential institutions such as residential care homes, children's homes, social services homes, prisons and hostels.
- Buildings used for: dwelling houses; student halls of residence; drinking establishments; nightclubs; and hotels.
- Non-residential uses for health services, nurseries and educational establishments.
- Landfill and sites used for waste management facilities for hazardous waste.
- Sites used for holiday or short-let caravans and camping, subject to a specific warning and evacuation plan.

Less Vulnerable

 Police, ambulance and fire stations which are not required to be operational during flooding.



- Buildings used for: shops; financial, professional and other services; restaurants and cafes; hot food takeaways; offices; general industry; storage and distribution; non-residential institutions not included in 'more vulnerable'; and assembly and leisure.
- Land and buildings used for agriculture and forestry.
- Waste treatment (except landfill and hazardous waste facilities).
- Minerals working and processing (except for sand and gravel working).
- Water treatment works which do **not** need to remain operational during times of flood.
- Sewage treatment works (if adequate measures to control pollution and manage sewage during flooding events are in place).

Water-compatible Development

- Flood control infrastructure.
- Water transmission infrastructure and pumping stations.
- Sewage transmission infrastructure and pumping stations.
- Sand and gravel workings.
- Docks, marinas and wharves.
- Navigation facilities.
- MOD defense installations.
- Ship building, repairing and dismantling, dockside fish processing and refrigeration and compatible activities requiring a waterside location.
- Water-based recreation (excluding sleeping accommodation).
- Lifeguard and coastguard stations.
- Amenity open space, nature conservation and biodiversity, outdoor sports and recreation and essential facilities such as changing rooms.
- Essential ancillary sleeping or residential accommodation for staff required by uses in this category, subject to a specific warning and evacuation plan.

5.10 Flood Risk Vulnerability And Flood Zone Compatibility Table

Vulnerability classification flood zone	Essential infrastructure	Water compatible	Highly vulnerable	More vulnerable	Less vulnerable
1	٧	٧	V	V	٧
2	٧	٧	Exception test required	٧	٧
3a	Exception test required	٧	х	Exception test required	٧
3b	Exception test required	٧	х	х	х

[√] Development is appropriate x development is not appropriate

5.11 Strategic Flood Risk Assessment

Reference has been made to the Warwickshire Strategic Flood Risk Assessment undertaken by URS Infrastructure & Environment UK Ltd (Sept 2013). The FRA does not show the site to be at risk. However it does note that for sites in wendlebury



"There is generally limited scope for acceptable flood compensation schemes in the village. Located on low lying impervious ground, there may be limited land drainage and a presumption against the use of soak aways unless there is justification through robust design."



6.0 Flood Risk To The Development

6.1 Flooding From Fluvial Sources

The EA flood maps and levels for the development site show the majority of the site (95%+) is Flood Zone 1 which is defined in NPPF as comprising land at low risk of flooding. There is a small area to the entrance which is flood zone 2. There is also a small area shown to be below the estimated 1 in 100 year level adjacent to the new kitchens.

It is therefore the consideration of this FRA that the site is not at risk from fluvial flooding.

6.2 Flooding From Overland Flow To The Site

To the west is the Wendlebury Road and associated un-named watercourse, both of which are lower than the site. To the north and south are residential developments which by its nature will not generate 'sheet' overland flows. To the east is are Alchester Stables, whilst these are slightly higher than the site, any flows generated are anticipated to be low and will be arrested by the permeable paving before reaching any dwellings.

It is therefore the consideration of this FRA that the site has at low risk of flooding from overland flows.

6.3 Flooding From Rising Groundwater

A ground investigation has not been undertaken for this site, however, a bore hole taken locally, at 15 Wendlebury Road, indicated no ground water seepage over a 24 hour test period. (See appendix C). Other anecdotal evidence indicates a ground water level of approximately 2.5m below ground level.

It is therefore the consideration of this FRA that the site has a low risk of flooding from rising groundwater levels.

6.4 Flooding From The Local Sewerage Network

The sewerage network is owned and maintained by Thames Water. The risk of flooding by surcharging is considered low.

Locally the surface water appears to drain to the un-named watercourse opposite, as this is lower than the site it is not considered a risk.

It is therefore the consideration of this FRA that the site has a low risk of flooding by surcharging of the local sewer network.

6.5 Flooding From Reservoirs, Canals and Other Artificial Sources

Review of location plans for the development site show there to be no signs of manmade water sources within the immediate vicinity that would present a potential source of flooding.

It is therefore the consideration of this FRA that the site has a low risk of flooding by reservoirs, canals or other artificial sources.



7.0 Recommendations and Conclusion

In line with the recommendations of the National Planning Policy Framework, the development site lies within land classified as flood zone 2 and 3, which is considered appropriate for a development subject to the requirements of the exception test being passed. This report has assessed all the possible means of flooding to and from the development site and demonstrated that all of the requirements of the exception test can be met.

As such this report concludes that the site is suitable for development in line with the current architectural proposals.

7.1 Finished Flood Levels

The finished floor levels for the proposed extension must be set to ensure the property is located above the 1 in 100yr flood level to reduce the likelihood of flood water damaging the property. The Whilst the was no product 4 information available, The EA did provide some flood maps for the area and a previous development locally provided flood levels for the 2001 flood (Appendix E). The latter provides a flood level of 62.706m and in line with EA recommendations the minimum flood level should be set 300mm above this. As such a minimum finished floor level for the development site should be 63.006mAOD.

7.2 Flood Resistant measures

As part of the works associated with the new dwellings it is the recommendation of the report that consideration should be given to flood resistant measures. These are mechanisms which can be implemented by the occupier to provide additional defenses against flood water ingress. Systems such as flood barriers to external door openings can prove an effective measure but must be used in conjunction with suitable ground floor construction techniques to prevent water entering the dwelling from the under floor void. As these works are associated with the construction of the residential dwelling it would be advisable to site sockets and fuse boxes away from floor level. More information and recommendations can be gained from the CIRIA document 'Improving the flood performance of new buildings'.

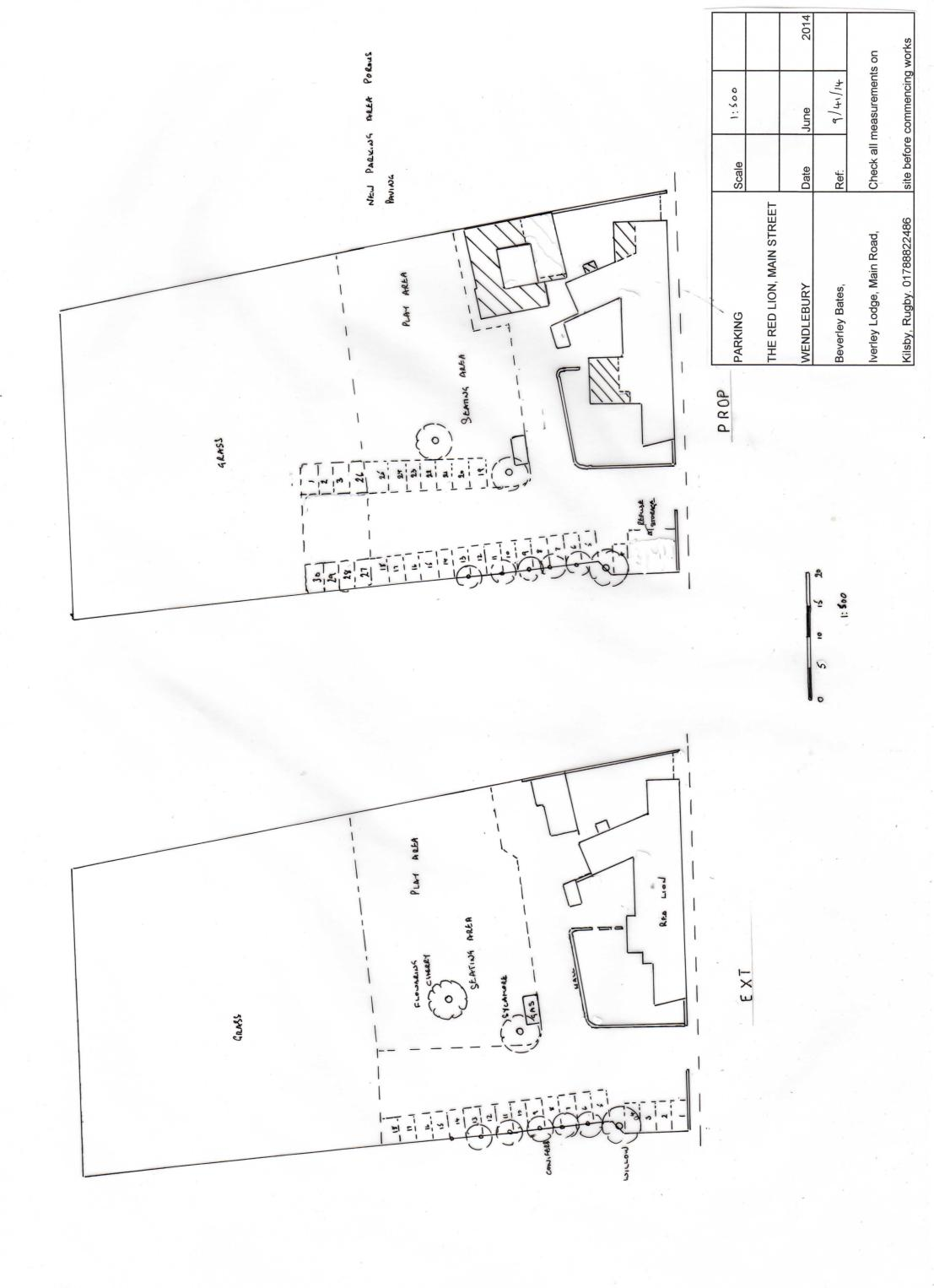


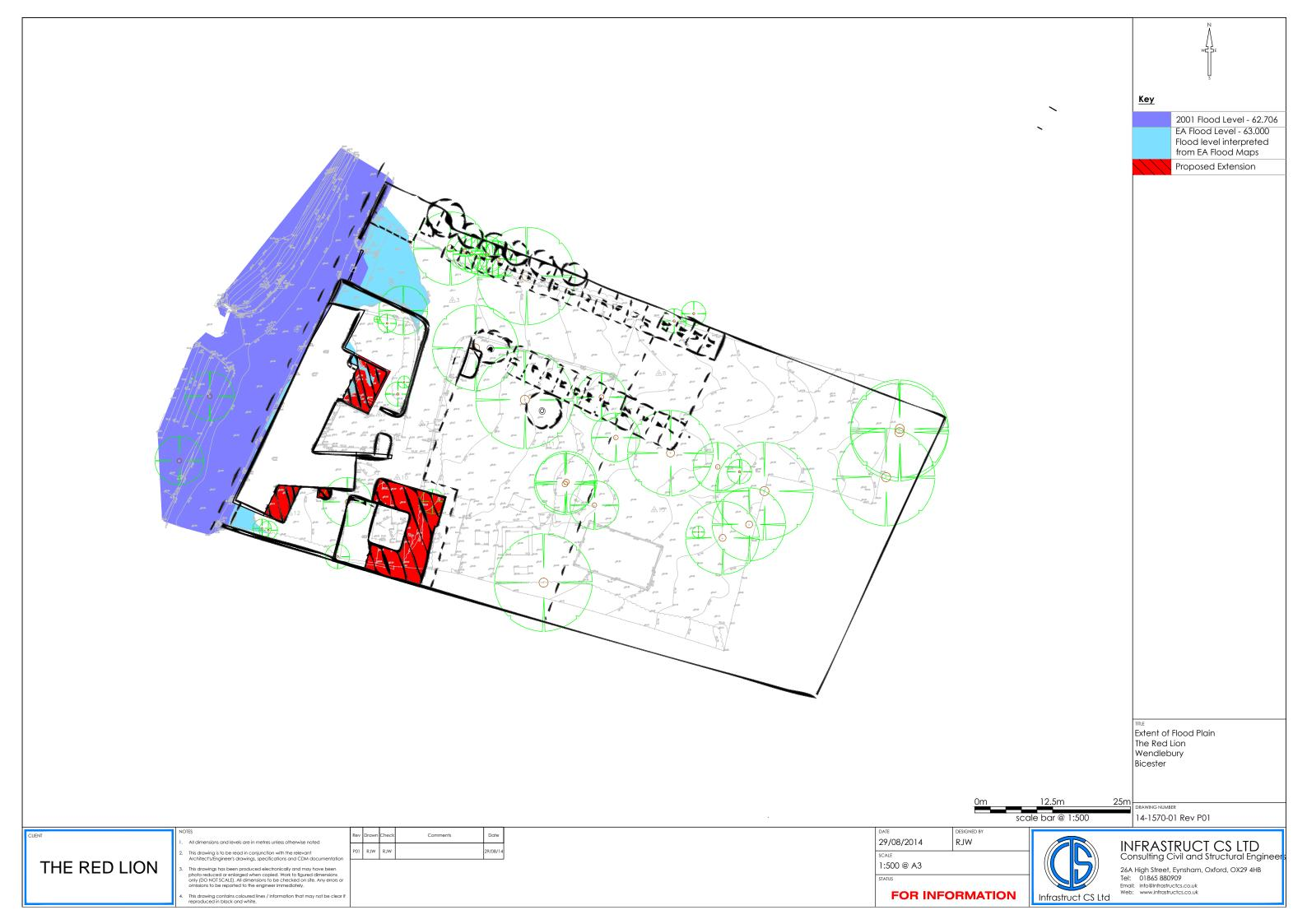
References & Bibliography

- National Planning Policy Framework (this replaces Planning Policy Statement 25: Development and Flood Risk Practice Guide).
- Code For Sustainable Homes Department of Communities and Local Government. Revised February 2012.
- Environment Agency indicative flood maps http://maps.environment-agency gov.uk
- Environment Agency indicative ground water source protection zone maps http://maps.environment- agency gov.uk
- Environment Agency indicative Aquifer designation maps http://maps.environment- agency gov.uk
- CIRIA 2007, The Sustainable drainage Systems (SUDS) Manual C697
- Sewers for adoption 6th Edition and interim guidance prior to the introduction of sewers for adoption 7th edition WRC
- Strategic Flood Risk Assessment for Oxfordshire Preliminary Flood Risk Assessment (PFRA).



Appendix A - Proposed development







Appendix B – Topographic Survey





Appendix C – Borehole Logs from No 15 RECTORY CLOSE WENDLEBURY

British Geologica	I Survey	British Geological Survey	British Geolog	jical Survey
		TRIAL P	IT ONE	
	Depth -m		Strata Description	
	British Geological Survey	British	Geological Survey	British Geological Survey
			MADE GROUND	
	Ground level	- 0.34	Soft, brown, occasionally	
			sandy, silty, occasional	
British Geologica	I Survey	British Geological Survey	gravelly, calcareous CLA	ical Survey
			included clasts of yellow	
			chert and sub-angular, c	
			oolitic limestone up to	1 cm
			in diameter.	
			Occasional traces of black	
	British Geological Survey		Geocarbonaceous material.	British Geological Survey
			Traces of red brick and	wnite
			plastic.	
	0.34	- 0.61	Soft, brown sandy, rarely	y gravelly,
itish Geologica		British Geological Survey	calcareous CLAY with inc	
		onas, occognation,	fragments of glass and o	
			limestone up to 2 cm in	diameter.
			Occasional traces of black	ck
			carbonaceous material.	
	British Geo Q ija 6 1 urvey	- 0.78 British	GeoSoftunto firm, yellow/bro	wn, ereamygical Surve
			yellow sandy, gravelly,	calcareous
			CLAY with included fragme	ents of
			creamy white limestone u	p to
			4 cm in diameter and sub	rounded
ritish Geologica	I Survey	British Geological Survey	flints up to 1 cm in diam	jical Survey
			Occasional included bone	fragments,
			red brick and metal nail:	s and
			hinges.	
	British Geological Survey	British	Geological Survey .	British Geological Surve
	Date .	TOLAL	NIT LOC	Report No
	August, 1986		PIT LOG	S.748



British Geological Survey		Data Landa de la companya de la comp		la Caralaniani Common
.		British Geological Survey		h Geological Survey
		TRIAL	PIT ONE	
		2	-	
- Peril	tish Geological Survey	- 2	Geological Survey	British Geological Survey
DIII	ish deological survey		seological survey	• British Geological Survey
	0.78	- 0.86	Soft, black/brown, c	arbonaceous
			CLAY with included f	ragments of
			bituminous coal and	creamy/white
itish Geological Survey		British Geological Survey	limestone, occasiona	1 inclusions of
			red brick, nails and	
,			tile.	
	0.86	- 1 15	OXFORD CLAY	
	0.86	- 1.15	Soft to firm, orange sandy, calcareous CL	•
Brit	tish Geological Survey		sandy, calcareous CL	
	an occording and		creamy brown limesto	_
			2 cm in diameter.	
			Occasional traces of	black
			carbonaceous materia	l and flints.
ritish Geological Survey		British Geological Survey	Britis	h Geological Survey
	Remarks.			
		excavated by hand	on 18.08.1986.	
Briti	1. Trial pit	-	on 18.08.1986.	British Geological Survey
Briti	1. Trial pit	dimensions 0.60ms	હ્યાં∗ુ35 ક્ષપ્ર∗ા1.15m deep.	
Briti	1. Trial pit	dimensions 0.60 ax		
Britt	 Trial pit Trial pit No grounds twenty for 	dimensions 0.60 waxwater seepage evident hours.	1.35 x 1.15m deep.	
	 Trial pit Trial pit No grounds twenty for 	dimensions 0.60 ax	3.1.35 $3.1.15$ m deep. ent after standing ope es - kN/m ²	
	 Trial pit Trial pit No grounds twenty for 	dimensions 0.60 x	ent after standing ope $es - kN/m^2$	n for
Britt itish Geological Survey	 Trial pit No grounds twenty for In situ si 	dimensions 0.60msx water seepage evide our hours. mear strength value Entish Geological Survey	ent after standing ope $es - kN/m^2$	n for h Geological Survey
	 Trial pit No grounds twenty for In situ sh Depth -m 	dimensions 0.60ms. water seepage evide ur hours. near strength value British Geological Survey Values	ent after standing ope es - kN/m ² Ave	n for h Geological Survey
itish Geological Survey	 Trial pit No grounds twenty for In situ sh Depth -m 0.86 0.97 1.15 	dimensions 0.60msx water seepage evide ar hours. mear strength value British Geological Survey Values 26 34 24 28 30 20	ent after standing ope es - kN/m ² Ave 36 32 30 27 26 25	h Geological Survey rage .
itish Geological Survey	 Trial pit No grounds twenty for In situ sh Depth -m 0.86 0.97 	dimensions 0.60msx water seepage evide ar hours. mear strength value British Geological Survey Values 26 34 24 28 30 20	ent after standing ope es - kN/m^2 Ave 36 32 30 27	n for h Geological Survey rage
itish Geological Survey	 Trial pit No grounds twenty for In situ sh Depth -m 0.86 0.97 1.15 	dimensions 0.60msx. water seepage evide ar hours. near strength value Values 26 34 24 28 30 20 British	ent after standing ope es - kN/m ² Ave 36 32 30 27 26 25	n for h Geological Survey



Appendix D – Environment Agency flood data

89_07_SD02, Version 6

Standard notice [not for use with Special Data, Personal Data or unlicensed 3rd party rights]



Information warning

We (The Environment Agency) do not promise that the Information supplied to You will always be accurate, free from viruses and other malicious or damaging code (if electronic), complete or up to date or that the Information will provide any particular facilities or functions or be suitable for any particular purpose. You must ensure that the Information meets your needs and are entirely responsible for the consequences of using the Information. Please also note any specific information warning or guidance supplied to you.

Permitted use

- The Information is protected by intellectual property rights and whilst you have certain statutory rights which include the right to read the Information, you are granted no additional use rights whatsoever unless you agree to the licence set out below.
- Commercial use of anything except EA OpenData is subject to payment of a £50 licence fee (+VAT) for each person seeking the benefit of the licence, except for use as an Environment Agency contractor or for approved media use.
- To activate this licence you do not need to contact us (unless you need to pay us a Commercial licence fee) but if you make any use in excess of your statutory rights you are deemed to accept the terms below.

Licence

We grant you a worldwide, royalty-free (apart from the £50 licence fee for commercial use), perpetual, non-exclusive licence to use the Information subject to the conditions below.

You are free to:



copy, publish, distribute and transmit the Information



adapt the Information

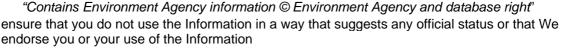


exploit the Information commercially, for example, by combining it with other Information, or by including it in your own product or application

You must (where you do any of the above):



acknowledge the source of the Information by including the following attribution statement:





ensure that you do not mislead others or misrepresent the Information or its source or use the Information in a way that is detrimental to the environment, including the risk of reduced future enhancement



ensure that your use of the Information does not breach the Data Protection Act 1998 or the Privacy and Electronic Communications (EC Directive) Regulations 2003

These are important conditions and if you fail to comply with them the rights granted to you under this licence, or any similar licence granted by us will end automatically.

No warranty

The Information is licensed 'as is' and We exclude all representations, warranties, obligations and liabilities in relation to the Information to the maximum extent permitted by law. We are not liable for any errors or omissions in the Information and shall not be liable for any loss, injury or damage of any kind caused by its use. We do not guarantee the continued supply of the Information.

Governing Law

This licence is governed by the laws of England and Wales.

Definitions

"Information" means the information that is protected by copyright or by database right (for example, literary and artistic works, content, data and source code) offered for use under the terms of this licence.

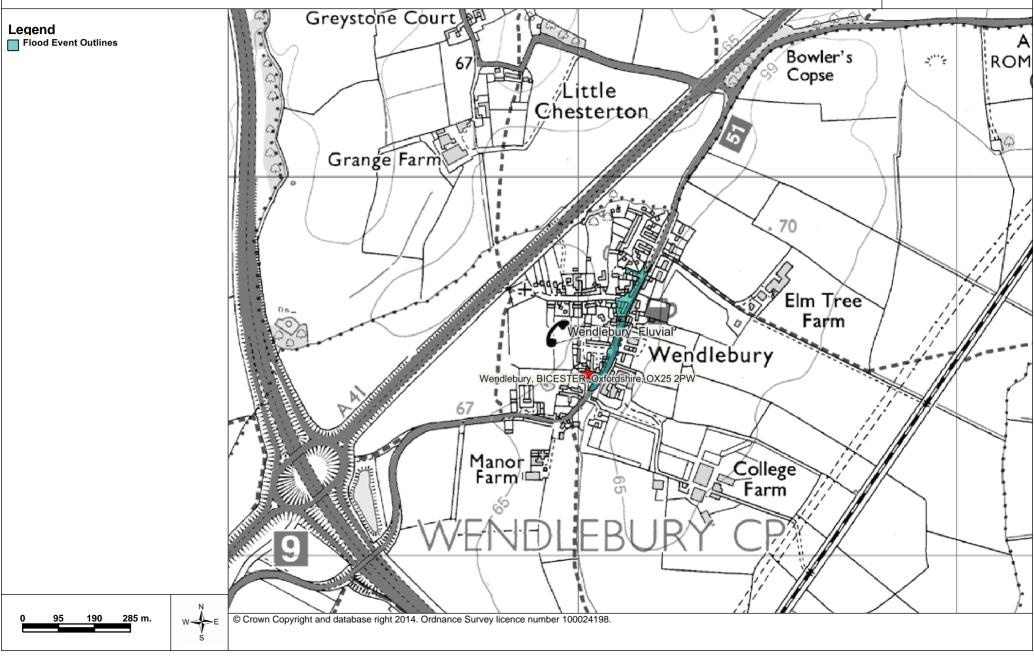
"Commercial" means:

- offering a product or service containing the Information, or any adaptation of it, for a charge, or
- internal use for any purpose, or offering a product or service based on the Information for indirect commercial advantage, by an organisation that is primarily engaged in trade, commerce or a profession.

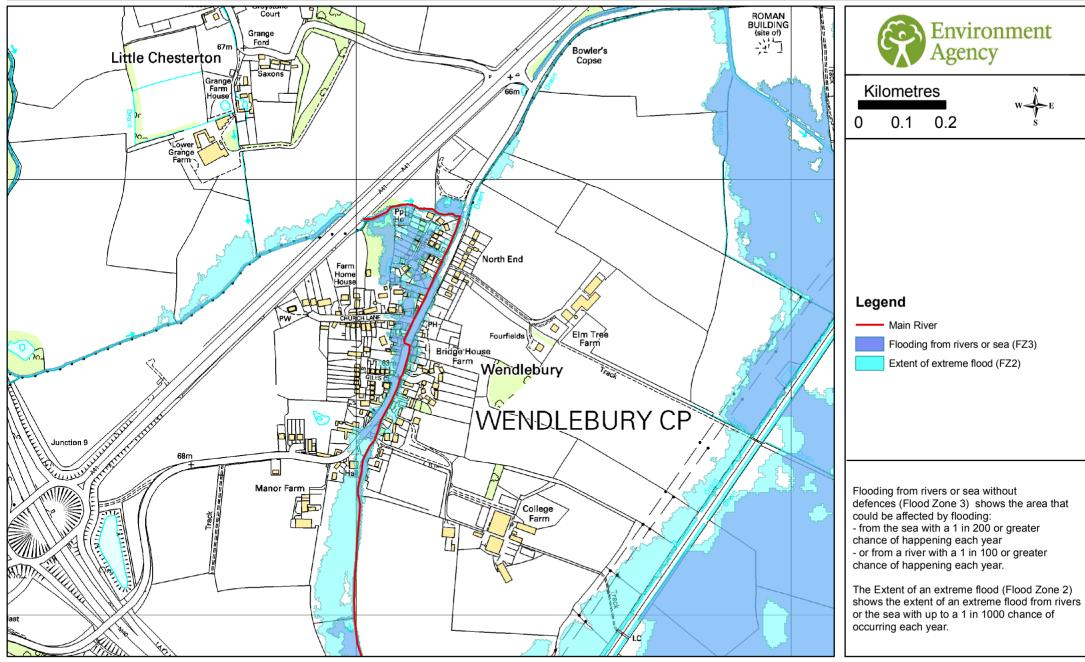
Contact: enquiries@environment-agency.gov.uk 03708 506506

WT17105 Wendlebury 2008 Flood Event

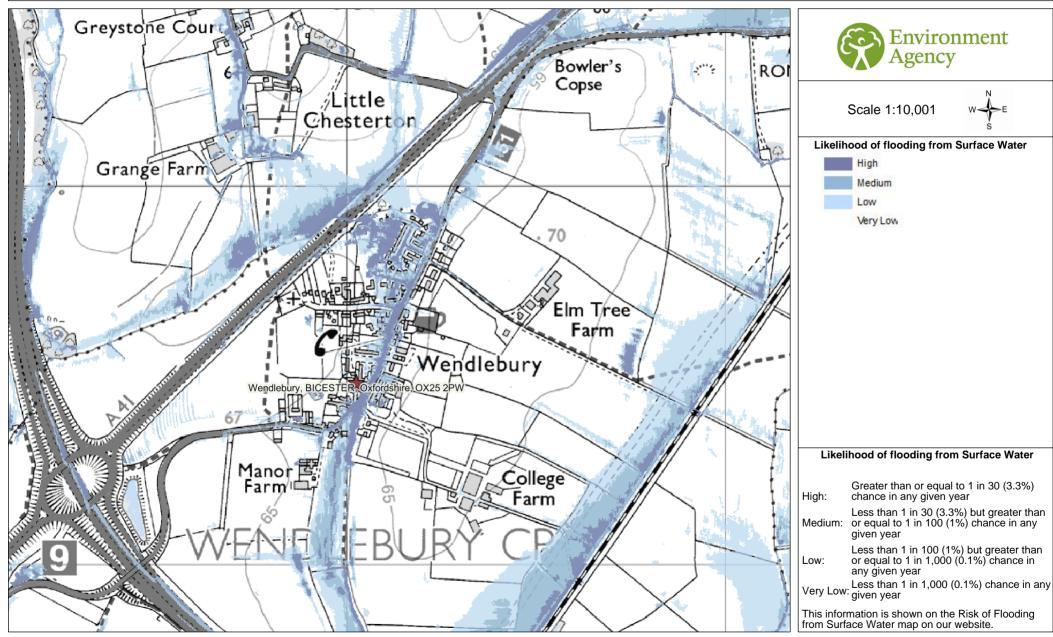




Basic Map centred on Red Lion Pub, Wendlebury Created 08/08/2014 - REF: WT17105



Risk of flooding from Surface Water



© Environment Agency copyright and / or database rights 2014. All rights reserved. © Crown Copyright and database right 2014. Ordnance Survey licence number 100024198.



Appendix E – Historic Flood Levels DWH

Survey Jans	-0027)	February
_	2001	

Report Jame 2001

APPENDOX B FROM PETER BRETT ASSOCIATES

WENDLEBURY BROOK FLOOD STUDY 2001

height above see level for various properties in WBOLEBURY which may be at risk to footing. The cold

RECTORY CLOSE

HOUSE NO.	LEVEL/m
6	63.808
7	63,798
8	64.025
9	63.768
10	63.714
11	63.753
12	63.755
13	63.734
14	63.647
15	63.766
16	63.650
17	63.592
18	63.548
19	63.551
20	63,668
21	63.501
22 .	63.594
23	63,521
24	63.524

OLD RECTORY COURT

HOUSE NAME	LEVEL/m
The Barn	62.969
Sycamore House	63.414
The Larks	63.312

CHURCH LANE

HOUSE NAME			LEVEL/m
Waterside Cottages		1	62.769
"	u	2	62.702
66.	4	3	62.772
66	et	4	62.731
The Laurels			62.806

ALONG THE HIGH STREET

HOUSE NAME	LEVEL/m	
Brookside	62.963	
Red Lion Pub	62.706	
Willow Cottage	63.004	
Daihana	62.906	
(The Villas)-1 Bridge End	62.934	
The Villas - 2	62,890	
Adjoining Dalhana	62,665	
Rose Cottage	63.740	
Garage Block	63.003	



Appendix F – Photos



Frontage of Pub – Including bridge/ un-named watercourse opposite



Rain Water Down Pipe discharging to road



un-named watercourse plus existing car park entrance 14-1570.07.001 - Flood Risk Assessment - Red Lion, Wendlebury.docx