Hyder Consulting (UK) Limited

2212959

Manning House 22 Carlisle Place London SW1P 1JA United Kingdom

Tel: +44 (0)20 3014 9000 Fax: +44 (0)20 7828 8428 www.hyderconsulting.com



A2Dominion Group

NW Bicester

Application 1 - North of Railway

Environmental Statement Appendices

Various, compiled by **Author**

Julia Faure Walker

faurehlallor

Checker Nicky Hartley

Approver Philip Harker

Report No 5050-UA005241-UE31R-01

Date July 2014


This report has been prepared for A2Dominion Group in accordance with the terms and conditions of appointment for Application 1 - North of Railway dated May 2010. Hyder Consulting (UK) Limited (2212959) cannot accept any responsibility for any use of or reliance on the contents of this report by any third party.



LIST OF APPENDICES

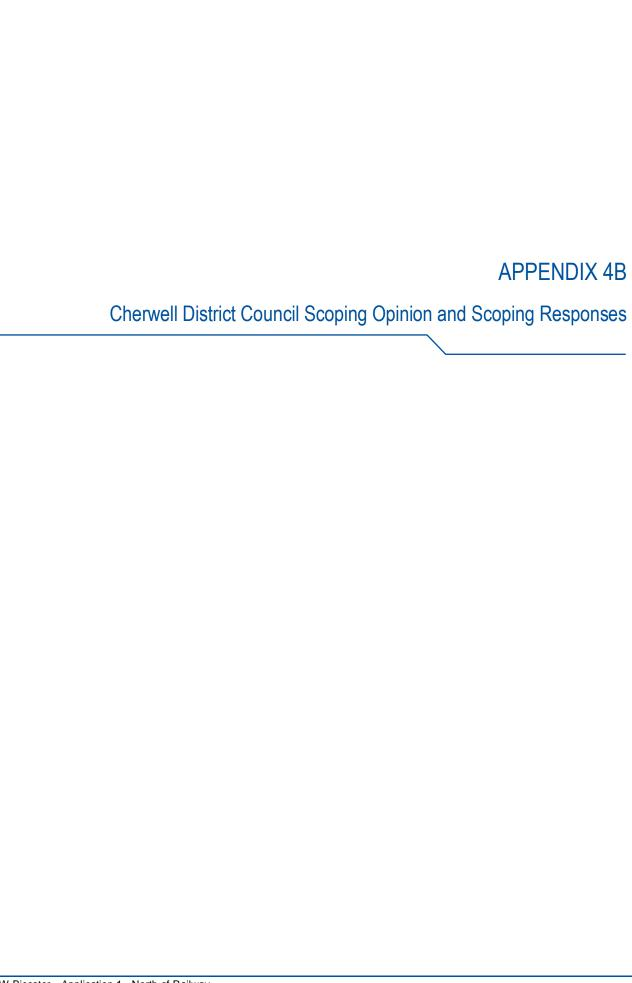
Appendix 3A	Parameter Plans
Appendix 3B	Green Infrastructure Masterplan
Appendix 3C	Existing Public Utilities
Appendix 4A	EIA Scoping Report
Appendix 4B	Cherwell District Council Scoping Opinion
Appendix 6A	Ecology Baseline Report
Appendix 6B	Botanical Baseline Data (woodland)
Appendix 6C	Botanical Baseline Data (grassland)
Appendix 6D	Botanical Baseline Data (hedgerows)
Appendix 6E	Aquatic Invertebrates recorded in 2012
Appendix 6F	Terrestrial and Aquatic Invertebrates recorded in 2010
Appendix 6G	Great Crested Newts Survey Results
Appendix 6H	Breeding Birds Survey Results
Appendix 6I	Wintering Birds Survey Results
Appendix 6J	Biodiversity Strategy
Appendix 7A	Flood Risk Assessment and Drainage Strategy
Appendix 8A	Air Quality Dispersion Modelling Inputs
Appendix 9A	Bicester Baseline Noise Data
Appendix 9B	Energy Centre Noise Calculations
Appendix 10A	Cultural Heritage Desk-Based Assessment
Appendix 10B	Aerial Photograph Report with Figures
Appendix 10C	Masterplan Area Geophysics Report
Appendix 10D	Archaeological Evaluation Report
Appendix 11A	Phase 1 Desk Study Report
Appendix 11B	Geotechnical Interpretive Report
Appendix 11C	Groundwater Supply Feasibility Report
Appendix 11D	Desk Study and Site Investigation
Appendix 12A	Agricultural Land Classification
Appendix 12B	Agricultural Land Classification Technical Note
Appendix 12C	Soil Site Report
Appendix 15A	Preliminary Site Waste Management Plan (SWMP)
Appendix 15B	Application 1 Sustainable Waste and Resources Plan (SWRP) Covering Report
Appendix 15C	Masterplan Sustainable Waste and Resources Plan (SWRP)

APPENDIX 3A Parameter Plans

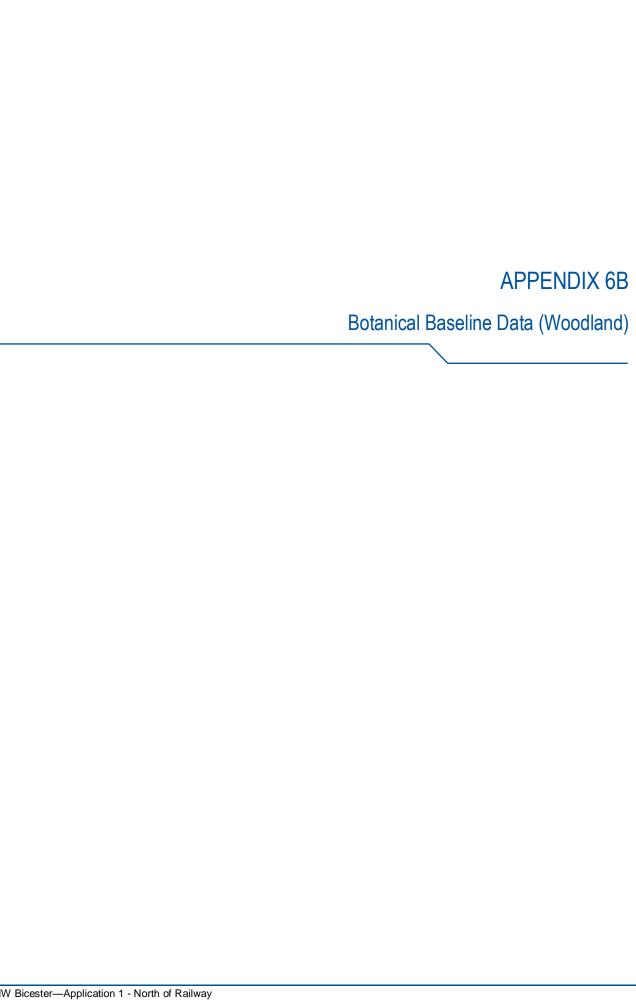


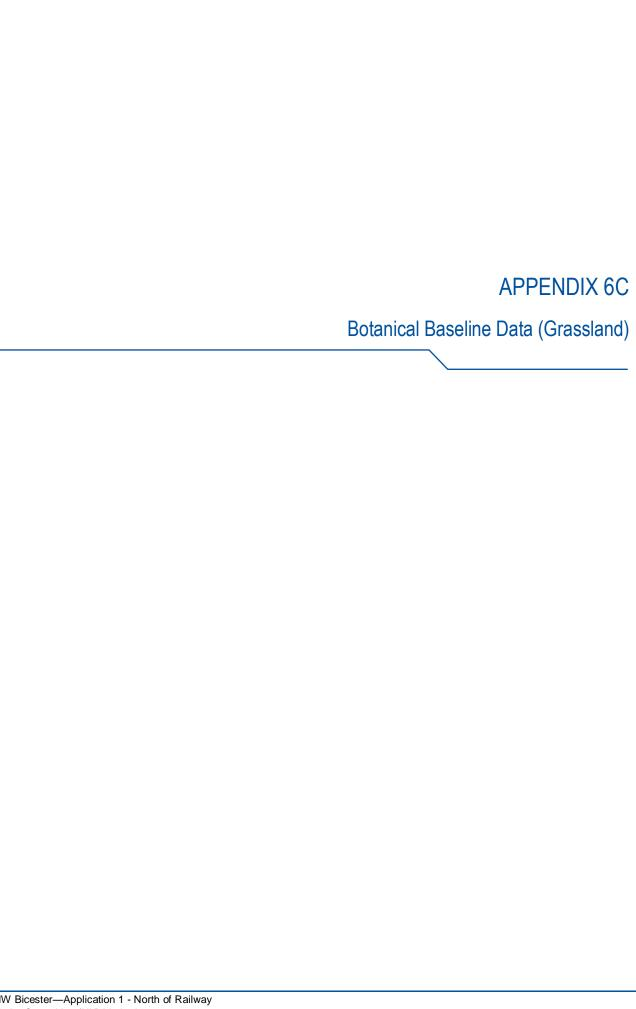


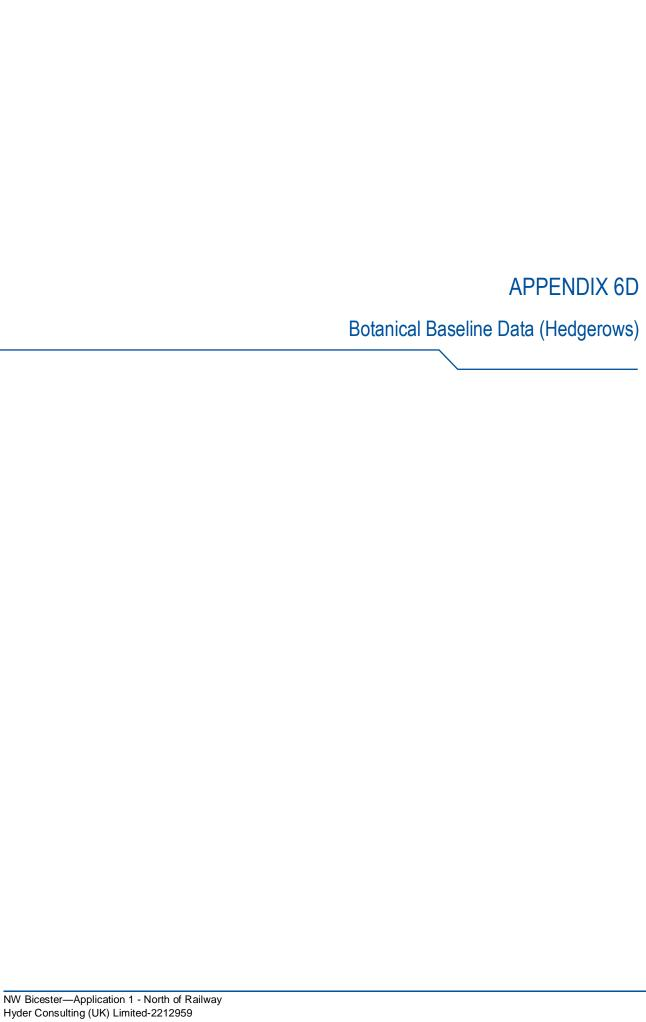
APPENDIX 4A EIA Scoping Report

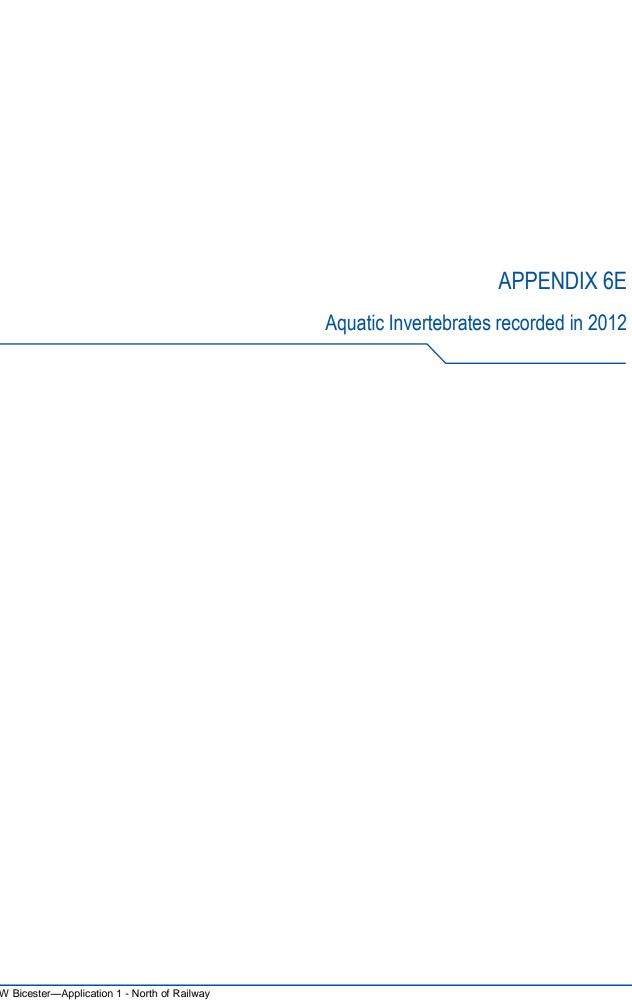


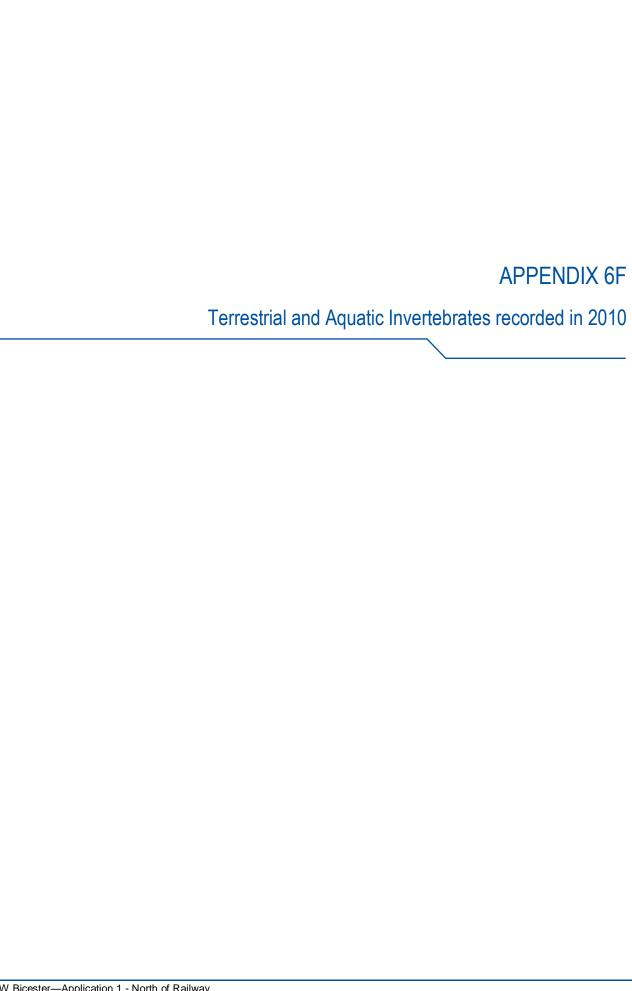


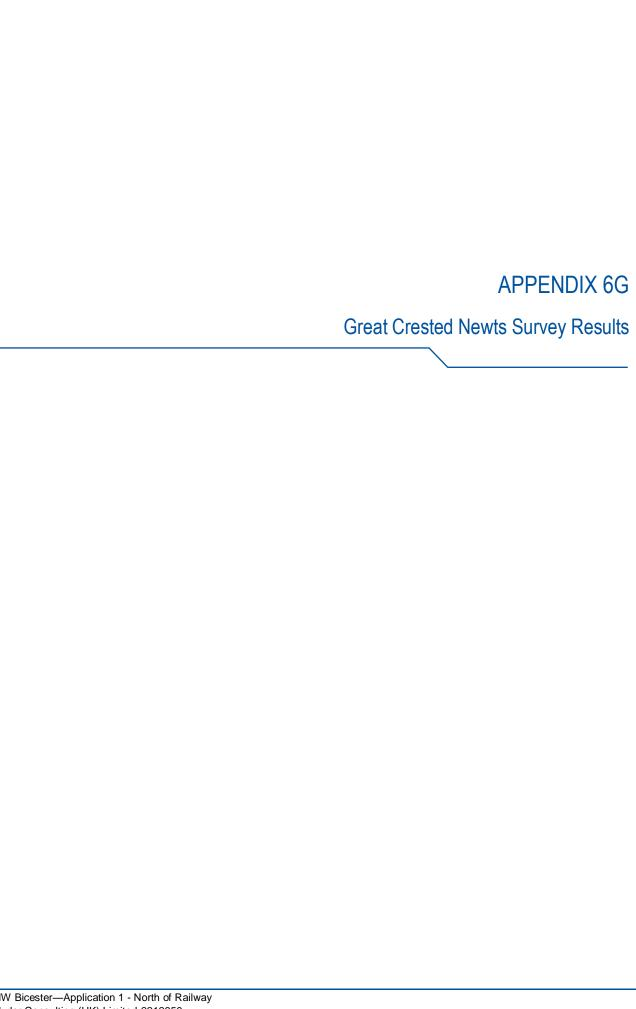











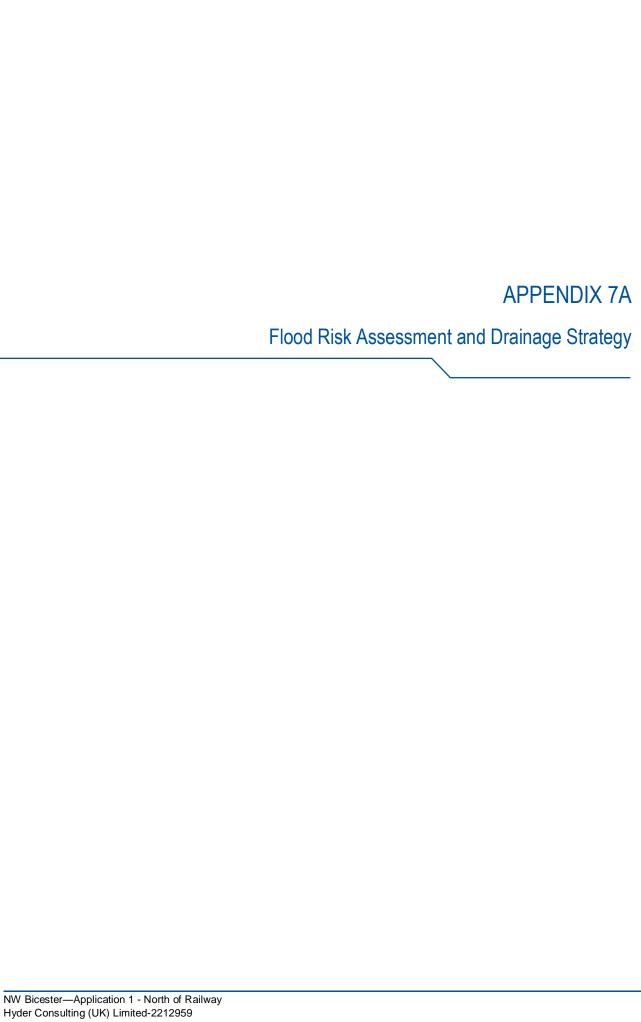


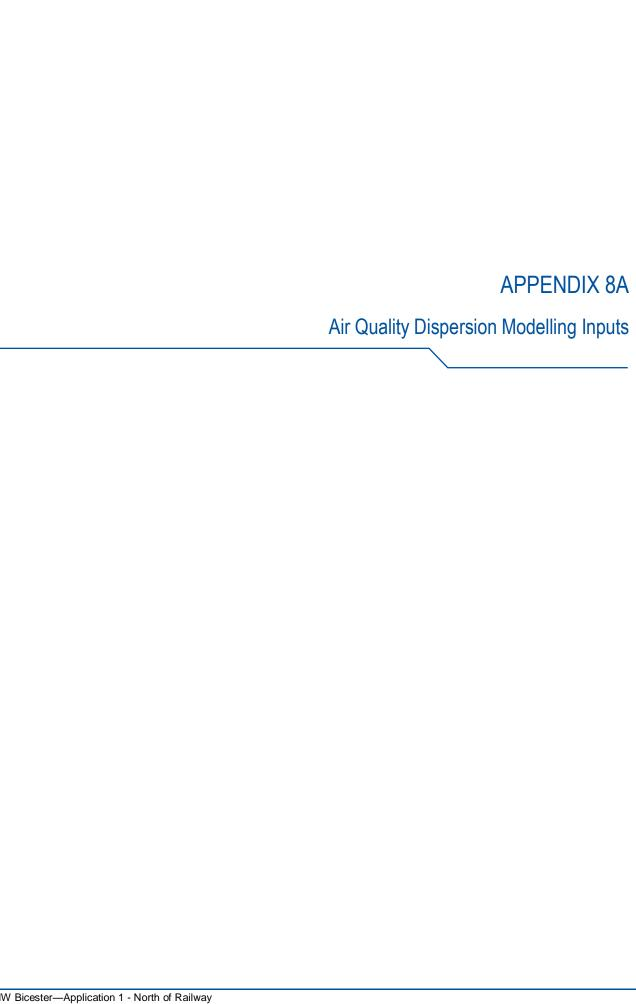





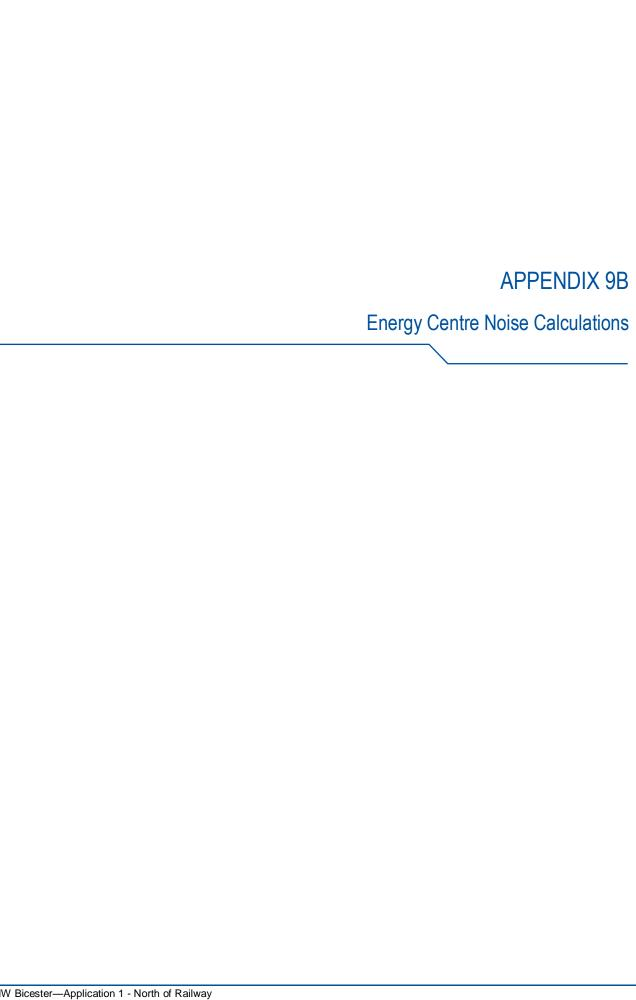


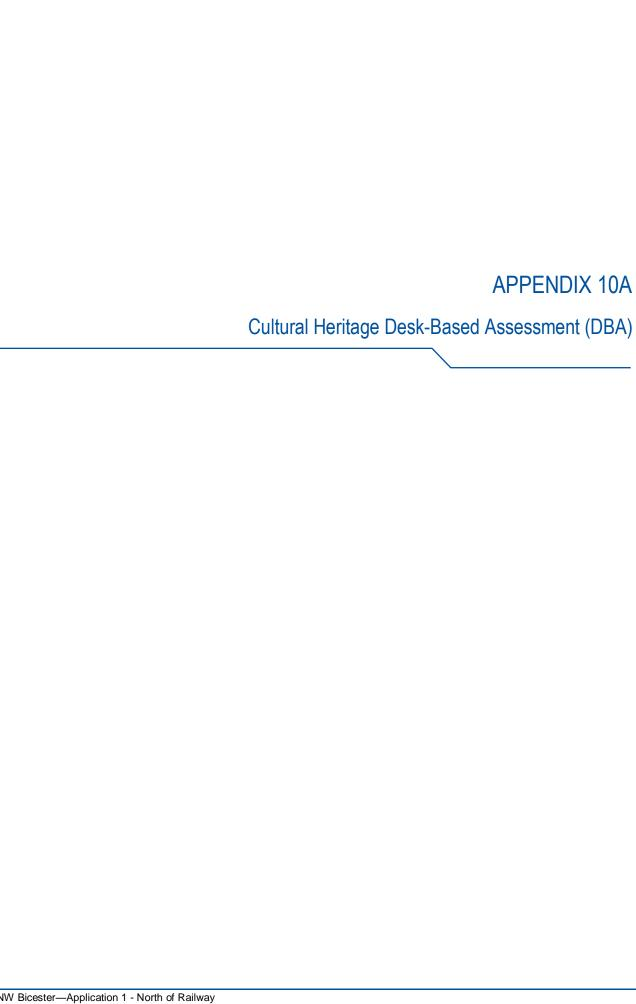


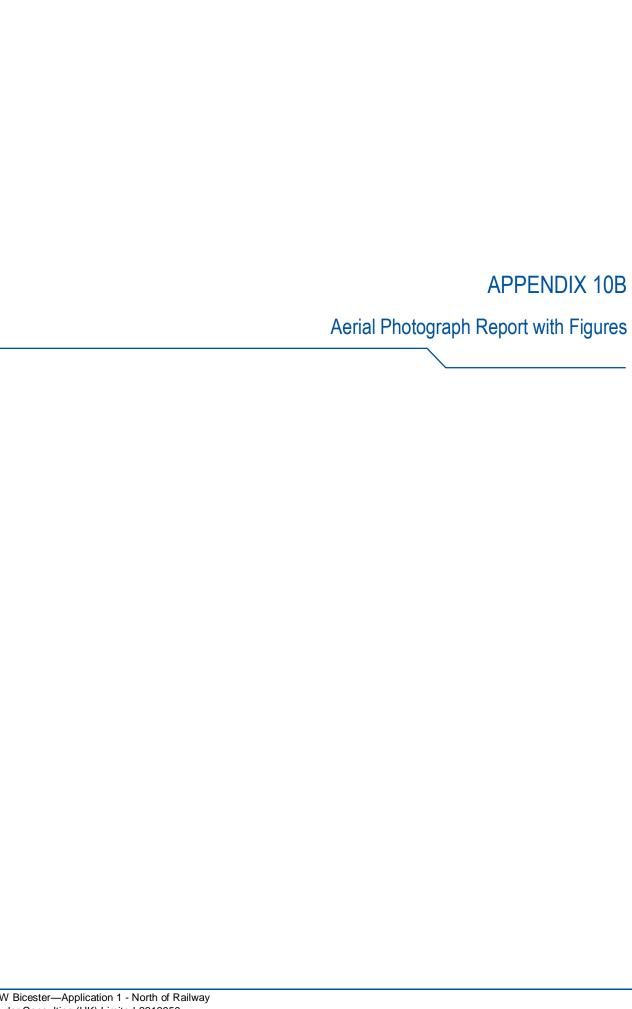


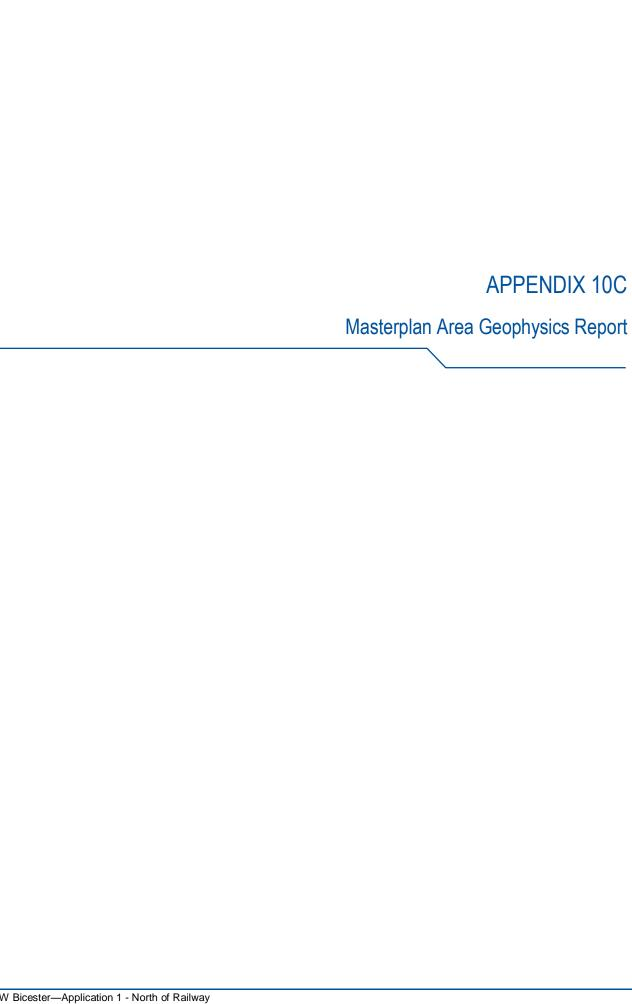


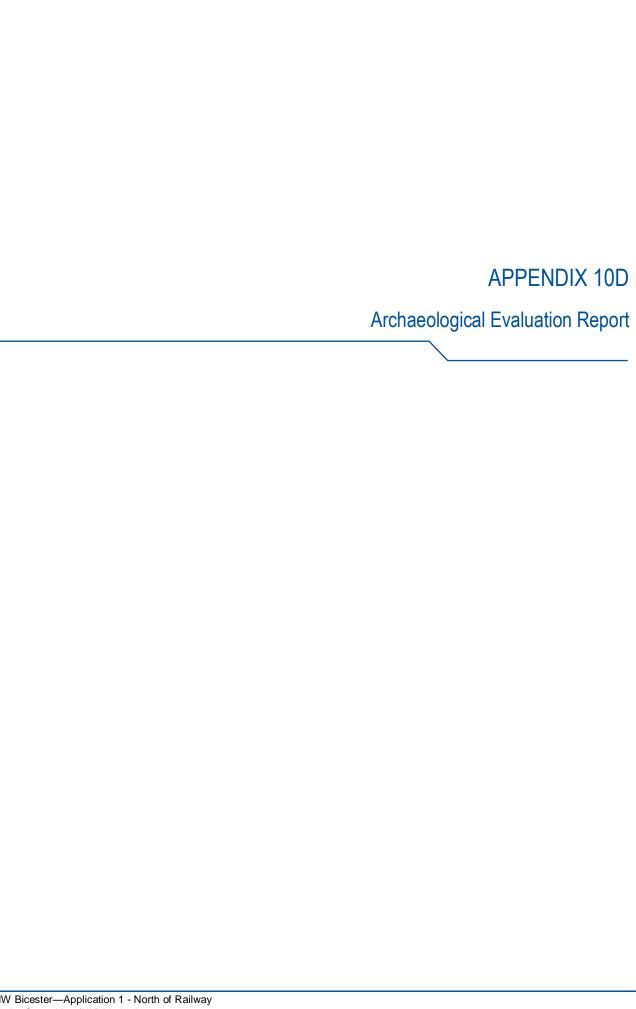


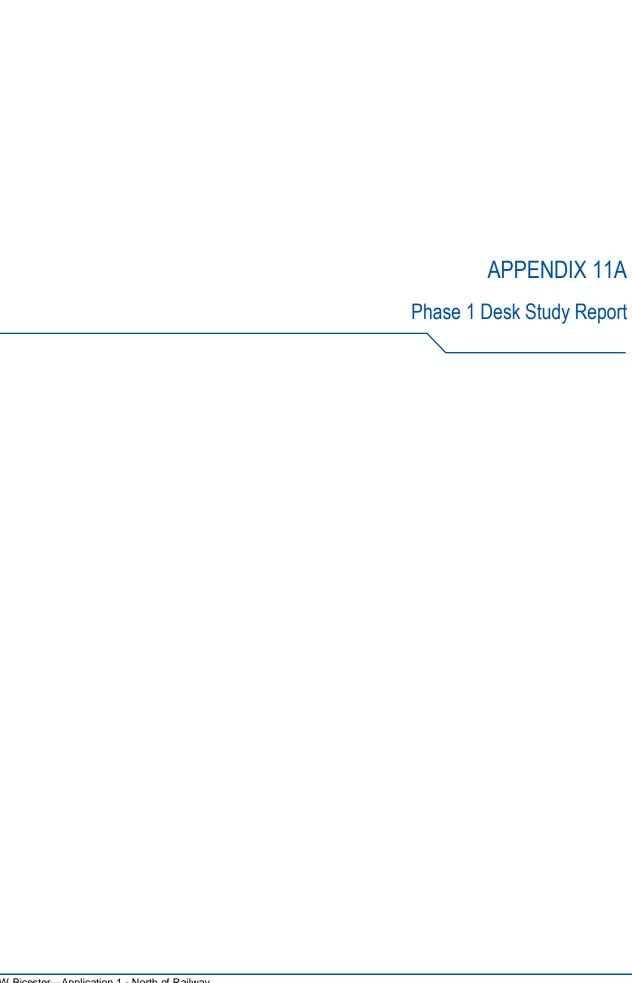




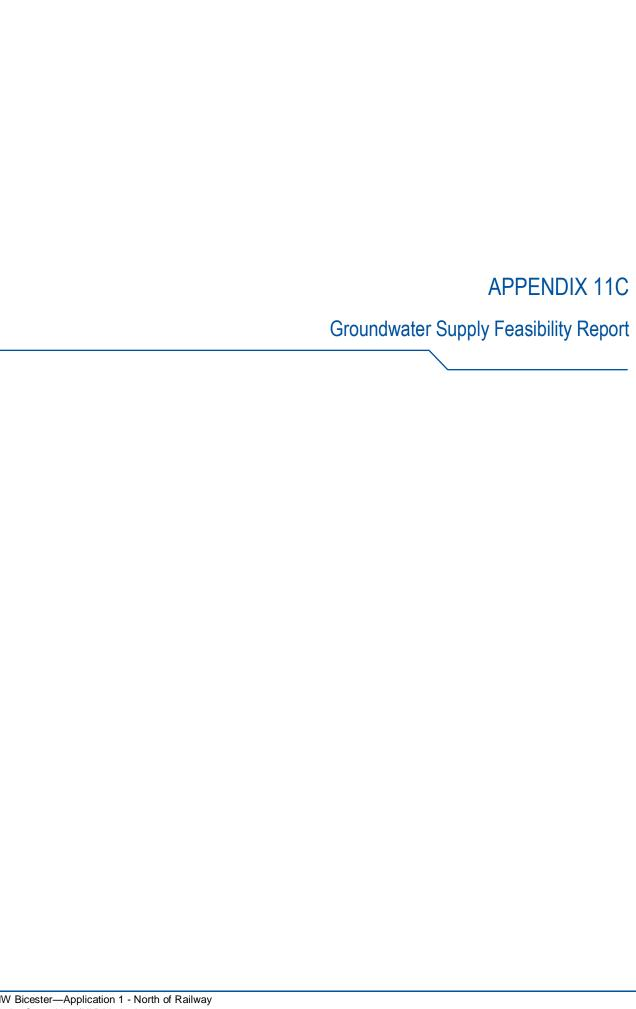




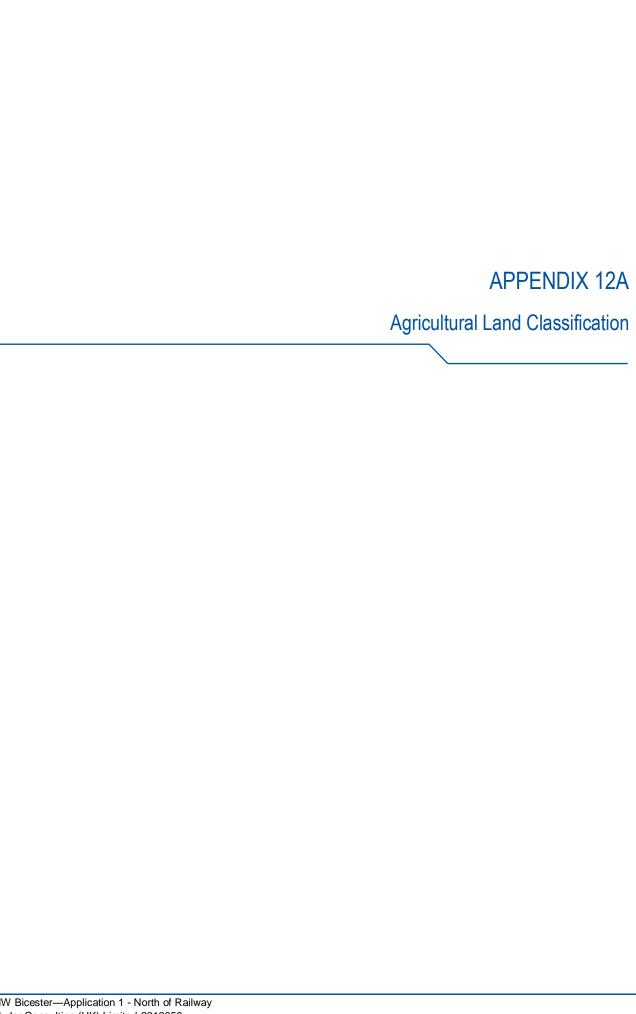


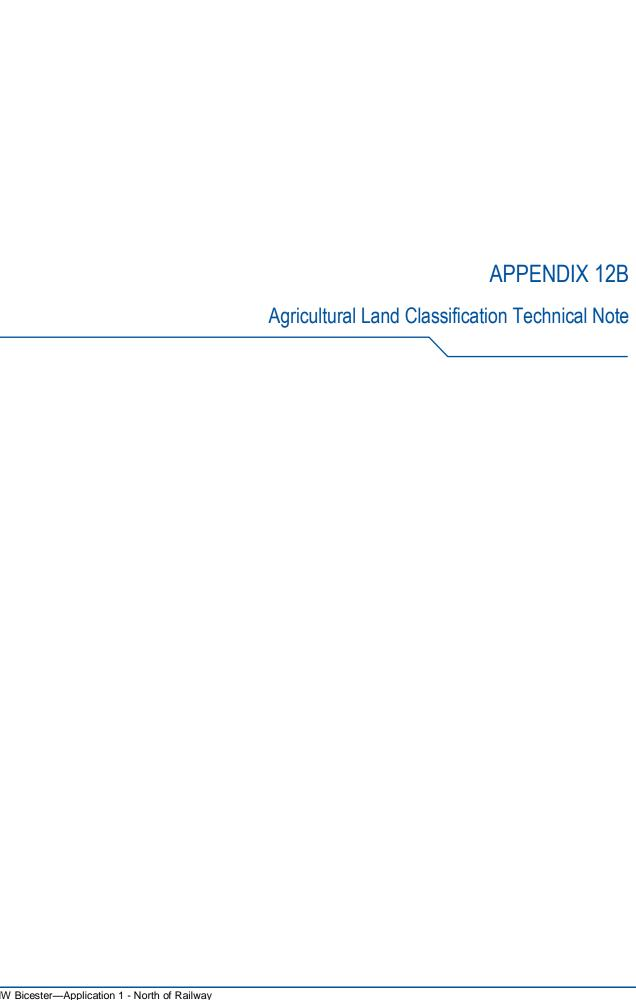


	APPENDIX 11B
Geo	technical Interpretive Report
W Bicester—Application 1 - North of Railway	



	APPENDIX 11D
	Desk Study and Site Investigation
W Bicester—Application 1 - North of Railway	





APPENDIX 12C Soil Site Report

