

Viewpoint 1: View from Salt Way/ National Cycle Route 5, looking south in to the site.



Viewpoint 1: Continued.



Photographs taken 16/06/2014



Job no. 04892.00001 Sheet no. 01 Revision

Date 19/06/14 Drawn SLK Checked LW Approved JC



Viewpoint 2: View from Salt Way/ National Cycle Route 5, looking south in to the site.



Viewpoint 2a: Insert of view received from public right of way beyond vegetation along Salt Way. (For illustrative purposes only).



Job no. 04892.00001 Sheet no. 02 Revision

Date 19/06/14 Drawn SLK Checked LW Approved JC



Viewpoint 3:View from public right of way to the east, looking west towards the site.



Viewpoint 4: View from recreational ground on the north-western edge of Bodicote, looking west towards the site



Title BANBURY
Job no. 04892,00001 Sheet no

Job no. 04892.00001 Sheet no. 03 Revision

Date 19/06/14 Drawn SLK Checked LW Approved JC



Viewpoint 5: View from car park entrance to Bodicote cemetery, looking north-west towards the site




Photographs taken 16/06/2014



Job no. 04892.00001 Sheet no. 04 Revision Date 19/06/14 Drawn SLK Checked LW Approved JC



Viewpoint 6: View from public right of way as it crosses through hedgerow on site's southern boundary, west of Wykham Farm Cottage,



Viewpoint 6a: Insert of view from public right of way west of Wykham Farm Cottage, beyond southern boundary hedgerow and trees. (For illustrative purposes only).



global environmental solutions

Title BANBURY

Job no. 04892.00001 Sheet no. 04i Revision

Date 19/06/14 Drawn SLK Checked LW Approved JC



Viewpoint 7: View from gateway on Wykham Lane, looking north towards the site



Viewpoint 8: View from public right of way to the south, looking north towards the site



Job no. 04892.00001 Sheet no. 05 Revision Date 19/06/14 Drawn SLK Checked LW Approved JC

Wykham Farm

The site, behind mature tree belt on its western boundary (along Bloxham Road)



Viewpoint 9: View from Wykham Lane west of the site, looking north-east towards the site



Photographs taken 16/06/2014



Title BANBURY

Job no. 04892.00001 Sheet no. 06 Revision

Date 19/06/14 Drawn SLK Checked LW Approved JC



Viewpoint 10: View from entrance gateway to Wykham Park (Tudor Hall), looking east in to the site



Viewpoint 10: Continued.



Photographs taken 16/06/2014



Title BANBURY

Job no. 04892.00001 Sheet no. 07 Revision

Date 19/06/14 Drawn SLK Checked LW Approved JC

Overhead cables on poles crossing Bloxham Road and continuing east across the consented housing site The site, largely screened by mature woodland and hedgerow on its western boundary (along Bloxham Road)



Viewpoint 11: View from public right of way to the west, looking south-east towards the site.



Photographs taken 16/06/2014



Title BANBURY

Job no. 04892.00001 Sheet no. 08 Revision

Date 19/06/14 Drawn SLK Checked LW Approved JC



Viewpoint 12: View from Crouch Hill to the north-west, looking south-east towards the site.



Viewpoint 12: Continued.



 Title
 BANBURY

 Job no. 04892.00001
 Sheet no. 09
 Revision

 Date
 19/06/14
 Drawn SLK Checked LW
 Approved JC



Viewpoint 13: Taken from public right of way to the west (south of North Newington), looking east towards the site.

Photo taken by Wardell Armstrong September 2012.




Viewpoint 14: View from public right of way on Hobb Hill, looking north-east towards the site



Job no. 04892.00001 Sheet no. 10 Revision

Date 19/06/14 Drawn SLK Checked LW Approved JC

All photographs have been taken with an SLR 50mm focal length lens or digital equivalent and processed



Viewpoint 15: View from Bloxham Grove Road, looking north towards the site



Viewpoint 16: View from public right of way west of Twyford, looking north-west towards the site.




Photo taken by Wardell Armstrong September 2012.

Title BANBURY

Job no. 04892.00001 Sheet no. 11 Revision

Date 19/06/14 Drawn SLK Checked LW Approved JC