

the environmental dimension partnership and dimension partnership and dimension partnership dimension partnership and dime

Make, Model, Sensor: Canon 5D MK1, FFS aOD: 124m
Enlargement Factor: 96% @ A1 width Focal Length: 50mm

date 10 JANUARY 2023
drawing number drawn by DJo checked EBa
QA GYo

client Vistry Homes Limited





Grid Coordinates: 443334, 242841 Horizontal Field of View: 90°

the environmental dimension partnership

Registered office: 01285 740427 bate and Time: 17/02/2022 @ 12:19

Date and Time: 17/02/2022 @ 12:19

Projection: Cylindrical Make, Model, Sensor: Canon 5D MK1, FFS a0D: 124m

Visualisation Type: 1 Enlargement Factor: 96% @ A1 width Focal Length: 50mm

date 10 JANUARY 2023
drawing number edp3253\_d039c
DJo
checked EBa
QA GYo

client Vistry Homes Limited 



Make, Model, Sensor: Canon 5D MK1, FFS aOD: 152m Enlargement Factor: 96% @ A1 width Focal Length: 50mm date 10 JANUARY 2023
drawing number edp3253\_d039c
DJo
checked EBa
QA GYo

client Vistry Homes Limited

project title Land East of Warwick Road, Banbury





Registered office: 01285 740427 www.edp-uk.co.uk info@edp-uk.co.uk Projection: Cylindrical Make, Model, Sensor: Canon 5

Make, Model, Sensor: Canon 5D MK1, FFS aOD: 152m
Enlargement Factor: 96% @ A1 width Focal Length: 50mm

date 10 JANUARY 2023
drawing number drawn by DJo checked EBa
QA GYo

client Vistry Homes Limited

project title Land East of Warwick Road, Banbury



Grid Coordinates: 443437, 243292 Horizontal Field of View: 90° the environmental dimension partnership and dimension partnership and dimension partnership dimension partnership and dime

Projection: Cylindrical Make, Model, Sensor: Canon 5D MK1, FFS aOD: 150m

Visualisation Type: 1 Enlargement Factor: 96% @ A1 width Focal Length: 50mm

date 10 JANUARY 2023
drawing number edp3253\_d039c
DJo
checked EBa
QA GYo

client Vistry Homes Limited




the environmental three environmental dimension partnership dimension dimens

Projection: Cylindrical Make, Model, Sensor: Canon 5D MK1, FFS aOD: 150m

Visualisation Type: 1 Enlargement Factor: 96% @ A1 width Focal Length: 50mm

date 10 JANUARY 2023
drawing number edp3253\_d039c
DJo
checked EBa
QA GYo

client Vistry Homes Limited





Make, Model, Sensor: Canon 5D MK1, FFS aOD: 151m
Enlargement Factor: 96% @ A1 width Focal Length: 50mm

client Vistry Homes Limited



Enlargement Factor: 96% @ A1 width Focal Length: 50mm

date 10 JANUARY 2023
drawing number edp3253\_d039c
DJo
checked EBa
QA GYo

client Vistry Homes Limited





Grid Coordinates: 443798, 243452 Horizontal Field of View: 90° the environmental Registered office: 01285 740427 Date and Time: 17/02/2022 @ 13:51 Height of Camera: 1.6m Projection: Cylindrical Make, Model, Sensor: Canon 5D MK1, FFS aOD: 101m Visualisation Type: 1

Distance: 315m Enlargement Factor: 96% @ A1 width Focal Length: 50mm

date 10 JANUARY 2023
drawing number edp3253\_d039c
DJo
checked EBa
QA GYo

client Vistry Homes Limited

project title Land East of Warwick Road, Banbury drawing title Photoviewpoint EDP 6





Registered office: 01285 740427 www.edp-uk.co.uk info@edp-uk.co.uk

Grid Coordinates: 444232, 242852 Date and Time: 17/02/2022 @ 13:56 Height of Camera: 1.6m Projection: Planar

Visualisation Type: 1


Horizontal Field of View: 39.6°

Direction of View: W Make, Model, Sensor: Canon 5D MK1, FFS aOD: Enlargement Factor: 100% @ A3 Focal Length: 50mm

**147**m

date 10 JANUARY 2023 drawing number drawn by checked QA 19 JANUARY 2023 edg3253\_d039c DJo EBa GYo

**Vistry Homes Limited** 



Projection: Cylindrical Make, Model, Sensor: Canon 5D MK1, FFS aOD: 145m

Visualisation Type: 1 Enlargement Factor: 96% @ A1 width Focal Length: 50mm

date 10 JANUARY 2023
drawing number drawn by DJo
checked EBa
QA GYo

client Vistry Homes Limited



Registered office: 01285 740427
www.edp-uk.co.uk
info@edp-uk.co.uk

Wake, Model, Sensor:

Clindrical

Wake, Model, Sensor:

Canon 5

Conon 5 Visualisation Type: 1

Make, Model, Sensor: Canon 5D MK1, FFS aOD: 145m
Enlargement Factor: 96% @ A1 width Focal Length: 50mm

date 10 JANUARY 2023
drawing number edp3253\_d039c
DJo
checked EBa
QA GYo

drawing title Photoviewpoint EDP 8

**Vistry Homes Limited** 

project title Land East of Warwick Road, Banbury



the environmental dimension partnership and info@edp-uk.co.uk info@edp-uk.co.uk Visualisation Type: 1

Make, Model, Sensor: Canon 5D MK1, FFS aOD: 143m Enlargement Factor: 96% @ A1 width Focal Length: 50mm date 10 JANUARY 2023
drawing number edp3253\_d039c
DJo
checked EBa
QA GYo

client Vistry Homes Limited project title Land East of Warwick Road, Banbury



Grid Coordinates: 443251, 244011 Horizontal Field of View: 90° Visualisation Type: 1

Make, Model, Sensor: Canon 5D MK1, FFS aOD: 143m

Enlargement Factor: 96% @ A1 width Focal Length: 50mm

date 10 JANUARY 2023
drawing number drawn by Checked EBa
QA GY0

**Vistry Homes Limited** 





Registered office: 01285 740427 the environmental dimension partnership

dimension partnership


Grid Coordinates: 445490, 244165 Date and Time: 17/02/2022 @ 14:30 Height of Camera: 1.6m Projection: Planar

Visualisation Type: 1

Horizontal Field of View: 39.6° Make, Model, Sensor: Canon 5D MK1, FFS aOD: Enlargement Factor: 100% @ A3

147m Focal Length: 50mm date 10 JANUARY 2023 drawing number drawn by checked QA 10 JANUARY 2023 edg3253\_d039c DJo EBa GYo

**Vistry Homes Limited** 





Grid Coordinates: 445347, 243330 Horizontal Field of View: 39.6° Date and Time: 17/02/2022 @ 13:29 Height of Camera: 1.6m Projection: Planar

Visualisation Type: 1

Make, Model, Sensor: Canon 5D MK1, FFS aOD: 134m Enlargement Factor: 100% @ A3

Focal Length: 50mm

date 10 JANUARY 2023
drawing number edp3253\_d039c
DJo
checked EBa
QA GYo

**Vistry Homes Limited** 





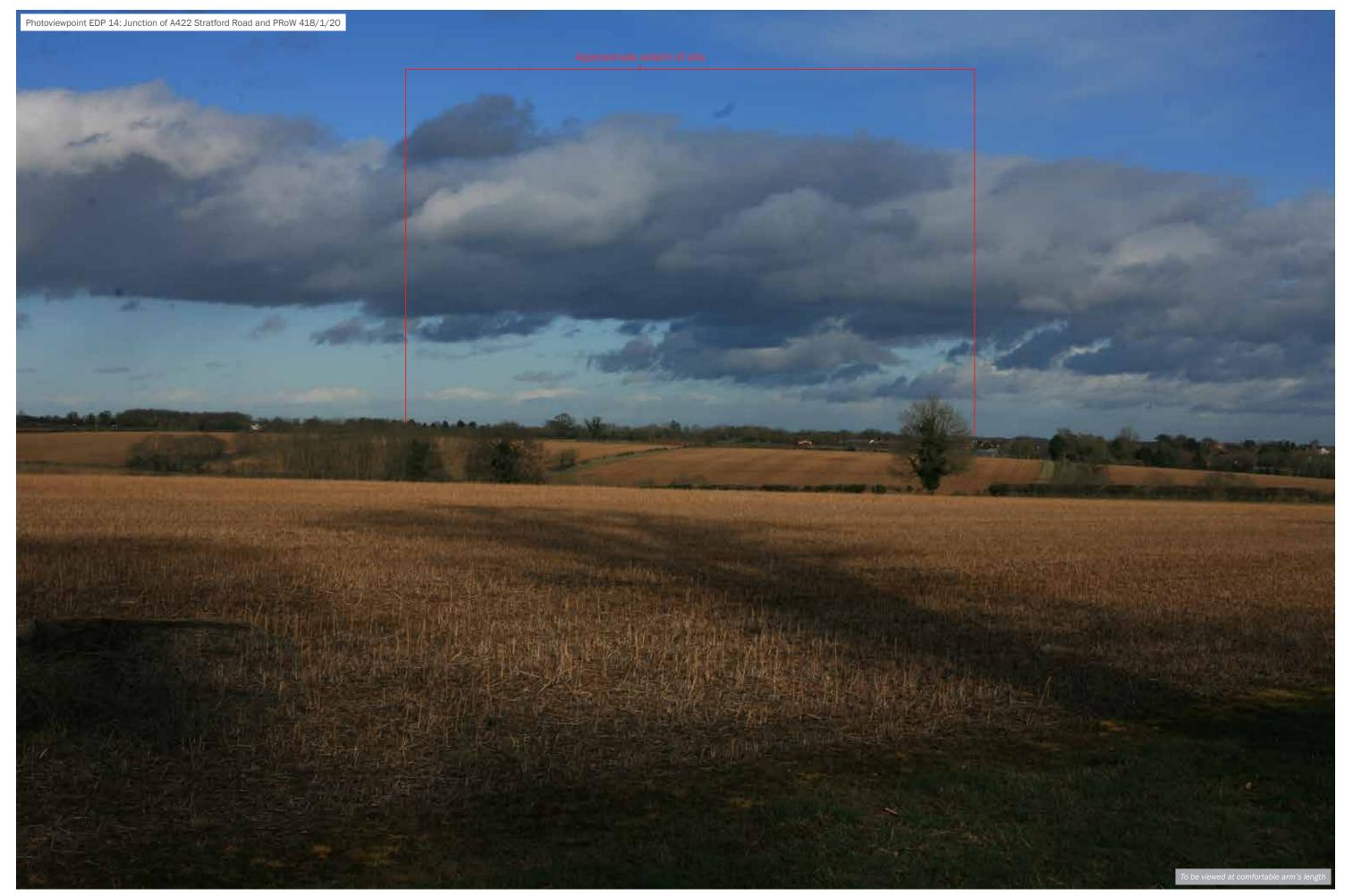
Grid Coordinates: 445550, 243005 Date and Time: 17/02/2022 @ 13:22 Height of Camera: 1.6m Projection: Planar

Visualisation Type: 1

Horizontal Field of View: 39.6° Make, Model, Sensor: Canon 5D MK1, FFS aOD: Enlargement Factor: 100% @ A3

**1**35m Focal Length: 50mm date 10 JANUARY 2023
drawing number drawn by checked EBa
QA GYo

**Vistry Homes Limited** 





Grid Coordinates: 441927, 242026 Date and Time: 17/02/2022 @ 13:12 Height of Camera: 1.6m Projection: Planar

Visualisation Type: 1

Horizontal Field of View: 39.6° Make, Model, Sensor: Canon 5D MK1, FFS aOD: Enlargement Factor: 100% @ A3

Direction of View: NE 143m Focal Length: 50mm date 10 JANUARY 2023
drawing number drawn by DJo
checked EBa
QA GYo

**Vistry Homes Limited** 





Grid Coordinates: 441987, 242531 Date and Time: 17/02/2022 @ 12:56 Height of Camera: 1.6m Projection: Planar

Visualisation Type: 1

Horizontal Field of View: 39.6° Make, Model, Sensor: Canon 5D MK1, FFS aOD: Enlargement Factor: 100% @ A3

Direction of View: NE **11**6m Focal Length: 50mm date 10 JANUARY 2023 drawing number drawn by checked QA 10 JANUARY 2023 edg3253\_d039c DJo EBa GYo

**Vistry Homes Limited**