

Fig.4:

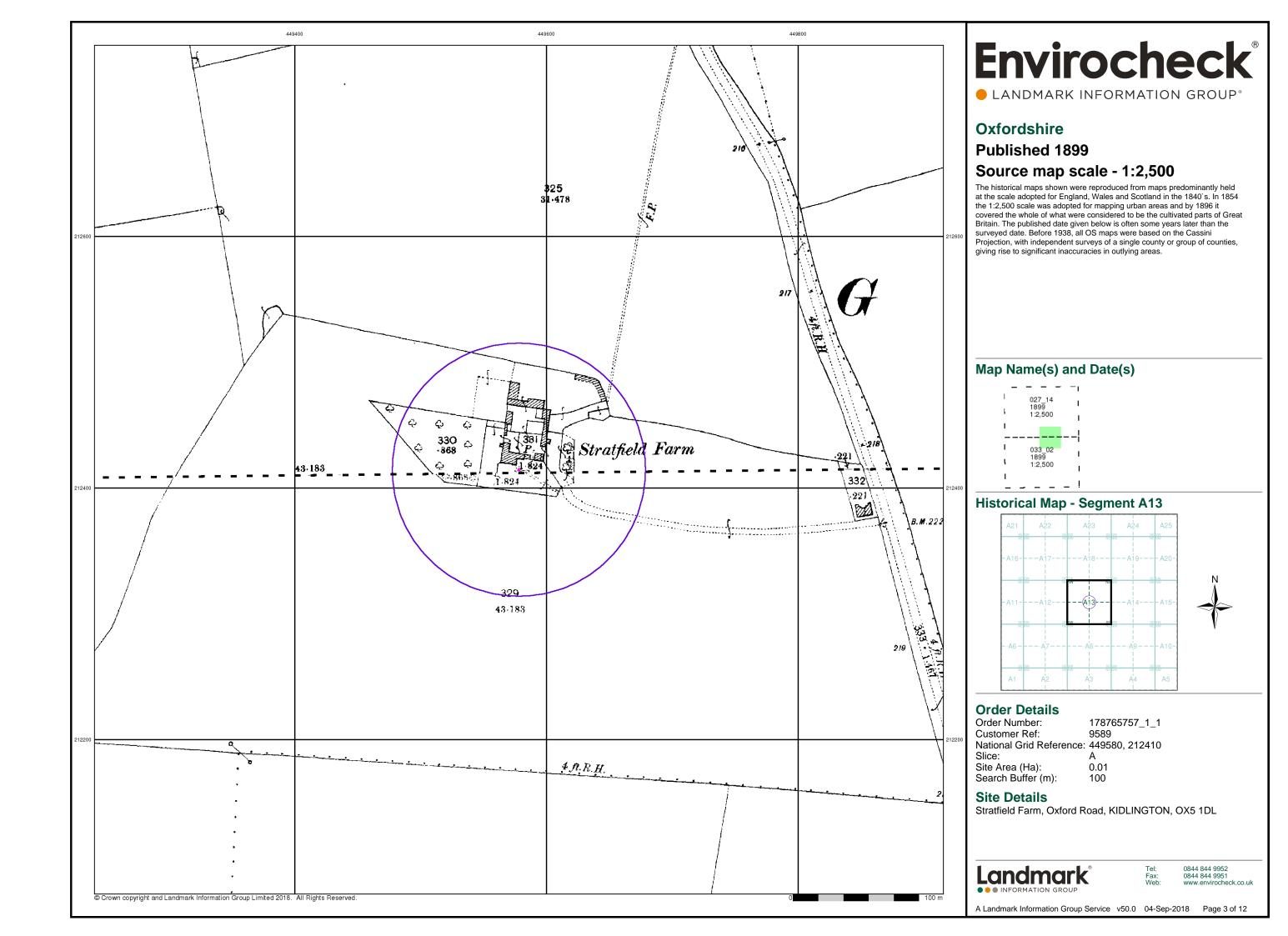


Fig.5:

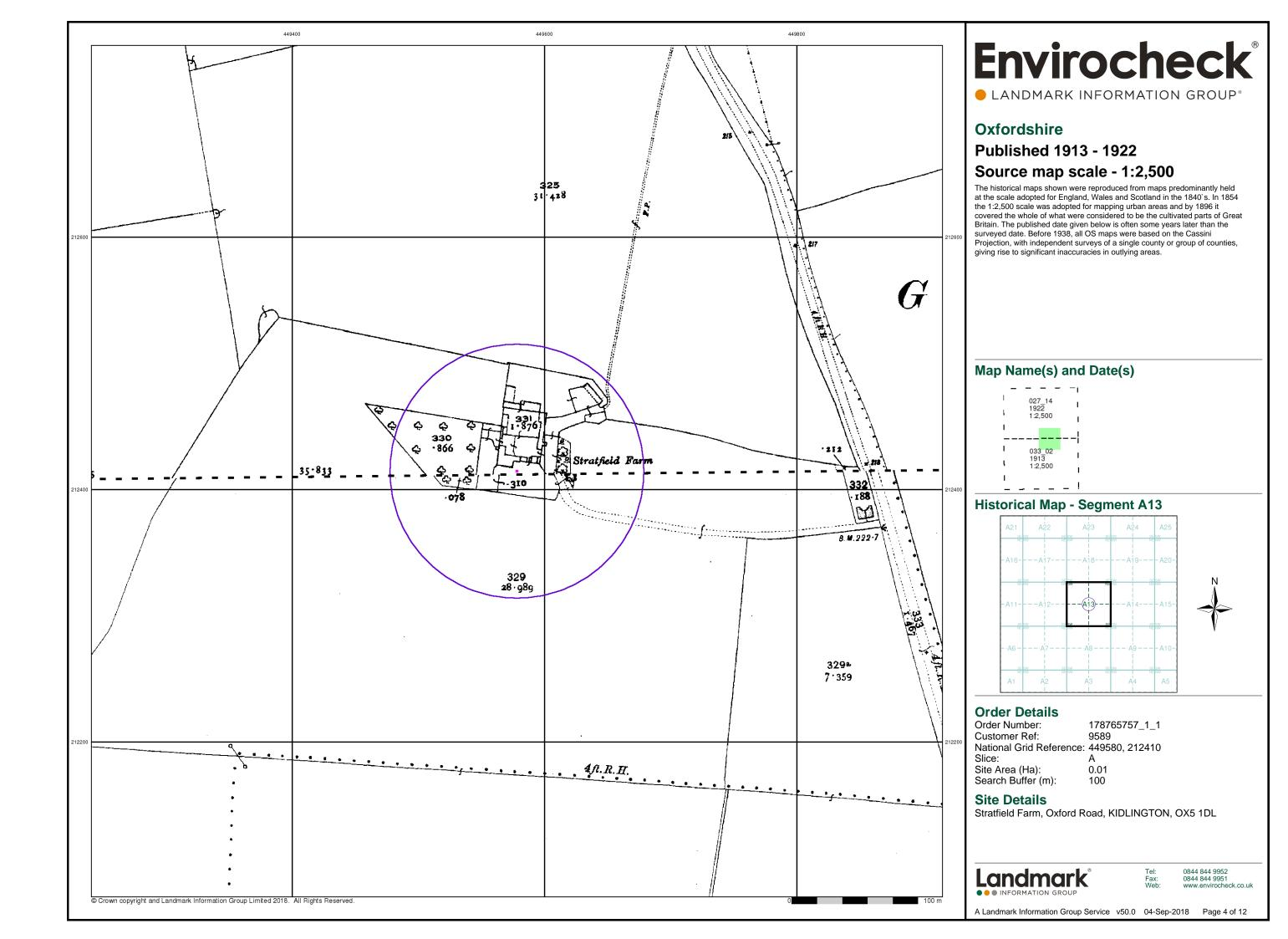
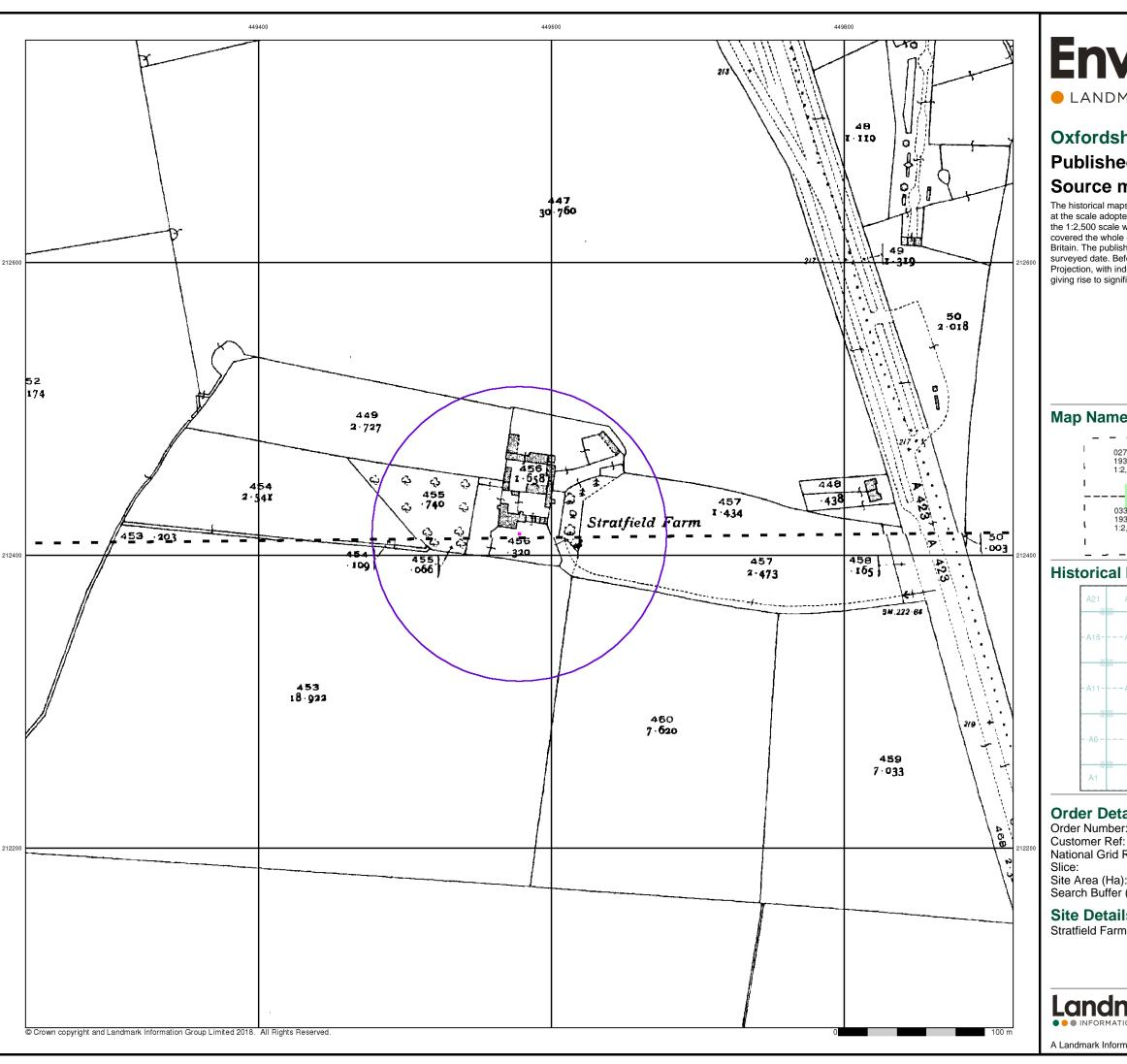


Fig.6:



LANDMARK INFORMATION GROUP®


Oxfordshire

Published 1936

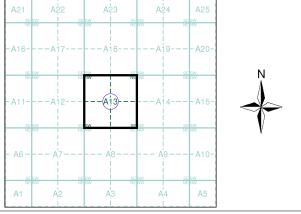
Source map scale - 1:2,500

The historical maps shown were reproduced from maps predominantly held at the scale adopted for England, Wales and Scotland in the 1840's. In 1854 the 1:2,500 scale was adopted for mapping urban areas and by 1896 it covered the whole of what were considered to be the cultivated parts of Great Britain. The published date given below is often some years later than the surveyed date. Before 1938, all OS maps were based on the Cassini Projection, with independent surveys of a single county or group of counties, giving rise to significant inaccuracies in outlying areas.

Map Name(s) and Date(s)



Historical Map - Segment A13



Order Details

Order Number: 178765757_1_1

National Grid Reference: 449580, 212410

Α

Site Area (Ha): Search Buffer (m): 0.01 100

Site Details

Stratfield Farm, Oxford Road, KIDLINGTON, OX5 1DL




0844 844 9951 www.envirocheck.co.uk

A Landmark Information Group Service v50.0 04-Sep-2018 Page 5 of 12

Fig.7:

1947 1:10,560 scale OS aerial photograph



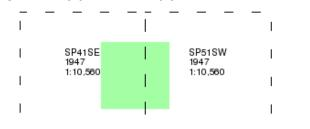
LANDMARK INFORMATION GROUP®

Historical Aerial Photography Published 1947 Source map scale - 1:10,560

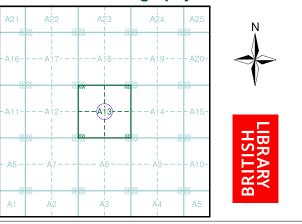
The Historical Aerial Photos were produced by the Ordnance Survey at a scale of 1:1,250 and 1:10,560 from Air Force photography. They were produced between 1944 and 1951 as an interim measure, pending preparation of conventional mapping, due to post war resource shortages. New security measures in the 1950's meant that every photograph was rechecked for potentially unsafe information with security sites replaced by fake fields or clouds. The original editions were withdrawn and only later made available after a period of fifty years although due to the accuracy of the editing, without viewing both revisions it is not easy to spot the edits. Where available Landmark have included both revisions.

© Landmark Information Group and/or Data Suppliers 2010.

Map Name(s) and Date(s)



Historical Aerial Photography - Slice A



Order Details

Order Number: 178765757_1_1 Customer Ref: 9589

National Grid Reference: 449580, 212410

e: A

Site Area (Ha): 0.01 Search Buffer (m): 1000

Site Details

Stratfield Farm, Oxford Road, KIDLINGTON, OX5 1DL

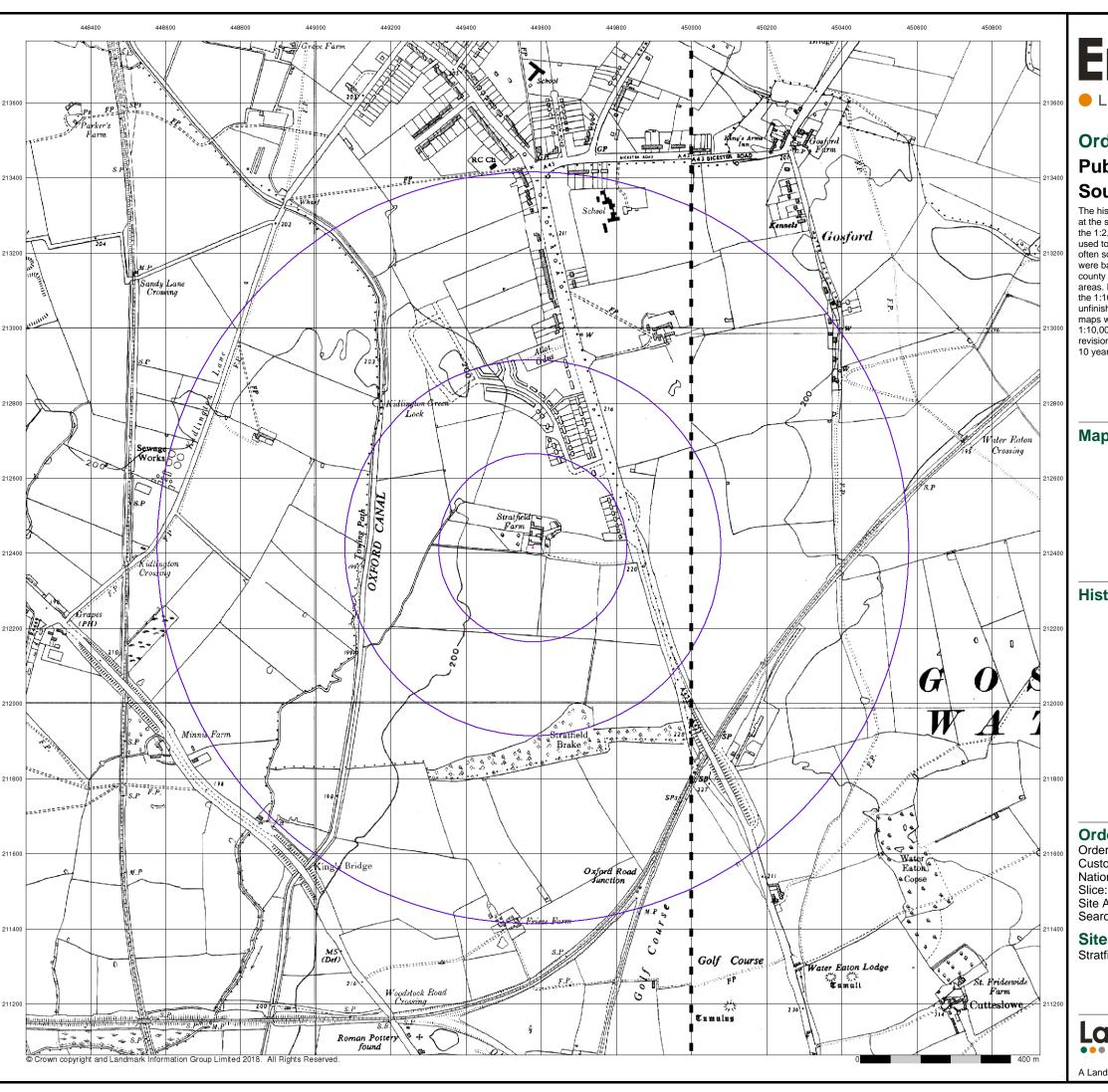


Tel: 0844 844 9952 Fax: 0844 844 9951 Web: www.envirocheck

A Landmark Information Group Service v50.0 04-Sep-2018 Page 10 of 21

Fig.8:

1955 1:10,000-scale OS map

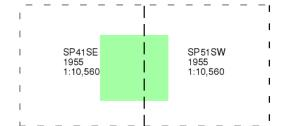


LANDMARK INFORMATION GROUP®

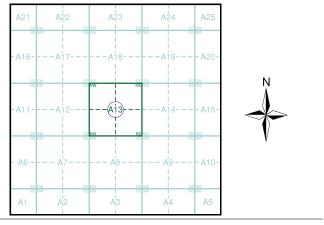
Ordnance Survey Plan Published 1955 Source map scale - 1:10,000

The historical maps shown were reproduced from maps predominantly held at the scale adopted for England, Wales and Scotland in the 1840's. In 1854 the 1:2,500 scale was adopted for mapping urban areas; these maps were used to update the 1:10,560 maps. The published date given therefore is often some years later than the surveyed date. Before 1938, all OS maps were based on the Cassini Projection, with independent surveys of a single county or group of counties, giving rise to significant inaccuracies in outlying areas. In the late 1940's, a Provisional Edition was produced, which updated the 1:10,560 mapping from a number of sources. The maps appear unfinished - with all military camps and other strategic sites removed. These maps were initially overprinted with the National Grid. In 1970, the first 1:10,000 maps were produced using the Transverse Mercator Projection. The revision process continued until recently, with new editions appearing every 10 years or so for urban areas.

Map Name(s) and Date(s)



Historical Map - Slice A



Order Details

Order Number: 178765757_1_1
Customer Ref: 9589
National Grid Reference: 449580, 212410

onal Gnu Reference e:

Site Area (Ha): 0.01 Search Buffer (m): 1000

Site Details

Stratfield Farm, Oxford Road, KIDLINGTON, OX5 1DL


Landmark®
••• INFORMATION GROUP

Tel: 0844 844 9952 Fax: 0844 844 9951 Web: www.envirocheck

A Landmark Information Group Service v50.0 04-Sep-2018 Page 11 of 21

Fig.9:

1960 1:10,000-scale OS map

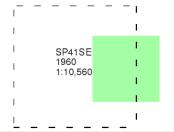


LANDMARK INFORMATION GROUP®

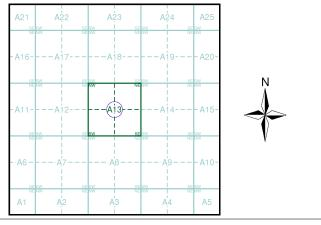
Ordnance Survey Plan Published 1960

The historical maps shown were reproduced from maps predominantly held at the scale adopted for England, Wales and Scotland in the 1840's. In 1854 the 1:2,500 scale was adopted for mapping urban areas; these maps were used to update the 1:10,560 maps. The published date given therefore is often some years later than the surveyed date. Before 1938, all OS maps were based on the Cassini Projection, with independent surveys of a single county or group of counties, giving rise to significant inaccuracies in outlying areas. In the late 1940's, a Provisional Edition was produced, which updated the 1:10,560 mapping from a number of sources. The maps appear unfinished - with all military camps and other strategic sites removed. These maps were initially overprinted with the National Grid. In 1970, the first 1:10,000 maps were produced using the Transverse Mercator Projection. The revision process continued until recently, with new editions appearing every 10 years or so for urban areas.

Map Name(s) and Date(s)



Historical Map - Slice A



Order Details

Order Number: 178765757_1_1 Customer Ref:

National Grid Reference: 449580, 212410

Slice:

Site Area (Ha): Search Buffer (m): 1000

Site Details

Stratfield Farm, Oxford Road, KIDLINGTON, OX5 1DL

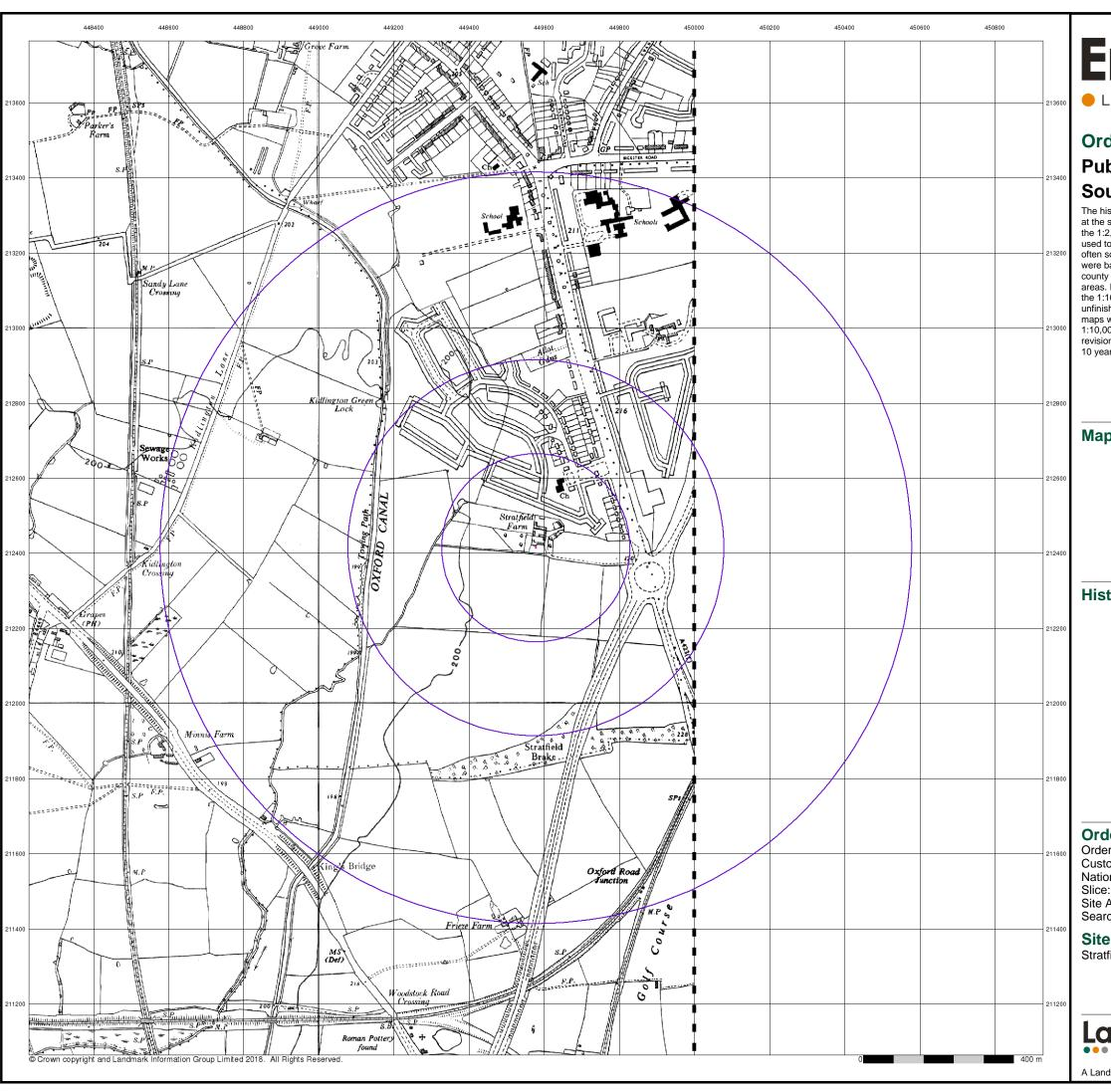


0844 844 9952 0844 844 9951

A Landmark Information Group Service v50.0 04-Sep-2018 Page 12 of 21

Fig.10:

1969 1:10,000-scale OS map



LANDMARK INFORMATION GROUP®

Ordnance Survey Plan Published 1969


Source map scale - 1:10,000

The historical maps shown were reproduced from maps predominantly held at the scale adopted for England, Wales and Scotland in the 1840's. In 1854 the 1:2,500 scale was adopted for mapping urban areas; these maps were used to update the 1:10,560 maps. The published date given therefore is often some years later than the surveyed date. Before 1938, all OS maps were based on the Cassini Projection, with independent surveys of a single county or group of counties, giving rise to significant inaccuracies in outlying areas. In the late 1940's, a Provisional Edition was produced, which updated the 1:10,560 mapping from a number of sources. The maps appear unfinished - with all military camps and other strategic sites removed. These maps were initially overprinted with the National Grid. In 1970, the first 1:10,000 maps were produced using the Transverse Mercator Projection. The revision process continued until recently, with new editions appearing every 10 years or so for urban areas.

Map Name(s) and Date(s)



Historical Map - Slice A



Order Details

Order Number: 178765757_1_1

Customer Ref:

National Grid Reference: 449580, 212410

Site Area (Ha): Search Buffer (m): 1000

Site Details

Stratfield Farm, Oxford Road, KIDLINGTON, OX5 1DL



0844 844 9952 0844 844 9951

A Landmark Information Group Service v50.0 04-Sep-2018 Page 14 of 21

Fig.11:

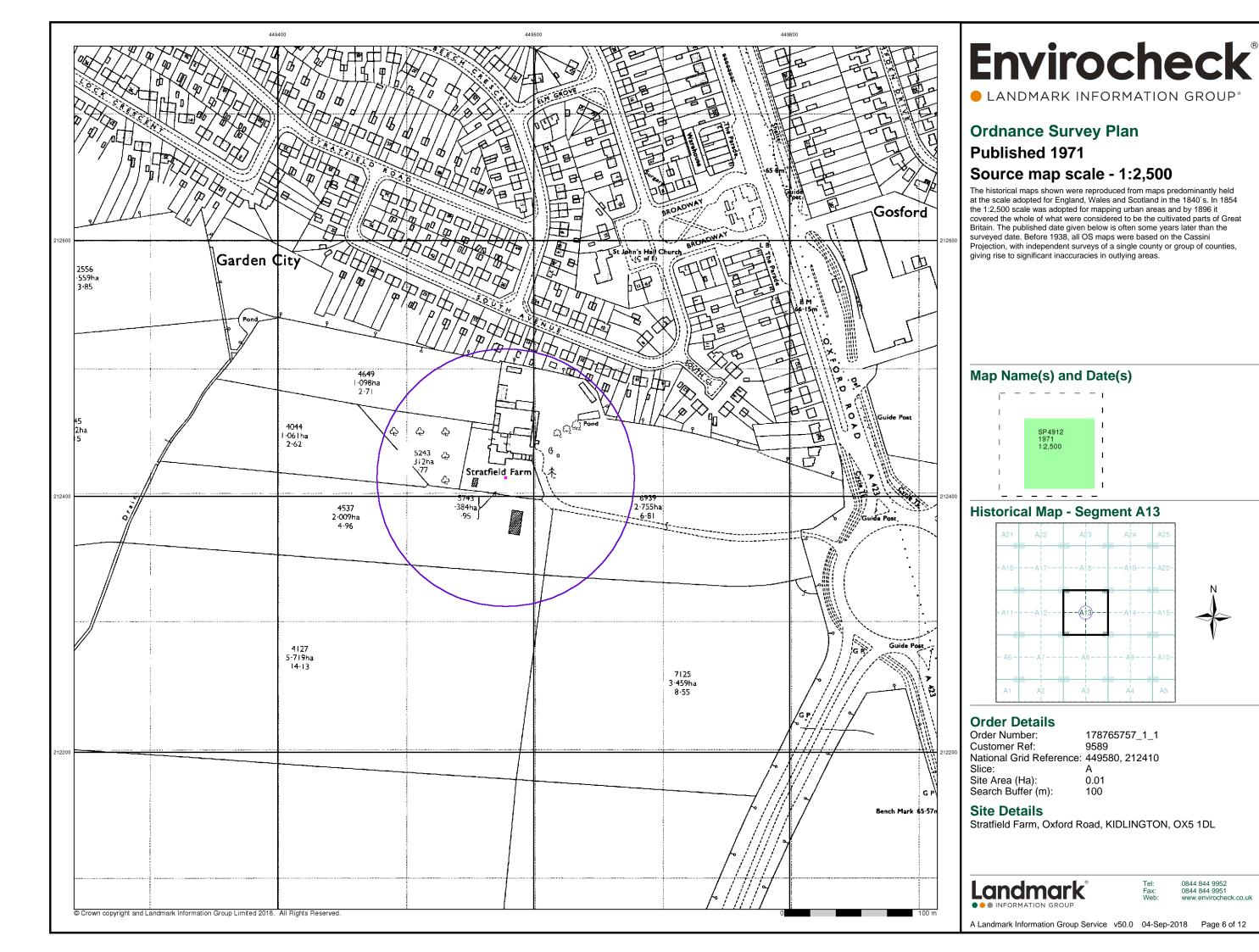
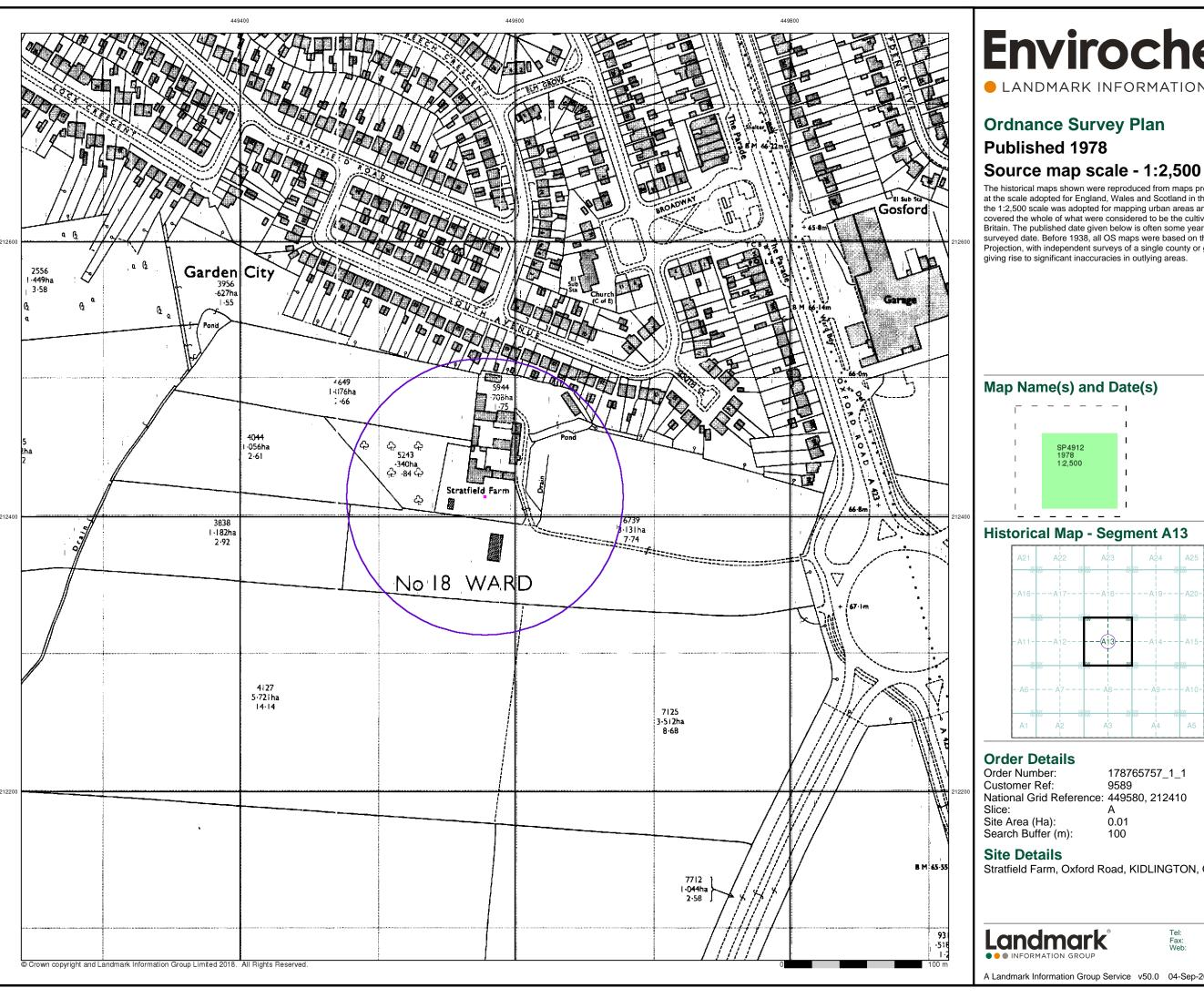


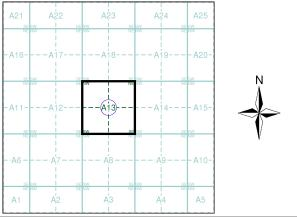
Fig.12:



LANDMARK INFORMATION GROUP®

Ordnance Survey Plan

The historical maps shown were reproduced from maps predominantly held at the scale adopted for England, Wales and Scotland in the 1840's. In 1854 the 1:2,500 scale was adopted for mapping urban areas and by 1896 it covered the whole of what were considered to be the cultivated parts of Great Britain. The published date given below is often some years later than the surveyed date. Before 1938, all OS maps were based on the Cassini Projection, with independent surveys of a single county or group of counties, giving rise to significant inaccuracies in outlying areas.



178765757_1_1

National Grid Reference: 449580, 212410

Stratfield Farm, Oxford Road, KIDLINGTON, OX5 1DL

0844 844 9951 www.envirocheck.co.uk

A Landmark Information Group Service v50.0 04-Sep-2018 Page 7 of 12

Appendix 1: Historic England Listed Building Description



STRATFIELD FARMHOUSE

List Entry Summary

This building is listed under the Planning (Listed Buildings and Conservation Areas) Act 1990 as amended for its special architectural or historic interest.

Name: STRATFIELD FARMHOUSE

List entry Number: 1220260

Location

STRATFIELD FARMHOUSE

The building may lie within the boundary of more than one authority.

County: Oxfordshire

District: Cherwell

District Type: District Authority

Parish: Kidlington

National Park: Not applicable to this List entry.

Grade: II

Date first listed: 26-Feb-1988

Date of most recent amendment: Not applicable to this List entry.

Legacy System Information

The contents of this record have been generated from a legacy data system.

Legacy System: LBS

UID: 394023

Asset Groupings

This list entry does not comprise part of an Asset Grouping. Asset Groupings are not part of the official record but are added later for information.

List entry Description

Summary of Building

Legacy Record - This information may be included in the List Entry Details.

Reasons for Designation

Legacy Record - This information may be included in the List Entry Details.

History

Legacy Record - This information may be included in the List Entry Details.

Details

KIDLINGTON SP41SE 3/66 Stratfield Farmhouse

- II Farmhouse. Early C19. Coursed-limestone rubble; hipped concrete tile roof; brick end stacks. L-plan with rear left wing. 2 storeys; symmetrical 3-window range. Semi-circular arch over 4-panelled door with fanlight. Keyed stone lintels over early C19 sashes with glazing bars. Rear outshut and rear left wing have early C19 beaded 4-panelled door and plank doors. Early C19 two-storey range to right with 3-light leaded casement to rear. Interior not inspected but likely to be of interest.

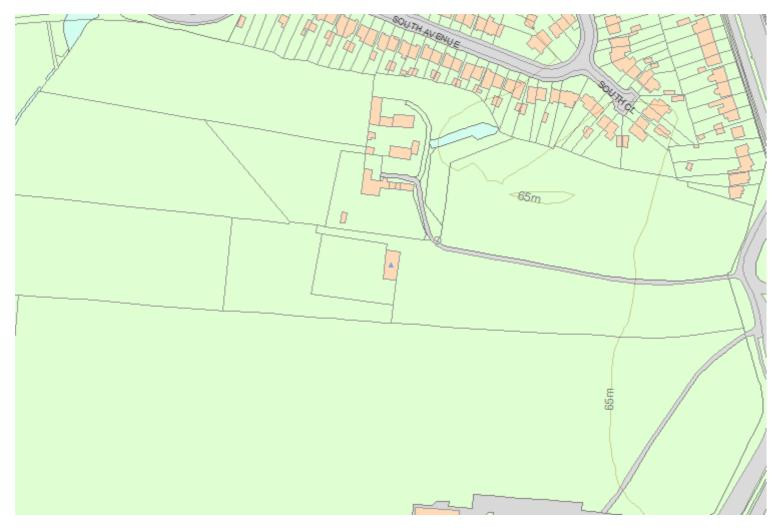
Listing NGR: SP4958412376

Selected Sources

Legacy Record - This information may be included in the List Entry Details

National Grid Reference: SP 49584 12376

Мар



© Crown Copyright and database right 2018. All rights reserved. Ordnance Survey Licence number 100024900.
© British Crown and SeaZone Solutions Limited 2018. All rights reserved. Licence number 102006.006.
Use of this data is subject to <u>Terms and Conditions (https://historicengland.org.uk/terms/website-terms-conditions/)</u>.

The above map is for quick reference purposes only and may not be to scale. For a copy of the full scale map, please see the attached PDF - <u>1220260 .pdf</u> (http://mapservices.HistoricEngland.org.uk/printwebservicehle/StatutoryPrintsvc/203241/HLE A4L Grade|HLE A3L Grade.pdf)

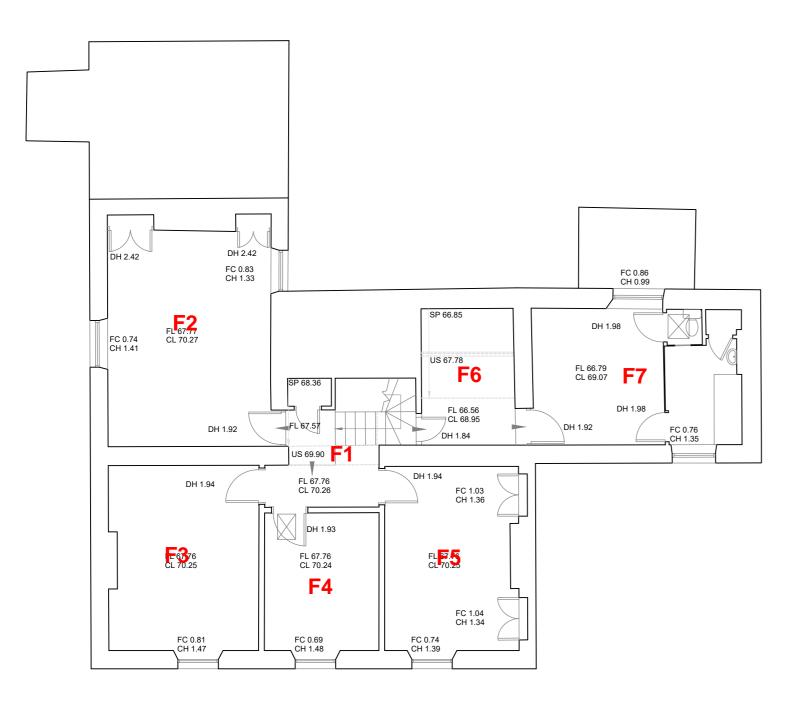
The PDF will be generated from our live systems and may take a few minutes to download depending on how busy our servers are. We apologise for this delay.

This copy shows the entry on 13-Sep-2018 at 11:29:37.

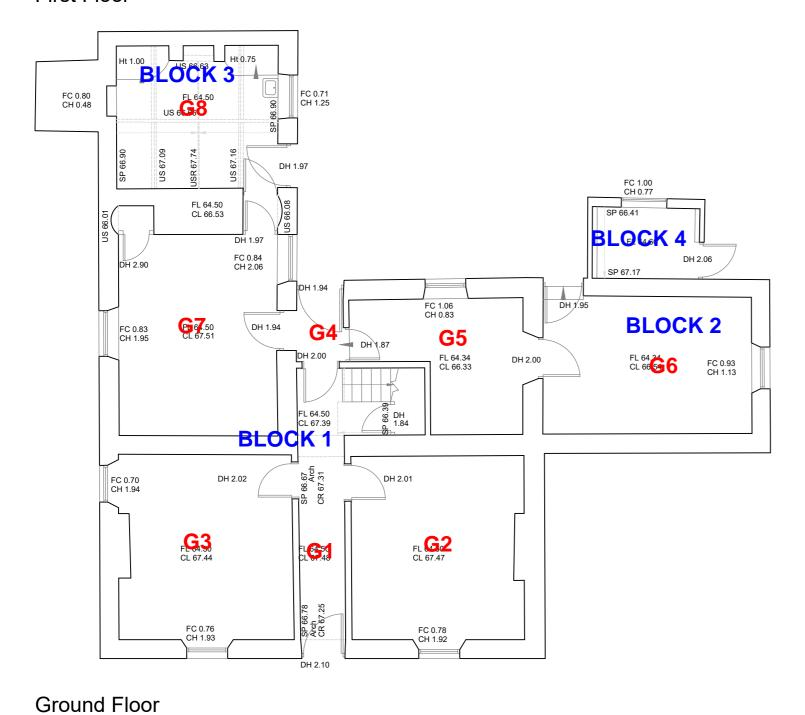
End of official listing

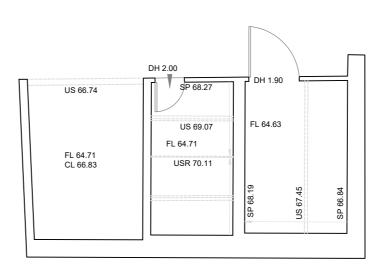
Appendix 2:


Floor plans with Block and Room identifiers and Site plan identifying Outbuildings A- $\mbox{\sc G}$



First Floor









Rainsborough Barns
Charlton
Banbury, Oxon
OX17 3DT
Tel: 01295 814417
Fax: 01295 814410

client

Manor Oak Homes

project

Stratfield Farm, Kidlington Floor Plans

| Drawn | Date | Checked | Date | Scale |
|-------|---------|---------|------|-----------|
| JG | 15/5/17 | | | 1:100 @A2 |

drawing no.

1215/3047/4

