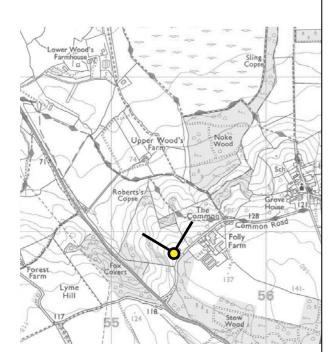


Viewpoint 15: View looking north-west from Common Road.



Sensitivity: Medium

This viewpoint is representative of long-distance views from users of the local road network on the approach to Beckley.



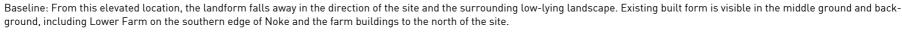






Magnitude:

Year 1 = Negligible



This view demonstrates how the mature vegetation to the west of Beckley screens some views towards the site from the higher ground. The majority of the western part of the site is heavily screened by intervening vegetation. Partial views are available towards the eastern part of the site, which are filtered somewhat by intervening vegetation.

Change: From this location, there are therefore likely to be filtered views of the upper extents of the solar panels and associated infrastructure. This will be somewhat filtered due to proposed mature planting alongside the southern and western edges of the development. The size and scale of change will be small and proportion of the view will be limited from this distance.

Significance:

Year 1 = Negligible adverse

Over time, proposed landscape planting will become more established and further screen views of the proposed solar farm.

Camera type	Nikon D3200 with 50mm lens (equivalent focal length)
Date	16th October 2020
Approx. grid ref	SP 55445 10836
Approx. elevation	+131m AOD
Distance to site	c. 2.58km
Approx. H FoV	60°

Year 15 = Negligible Year 15 = Negligible adverse Land at Manor Farm, Noke, Oxfordshire

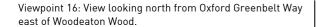
Fig. 7: Viewpoint Photographs

Drawing Ref: P19-2636_10 Client: Oxford New Energy_ Pegasus

: 03/02/21 Date Drawn by : CLW/NF Checked by : DRAFT



Approximate extent of main site area



Baseline: From this location, there are no views towards the site due to the rising landform away from the viewpoint location before falling towards the site and intervening mature vegetation.

Camera type	Nikon D3200 with 50mm lens (equivalent foca length)
Date	16th October 2020
Approx. grid ref	SP 54272 11127
Approx. elevation	+82m A0D
Distance to site	c. 1.86km
Approx. H FoV	60°

Year 1 = Nil

Year 15 = Nil

Magnitude:

This viewpoint is representative of long-distance views from users of the Oxford Greenbelt Way recreational route north of Elsfield.

Sensitivity: Very high









Significance: Year 1 = Nil Year 15 = Nil Land at Manor Farm, Noke, Oxfordshire

Fig. 7: Viewpoint Photographs

Drawing Ref: P19-2636_10 Client: Oxford New Energy Pegasus

: 03/02/21 : CLW/NF Date Drawn by

Change: Due to distance and intervening vegetation, from this location there are unlikely to be views of the proposed development.