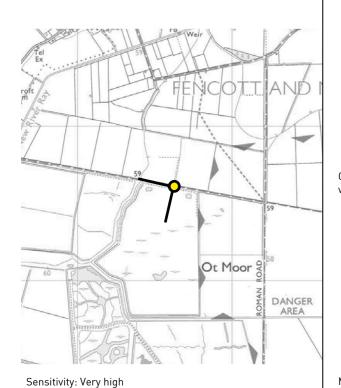


Viewpoint 12: View looking south-west from public bridleway east of Oddington.

Baseline: From this location, long-distance views towards the site are heavily screened by intervening mature vegetation. It should also be noted that this viewpoint is taken from a 'break' in the mature vegetation along this route.



Magnitude: Year 1 = Negligible



users of the local PRoW network within Otmoor.

This viewpoint is representative of long-distance views from

Year 15 = Negligible

Change: From this location, the landform remains relatively flat from this location towards the site and so there are unlikely to be views of the proposed development due to intervening mature vegetation. The size and scale of change will be very small and proportion of the view will be very limited from this distance.

> Significance: Year 1 = Neutral Year 15 = Neutral

Checked by : DRAFT Copyright Pegasus Planning Group Ltd. Crown copyright, All rights reserved. 2015 Emapsite Licence number 0100031673. Ordnance Survey Copyright Licence number 100042093. Promap Licence number 100020449. Pegasus accepts no liability for any use of this document other than for its original purpose, or by the original client, or following Pegasus' express agreement to such use. T 01285641717. www.pegasusgroup.co.uk

-Route of public bridleway

Camera type	Nikon D3200 with 50mm lens (equivalent foca length)
Date	16th October 2020
Approx. grid ref	SP 56640 14597
Approx. elevation	+57m A0D
Distance to site	c. 1.48km
Approx. H FoV	60°


Land at Manor Farm, Noke, Oxfordshire Fig. 7: Viewpoint Photographs Drawing Ref: P19-2636_10 Client: Oxford New Energy_

Date Drawn by

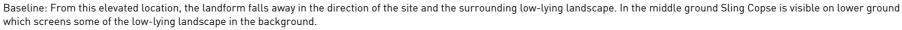
: 03/02/21 : CLW/NF

Pegasus





Viewpoint 13: View looking north-west from Oxfordshire Way north of Church Street.



The site is visible in the background above Sling Copse. The western part of the site is largely screened by intervening vegetation on the northern edge of Noke, however there are views of the eastern part of the site in the background.

It should be noted that views towards the site from the route of the Oxfordshire Way immediately south of this location are largely screened by intervening vegetation/built form in Beckley. Further north-west along this route the landform falls rapidly and so views are likely to be screened by Sling Copse. Therefore this view is only representative of a short section along the Oxfordshire Way.



Over time, proposed landscape planting will become more established and further screen views of the proposed solar farm as demonstrated by Appendix C Photomontages: Viewpoint 13 Photomontage View (Year 1).

Sensitivity: Very high

This viewpoint is representative of long-distance views from users of the Oxfordshire Way recreational route between

Beckley



Year 1 = Negligible to low Year 15 = Negligible

Magnitude:

Significance: Year 1 = Minor adverse Year 15 = Negligible adverse

Copyright Pegasus Planning Group Ltd. Crown copyright, All rights reserved. 2015 Emapsite Licence number 0100031673. Ordnance Survey Copyright Licence number 100020449. Pegasus accepts no liability for any use of this document other than for its original purpose, or by the original client, or following Pegasus' express agreement to such use. T 01285641717. www.pegasusgroup.co.

Camera type	Nik with (equ
Date	16tł 202
Approx. grid ref	SP
Approx. elevation	+95
Distance to site	c. 2
Approx. H FoV	60°

on D3200 h 50mm lens uivalent focal gth)

h October 20 56183 11591 5m AOD

2.59km

Land at Manor Farm, Noke, Oxfordshire Fig. 7: Viewpoint Photographs Drawing Ref: P19-2636_10 Client: Oxford New Energy_

Date Drawn bv Checked by : DRAFT

: 03/02/21 : CLW/NF

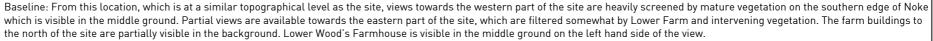


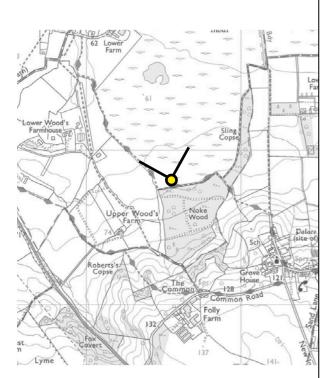


Copyright Pegasus Planning Group Ltd. Crown copyright, All rights reserved. 2015 Emapsite Licence number 100020449. Pegasus accepts no liability for any use of this document other than for its original purpose, or by the original client, or following Pegasus' express agreement to such use. T 01285641717. www.pegasusgroup.co.uk



Viewpoint 14: View looking north-west from Oxfordshire Way north of Noke Wood.





the north of the site are partially visible in the background. Lower Wood's Farmhouse is visible in the middle ground on the left hand side of the view.

opment. Any heavily filtered views will be within the context of existing built form in the middle ground and background. The size and scale of change will be low and proportion of the view will be limited from this distance.

Over time, proposed landscape planting will become more established and further screen views of the proposed solar farm.

Sensitivity: Very high

This viewpoint is representative of long-distance views from users of the Oxfordshire Way recreational route between



Year 1 = Negligible to low Year 15 = Negligible

Magnitude:

Significance: Year 1 = Minor adverse Year 15 = Negligible adverse

Copyright Pegasus Planning Group Ltd. Crown copyright, All rights reserved. 2015 Emapsite Licence number 0100031673. Ordnance Survey Copyright Licence number 100042093. Promap Licence number 100042093. Promap Licence number 100042093. Promap Licence number 0100031673. Ordnance Survey Copyright Licence number 100042093. Promap Licence number 01000031673. Ordnance Survey Copyright Licence number 0100020449. Pegasus accepts no liability for any use of this document other than for its original purpose, or by the original client, or following Pegasus' express agreement to such use. T 01285641717. www.pegasusgroup.co.

Camera type	Nikon D3200 with 50mm lens (equivalent foca length)
Date	16th October 2020
Approx. grid ref	SP 55536 11768
Approx. elevation	+69m A0D
Distance to site	c. 1.81km
Approx. H FoV	60°

Change: From this location, due to the similar topographical level of the viewpoint, views will be heavily filtered by proposed mature planting alongside the southern and eastern edge of the devel-

Land at Manor Farm, Noke, Oxfordshire Fig. 7: Viewpoint Photographs Drawing Ref: P19-2636_10 Client: Oxford New Energy_

Date Drawn bv Checked by : DRAFT

: 03/02/21 : CLW/NF

