

# Stratfield Farm, Kidlington (1005176)

## **Ecological Appraisal**

April 2022

Quality Management				
Client:	Manor Oak Homes			
Project:	Land at Stratfield Farm, Kidlington			
Report Title:	Ecological Appraisal			
Project Number:	1005176			
File Reference:	5176 EcoAp vf ND/CL			
Date:	25/04/2022			

#### Copyright

The copyright of this document remains with Aspect Ecology. All rights reserved. The contents of this document therefore must not be copied or reproduced in whole or in part for any purpose without the written consent of Aspect Ecology.

#### Confidentiality

This report may contain sensitive information relating to protected species. All records of Badger setts must remain confidential. Where this report is circulated publicly or uploaded to online planning portals, reference to Badger setts must be redacted and any maps pertaining to the locations of Badger setts removed from the document.

#### Legal Guidance

The information set out within this report in no way constitutes a legal opinion on the relevant legislation (refer to the relevant Appendix for the main provisions of the legislation). The opinion of a legal professional should be sought if further advice is required.

#### Liability

This report has been prepared for the exclusive use of the commissioning client and unless otherwise agreed in writing by Aspect Ecology no other party may use, or rely on the contents of the report. No liability is accepted by Aspect Ecology for any use of this report, other than for the purposes for which it was originally prepared and provided. No warranty, express or implied, is made as to the advice in this report. The content of this report is partly based on information provided by third parties; Aspect accepts no liability for any reliance placed on such information. This report is subject to the restrictions and limitations referenced in Aspect Ecology's standard Terms of Business.

#### **Contact Details**

Aspect Ecology Ltd Hardwick Business Park | Noral Way | Banbury | Oxfordshire OX16 2AF t 01295 279721 e info@aspect-ecology.com w www.aspect-ecology.com

## Contents

### Text:

Exec	utive Summary	1
1	Introduction	2
2	Methodology	3
3	Ecological Designations	. 14
4	Habitats and Ecological Features	. 16
5	Faunal Use of the Site	. 25
6	Mitigation Measures and Biodiversity Net Gains	. 40
7	Biodiversity Net Gain Assessment (BNGA)	. 45
8	Conclusions	. 47

#### Plans:

Plan 5176/ECO1	Site Location
Plan 5176/ECO2	Ecological Designations
Plan 5176/ECO3	Habitats and Ecological Features
Plan 5176/ECO4	Bat Survey Plan
Plan 5176/ECO5	GCN Pond Plan
Plan 5176/ECO6	Reptile Transect Plan
Appendices:	
Appendix 5176/1	Proposed Landscape Masterplan
Appendix 5176/2	Desktop Study Data

Appendix 5176/3	Evaluation Methodology

- Appendix 5176/4 Legislation Summary
- Appendix 5176/5 Relevant output from the DEFRA 3.0 Metric Calculation Tool



## **Executive Summary**

- i) Introduction. Aspect Ecology has been commissioned by Manor Oak Homes to undertake an Ecological Appraisal in respect of proposed development of land at Stratfield Farm, Kidlington.
- Proposals. The site is proposed for residential development and associated works, for which it is included as an allocation (Policy PR7b) within the Cherwell Local Plan 2011-2031 (Part 1) Partial Review (adopted September 2020).
- iii) Survey. The site was initially surveyed in May 2017, with further surveys undertaken subsequently in 2018 and 2021 based on standard extended Phase 1 methodology. In addition, a general appraisal of faunal species was undertaken to record the potential presence of any protected, rare or notable species, with specific surveys conducted in respect of bats, Badger, Great Crested Newt and reptiles.
- iv) Ecological Designations. The site itself is not subject to any statutory ecological designations. The nearest statutory designation to the site is Rushy Meadows Site of Special Scientific Interest (SSSI), located approximately 1.8km north west of the site. The nearest Local Wildlife Site (LWS) to the site is Meadows West of the Oxford Canal LWS, located approximately 250m south west of the site. In addition, the western field within the site lies within the Lower Cherwell Valley Conservation Target Area (CTA), associated with the adjacent canal corridor. The habitats within CTA will be retained and enhanced under the proposals. All other ecological designations in the surrounding area are physically well separated from the site and are therefore unlikely to be adversely affected by the proposals.
- v) Habitats. The site is dominated by arable farmland, with a variety of other habitats including mixed woodland, traditional orchard, hedgerows (and other boundary vegetation), grassland, scattered trees, waterbodies, dense scrub, buildings and hardstanding. The woodland, traditional orchard, hedgerows mature trees will be largely retained under the proposals. The remaining habitats within the site are not considered to form important ecological features and their loss to the proposals is of negligible significance, whilst further new habitats and habitat enhancements will be incorporated at the site as part of the proposals.
- vi) **Protected Species.** The site provides opportunities for a variety of protected species. In particular, roosting bats, nesting birds and common reptiles have been recorded within site. Appropriate mitigation measures are therefore set out in regard to these species, where appropriate.
- vii) **Enhancements.** The proposals present the opportunity to secure a number of ecological enhancements, including additional native tree planting, new roosting opportunities for bats, and more diverse nesting habitats for birds.
- viii) **Summary.** In summary, the proposals have sought to minimise impacts on biodiversity and subject to the implementation of appropriate avoidance, mitigation and compensation measures, it is considered unlikely that the proposals will result in significant harm.

## **1** Introduction

#### 1.1 Background and Proposals

- 1.1.1 Aspect Ecology has been commissioned by Manor Oak Homes to undertake an Ecological Appraisal in respect of proposed development of land at Stratfield Farm, Kidlington, centred at grid reference SP 495 124 (see Plan 5176/ECO1), hereafter referred to as 'the site'.
- 1.1.2 The site is proposed for residential development and associated works (see Appendix 5176/1), for which it is included as an allocation (Policy PR7b) within the Cherwell Local Plan 2011-2031 (Part 1) Partial Review (adopted September 2020).

#### 1.2 Site Overview

- 1.2.1 The site is located at the south of Kidlington, within the Cherwell District. The site is bounded to the north by existing residential development along Croxford Gardens and South Avenue, to the east by Oxford Road and associated roundabout junction, to the south by Stratfield Brake Sports Ground and Stratfield Brake Woodland Trust Reserve (WTR) and to the west by the Oxford Canal with farmland and a solar farm beyond.
- 1.2.2 The site itself is dominated by arable fields surrounded by grassland/ruderal field margins and intersected by hedgerows and wider belts of trees/scrub. Other habitats present include mixed woodland, orchard areas, semi-improved grassland, trees, waterbodies, scrub, hardstanding, buildings and associated amenity garden areas.

#### 1.3 **Purpose of the Report**

1.3.1 This report documents the methods and findings of the baseline ecology surveys and desktop study carried out in order to establish the existing ecological interest of the site, and subsequently provides an appraisal of the likely ecological effects of the proposals. The importance of the habitats and species present is evaluated. Where necessary, avoidance, mitigation and compensation measures are proposed so as to safeguard any significant existing ecological interest within the site and where appropriate, opportunities for ecological enhancement are identified with reference to national conservation priorities and local Biodiversity Action Plans (BAPs).

## 2 Methodology

#### 2.1 Desktop Study

- 2.1.1 In order to compile background information on the site and its immediate surroundings TVERC was originally contacted in 2017, with data requested on the basis of a search radius of 2km.
- 2.1.2 Information on statutory designations was obtained from the online Multi-Agency Geographic Information for the Countryside (MAGIC) database, which utilises data provided by Natural England, with an extended search radius (25km). In addition, the MAGIC database was searched to identify the known presence of any Priority Habitats within or adjacent the site. Relevant information is reproduced at Appendix 5176/2 and on Plan 5176/ECO2, where appropriate.
- 2.1.3 In addition, the Woodland Trust database was searched for any records of ancient, veteran or notable trees within or adjacent to the site.

#### 2.2 Habitat Survey

- 2.2.1 The site was initially surveyed in May 2017, in order to ascertain the general ecological value of the land contained within the boundaries of the site and to identify the main habitats and ecological features present. Further survey work was conducted at the site during September 2018 to 2021 in order to ensure that the information available remains accurate and up to date in regard to the habitats present.
- 2.2.2 The site was surveyed based on standard Phase 1 Habitat Survey methodology<sup>1</sup>, whereby the habitat types present are identified and mapped, together with an assessment of the species composition of each habitat. This technique provides an inventory of the basic habitat types present and allows identification of areas of greater potential which require further survey. Any such areas identified can then be examined in more detail through Phase 2 surveys. This method was extended, in line with the Guidelines for Preliminary Ecological Appraisal<sup>2</sup> to record details on the actual or potential presence of any notable or protected species or habitats.
- 2.2.3 Using the above method, the site was classified into areas of similar botanical community types, with a representative species list compiled for each habitat identified. The nomenclature used for plant species is based on the Botanical Society for the British Isles (BSBI) Checklist.

#### 2.3 Faunal Surveys

2.3.1 General faunal activity, such as mammals or birds observed visually or by call during the course of the surveys was recorded. Specific attention was also paid to the potential presence of any protected, rare or notable species, and specific surveys were undertaken in respect of bats, Badger *Meles meles*, amphibians (Great Crested Newt) and reptiles.

<sup>&</sup>lt;sup>1</sup> Joint Nature Conservation Committee (2010, as amended) 'Handbook for Phase 1 habitat survey: A technique for environmental audit.'

<sup>&</sup>lt;sup>2</sup> Chartered Institute for Ecology and Environmental Management (CIEEM) (2013) 'Guidelines for Preliminary Ecological Appraisal.'

Bats<sup>3</sup>

Visual Inspection Surveys

- 2.3.2 **Buildings.** Buildings within the site were subject to specific internal and external inspection surveys using ladders, torches and binoculars where necessary. Initial inspections were undertaken in May 2017, with further full internal and external inspection surveys undertaken in September 2018.
- 2.3.3 During the external inspections, particular attention was given to any potential roosting features or access points, such as broken or lifted roof tiles, lifted lead flashing, soffit boxes, weatherboarding or hanging tiles and for any external signs of use by bats such as accumulations of bat droppings or staining. Binoculars were used to inspect any inaccessible areas more closely where appropriate.
- 2.3.4 During the internal inspections, evidence for the presence of bats was searched for with particular attention paid to any loft voids and relevant potential roost features and locations, such as ridge boards, rafters, purlins, gable walls, and mortise joints. Specific searches were made for bat droppings that can indicate present or past use and extent of use, whilst other signs that can indicate the possible presence of bats were also searched for, e.g. presence of stained areas, feeding remains, corpses, etc.
- 2.3.5 **Trees**. Trees were assessed for their suitability to support roosting bats based on the presence of features such as holes, cracks, splits or loose bark. Suitability for roosting bats was rated based on relevant guidance<sup>4</sup> as:
  - Negligible;
  - Low;
  - Moderate; or
  - High.
- 2.3.6 Any potential roost features identified were also inspected for any signs indicating possible use by bats, e.g. staining, scratch marks, bat droppings, etc.

Dusk Emergence/ Dawn Re-entry Survey

- 2.3.7 Dusk emergence surveys were carried out on 2<sup>nd</sup> June and 6<sup>th</sup> July 2020, and a dawn re-entry survey was carried out on 23<sup>rd</sup> June 2020 to identify any bats roosting in the trees and buildings highlighted to have potential to support roosting bats.
- 2.3.8 Surveyors employed Echometer EM3, EM Touch, or Anabat Scout handheld bat detectors alongside BatBox Duet detectors (excluding for Anabat Scout detectors) to aid identification of any bats observed. An Infrared (IR) camera set-up, comprising a 1080p IR sensitive camera and two Evolva T38 IR lights, was deployed facing building B2 during the two dusk surveys, with locations shown on Plan 5176/ECO4. IR cameras allow the identification of precise roosting locations and confirm the number of any emerging / re-entering bats recorded. At dusk, surveyors and cameras were in position 15-30 minutes prior to sunset, remaining in place for approximately 2 hours. At dawn, surveyors were in place approximately 1 hour 30 minutes to 2 hours before sunrise and remained in place until 15

<sup>&</sup>lt;sup>3</sup> Surveys based on: English Nature (2004) 'Bat Mitigation Guidelines' and Collins, J. (ed.) (2016) 'Bat Surveys for Professional Ecologists: Good Practice Guidelines (3<sup>rd</sup> edn).' Bat Conservation Trust

<sup>&</sup>lt;sup>4</sup> Collins, J. (ed.) (2016) 'Bat Surveys for Professional Ecologists: Good Practice Guidelines (3<sup>rd</sup> edn).' Bat Conservation Trust



minutes after sunrise. This survey method aims to identify any roosting bats emerging from or returning to potential roost sites.

2.3.9 This survey work was carried out during suitable weather conditions, as set out in Tables 2.1 and 2.2 below.

Date	Start & end times & time of sunset	Structure reference / location	Equipment used	Weather	
02/06/2020	Start time: 21.01 End time: 23.16 Sunset: 21.16	B2, B6	Anabat Scout and 1080p IR sensitive camera with two Evolva T38 IR lights.	Dry, 5% cloud, BF1, 19°C	
Comments: Bu		by three surveyors atures of interest	s, while the IR camera was on Building B2.	used to cover the	
06/07/2020	Start time: 21.10 End time: 23.25 Sunset: 21.25	B2, B6	Bat Box Duet, Echo Meter EM Touch and 1080p IR sensitive camera with two Evolva T38 IR lights.	Dry, 5% cloud, BF0, 13°C	
<b>Comments</b> : Building B6 was surveyed by three surveyors, while the IR camera was used to cover the specific features of interest on Building B2.					

Table 2.1. Dusk survey details.

BF0 = calm, BF12 = hurricane force.

#### Table 2.2. Dawn survey details.

Date	Start & end times & time of sunrise	Structure reference / location	Equipment used	Weather	
23/06/2020	Start time: 03.15 End time: 05.02 Sunrise: 04.47	B6	Bat Box Duet, Echometer EM3 and Anabat Scout.	Dry, 0% cloud, BF1, 13°C	
Comments: This survey was undertaken by 3 surveyors.					

BF0 = calm, BF12 = hurricane force.

#### Activity Surveys

- 2.3.10 Walked transect surveys were undertaken between July and September 2021 to ascertain the level of usage of the site by foraging or commuting bats. This survey method involves walking planned transect routes with key listening points, specifically covering habitats/features with particular potential for commuting or foraging bats. Echometer EM3 and Anabat Scout handheld bat detectors were employed (alongside BatBox Duet detectors in the case of Echometer EM3) to aid identification of any bats observed. Each transect was walked from approximately 15 minutes prior to sunset, for 2-3 hours, with a minimum 3 minute stop at each listening point.
- 2.3.11 This survey work was carried out during suitable weather conditions, as set out in Table 2.3 below.



Table 2.3. Dusk walked	l transect survey details.
------------------------	----------------------------

Date Start & end times & time of sunset		Equipment used	Weather
08/07/2021	Start time: 21.23 End time: 23.27 Sunset: 21.23	Anabat Scout.	Dry, 50% cloud, BF0, 20°C
27/08/2021	Start time: 20.03 End time: 22.08 Sunset: 20.03	Bat Box Duet, Echo Meter EM3	Dry, 100% cloud, BF2, 17°C
29/09/2021	Start time: 18.47 End time: 20.47 Sunset: 18.47	Anabat Scout.	Dry, 10% cloud, BF1, 13°C

BF0 = calm, BF12 = hurricane force

- 2.3.12 Automated static detector surveys were also carried out in 2021, during which a Song Meter 2 (SM2) detector was positioned at a single location within the site between 8<sup>th</sup> and 15<sup>th</sup> July, 27<sup>th</sup> August and 1<sup>st</sup> September and 29<sup>th</sup> September and 6<sup>th</sup> October, in order to record any bat activity. On each occasion, the detector was placed at a single location within the centre of the site as shown at plan 5176/ECO4.
- 2.3.13 The detectors were set to switch on approximately 30 minutes before sunset and switch off approximately 30 minutes after sunrise. The weather conditions during the static detector surveys are provided in Table 2.4 below.

Survey Date	Min Wind (BF)	Max Wind (BF)	Max Temp( <sup>c</sup> )	Min Temp( <sup>c</sup> )	Precipitation
08/07/2021	1	3	19	14	0
09/07/2021	2	3	17	12	0
10/07/2021	1	1	16	12	0
11/07/2021	1	3	15	14	0
12/07/2021	0	2	18	10	0
13/07/2021	1	2	18	12	Brief drizzle around midnight
14/07/2021	0	2	19	9	0
15/07/2021	1	2	17	8	0
27/08/2021	0	3	16	8	0
28/08/2021	1	2	17	7	0
29/08/2021	2	3	16	13	0
30/08/2021	2	3	16	13	0
31/08/2021	2	3	15	13	0
01/09/2021	2	4	17	13	0
29/09/2021	1	4	13	5	0
30/09/2021	4	5	16	15	Mostly dry, occasional brief showers
01/10/2021	2	3	13	6	0
02/10/2021	2	2	14	9	0
03/10/2021	3	4	14	10	0
04/10/2021	2	5	13	10	One brief light shower
05/10/2021	2	4	13	9	0
06/10/2021	1	3	14	11	0

 Table 2.4. Automated detector survey details. BF0 = calm, BF12 = hurricane force

Information approximated from daily historic data records at <u>www.timeanddate.com</u>, using Benson weather station.

#### Analysis of Bat Survey Recordings

2.3.14 All bat calls were analysed using Analook W v4.4a to verify the species recorded during the survey work. Where recordings could not be reliably attributed to species (such as for *Myotis* species) or where overlaps between otherwise distinguishable species occur (such as in Pipistrelle bat calls around 40kHz or 50kHz) calls were identified to genus level; in the case of calls which could not be distinguished between *Nyctalus* sp. and Serotine, these have been labelled as 'big bat' species.

Badger<sup>5</sup>

- 2.3.15 A detailed Badger survey was carried out in May 2017, with further update surveys carried out in September 2018 and updated in July and August 2021. The survey comprised two main elements. The first element involved searching for evidence of Badger setts.
- 2.3.16 The second element involved searching for signs of Badger activity such as well-worn paths and push-throughs, snagged hair, footprints, latrines and foraging signs, so as to build up a picture of any use of the site by Badger.

Reptiles<sup>6</sup>

- 2.3.17 Given the presence of potentially suitable reptile habitat within the site, specific survey work was undertaken to establish the presence or likely absence of common reptile species during April to June 2020.
- 2.3.18 A total of 105 50x50cm sheets of thick roofing felt were placed within suitable areas across the site to act as artificial refugia. The refugia, or 'tins', provide shelter and heat up more quickly than their surroundings in the morning and can remain warmer than their surroundings in the late afternoon. Being ectothermic (cold blooded), reptiles use them to bask under and raise their body temperature, which allows them to forage earlier and later in the day. Therefore, checking the refugia at appropriate times of the day (morning and evening) enables the presence/absence of common reptiles to be determined.
- 2.3.19 The refugia remained undisturbed for approximately 1-2 weeks to allow reptiles to find and start using them. Following this initial bedding-in period, refugia were checked at appropriate times of the day on seven occasions during suitable weather conditions, as set out below in Table 2.5.

	Weather Conditions						
Survey Date	Wind (BF)	Temp(°)	Cloud Cover (%)	Precipitation			
14/04/2020	3	10	25	Dry			
20/04/2020	1	11	5	Dry			
27/04/2020	1	17	80	Dry			
05/05/2020	4	14	40	Dry			
11/05/2020	3	11	55	Dry			
15/05/2020	3	16	75	Dry			
02/06/2020	1	19	0	Dry			

Table 2.5. Reptile Survey dates and weather conditions during reptile survey work undertaken at the site.

BF0 = calm, BF12 = hurricane force

<sup>&</sup>lt;sup>5</sup> Based on: Mammal Society (1989) 'Occasional Publication No. 9 – Surveying Badgers'

<sup>&</sup>lt;sup>6</sup> Surveys based on: Froglife Advice Sheet 10 (1999) 'Reptile Survey - an introduction to planning, conducting and interpreting surveys for snake and lizard conservation.'



2.3.20 In addition, reptiles basking in the open or partial cover were actively searched for in suitable locations across the site through direct observation. Existing natural objects (e.g. logs and rocks) and artificial refugia (e.g. debris, tyres, etc.) were also searched, where these were present/encountered during individual survey visits, for reptiles or evidence of reptiles (e.g. sloughed skin).

#### Great Crested Newt (Triturus cristatus)

#### Habitat Suitability Index (HSI)

- 2.3.21 As a first step in identifying the potential presence of Great Crested Newt at the site, a Habitat Suitability Index (HSI) study was undertaken of all relevant water bodies within 250m of the site boundary (based on a review of Ordnance Survey mapping and satellite imagery). Guidance set out within Natural England's Method Statement template, to be used when applying for a Great Crested Newt development licence, states that surveys of ponds within 500m of the site boundary are only required when '(a) data indicates that the pond(s) has potential to support a large Great Crested Newt population, (b) the footprint contains particularly favourable habitat, (c) the development would have a substantial negative effect on that habitat and (d) there is an absence of dispersal barriers.' Given that in this instance, none of the four points listed above are applicable to the site, it is considered that survey of ponds within 500m of the site boundary is not required, and that survey of ponds within 250m represents adequate survey effort.
- 2.3.22 An HSI study is used to assess the potential of water bodies to support Great Crested Newt. It is undertaken by attributing a score to a number of factors that can affect the presence or absence of this species. Ten factors are utilised in an HSI assessment, as described below:
  - *SI1 Location*. The location of the water body within Great Britain;
  - *SI2 Pond area.* The size of the water body;
  - SI3 Permanence. How often the water body dries out;
  - *SI4 Water Quality.* The water quality, based primarily on invertebrate diversity;
  - SI5 Shade. The percentage of the perimeter of the water body that is shaded;
  - SI6 Fowl. The presence or absence of water fowl;
  - *SI7 Fish.* The presence or absence of fish;
  - *SI8 Pond Count.* The number of water bodies within 1km of the surveyed water body (not counting those on the far side of major barriers such as roads);
  - *SI9 Terrestrial*. The quality of terrestrial habitat surrounding the water body; and
  - *SI10 Macrophytes.* The percentage cover of the surface area of the water body covered by macrophytes (aquatic plants).
- 2.3.23 The overall suitability of the water body is then determined by entering these figures into an equation devised by Oldham *et al.* (2000)<sup>7</sup>. The suitability of water bodies is classed into one of five categories, either 'poor', 'below average', 'average', 'good' or 'excellent'.
- 2.3.24 This HSI study was undertaken in line with the guidelines developed by Oldham *et al.* and subsequently adapted by ARG UK (2010)<sup>8</sup>. A suitably experienced ecologist undertook the

<sup>&</sup>lt;sup>7</sup> Oldham RS, Keeble J, Swan MJS & Jeffcote M (2000) 'Evaluating the suitability of habitat for the Great Crested Newt (Triturus cristatus)'. Herpetological Journal 10 (4), 143-155

<sup>&</sup>lt;sup>8</sup> Amphibian & Reptile Groups of the UK (2010) 'ARG UK Advice Note 5: Great Crested Newt Habitat Suitability Index'

assessment in line with these guidelines, with the study also supplemented by desktop research where appropriate.

Environmental DNA (eDNA)

2.3.25 An initial eDNA survey was carried out in 2017 to determine the presence/absence of Great Crested Newt within one of the on-site ponds (P1) as well as the on-site ditch D1 (see Plan 5176/ECO5). Water samples were collected in May 2017 following the procedure outlined in the methods manual prepared for DEFRA by Biggs *et al.* (2014)<sup>9</sup>. The survey fell within the acceptable seasonal window set out by Natural England (15<sup>th</sup> April to 30<sup>th</sup> June)<sup>10</sup>. A further eDNA survey of the on-site ponds P1 and P2, and ditch D1 was undertaken in June 2020 in order to provide updated results. Samples were collected by suitably licensed Aspect Ecology staff. The water samples were sent for laboratory analysis which was conducted by 'Fera' and also followed the procedure set out by Biggs *et al.* (2014)<sup>14</sup>.

#### 2.4 Survey Constraints and Limitations

- 2.4.1 All of the species that occur in each habitat would not necessarily be detectable during survey work carried out at any given time of the year, since different species are apparent during different seasons. The Phase 1 habitat survey was undertaken within the optimal season therefore allowing a robust assessment of habitats and botanical interest across the site.
- 2.4.2 Attention was paid to the presence of any invasive species listed under Schedule 9 of the Wildlife and Countryside Act 1981 (as amended). However, the detectability of such species varies due to a number of factors, e.g. time of year, site management, etc., and hence the absence of invasive species should not be assumed even if no such species were detected during the Phase 1 survey.
- 2.4.3 Due to very warm weather conditions, the final reptile survey was undertaken at 19°<sup>c</sup> (above the optimal temperature range of 9-18°c<sup>11</sup>). Nonetheless, the remaining six reptile surveys were within the optimal temperature range and given the temperature during the final survey was only marginally above optimal, the reptile surveys are deemed adequate.
- 2.4.4 Densely vegetated habitats within the site have the potential to reduce the detectability of field signs for faunal species such as Badger. A detailed survey was able to be completed and, whilst dense scrub vegetation is present within the site, it is considered that the survey results do provide an accurate baseline to assess the potential for impacts on Badger under the development proposals, particularly given the numerous survey visits and considerable time period over which the surveys took place.

#### 2.5 Ecological Evaluation Methodology

2.5.1 The evaluation of ecological features and resources is based on professional judgement whilst also drawing on the latest available industry guidance and research. The approach taken in this report is based on that described by the Chartered Institute of Ecology and

<sup>&</sup>lt;sup>9</sup> Biggs J., Ewald N., Valentini A., Gaboriaud C., Griffiths R.A., Foster J., Wilkinson J., Arnett A., Williams P. and Dunn F. (2014). 'Analytical and methodological development for improved surveillance of the Great Crested Newt. Appendix 5. Technical advice note for field and laboratory sampling of great crested newt (Triturus cristatus) environmental DNA'. Freshwater Habitats Trust, Oxford.

<sup>&</sup>lt;sup>10</sup> Natural England (2015) 'Great crested newts: surveys and mitigation for development projects. Standing advice for local planning authorities who need to assess the impacts of development on great crested newts'. Last updated at www.gov.uk on 24/12/2015.

<sup>&</sup>lt;sup>11</sup> Ibid., 6.

Environmental Management (CIEEM, 2018)<sup>12</sup>, which involves identifying 'important ecological features' within a defined geographical context (i.e. international, national, regional, county, district, local or site importance). For full details refer to Appendix 5176/3.

#### 2.6 **National Policy Approach to Biodiversity in the Planning System**

- 2.6.1 The National Planning Policy Framework (NPPF)<sup>13</sup> describes the Government's national policies on 'conserving and enhancing the natural environment' (Chapter 15). NPPF is accompanied by Planning Practice Guidance on 'Biodiversity, ecosystems and green infrastructure' and ODPM Circular 06/2005<sup>14</sup>.
- 2.6.2 NPPF takes forward the Government's strategic objective to halt overall biodiversity loss<sup>15</sup>, as set out at Paragraph 174, which states that planning policies and decisions should contribute to and enhance the natural and local environment by:

*'minimising impacts on and providing net gains for biodiversity, including by establishing coherent ecological networks that are more resilient to current and future pressures'* 

2.6.3 The approach to dealing with biodiversity in the context of planning applications is set out at Paragraph 180:

'When determining planning applications, local planning authorities should apply the following principles:

- a) if significant harm to biodiversity resulting from a development cannot be avoided (through locating on an alternative site with less harmful impacts), adequately mitigated, or, as a last resort, compensated for, then planning permission should be refused;
- b) development on land within or outside a Site of Special Scientific Interest, and which is likely to have an adverse effect on it (either individually or in combination with other developments), should not normally be permitted. The only exception is where the benefits of the development in the location proposed clearly outweigh both its likely impact on the features of the site that make it of special scientific interest, and any broader impacts on the national network of Sites of Special Scientific Interest;
- c) development resulting in the loss or deterioration of irreplaceable habitats (such as ancient woodland and ancient or veteran trees) should be refused, unless there are wholly exceptional reasons and a suitable compensation strategy exists; and
- d) development whose primary objective is to conserve or enhance biodiversity should be supported; while opportunities to improve biodiversity in and around developments should be integrated as part of their design, especially where this can secure measurable net gains for biodiversity or enhance public access to nature where this is appropriate.'

<sup>&</sup>lt;sup>12</sup> CIEEM (2018) '*Guidelines for Ecological Impact Assessment in the UK and Ireland: Terrestrial, Freshwater, Coastal and Marine'*, ver. 1.1, Chartered Institute of Ecology and Environmental Management, Winchester

<sup>&</sup>lt;sup>13</sup> Ministry of Housing, Communities & Local Government (2021) '*National Planning Policy Framework*'

<sup>&</sup>lt;sup>14</sup> ODPM (2006) 'Circular 06/2005: Planning for Biodiversity and Geological Conservation – A Guide to Good Practice'

<sup>&</sup>lt;sup>15</sup> DEFRA (2011) 'Biodiversity 2020: A strategy for England's wildlife and ecosystem services'



- 2.6.4 The above approach encapsulates the 'mitigation hierarchy' described in British Standard BS 42020:2019<sup>16</sup>, which involves the following step-wise process:
  - Avoidance avoiding adverse effects through good design;
  - **Mitigation** where it is unavoidable, mitigation measures should be employed to minimise adverse effects;
  - **Compensation** where residual effects remain after mitigation it may be necessary to provide compensation to offset any harm; and
  - **Enhancement** planning decisions often present the opportunity to deliver benefits for biodiversity, which can also be explored alongside the above measures to resolve potential adverse effects.
- 2.6.5 The measures for avoidance, mitigation, compensation and enhancement should be proportionate to the predicted degree of risk to biodiversity and to the nature and scale of the proposed development (BS 42020:2019, section 5.5).

#### 2.7 Local Policy

#### Cherwell Local Plan 2011 – 2031

- 2.7.1 Planning policies of relevance to ecology at the site can be found within the Cherwell Local Plan 2011 2031, which sets out an overall strategy to guide development across the district until 2031, and was formally adopted by Cherwell District Council on 20 July 2015 (Policy Bicester 13 being re-adopted on 19 December 2016). The following policies of the Local Plan are of particular relevance to ecology:
- 2.7.2 **Policy ESD 10: Protection and Enhancement of Biodiversity and the Natural Environment** states:

'Protection and enhancement of biodiversity and the natural environment will be achieved by the following:

- In considering proposals for the development, a net gain in biodiversity will be sought by protecting, managing, enhancing and extending existing resources, and by creating new resources
- The protection of trees will be encouraged, with an aim to increase the number of trees in the District
- The reuse of soils will be sought
- If significant harm resulting from a development cannot be avoided (through locating on an alternative site with less harmful impacts), adequately mitigated, or as a last resort, a compensated for, then development will not be permitted.
- Development which would result in damage to or loss of a site of international value will be subject to the Habitats Regulations Assessment process and will not be permitted unless it can be demonstrated that there will be no likely significant effects on the international site or that effects can be mitigated
- Development which would result in damage or loss of a site of biodiversity or geological value of national importance will not be permitted unless the benefits of the development clearly outweigh the harm it would cause to the site and the wider national network of SSSIs and the loss can be mitigated to achieve a net gain in biodiversity/geodiversity

<sup>&</sup>lt;sup>16</sup> British Standards Institution (2013) 'Biodiversity – Code of practice for planning and development', BS 42020:2019



- Development which would result in damage to or loss of a site of biodiversity or geological value of regional or local importance including habitats of species of principle importance for biodiversity will not be permitted unless the benefits of the development clearly outweigh the harm it would cause to the site, and the loss can be mitigated to achieve a net gain in biodiversity/geodiversity
- Development proposals will be expected to incorporate features to encourage biodiversity, and retain and where possible enhance existing features of nature conservation value within the site. existing ecological networks should be identified and maintained to avoid habitat fragmentation, and ecological corridors should form an essential component of green infrastructure provision in association with new development to ensure habitat connectivity
- Relevant habitat and species surveys and associated reports will be required to accompany planning applications which may affect a site, habitat or species of known or potential ecological value
- Air quality assessments will also be required for development proposals that would be likely to have a significantly adverse impact on biodiversity by generating an increase in air pollution
- Planning conditions/obligations will be used to secure net gains in biodiversity by helping to deliver Biodiversity Action Plan targets and/or meeting the aims of Conservation Target Areas. Developments for which these are the principal aims will be viewed favourable
- A monitoring and management plan will be required for biodiversity features on site to ensure their long term suitable management.'

#### 2.7.3 **Policy ESD 11: Conservation Target Areas** states:

Where development is proposed within or adjacent to a Conservation Target Area biodiversity surveys and a report will be required to identify constraints and opportunities for biodiversity enhancement. Development which would prevent the aims of a Conservation Target Area being achieved will not be permitted. Where there is potential for development, the design and layout of the development, planning conditions or obligations will be used to secure biodiversity enhancement to help achieve the aims of the Conservation Target Area.'

#### 2.7.4 **Policy ESD 17: Green Infrastructure states:**

The District's green infrastructure network will be maintained and enhanced through the following measures:

- Pursuing opportunities for joint working to maintain and improve the green infrastructure network, whilst protecting sites of importance for nature conservation
- Protecting and enhancing existing sites and features forming part of the green infrastructure network and improving sustainable connectivity between sites in accordance with policies on supporting amodal shift in transport (Policy SLE4: Improved Transport and Connections), open space, sport and recreation (Policy BSC10: Open Space, Outdoor Sport and Recreation Provision), adapting to climate change (PolicyESD1: Mitigating and Adapting to Climate Change), SuDS (Policy ESD7: Sustainable Drainage Systems (SuDS)), biodiversity and the natural environment (Policy ESD10: Protection and Enhancement of Biodiversity and the Natural Environment), Conservation Target Areas (Policy ESD11: Conservation Target Areas), heritage assets (Policy ESD15) and the Oxford Canal (Policy ESD16)
- Ensuring that green infrastructure network considerations are integral to the planning of new development. Proposals should maximise the opportunity to maintain and

extend green infrastructure links to form a multi-functional network of open space, providing opportunities for walking and cycling, and connecting the towns to the urban fringe and the wider countryside beyond

• All strategic development sites (Section C: 'Policies for Cherwell's Places') will be required to incorporate green infrastructure provision and proposals should include details for future management and maintenance.

Cherwell Local Plan 2011-2031 (Part 1) Partial Review (adopted September 2020)

2.7.5 In addition, as stated above, the site is allocated for residential development under policy PR7b within the Cherwell Local Plan 2011-2031 (Part 1) Partial Review (adopted September 2020).

## **3** Ecological Designations

### 3.1 Statutory Designations

#### **Description**

- 3.1.1 The statutory designations of ecological importance that occur within the local area around the site are shown on Plan 5716/ECO2.
- 3.1.2 The nearest statutory designation to the site is Rushy Meadows Site of Special Scientific Interest (SSSI), which is located approximately 1.8km north west of the site. This SSSI is designated on the basis of the unimproved grassland adjacent to the Oxford Canal, supporting rich meadow and fen communities. The SSSI also supports a fine *Cynosurus cristatus-Centaurea nigra* meadow and pasture community, while a balancing reservoir is also present, supporting uncommon species such as marsh arrow-grass *Triglochin palustris*. The SSSI also supports notable bird species including include breeding Grasshopper Warbler *Locustella naevia* and Snipe *Gallinago gallinago*, and over-wintering Water-rail *Rallus aquaticus*. The next nearest statutory designation to the site is Oxford Meadows Special Area of Conservation (SAC)/The Pixy and Yarnton Meads SSSI, which is located approximately 1.9km south west of the site. The SAC is designated on the basis of the lowland hay meadows present, and for the presence of Creeping Marshwort *Apium repens*, whilst the SSSI is designated on the basis of the natural grassland present.
- 3.1.3 Natural England has developed Impact Risk Zones (IRZs) as an initial tool to help assess the risk of developments adversely affecting SSSIs, taking into account the type and scale of developments. The site is located within IRZs apparently in relation to both Rushy Meadows SSSI and The Pixy and Yarnton Meads SSSI, but these IRZs do not relate to residential development.

#### **Evaluation**

3.1.4 The site itself is not subject to any statutory ecological designations. All statutory ecological designations in the surrounding area are well removed and separated from the site, whilst the site is not located within any identified IRZs of relevance to new residential development. As such, and given the nature and scale of the proposals, identified statutory ecological designations are unlikely to be adversely affected by the proposals.

#### 3.2 Non-statutory Designations

#### **Description**

- 3.2.1 The non-statutory designations of nature conservation interest that occur within the local area are shown on Plan 5176/ECO2.
- 3.2.2 The nearest Local Wildlife Site (LWS) to the site is Meadows West of the Oxford Canal Local Wildlife Site (LWS), which is located approximately 250m south west of the site. The LWS is designated on the basis of the two fields containing lowland meadow and fen and bordered by species rich hedges.
- 3.2.3 The western field within the site is located within the Lower Cherwell Valley Conservation Target Area (CTA), which extends along the adjacent canal corridor. In addition, Stratfield Brake, located immediately south of the site, forms a Woodland Trust Reserve (WTR) which is therefore of identified ecological importance. The WTR includes both mature and recently



planted woodland. The reserve also contains grazed, open wetland and grassland habitats managed for wildlife value.

#### **Evaluation**

3.2.4 The western field within the site lies within a Lower Cherwell Valley CTA. Such areas are identified to act as target areas for habitat management and restoration in order to provide strategic ecological improvement. In addition, the southern site boundary at the western end of the site, (associated with the CTA) is located adjacent to an area of wetland and grassland within Stratfield Brake WTR. The site layout has therefore been designed to focus the open space and green infrastructure in these areas, as described at Chapter 6 below.

All other non-statutory designations in the surrounding area are sufficiently removed from the site and/or separated by existing development and given the nature and scale of the proposals, these designations are unlikely to be affected.

#### 3.3 **Priority Habitats, Ancient Woodland and Notable Trees**

#### Description

3.3.1 There are no records of any notable or veteran trees, or ancient woodland within or adjacent to the site. Information on the MAGIC database identifies the presence of an area of 'Traditional Orchard' habitat within the centre of the site. This is discussed further below at Chapter 4, in relation to habitats present within the site.

#### **Evaluation**

3.3.2 As set out above, the site is identified within the MAGIC database to include an area of traditional orchard. This is discussed further at Chapter 4 below, albeit the orchard habitat present will be fully retained, protected and enhanced, including through the incorporation of suitable long-term management measures under the proposals. Subject to the implementation of appropriate mitigation measures (as discussed below at Chapter 4 and Chapter 6) it is unlikely that any Priority Habitats or any notable or veteran trees will be significantly affected by the proposals. On the contrary, the proposed development offers the opportunity to secure long-term suitable management and extension of the existing Traditional Orchard, of benefit to wildlife.

#### 3.4 **Summary**

3.4.1 In summary, the site itself is not subject to any statutory or non-statutory ecological designations and, subject to the implementation of appropriate mitigation measures (as described above), it is unlikely that any such designations in the surrounding area will be significantly affected by the proposals. Further, the proposals have been designed in order to protect and enhance the habitats located within the CTA, along with identified priority habitats (traditional orchard), whilst providing appropriate buffers and safeguards in order to similarly protect the habitats within the adjacent offsite Stratfield Brake WTR.

## 4 Habitats and Ecological Features

#### 4.1 Background Records

4.1.1 No specific records of any protected, rare or notable plant species from within or immediately adjacent to the site are included within the information returned from the Records Centre. A number of records of notable plant species were returned from TVERC, including the Wildlife and Countryside Act 1981 Species Bluebell *Hyacinthoides non-scripta*, the Priority Species Marsh Stitchwort, *Stellaria palustris*, and Tubular Water-dropwort *Oenanthe fistulosa* and the Great Britain Red Listed species Pale St John's-wort *Hypericum montanum*, dating between 2004 and 2015. None of these species were recorded within the site was recorded during the survey work undertaken.

#### 4.2 **Overview**

- 4.2.1 The habitats and ecological features present within the site are described below and evaluated in terms of whether they constitute an important ecological feature and their level of importance, taking into account the status of habitat types and the presence of rare plant communities or individual plant species of elevated interest. The likely effects of the proposals on the habitats and ecological features are then assessed. The value of habitats for the fauna they may support is considered separately in Chapter 5 below.
- 4.2.2 The following habitats/ecological features were identified within/adjacent to the site:
  - Arable;
  - Semi-improved Grassland;
  - Orchard;
  - Hedgerows;
  - Woodland, Scrub and Trees;
  - Waterbodies;
  - Buildings, Hardstanding and Associated Features; and
  - Invasive Species.
- 4.2.3 The locations of these habitat types and features are illustrated on Plan 5176/ECO3 and described in detail below.

#### 4.3 **Priority Habitats**

- 4.3.1 Section 40 of the Natural Environment and Rural Communities (NERC) Act 2006 places duties on public bodies to have regard to the conservation of biodiversity in the exercise of their normal functions. In particular, Section 41 of the NERC Act requires the Secretary of State to publish a list of habitats which are of principal importance for conservation in England. This list is largely derived from the 'Priority Habitats' listed under the former UK Biodiversity Action Plan (BAP), which continue to be regarded as priority habitats under the subsequent country-level biodiversity strategies.
- 4.3.2 Of the habitats within the site, mixed woodland, traditional orchard and hedgerows are considered to qualify as Priority Habitats and therefore constitute important ecological features. This is discussed further in the relevant habitat sections below.



#### 4.4 Arable

#### **Description**

4.4.1 The eastern and central parts of the site (including the majority of areas proposed for residential development) are dominated by arable land, which is subject to intensive management for arable cropping, including regular ploughing. The arable areas were recorded to include wide un-ploughed field margins of approximately 5-10m width, supporting grassland with scattered forbs including Common Fleabane *Pulicaria dysenterica*, Spear Thistle *Cirsium vulgare*, Common Ragwort *Senecio jacobaea*, Hoary Ragwort *Senecio erucifolius*, Red Clover *Trifolium pratense*, Common Mouse-ear *Cerastium fontanum*, seedling Oak *Quercus robur*, Bramble *Rubus fruticosus*, Michaelmas-daisy *Aster sp.*, Hogweed *Heracleum sphondylium*, Creeping Thistle *Cirsium arvense* and Redshank *Persicaria maculosa*.

#### **Evaluation**

4.4.2 The interior of the arable fields are subject to intensive agricultural management including frequent disturbance and support at best a limited range of common weed species such that their removal under the proposals is of negligible ecological significance. The field margins provide wide buffers to the associated field boundary vegetation, albeit support a limited range of common and widespread species typical of such habitats. As such, the arable fields and associated margins are not considered to constitute important ecological features and their loss to the proposals is also therefore of no ecological significance.

#### 4.5 Semi-improved Grassland

#### **Description**

- 4.5.1 The western part of the site forms a single, grassland field supporting a tall, rank sward. Grasses include Meadow Foxtail Alopecurus pratensis (which was recorded to be dominant in a number of areas), Cock's-foot Dactylis glomerata, Fescue Festuca sp. Yorkshire Fog *Holcus lanatus* and Meadow-grass *Poa* sp.. scattered to frequent herbs are present, with greatest diversity recorded towards the south of the field, which is damper in nature. Species present include Common Nettle *Urtica dioica, Meadowsweet Filipendula ulmaria,* Angelica *Angelica sylvestris,* Common Vetch *Vicia sativa,* Meadow Vetchling *Lathyrus pratensis,* Cow Parsley *Anthriscus sylvestris,* Cleavers *Galium aparine,* Cut-leaved Crane'sbill *Geranium dissectum,* Creeping Buttercup *Ranunculus repens,* Common Sorrel *Rumex acetosa,* Red Campion *Silene dioica,* Common Ragwort, Great *Willowherb Epilobium hirsutum,* Common Mouse-ear, Sedges *Carex* sp., Tufted Vetch *Vicia cracca,* White Deadnettle *Lamium album,* Ground Ivy *Glechoma hederacea,* Lesser Stitchwort *Stellaria graminea* and Marsh Thistle *Cirsium palustre.* Frequent scattered mature scrub (dominated by Hawthorn) is present throughout the grassland field.
- 4.5.2 Elsewhere within the site areas of semi-improved grassland are present, associated with the existing orchard areas (see below) and buildings towards the centre of the site, typically dominated by coarse grass species such as Cock's-foot and Meadow Foxtail with Meadow-grass, Common Vetch, Common Nettle, Meadow Vetchling, Willowherb, Hogweed, Cleavers, Creeping Buttercup, Marsh Thistle, Forget-me-not., Creeping Thistle, Silverweed *Potentilla anserine*, Common Sorrel along with encroaching Bramble *Rubus fruticosus*.



#### **Evaluation**

- 4.5.3 The semi-improved grassland within the south western part of the site includes a range of species typical of damp grassland, with varied species composition, albeit in common with the remainder of the western field was noted to support a tall sward with little evidence of recent management and scattered encroaching scrub.
- 4.5.4 The remaining grassland was recorded to support a low diversity of common and widespread species and based on the type and abundance of species present it can be classified as species-poor semi-improved grassland<sup>17</sup>. Semi-improved grassland is not uncommon in the local area and higher quality areas of grassland are present in the surrounding area. As such, the species-poor semi-improved grassland does not constitute an important ecological feature and the loss of grassland to the proposals is therefore of minor ecological significance.
- 4.5.5 In any event, the majority of semi-improved grassland areas will be retained under the proposals, whilst further wildflower grassland will be provided within the proposed open space.

#### 4.6 **Orchard**

#### Description

- 4.6.1 The site includes two small area of orchard (both of which are identified as Traditional Orchard habitat on the MAGIC database) as identified on Plan 5176/ECO3.
- 4.6.2 The southern orchard area is open in nature, with spaced fruit trees dominated by Plum *Prunus sp.* with a small number of small Walnut *Juglans regia* noted. The grassland beneath includes Cock's-foot *Dactylis glomerata*, Sweet Vernal-grass *Anthoxanthum odoratum*, Meadow Foxtail *Alopecurus pratensis*, False Oat-grass *Arrhenatherum elatius*, Crested Dog's-tail *Cynosurus cristatus*, Common Vetch, Common Mouse-ear, Meadow Vetchling *Lathyrus pratensis*, Forget-me-not *Myosotis* sp. Willowherb *Epilobium* sp., Meadow Buttercup, Broad-leaved Dock, Marsh Thistle *Cirsium palustre*, Herb Bennet *Geum urbanum*, Common Ragwort *Senecio jacobaea*, Cut-leaved Crane's-bill, White Clover *Trifolium arvense* and Creeping Buttercup.
- 4.6.3 The northern orchard area is largely enclosed by hedgerows, trees and scrub and accessed from the residential garden area associated with the buildings present. Fruit trees are dominated by Apple *Malus sp.*, which are mature in nature, with occasional Pear *Pyrus*. Ground flora includes Meadow-grass *Poa sp.*, Creeping Buttercup *Ranunculus repens*, Broad-leaved Dock *Rumex obtusifolius*, Cut-leaved Crane's-bill *Geranium dissectum*, Common Vetch *Vicia sativa*, Shepherd's-purse *Capsella bursa-pastoris*, Common Nettle, Spear Thistle *Cirsium vulgare*, Germander Speedwell *Veronica chamaedrys*, Common Mouse-ear *Cerastium fontanum*, Hogweed *Heracleum sphondylium*, Lords-and-Ladies *Arum maculatum*, Wall Speedwell *Veronica arvensis*, Dandelion *Taraxacum officinale* agg., Cleavers *Galium aparine* and Meadow Buttercup *Ranunculus acris*.

#### **Evaluation**

4.6.4 The orchards within the site comprise species which are common and widespread in the local area, and were not recorded to support any species of particular botanical interest at the time of surveying. However, traditional orchards represent a Priority Habitat and are

<sup>&</sup>lt;sup>17</sup> Natural England (2010) 'Higher Level Stewardship – Farm Environment Plan (FEP) Manual', 3<sup>rd</sup> Edition



inherently of elevated ecological value, particularly with regards to their potential to support a diversity of fauna. As such, the orchard areas within the site are considered to represent important ecological features at the local level.

The proposals include the retention and protection of the existing orchard areas (as detailed 4.6.5 at Chapter 6 below), whilst suitable management measures will be put in place and further enhancement and new planting will be provided in order to extend and enhance the southern orchard area at the site in the long term.

#### 4.7 Hedgerows

Т

#### **Description**

4.7.1 A total of ten hedgerows have been recorded to be present within the site, located at the site and field boundaries. The hedgerows are summarised at Table 4.1 below.

.

No.	н	w	Woody species	Avg. per 30m*	Ground flora & climbers	Associated features	Comments (including structure / management)	Likely to qualify <sup>#</sup>
Н1	5-6m	3-4m	<u>Hawthorn</u> , Norway Maple <i>Acer platanoides</i> and <u>Elder.</u>	<4	Ivy Hedera helix, Garlic Mustard, Cleavers and occasional Japanese Honeysuckle Lonicera japonica and Herb Robert Geranium robertianum	<10% gaps	Outgrown, but cut back on western side.	N
H2	Varies	Varies	<u>Blackthorn Prunus</u> <u>spinosa/Prunus sp.</u> (D), Hawthorn, <u>Dogwood Cornus</u> <u>sanquinea</u> and rare <u>Elm Ulmus sp.</u> and <u>Willow</u>	<4	Bramble, Field- rose <i>Rosa</i> arvensis	<10% gaps	Towards the east, the hedgerow is thin and is clipped from the north (garden side). Further west, the hedgerow is wider and forms a substantial buffer along the boundary. A thinner section is present to the west comprising mostly bramble, but with some remaining Elm, Willow etc. and garden fences beyond. The extreme west extends into tall, dense scrub (mostly Blackthorn/Prunus).	Ν

Table 4.1. Hedgerow descriptions. Т



No.	н	w	Woody species	Avg. per 30m*	Ground flora & climbers	Associated features	Comments (including structure / management)	Likely to qualify <sup>#</sup>
НЗ	6-8m	3-4m	Field Maple Acer <u>campestre</u> , <u>Hawthorn</u> , willows, Hazel <u>Corylus avellana</u> , <u>Dogwood</u> and rare <u>Guelder Rose</u> <u>Viburnum opulus</u> <u>and Buckthorn</u> <u>Rhamnus</u> <u>cathartica</u>	≥4	Meadow Vetchling, Garlic Mustard, Cow Parsley and Willowherb	Trees, well- connected, <10% gaps	Towards the western end, the hedgerow has been cut back to the boundary.	N
H4	<2m	2m	<u>Hawthorn (D)</u> , <u>Blackthorn (D) and</u> <u>Oak Quercus sp.</u>	<4	-	<10% gaps	Heavily flailed and thin in places. Single standard young Oak tree at southern end, no other trees.	Z
H5	1.5m	3-4m	<u>Hawthorn (D), Dog</u> <u>Rose</u> and occasional <u>Elder</u>	<4	Bramble, Common Nettle, Willowherb, Garlic Mustard, Creeping Thistle, Great Willowherb Epilobium hirsute and Woody nightshade Solanum dulcamarra	<10% gaps	Internal field boundary hedgerow, recently cut at time of most recent survey.	N
H6	2-3m	2m	<u>Hawthorn (D)</u>	<4	Virginia-creeper Parthenocissus sp., Cleavers, Garlic Mustard and Bramble	<10% gaps?	Residential curtilage associated with the garden to the north.	N
H7	≤1m	<50cm	<u>Hawthorn (D)</u>	<4	Common Nettle and White Bryony <i>Bryonia</i> <i>dioica</i>	-	Mostly overgrown with nettles	N
H8	<2m	3-4m	<u>Hawthorn (D)</u> and <u>Elder</u>	<4	Bramble, Cleavers, Common Nettle and Garlic Mustard	<10% gaps	Internal field boundary hedgerow, recently cut at time of most recent survey.	N
H9	4-6m	3-4m	<u>Dogwood, Hazel,</u> <u>Field Maple, Goat</u> <u>Willow Salix</u> <u>caprea, Elder and</u> <u>Hawthorn</u>	≥4	Occasional Cow Parsley, Buttercup <i>Ranunculus sp.</i> , Hogweed, Creeping Thistle and very rare Stinking Iris <i>Iris</i> <i>foetidissima</i>	<10% gaps, well-connected	Mature hedgerow cut back to fence line. Old tree guards still present in places.	Ν
H10	6-8m +	3-4m	Hawthorn (D), Ash <u>Fraxinus excelsior,</u> <u>Willow and Field</u> <u>Maple</u>	<4	Bramble, Ivy	Trees, <10% gaps	Tall, dense, mature hedge. Small number of mature trees.	N

Woody species (as listed under Schedule 3 of the Hedgerows Regulations 1997) and woodland ground flora species (as listed under Schedule 2 of the Hedgerows Regulations 1997) underlined, y = young, sm = semi-mature, m = mature, pv = possible veteran, B = bank, W = wall, br = bridleway, f/p = footpath, b/w = byway, (D) = dominant species



\* estimated average number of woody species (as listed under Schedule 3 of the Hedgerows Regulations 1997) in any one 30m stretch

<sup>#</sup> likely to qualify – as 'important' under the wildlife and landscape criteria of the Hedgerows Regulations 1997

#### **Evaluation**

- 4.7.2 The hedgerows present within the site range from substantial, sometimes outgrown hedgerows with standard trees to smaller garden hedges. None of the hedgerows are considered to qualify as ecologically 'important' under the Hedgerows Regulations 1997 (based on the number of woody species and associated features).
- 4.7.3 The hedgerows present within the site are likely to qualify as Priority Habitats based on the standard definition<sup>18</sup>, which includes all hedgerows (>20m long and <5m wide) consisting predominantly (≥80%) of at least one native woody species. It has been estimated that approximately 84% of countryside hedgerows in GB qualify as a Priority Habitat under this definition.<sup>18</sup>
- 4.7.4 On this basis, the hedgerows within the site are considered to form important ecological features, of importance at the local level.
- 4.7.5 The proposals incorporate the retention of the vast majority the hedgerows present within the, albeit minor losses are required in order to facilitate access into the site (H1) and between individual fields (H5 and H8). Retained hedgerows will be protected during the construction phase of the proposals in line with the recommendations included at Chapter 6 below. Furthermore, the proposals incorporate new planting which will link with and strengthen the existing / retained hedgerows, along with the incorporation of new hedgerows, which will aim to extend and enhance the existing hedgerow network at the site.

#### 4.8 Woodland, Trees and Scrub

#### Description

- 4.8.1 A small area of mixed (predominantly broadleaved) woodland is present within the site. The canopy is mostly dominated by Sycamore *Acer pseudoplatanus* providing dense shading, albeit a dense understorey is present in places including Elm, Ivy, and Elder *Sambucus nigra*. The ground flora is patchy with frequent Garlic Mustard *Alliaria petiolata*, Common Nettle *Urtica dioica* and Bramble *Rubus fruticosus*, along with Cow Parsley *Anthriscus sylvestris* and Sycamore seedlings in the more open northern areas. Lines of conifers and Willow *Salix sp.* are dominant within the north east of the woodland, representing former planting, along with Hawthorn *Crataegus monogyna*, with ground flora in these areas formed by Common Nettle, Cow Parsley and Hedge Woundwort *Stachys sylvatica*.
- 4.8.2 A further narrow band of woodland extends through the site, dividing the western field from the remainder of the site, dominated by mature Willows *Salix* sp., with mature Oak, semi-mature Ash, Hawthorn, Elder, Elm and Hazel. Ground flora species are dominated by Common Nettle, Bramble, Cow Parsley and Garlic Mustard, with occasional Hemp-agrimony *Eupatorium cannabinum*. Dense woody vegetation is also present along the western site boundary, forming a dense buffer to the offsite Oxford Canal corridor beyond.
- 4.8.3 Dense scrub is present elsewhere within the site, including west of the existing orchard area and associated with the site boundaries, the majority of which is dominated by dense

<sup>&</sup>lt;sup>18</sup> Based on: Biodiversity Reporting and Information Group (2011) 'UK Biodiversity Action Plan (BAP) Priority Habitat Descriptions', ed. Ant Maddock

Blackthorn *Prunus spinosa,* with Hawthorn and scattered trees. Scattered Hawthorn scrub is present within the grassland areas in the west of the site.

4.8.4 A number of individual trees are present elsewhere within the site, largely associated with the boundary vegetation and hedgerows and within the residential garden areas. These trees range from young to mature in age and include Field Maple, Hawthorn, Sycamore, Norway Maple, Scots Pine *Pinus sylvestris*, Elm, Ash, Hornbeam *Carpinus betulus*, Oak and Willow. In addition, a band of mature Willow trees runs across the width of the site from north to south, east of the western field. Dense bramble is present beneath the trees, along with a dry ditch.

#### **Evaluation**

4.8.5 The woodland, trees and scrub a composed of species which are common and widespread, and were not recorded to support any species of particular botanical interest, albeit provide mature vegetation and cover and is inherently of elevated ecological value in the context of the site and provide cover and foraging opportunities for a range of faunal species. The woodland in particular is considered to be an important ecological feature at the local level. The proposals incorporate the retention of the existing woodland, along with the majority of existing scrub and trees which will be subject to suitable safeguards and long term enhancement measures, including appropriate management and suitable protection, as described at Chapter 6 below.

#### 4.9 Waterbodies

#### **Description**

4.9.1 Two ponds and one ditch are located within the site, labelled **P1, P2 and D1** on Plan 5176/ECO3. These features are described in Table 4.2 below:

Pond no.	Brief description	Approx. size	Shading	Aquatic/ emergent & marginal vegetation	Comments
Р1	Permanent pond within deep depression overshaded by mature trees/ woodland.	20x30m	100% overshadowed by mature trees and vegetation.	Duckweed present along with silt, leaf litter and twigs. Willow encroaching into pond. No other evident aquatic or marginal vegetation.	Frequent rubbish including fallen wood and shopping trolleys; chain-link fencing present extending into pond area; apparent poor water quality. Pond recorded to be entirely dry during 2018 survey work, albeit supported low levels of water in 2020 and 2021.
P2	Shallow pond located within woodland.	10x20m	100% overshadowed by surrounding woodland.	None.	Recorded to contain shallow water (<30cm) during May 2017 albeit remained dry during 2018, 2020 and 2021 surveys.
D1	Boundary ditch	2m wide	Overshadowed by bramble and scrub	Pond Sedge Carex sp., Great Willowherb, Cattail Typha sp., Horsetail Equisetum sp., Touch-me- not Impatiens sp., Angelica, Water Figwort Scrophularia auriculata and Iris sp.	Drain along southern site boundary with standing water about 30cm deep in places, likely overflows during rainfall.

Table 4.2. Waterbody descriptions.



#### **Evaluation**

- 4.9.2 Pond P1 within the north of the site forms a permanent waterbody, which was recorded to retain water during most years (albeit dry during 2018). The pond is heavily overshaded and appears to support poor water quality, with frequent dumped rubbish and lacking in any aquatic or marginal vegetation. Pond P2 was recorded to support low levels of water during initial survey work in 2017, albeit remained dry for the majority of the subsequent period, as confirmed during surveys in 2018, 2020 and 2021, such that at best this represents a temporary water body of limited ecological value.
- 4.9.3 Ditch D1, within the south west of the site appears to provide a hydrological link with offsite habitats within Stratfield Brake and was recorded to support water for much of the survey period, with less overgrown sections containing a variety of wetland plant species indicative of permanently damp conditions and as such is considered to be an important ecological feature at the local level.
- 4.9.4 The proposals incorporate the retention of the existing ponds and ditch D1, whilst the opportunity exists in particular for enhancement measures to be provided (in particular in respect of pond P1) in the long term through appropriate management measures.

#### 4.10 Buildings, other structures and Hardstanding

#### Description

- 4.10.1 A number of buildings are present within the site, identified as buildings **B1** to **B7** on Plan 5176/ECO3, including a dingle residential dwelling (B6) along with associated open barns and associated outbuildings, farm buildings and glasshouses which appear to be in a considerable state of disrepair. Descriptions of individual buildings are provided below in regard to potential for use by bats (Table 5.1.)
- 4.10.2 Associated with the buildings and other structures are areas of hardstanding including driveways and access. The hardstanding is largely devoid of vegetation, with the exception of colonising grasses and common weeds within occasional gaps and cracks.
- 4.10.3 In addition, areas of amenity garden are present associated with building B6, including mown grassland, ornamental planting and vegetable plots. Species present include Apple, Norway Maple, Pine *Pinus sp.*, and Sycamore, Potato *Solanum tuberosum*, Gooseberry *Ribes uva-crispa* and Raspberry *Rubus idaeus*, are present. Other garden vegetation includes Rose *Rosa sp.*, Cherry Laurel *Prunus laurocerasus*, Montbretia *Crocosmia x crocosmiiflora*, Virginia-creeper *Parthenocissus quinquefolia*, Cotoneaster *Cotoneaster sp.* and frequent Common Nettle.

#### **Evaluation**

4.10.4 The buildings, other structures and hardstanding support a limited range of common and widespread colonising weed species and are inherently of negligible ecological value, and as such their removal under the proposals is of negligible ecological significance. The amenity garden areas are generally well-managed and maintained and support non-native species and common colonising weeds, such that they offer no more than low ecological value. Accordingly, these habitats are not considered to represent important ecological features, whilst in any event they will remain largely unaffected under the current proposals.



4.10.5 Potential for the buildings to support faunal species such as roosting bats and birds is discussed below in Chapter 5.

#### 4.11 Invasive Species

#### **Description**

During the survey work undertaken, the presence of small amounts of Montbretia, Cotoneaster and Virginia-creeper were recorded within the amenity garden areas at the site.

#### **Evaluation**

4.11.1 Virginia-creeper and Montbretia, along with a number of Cotoneaster species, are listed under Schedule 9 Part II of the Wildlife and Countryside Act 1981 (as amended), which makes it an offence to cause to grow in the wild any plant listed on the schedule. Further discussion of this issue along with a number of recommendations for removing these species are included at Chapter 6.

#### 4.12 Habitat Evaluation Summary

4.12.1 On the basis of the above, the following habitats within and adjacent to the site are considered to form important ecological features:

Habitat	Level of Importance
Orchard	Local
Hedgerows	Local
Woodland	Local

 Table 4.3. Evaluation summary of habitats forming important ecological features.

4.12.2 Other habitats present within the site are not considered to form important ecological features.

## 5 Faunal Use of the Site

#### 5.1 **Overview**

5.1.1 During the survey work, general observations were made of any faunal use of the site with specific attention paid to the potential presence of protected or notable species. Specific survey work was undertaken in respect of bats, badger, amphibians and reptiles.

#### 5.2 Priority Species

- 5.2.1 Section 40 of the Natural Environment and Rural Communities (NERC) Act 2006 places duties on public bodies to have regard to the conservation of biodiversity in the exercise of their normal functions. In particular, Section 41 of the NERC Act requires the Secretary of State to publish a list of species which are of principal importance for conservation in England. This list is largely derived from the 'Priority Species' listed under the former UK Biodiversity Action Plan (BAP), which continue to be regarded as priority species under the subsequent country-level biodiversity strategies.
- 5.2.2 During the survey work undertaken, the Priority Species Soprano Pipistrelle *Pipistrellus pygmaeus*, Slow Worm *Anguis fragilis*, Grass Snake *Anguis fragilis* and Bullfinch *Pyrrhula pyrrhula* were recorded within the site. These are discussed further below in respect of the individual species groups, as appropriate.

#### 5.3 **Bats**

- 5.3.1 Legislation. All British bats are classed as European Protected Species under the Conservation of Habitats and Species Regulations 2017 (as amended) and are also listed under Schedule 5 of the Wildlife and Countryside Act 1981 (as amended). As such, both bats and their roosts (breeding sites and resting places) receive full protection under the legislation (see Appendix 5176/4 for detailed provisions). If proposed development work is likely to result in an offence a licence may need to be obtained from Natural England which would be subject to appropriate measures to safeguard bats. Given all bats are protected species, they are considered to represent important ecological features. A number of bat species are also considered S41 Priority Species.
- 5.3.2 Background Records. No specific records of bats from within or adjacent to the site were returned from the desktop study. Information received from the LRC includes records of Brown Long-eared Bat *Plecotus auritus*, Common Pipistrelle, Soprano Pipistrelle, Pipistrelle bat species *Pipistrelle sp.*, Leisler's Bat *Nyctalus leisleri*, Natterer's Bat *Myotis nattereri*, unidentified *Myotis* species Noctule *Nyctalus noctula* and an unidentified bat species (Chiroptera), within 2km of the site. The closest record to the site is of Soprano Pipistrelle, recorded in 2010, located approximately 0.5km north of the site.

#### 5.3.3 Survey Results and Evaluation

#### Visual Inspection Surveys

#### Buildings

5.3.4 A summary of the potential for the buildings within the site to support roosting bats is included in Table 5.1 below.



Table 5.1. Summary	of Building Inspection Surveys.

Building number	Photo	Description / bat roosting potential
B1		Open, metal framed modern barn used for storage of machinery, with a pitched roof and facades of corrugated asbestos (with much of the facades open and lacking sheeting).
		No evidence for any use by bats recorded during internal/external survey work.
	E Marting	Negligible potential to support roosting bats
B2		Stone building with a mostly corrugated, metal roof, albeit the western end is comprised of wooden facades with a pitched, tiles. The western end is partially collapsed and contains ivy on the northern side.
		No evidence for any use by bats recorded during internal/external survey work.
	and the second second	Low potential to support roosting bats.
B3		Open, metal framed barn with largely open facades and shallow pitched roof supporting corrugated asbestos.
		No evidence for any use by bats recorded during internal/external survey work.
		Negligible potential to support roosting bats.
B4		Single storey dilapidated barn with a wooden frame and a pitched roof with asbestos
		sheeting. Ivy is present over the top of the building, while a mature self-set sycamore is present within the centre of the building.
		No evidence for any use by bats recorded during internal/external survey work.
		Negligible potential to support roosting bats.
B5		Two-storey storage building with a brick base, wooden first floor and a corrugated metal, pitched roof.
		No evidence for any use by bats recorded during internal/external survey work. Low potential to support roosting bats.



Building number	Photo	Description / bat roosting potential
B6		Two-storey residential stone building with a pitched, concrete tiled roof.
		No evidence for any use by bats recorded during internal/external survey work.
		Confirmed bat roost (see below)
B7		Glasshouse associated with building B6 with a brick base and metal frame. The glazing is mostly smashed and dominated by nettles with some Virginia-creeper.
		No evidence for any use by bats recorded during internal/external survey work.
		Negligible potential to support roosting bats.
B8		Defunct glass-house associated with Orchard area. No evidence for any use by bats recorded during internal/external survey work. Negligible potential to support roosting bats.

#### Trees

5.3.5 A number of semi-mature and mature trees are present on site, which were subject to specific inspection surveys in order to establish any likely potential to support roosting bats. The results of the tree assessment work undertaken at the site are illustrated on Plan 5176/ECO3 and summarised in Table 5.2 below:

**Table 5.2.** Tree inspection results (Tree numbers consistent with Arboricultural Survey information provided within the Arboricultural Impact Assessment prepared by Aspect Arboriculture Ltd).

Tree No.	Species	Age Potential Roost Features		Suitability
T <mark>(</mark> G10)	Ash	Mature	Large cavity in main trunk	High
T6	Crack Willow	Mature	Evident tree works to lower limbs, with cracks	Low
T68	T68 Norway Maple Mature		Contains lifted bark and a cavity	Moderate
T115	Ash Mature		Upper limb collapsed above woodpecker hole, with a further woodpecker hole facing east into scrub	Low - Moderate

5.3.6 The areas of woodland within the site are likely to contain additional trees with features offering potential for use by bats that may be obscured from ground view (particularly mature Willows within the vegetated corridor extending through the western part of the

1



site) or transient in nature, albeit no obvious such features were noted during the survey work. In any event, these trees will be retained under the proposals. Further, in order to ensure that roosting bats remain unaffected (e.g. should additional works be required to individual trees offering potential for use by bats, for example due to ongoing arboricultural management or health and safety), suitable mitigation measures are set out at Chapter 6.

#### Dusk and Dawn Surveys

Emergence / re-entry surveys (buildings)

5.3.7 As set out above, buildings B2 and B6 present within the site were recorded to provide potentially suitable opportunities for use bat roosting bats. As such, suitable buildings were subject to further survey work in the form of dusk emergence and dawn re-entry surveys in order to inform the proposed development. The results of these surveys are summarised in Table 5.3 below.

Building	Date	Sunset/ sunrise	Emergence/ re-entry (including location references; see Plan 5176/ECO4)	Summary of other activity
В2	2 <sup>nd</sup> June 2020 (dusk)	Sunset: 21:16	None	Frequent Common Pipistrelle and Soprano Pipistrelle Passes were detected in the vicinity of this building, while a number of passes by 'big bat' species were also recorded.
В2	6 <sup>th</sup> July 2021 (dusk)	Sunset: 21:25	None	-
B6	2 <sup>nd</sup> June 2020 (dusk)	Sunset: 21:16	A single Soprano Pipistrelle was observed entering and re- emerging under the eaves at the southern elevation of building B6 at 21:46 (ref. A;). Two further Soprano Pipistrelles were recorded emerging from the same location at 21:55.	Frequent Common Pipistrelle and Soprano Pipistrelle activity was recorded surrounding this building, with particularly high levels to the south. A number of passes by 'big bat' species were also recorded.

Table 5.3. Emergence / re-entry survey results.



Building	Date	Sunset/ sunrise	Emergence/ re-entry (including location references; see Plan 5176/ECO4)	Summary of other activity
	23 <sup>rd</sup> June 2020 (dawn)	Sunrise 4:47	A single Common Pipistrelle re- entered a gap in the brickwork beneath the gutter on the eastern elevation (ref. B) at 3:34 and a single Soprano Pipistrelle re-entered under the eaves, above the gutter on the southern elevation at 4:08 (ref. C).	
	6 <sup>th</sup> July 2020 (dusk)	Sunset: 21:25	A single Soprano Pipistrelle is likely to have emerged at 22:09 from a hole in the brickwork low down on the eastern elevation (ref. E). Two further emergences were recorded from a gap in the brickwork on the western elevation (ref. D), the first of which was by an unidentified pipistrelle species at 22:15, and the second was by a Soprano Pipistrelle at 22:22.	Moderate numbers of Common Pipistrelle and

- 5.3.8 Overall, a small number of confirmed emergences/re-entries by individual/small numbers of bats were recorded at four different locations across building B6 (five by Soprano Pipistrelle, one by Common Pipistrelle, and one by an unidentified Pipistrelle species) during the survey work undertaken. A further likely Soprano Pipistrelle emergence was also recorded at a fifth location within building B6. Accordingly, on the basis of the survey work undertaken, Building B6 is considered to represent a small day roost used by a small number of Common and Soprano Pipistrelles.
- 5.3.9 No evidence for any use of building B2 by roosting bats was recorded during the survey work undertaken. The remaining structures present include open metal framed modern structures and dilapidated former buildings and glasshouses that are of construction types offering negligible potential for use by roosting bats and as such are unlikely to support use by this group.
- 5.3.10 Building B6 will remain unaffected under the current proposals (see Appendix 5176/1) and accordingly the proposals are unlikely to result in any direct damage or disturbance to roosts. New lighting under the proposals has potential to affect bats accessing the existing roost (along with other areas within the site) and accordingly, suitable mitigation measures are set out in regard to this group at Chapter 6, below. Further, the opportunity exists to provide enhancement measures for roosting bats, including new roost provision as set out at Chapter 6.

#### Activity surveys (foraging/commuting)

5.3.11 The habitats present within the site, in particular structural vegetation and cover including the woodland, orchards and boundary vegetation offer opportunities for foraging bats as they are likely to support a reasonable biomass of invertebrate prey. These habitats could also act as navigational aids for commuting bats and provide connectivity to similar off-site habitats in the surrounding area including within the adjacent offsite Stratfield Brake WTR. As such, in order to assess levels of bat activity along with key features and commuting routes, bat activity surveys were undertaken at the site between July and October 2021.

## 5.3.12 Manual walked transect surveys. Summary tables of the activity survey results are provided at tables 5.4 to 5.6, below.

Species	Number of Passes Recorded	Approximate % of Total Passes Recorded	
Common Pipistrelle	27	36	
Soprano Pipistrelle	15	20	
Pipistrelle species	1	1	
Noctule	30	40	
Myotis	2	3	
Total	75	100	

Table 5.4. Results of the dusk walked transect on 8<sup>th</sup> July 2021.

Table 5.5. Results of the dusk walked transect on 27<sup>th</sup> August 2021.

Species	Number of Passes Recorded	Approximate % of Total Passes Recorded	
Common Pipistrelle	4	15	
Soprano Pipistrelle	19	73	
Noctule	2	8	
Myotis	1	4	
Total	26	100	

 Table 5.6. Results of the dusk walked transect on 29<sup>th</sup> September 2021.

Species	Number of Passes Recorded	Approximate % of Total Passes Recorded	
Common Pipistrelle	3	10	
Soprano Pipistrelle	26	87	
Myotis	1	3	
Total	30	100	

- 5.3.13 As shown by the above results, during the dusk activity surveys undertaken between July and September 2021, Soprano Pipistrelle was the most commonly recorded species overall (consistent with the above consideration in regard to roosting bats), accounting for 46% of all registrations across the three surveys. Common Pipistrelle accounted for 26% of all registrations, with unidentified pipistrelle (likely Common or Soprano Pipistrelle), accounting for a further 1% and Noctule for 24% of registrations. Other species recorded during the manual transect surveys were limited to *Myotis* species registrations, accounting for 3% of registrations.
- 5.3.14 During the walked transects, the highest level of bat activity was recorded within the centre of the site, associated with the interface between the woodland and existing farm buildings in this location (stopping points 2-3, as shown at Plan 5176/ECO4). Elsewhere, levels of bat activity were recorded to be greatest along the western, south western and northern site boundaries, with little activity noted internally within the site.
- 5.3.15 **Remote Detector Surveys.** The results of the automated static bat surveys are summarised in Table 5.7 to 5.9, below.

#### Table 5.7. Automated static bat survey summary (Deployment 1)

Date (2021)	Number of registrations by species <sup>#</sup>					
Date (2021)	Myotis	Big Bat	Pip 45	Pip 55	Pip	
8 <sup>th</sup> July	0	14	20	5	0	
9 <sup>th</sup> July	0	10	24	1	0	
10 <sup>st</sup> July	0	45	30	14	1	
11 <sup>nd</sup> July	0	16	30	30	0	
12 <sup>rd</sup> July	0	26	20	31	0	
13 <sup>th</sup> July	0	17	27	6	0	
14 <sup>th</sup> July	0	30	25	14	1	
15 <sup>th</sup> July	0	43	76	14	0	
Total registrations	0	201	252	115	2	
Approximate % of total registrations	0	35	44	20	0	

Key:

Myotis- Myotis sp.

Pip 45- Common Pipistrelle

Pip 55- Soprano Pipistrelle

Pip- Common Pipistrelle or Soprano Pipistrelle

'Big Bat' - Noctule, Leislers or Serotine

# - Figures shown are the total no. of registrations recorded during the dusk to the proceeding dawn period for each date shown, i.e. a recording 'night' for the 20th June will be registrations recorded from ~18.00 on the 20/06 till 07.00 on the morning of the 21/06.

Date (2021)	Number of registrations by species <sup>#</sup>						
	Myotis	Big Bat	Pip 45	Pip 55	Pip		
27 <sup>th</sup> August	0	0	20	10	2		
28 <sup>th</sup> August	0	0	3	12	3		
29 <sup>th</sup> August	0	0	175	58	16		
30 <sup>th</sup> August	0	0	5	16	3		
31 <sup>st</sup> August	0	0	7	10	9		
1 <sup>st</sup> September	0	0	9	10	3		
Total registrations	0	0	219	116	36		
Approximate % of total registrations	0	0	59	31	10		

#### Table 5.8. Automated static bat survey summary (Deployment 2)

#### Key:

Myotis- Myotis sp.

Pip 45- Common Pipistrelle

Pip 55- Soprano Pipistrelle

Pip- Common Pipistrelle or Soprano Pipistrelle

'Big Bat' - Noctule, Leislers or Serotine

# - Figures shown are the total no. of registrations recorded during the dusk to the proceeding dawn period for each date shown, i.e. a recording 'night' for the 20th June will be registrations recorded from ~18.00 on the 20/06 till 07.00 on the morning of the 21/06.

Date (2021)	Number of registrations by species <sup>#</sup>					
	Myotis	Big Bat	Pip 45	Pip 55	Pip	
29 <sup>th</sup> September	1	2	21	4	0	
30 <sup>th</sup> September	0	0	6	2	0	

1 <sup>st</sup> October	0	2	51 43		0	
2 <sup>nd</sup> October	0	0	1	6	0	
3 <sup>rd</sup> October	1	0	38	24	0	
4 <sup>th</sup> October	1	1	34	11	0	
5 <sup>th</sup> October	0	1	2	7	0	
6 <sup>th</sup> October	2	1	53	34	0	
Total registrations	5	7	206	131	0	
Approximate % of total registrations	1	2	59	38	0	

Key:

Myotis- *Myotis* sp. Pip 45- Common Pipistrelle Pip 55- Soprano Pipistrelle Pip- Common Pipistrelle or Soprano Pipistrelle 'Big Bat' - Noctule, Leislers or Serotine

# - Figures shown are the total no. of registrations recorded during the dusk to the proceeding dawn period for each date shown, i.e. a recording 'night' for the 20th June will be registrations recorded from ~18.00 on the 20/06 till 07.00 on the morning of the 21/06.

Date (2021)	Average number of passes per night					
· · ·	Myotis	Big Bat	Pip 45	Pip 55	Pip	
18 <sup>th</sup> -15 <sup>th</sup> July	0.0	25.1	31.5	14.4	0.3	
27 <sup>th</sup> August - 1 <sup>st</sup> September	0.0	0.0	36.5	19.3	6.0	
29 <sup>th</sup> September - 2 <sup>nd</sup> October	0.6	0.9	25.8	16.4	0.0	
Total average across all 22 nights.	0.2	9.5	30.8	16.5	1.7	


- 5.3.1 During the first survey, carried out in July 2021, 44% of all registrations were attributed to Common Pipistrelle, 35% to 'Big Bats' and 20% to Soprano Pipistrelle. During Survey 2, carried out between late August and early September, 59% of registrations were attributed to Common Pipistrelle, 31% to Soprano Pipistrelle and 10% to unidentified pipistrelle species (Common/Soprano Pipistrelles). During the third survey carried out between late September and early October, 59% of registrations were attributed to Common Pipistrelle, 2% to 'Big Bats' and 1% to Myotis species.
- 5.3.2 The average number of bat passes per night was relatively consistent for Common Pipistrelle and Soprano Pipistrelle across the three surveys, with combined averages of approximately 31 and 17 passes per night respectively across the three surveys. The average number passes of passes by 'Big Bat' species and Myotis species was generally fewer than 1 per night, with the exception of the first survey where approximately 25 'Big Bats' per night were recorded.
- 5.3.3 Overall, the woodland, orchards, scrub, hedgerows and boundary vegetation within the site offer cover, foraging/commuting habitat and potential navigational features for bats, while the walked activity transect surveys highlighted specific areas with elevated levels of bat activity, particularly associated with the central woodland and existing buildings, which will be retained under the current proposals. The vast majority of bat activity recorded during both the walked transects and automated surveys was limited to Common and Soprano Pipistrelle (both common species found throughout the UK, including within urban areas and particularly tolerant of raised lighting levels). The remaining registrations included smaller numbers of Noctule/'Big Bat' (particularly during the July 2020 survey), and very low numbers of passes by *Myotis* species.



5.3.4 Woodland, hedgerows and boundary vegetation occur frequently in the surrounding area and taking this into the account, together with the levels of activity and species recorded during the survey work, the site is considered to be of value to bats at no more than the local level, albeit likely provides connectivity with wider foraging habitats in particular within the offsite Stratfield Brake to the south west. The woodland, orchards and the vast majority of boundary vegetation, along with areas of semi-improved grassland will be retained under the proposals, including providing continuous vegetated corridors across the site, along with continued foraging opportunities. Accordingly, subject to the implementation of the recommendations outlined at Chapter 6 below, along with other ecological enhancements, it is considered that the conservation status of local bat populations will be fully safeguarded under the proposals.

#### 5.4 Badger

- 5.4.1 Legislation. Badger receives legislative protection under the Protection of Badgers Act 1992 (see Appendix 5176/4 for detailed provisions), and as such should be assessed as an important ecological feature. The legislation aims to protect the species from persecution, rather than being a response to an unfavourable conservation status, as the species is in fact common over most of Britain. It is the duty of planning authorities to consider the conservation and welfare impacts of development upon Badger and issue permissions accordingly.
- 5.4.2 Licences can be obtained from Natural England for development activities that would otherwise be unlawful under the legislation. Guidance on the types of activity that should be licensed is laid out in the relevant best practice guidance.<sup>19, 20</sup>
- 5.4.3 Background Records. No records of Badger were returned from the desktop study from within or immediately adjacent to the study area.



#### 5.5 Other Mammals

- 5.5.1 Legislation. A number of other UK mammal species do not receive direct legislative protection relevant to development activities but may receive protection against acts of cruelty (e.g. under the Wild Mammals (Protection) Act 1996). In addition, a number of these mammal species are S41 Priority Species and should be assessed as important ecological features.
- 5.5.2 Background Records. No specific records of other mammals from within the site were returned from the desktop study. A number of records of Hedgehog *Erinaceus europaeus*

<sup>&</sup>lt;sup>19</sup> English Nature (2002) 'Badgers and Development'

<sup>&</sup>lt;sup>20</sup> Natural England (2011) 'Badgers and Development: A Guide to Best Practice and Licensing', Interim Guidance Document

(Priority Species) were returned from within the search area around the site, including a record adjacent to the site to the north, recorded in 2014.

- 5.5.3 **Survey Results and Evaluation.** No evidence of any other protected, rare or notable mammal species was recorded within the site. Muntjac Deer *Muntiacus reevesi* and Roe Deer *Capreolus capreolus* were recorded within the site during the course of the surveys, along with evidence of Mole *Talpa europaea* and Field Vole *Microtus agrestis*, while other common mammal species such as Fox *Vulpes vulpes* are also likely to utilise the site. These species remain common in both a local and national context and do not receive specific legislative protection in a development context. As such, these species are not a material planning consideration and the loss of potential opportunities for these species to the proposals is of negligible significance.
- 5.5.4 The desktop study returned background records of Hedgehog within the surrounding area. Hedgehog is a Priority Species, albeit this species remains common and widespread in England. The site offers potential opportunities for this species, particularly in the form of woodland, orchard, scrub and associated boundary corridors, although these habitats are widespread and common in the surrounding areas such that the habitats within the site itself are unlikely to be of particular, or wider importance to Hedgehog. The vast majority of the more mature habitat areas offering cover and foraging opportunities at the site will be retained under the proposals. In any event, abundant similar opportunities are present within the local area and there is no evidence to suggest the proposals will significantly affect local populations of this species. However, it is recommended that precautionary safeguards are put in place to minimise the risk of harm to Hedgehog in the event this species is present, as detailed in Chapter 6 below.

### 5.6 **Amphibians**

- 5.6.1 Legislation. All British amphibian species receive a degree of protection under the Wildlife and Countryside Act 1981 (as amended). Great Crested Newt is protected under the Act and is also classed as a European Protected Species under the Conservation of Habitats and Species Regulations 2017 (as amended). As such, both Great Crested Newt and habitats utilised by this species are afforded protection (see Appendix 5176/4 for detailed provisions). Great Crested Newt is also a S41 Priority Species, as are Common Toad *Bufo bufo*, Natterjack Toad *Epidalea calamita*, and Pool Frog *Pelophylax lessonae*. As such, these species should be assessed as important ecological features.
- 5.6.2 **Background Records.** No records of Great Crested Newt from within or adjacent to the site were returned from the desktop study. A number of records of Great Crested Newt, Common Frog *Rana temporaria*, Smooth Newt *Lissotriton vulgaris*, Palmate Newt *Lissotriton helveticus* and a single record of Common Toad were returned from the search area surrounding the site, with the closest two records of Great Crested Newt located approximately 0.8km to the south of the site, both recorded in 2009.
- 5.6.3 Survey Results and Evaluation. As discussed at section two ponds (P1 and P2) and wet ditch (D1) are present within the site (albeit P2 was recorded to remain dry for much of the survey period). A further three waterbodies were identified within 250m of the site based on available background information, (labelled P3 to P5 at Plan 5176/ECO4). On inspection, P3 was recorded to remain dry, such that it clearly does not provide potentially suitable breeding opportunities for Great Crested Newt. An initial appraisal of the waterbodies was made using the HSI system to identify potential suitability to support Great Crested Newt (see Table 5.8, below).



	Suitability Indices											
Pond	<mark>SI 1</mark> Location	<mark>SI 2</mark> Pond Area	SI 3 Pond Drying	SI 4 Water Quality	SI 5 Shade	SI 6 Water Fowl	SI 7 Fish	SI 8 Ponds	SI 9 Terrestrial Habitat	SI 10 Macrophytes	HSI Score	Suitability
P1	1	1	0.5	0.33	0.2	1	0.67	0.85	1	0.3	0.62	Average
P2	1	0.2	0.1	0.33	0.2	1	1	0.85	1	<b>0</b> .3	0.45	Poor
D1	1	0.05	<b>0</b> .5	0.67	7 1 1 1 0.85 1 0.8				0.8	0.61	Average	
P3		N/A - Dry										
P4	1	N/A*	0.9	1	1	0.67	1	0.85	1	<b>0</b> .5	0.82	Excellent
P5	1	N/A*	0.9	1	1	0.67	1	0.85	1	0.3	0.78	Good

Table 5.11. Great Crested Newt HSI assessment results of wate	erbodies.
---	-----------

\* For waterbodies larger than 2000m<sup>2</sup>, HSI guidance sets out that this factor should be omitted (due to lack of data for such large ponds) and revised formula used.

- 5.6.4 In summary, pond P1 and ditch D1 were identified to provide 'average' potential suitability for Great Crested Newt, whilst pond P2 was identified to offer 'poor' suitability for this species (notwithstanding this pond was recorded to remain dry for much of the survey period).
- 5.6.5 Offsite waterbodies P4 and P5 form large waterbodies with considerable use by waterfowl (albeit submerged vegetation was noted, such that there were assigned a value of 0.67, representing minor disturbance by waterfowl on a precautionary basis), however on the basis of the HSI assessment these waterbodies were recorded to provide 'excellent' and 'good' suitability for Great Crested Newt respectively.
- 5.6.6 Accordingly, specific eDNA survey work for Great Crested Newt was undertaken of ponds P1 and D1 during 2017, which returned a 'negative' result (GCN absent) from D1 and a 'positive' result for P1 (indicating Great Crested Newt as being likely present at that time). In order to provide updated information, further specific eDNA survey work for Great Crested Newt was undertaken of ponds P1, D1 and offsite P4 during 2020, all of which returned 'negative' results, indicating the likely absence of Great Crested Newt. It is noted that the previous survey work indicated the likely presence of this species within P1 (albeit not D1) in 2017. On this basis, it appears likely that either the previous eDNA sample produced a 'false-positive' result (such that Great Crested Newt was in fact absent) or small numbers of this species were present during 2017, which have subsequently died out such that this species is no longer present.
- 5.6.7 Accordingly, on the basis of the most up to date survey work, Great Crested Newt is unlikely to be present and does not appear to represent a particular constraint on the proposed development of the site. In any event, the proposals incorporate the retention and enhancement of the existing waterbodies within the site, along with substantial areas of vegetated habitats which will continue to provide suitable opportunities for amphibian species, whilst measures in place in respect of common reptile species (see below) would likely also help to highlight any residual presence of amphibian species. Nonetheless, in the event that any evidence for the presence of Great Crested Newt is identified at the site, works would need to stop and further consideration given on the need for mitigation measures and/or licensing in regard to this species.



5.6.8 During the reptile survey work undertaken at the site (see below), a number of Common Toad, a Priority Species, were identified within the field margins, semi-improved grassland and traditional orchard habitats. Although Common Toad does not receive specific protection in a development context, it is a Priority Species. However, given that the majority of suitable habitat at the site will be retained under the proposals, and given the availability of suitable habitat in the surrounding area, there is no evidence to suggest that the proposals will significantly affect local populations of this species. Therefore, subject to the safeguards set out in Chapter 6 below, it is considered that amphibian populations will not be significantly impacted by the proposals.

### 5.7 Reptiles

- 5.7.1 Legislation. All six species of British reptile are listed under Schedule 5 of the Wildlife and Countryside Act 1981 (as amended), which protects individuals against intentional killing or injury. Sand Lizard Lacerta agilis and Smooth Snake Coronella austriaca receive additional protection under the Conservation of Habitats and Species Regulations 2017 (as amended); refer to Appendix 5176/4 for detailed provisions. All six reptile species are also S41 Priority Species. As such, all reptile species should be assessed as important ecological features.
- 5.7.2 **Background Records.** Information returned from TVERC returned a single record of Grass Snake, located approximately 1.8km south of the site, recorded in 2001.
- 5.7.3 **Survey Results and Evaluation.** Specific survey work for reptiles was undertaken at the site during 2020, the results of which are summarised in Table 5.9 below and illustrated on Plan 5176/ECO6.

	2.1	Commo	n Lizard	Slow	Worm	Grass	Snake	Other Species
Visit	Date	Adult	Juv.	Adult	Juv.	Adult	Juv.	Other Species
1	14/04/2020	0	0 0 2 0 2				0	2x Common Toad
2	20/04/2020	0	0	0	0	3	0	2x Common Toad
3	27/04/2020	0	0	1	0	3	0	2x Common Toad
4	05/05/2020	0	0	0	0	3	1	6x Common Toad
5	11/05/2020	0	0	0	0	4	2	3x Common Toad
6	15/05/2020	0	0	0	0	5	0	0
7	02/06/2020	0	0	0	0	0	0	0
F	Peak Count		)	2	2	5	5	

Table 5.12. Reptile survey results summary.

5.7.4 The survey work undertaken confirmed the presence of common reptile species, with peak counts of two Slow-worm and five Grass Snake was recorded during the survey work at the site, with the majority of animals recorded within the grassland margins in the central parts of the site. A single slow worm was also found within the traditional orchard habitat (transect F). The area of suitable reptile habitat at the site measures approximately c.6.5ha and therefore the peak count equates to a population of <0.5 slow worm per hectare and <1 grass snake per hectare, which would be classified as a low population of each species

under the standard guidance<sup>21</sup>. As such, it is considered that the population of reptiles supported by the site is of importance at the local level only.

5.7.5 The proposals will affect areas of suitable habitat confirmed to support common reptile species and accordingly, will result in the loss of available habitats and potential for killing or injury of individuals that may be present. As such, suitable mitigation is proposed in order to ensure that reptiles are fully safeguarded under the proposals, as described at Chapter 6 below. In addition, the proposals incorporate substantial areas of informal open space and native habitats representing suitable reptile habitats, which will (subject to suitable management) will provide appropriate opportunities to continue to support the reptile populations present.

### 5.8 **Birds**

- 5.8.1 **Legislation.** All wild birds and their nests receive protection under Section 1 of the Wildlife and Countryside Act 1981 (as amended) in respect of killing and injury, and their nests, whilst being built or in use, cannot be taken, damaged or destroyed. Species included on Schedule 1 of the Act receive greater protection and are subject to special penalties (see Appendix 5176/4 for detailed provisions).
- 5.8.2 **Conservation Status.** The conservation importance of British bird species is categorised based on a number of criteria including the level of threat to a species' population status<sup>22</sup>. Species are listed as Green, Amber or Red. Red Listed species are considered to be of the highest conservation concern being either globally threatened and or experiencing a high/rapid level of population decline (>50% over the past 25 years). A number of birds are also S41 Priority Species. Red and Amber listed species and priority species should be assessed as important ecological features.
- 5.8.3 **Background Records.** Information from the data search included records for several bird species in the vicinity of the site, including the Wildlife and Countryside Act Schedule 1, Part 1 species Green Sandpiper *Tringa ochropus*, the Red Listed and Priority Species Linnet *Linaria cannabina*, Lapwing *Vanellus vanellus*, Yellowhammer *Emberiza citronella*, Marsh Tit *Poecile palustris*, Spotted Flycatcher *Muscicapa striata*, Cuckoo *Cuculus canorus* and Herring Gull *Larus argentatus* and the Amber Listed species Wheatear *Oenanthe oenanthe*, Common Sandpiper *Actitis hypoleucos*, Meadow Pipit *Anthus pratensis*, Pintail *Anas acuta* and Redshank *Tringa tetanus*. Of these, a single record of Common Sandpiper (identified as arising from Stratfield Brake Wood and Fields) relates to a grid reference that appears to be situated within the western field within the site, from 2002.
- 5.8.4 **Survey Results and Evaluation.** A number of species of bird were observed within the site during the survey work undertaken, including Bullfinch *Pyrrhula pyrrhula*, Blue Tit *Cyanistes caeruleus*, Wood Pigeon *Columba palumbus*, Blackbird *Turdus merula*, Robin *Erithacus rubecula*, Wren *Troglodytes troglodytes*, Jackdaw *Corvus monedula*, Pheasant *Phasianus colchicus* and Great Tit *Parus major*. In particular, Bullfinch was recorded exhibiting nest-building behaviour within dense vegetation in the centre of the site, whilst Blue Tit was recorded nesting within cavities in the structure of building B6.
- 5.8.5 The majority of the birds recorded at the site are not listed as having any special conservation status, although Bullfinch (seen nesting on site) is Amber Listed due to strong

<sup>&</sup>lt;sup>21</sup> Herpetofauna Groups of Britain and Ireland (1998) 'Evaluating local mitigation/translocation programmes: Maintaining Best Practice and lawful standards'

<sup>&</sup>lt;sup>22</sup> Eaton MA, Aebischer NJ, Brown AF, Hearn RD, Lock L, Musgrove AJ, Noble DG, Stroud DA and Gregory RD (2015) 'Birds of Conservation Concern 4: the population status of birds in the United Kingdom, Channel Islands and the Isle of Man' British Birds 108, pp.708-746



UK declines in these species, while Bullfinch is also a Priority Species. Further, the site contains several habitats suitable for foraging and nesting birds including woodland, orchards, trees and scrub and as such the site is considered to be of value for birds at the local level.

5.8.6 The proposals incorporate the retention of the majority of habitats present offering raised opportunities for bird species, including woodland, hedgerows, trees and grassland, such that this will continue to provide suitable opportunities in the long term. Nonetheless, the proposals will result in the loss of sections of hedgerow, boundary vegetation and scrub and this could potentially affect any nesting birds that may be present at the time of works. Accordingly, safeguards in respect of nesting birds are proposed, as detailed in Chapter 6 below. In the long-term, new nesting opportunities will be available for birds as described in Chapter 6 below.

### 5.9 **Invertebrates**

- 5.9.1 Legislation. A number of invertebrate species are listed under Schedule 5 of the Wildlife and Countryside Act 1981 (as amended). In addition, Large Blue Butterfly Maculinea arion, Fisher's Estuarine Moth Gortyna borelii lunata and Lesser Whirlpool Ram's-horn Snail Anisus vorticulus receive protection under the Conservation of Habitats and Species Regulations 2017 (as amended); refer to Appendix 5176/4 for detailed provisions. A number of invertebrates are also S41 Priority Species. Where such species are present, they should be assessed as important ecological features.
- 5.9.2 **Background Records.** No records of invertebrates were returned from within or adjacent to the site. A number of records of notable species were returned from TVERC, including the Priority Species Cinnabar *Tyria jacobaea*, and the true-fly species *Volucella zonaria*, *Epistrophe diaphana* and *Cheilosia soror*, with the closest records being for *Epistrophe diaphana* and *Cheilosia soror*, both recorded in 2011, approximately 0.3km south of the site.
- 5.9.3 **Survey Results and Evaluation.** No evidence for the presence of any protected, rare or notable invertebrate species was recorded within the site. The habitats present provide a range of opportunities for invertebrate species, in particular within the woodland, ponds, scrub and boundary vegetation, albeit the arable areas (representing the majority of areas affected under the proposed development), are unlikely to support significant invertebrate species will be retained under the proposals, whilst the opportunity exists under the proposals to incorporate a range of new and enhanced opportunities to benefit invertebrate species in the long term, as set out at Chapter 6.

### 5.10 Summary

5.10.1 On the basis of the above, a summary of the evaluation of fauna is provided below:



#### Table 5.13. Evaluation summary of fauna forming important ecological features.

Species / Group	Supported by or associated with the site	Level of Importance
Bats – Roosting	Confirmed roost in building B6 and potential roosting habitat in retained trees	Local
Bats – Foraging / Commuting	Confirmed presence	Local
Reptiles	Confirmed presence	Local
Birds	Confirmed presence	Local

# 5.10.2 Other fauna supported by the site include non-priority species of mammals, amphibians and invertebrates. However, these species do not form important ecological features.

### 6 Mitigation Measures and Biodiversity Net Gains

### 6.1 **Mitigation**

6.1.1 Based on the habitats, ecological features and associated fauna identified within / adjacent to the site, it is proposed that the following mitigation measures (**MM1** to **MM8**) are implemented under the proposals. Further, detailed mitigation strategies or method statements can be secured via suitably-worded planning conditions, as recommended by relevant best practice guidance (BS 42020:2019).

### General Construction Safeguards and Pollution Prevention

- 6.1.2 **MM1 Pollution Prevention.** In order to safeguard retained habitats (including offsite habitats) against any potential run-off or pollution events during construction, suitable safeguards and working practices should be ensured during all construction works, including in particular the following measures:
  - Storage areas for chemicals, fuels, etc. will be sited well away from the northern and eastern site boundaries (minimum 10m), and stored on an impervious base within an oil-tight bund with no drainage outlet. Spill kits with sand, earth or commercial products approved for the stored materials shall be kept close to storage areas for use in case of spillages;
  - Damping down of dust sources and covering of loose materials to reduce dust deposition within adjacent habitats;
  - Where possible, and with prior agreement of the sewage undertaker, silty water should be disposed of to the foul sewer or via another suitable form of disposal, e.g. tanker off-site;

### Hedgerows and Trees

6.1.3 **MM2 – Hedgerow and Tree Protection.** All hedgerows and trees to be retained within the proposed development shall be protected during construction in line with standard arboricultural best practice (BS5837:2012) or as otherwise directed by a suitably competent arboriculturalist. This will involve the use of protective fencing or other methods appropriate to safeguard the root protection areas of retained trees / hedgerows.

<u>Bats</u>

- 6.1.4 **MM3 Felling of Trees Supporting Bat Roosting Potential.** No trees supporting bat roosting potential have been identified for removal under the current layout, although should a need for works to these trees be identified at a later stage (e.g. for health and safety purposes) it is recommended a suitably qualified ecologist is consulted to advise on any further survey requirements and mitigation measures. Such measures may include climbing inspections to investigate potential roosting features and soft felling of trees under an ecological watching brief.
- 6.1.5 **MM4 Sensitive Lighting.** The development proposals are well-suited to preserving the dark corridors where most bat activity on site has been recorded. For instance, the proposed buildings west of the woodland are largely fronted into the existing courtyard and as such any necessary lighting is likely to be shielded from the woodland. Further, under the proposals, boundary corridor C2 and hedgerow H9 (both of which were subject to relatively high bat activity during the survey work) are to be largely bordered by greenspace and as such will be largely separated from new lighting.



- 6.1.6 Light-spill onto other retained and newly created habitat across the site will also be minimised in accordance with good practice guidance<sup>23</sup> to reduce potential impacts on light-sensitive bats (and other nocturnal fauna). This may be achieved through the implementation of a sensitively designed lighting strategy, with consideration given to the following key factors:
  - Light exclusion zones ideally no lighting should be used in areas likely to be used by bats. Light exclusion zones or 'dark buffers' may be used to provide interconnected areas free of artificial illumination to allow bats to move around the site;
  - Appropriate luminaire specifications consideration should be given to the type of luminaires used, in particular luminaries should lack UV elements and metal halide and fluorescent sources should be avoided in preference for LED luminaries. A warm white spectrum (ideally <2,700K) should be adopted to reduce the blue light component;
  - Light barriers / screening new planting (e.g. hedgerows and trees) or fences, walls and buildings can be strategically positioned to reduce light spill;
  - Spacing and height of lighting units increasing spacing between lighting units will
    minimise the area illuminated and allow bats to fly in the dark refuges between
    lights. Reducing the height of lighting will also help decrease the volume of
    illuminated space and give bats a chance to fly over lighting units (providing the
    light does not spill above the vertical plane). Low level lighting options should be
    considered for any parking areas and pedestrian / cycle routes, e.g. bollard lighting,
    handrail lighting or LED footpath lighting;
  - Light intensity light intensity (i.e. lux levels) should be kept as low as possible to reduce the overall amount and spread of illumination;
  - Directionality to avoid light spill lighting should be directed only to where it is needed. Particular attention should be paid to avoid the upward spread of light so as to minimise trespass and sky glow;
  - **Dimming and part-night lighting** lighting control management systems can be used, which involves switching off/dimming lights for periods during the night, for example when human activity is generally low (e.g. 12.30 5.30am). The use of such control systems may be particularly beneficial during the active bat season (April to October). Motion sensors can also be used to limit the time lighting is operational.

### <u>Reptiles</u>

6.1.7 **MM5** - **Reptile Mitigation.** As set out above, the site was recorded to support low populations of the common reptile species Grass Snake and Slow-worm. Accordingly, mitigation measures will be required in order to safeguard the reptile populations present under the proposed development and avoid any potential offence. Suitable mitigation measures would likely be provided through an appropriate translocation exercise, whereby individual reptiles are relocated away from areas affected by development.

<sup>&</sup>lt;sup>23</sup> Bat Conservation Trust and Institute of Lighting Professionals (2018) 'Guidance Note 08/18: Bats and artificial lighting in the UK'; Stone, E.L. (2013) 'Bats and lighting: Overview of current evidence and mitigation guidance.'; ILP (2011) 'Guidance notes for the reduction of obtrusive light' Institution of Lighting Professionals, GN01:2011.



The proposals incorporate substantial retained and new ecological habitats, such that 6.1.8 considerable potential exists for the incorporation of suitable new/enhanced opportunities suitable to continue to support the reptile populations in the long term. Subject to suitable programming, appropriate habitat provision/enhancement measures would therefore likely be available in the long term under the proposals in order to continue to accommodate the reptile populations within the site. Such areas should incorporate new wildflower grassland areas, along with additional features such as hibernacula, varied topography and features such as log and rock piles specifically designed for the benefit of reptiles (and likely linking with offsite habitats). The provision of such mitigation would be required in order to ensure that legislative requirements in respect of this protected species group are addressed, whilst further confidence in the precise details of any mitigation scheme/translocation exercise could be suitably ensured through the use of an appropriately worded planning condition or obligation, albeit the precise details would likely need to be determined at the detailed design stage, in particular to reflect proposed development programme and timescales once these are available.

### <u>Hedgehogs</u>

- 6.1.9 **MM6 Hedgehog Safeguards.** In order to safeguard Hedgehogs and other small mammals should they enter the site during construction works, the following measures will be implemented:
  - A watching brief should be maintained for Hedgehog and other small mammals throughout any clearance works;
  - Any piles of material already present on site, particularly vegetation/leaves, etc. and any areas of dense scrub or hedgerows, shall be dismantled/removed by hand and checked for Hedgehog prior to the use of any machinery/disposal;
  - Any material to be disposed of by burning, particularly waste from vegetation clearance and tree works, should not be left piled on site for more than 24 hours in order to minimise the risk of Hedgehogs occupying the pile. If this cannot be avoided, material should be stored within a container such as a skip to prevent animals from gaining access. Any material which has been stored on the ground overnight should be moved prior to burning to allow a thorough check for any animals which may have been occupying the pile;
  - In the event that an injured Hedgehog is found, the animal should be wrapped carefully in a towel, the British Hedgehog Preservation Society (BHPS) phoned (01584 890 801) and the Hedgehog taken to a local vet immediately;
  - To maintain connectivity throughout the site for Hedgehog and to allow access to suitable foraging habitat contained within residential gardens, small holes (13cmx13cm) should be created within garden fences or under gates.

### Nesting Birds

6.1.10 **MM7** – **Timing of Works.** To avoid a potential offence under the relevant legislation, no clearance of suitable vegetation or structures should be undertaken during the bird-nesting season (1<sup>st</sup> March to 31<sup>st</sup> August inclusive). If this is not practicable, any potential nesting habitat to be removed should first be checked by a competent ecologist in order to determine the location of any active nests. Any active nests identified would then need to be cordoned off (minimum 5m buffer) and protected until the end of the nesting season or until the birds have fledged. These checking surveys would need to be carried out <u>no more than three days in advance</u> of vegetation clearance.

#### Invasive Species

6.1.11 **MM8** – **Invasive Species Safeguards.** During the course of the survey work undertaken, the presence of Montbretia, Virginia-creeper and Cotoneaster species was recorded within the existing amenity garden areas at the site. Montbretia, Virginia Creeper and a number of Cotoneaster species are listed on Schedule 9 Part II of the Wildlife and Countryside Act 1981, making it an offence to cause these species to grow in the wild. As such, all relevant precautions should be taken when carrying out actions that could potentially spread these plants. The government has set out guidance on what can be considered 'causing to grow in the wild' within a response to the Schedule 9 review which states:

"We would expect that where plants listed in Schedule 9 are grown in private gardens, amenity areas etc., reasonable measures will be taken to confine them to the cultivated area so as to prevent their spreading to the wider environment and beyond the landowner's control. It is our view that any failure to do so, which in turn results in the plant spreading to the wild, could be considered as 'causing to grow in the wild' and as such would constitute an offence...Additionally, negligent or reckless behaviour such as inappropriate disposal of garden waste, where this results in Schedule 9 species becoming established in the wild would also constitute an offence."

6.1.12 As such, it is recommended that appropriate safeguards be put in place to prevent the spread of the above species during the proposed development works. In practice, it remains acceptable for such species to be included within ornamental planted areas, for instance in residential gardens, whilst the existing amenity garden areas will remain unaffected under the current scheme. Nonetheless, suitable site management procedures to prevent any inadvertent spread (particularly should they spread to other areas of the site in the future) would appear to be appropriate, including in particular suitable disposal of removed vegetative material either through retention and composting on-site or removal to known approved waste facilities.

### 6.2 **Biodiversity Net Gains**

6.2.1 The National Planning Policy Framework (NPPF) encourages new developments to maximise the opportunities for biodiversity through incorporation of enhancement measures. The proposals present the opportunity to deliver ecological enhancements at the site for the benefit of local biodiversity, thereby making a positive contribution towards the broad objectives of national conservation priorities and the local Biodiversity Action Plan (BAP). The recommendations and enhancements summarised below are considered appropriate given the context of the site and the scale and nature of the proposals. Through implementation of the following ecological enhancements (**EE1** to **EE7**), the opportunity exists for the proposals to deliver a number of biodiversity net gains at the site.

### Habitat Creation

6.2.2 **EE1 – New Planting.** The proposed development offers substantial opportunity for new planting, such as within the nature conservation area. It is recommended that where practicable, new planting within the site be comprised of native species of local provenance, including trees and shrubs appropriate to the local area. Suitable species for inclusion within the planting could include native trees such as Oak, Ash, Birch *Betula pendula* and Field Maple, whilst native shrub species of particular benefit would likely include fruit and nut bearing species which would provide additional food for wildlife, such as Blackthorn, Hawthorn, Crab Apple *Malus sylvestris*, Hazel and Elder. Where non-native species are proposed, these should include species of value to wildlife, such as varieties listed on the



RHS' 'Plants for Pollinators' database, providing a nectar source for bees and other pollinating insects.

- 6.2.3 **EE2 Community Orchard**. The proposals include the retention and enhancement of the existing orchard areas, including provision of suitable management and new planting, of benefit to wildlife and contributing to the aims of Oxfordshire and National BAPs in regard to Traditional Orchard habitat.
- 6.2.4 **EE3 Wildflower Grassland.** New areas of wildflower grassland will be created within the site, in order to maximise opportunities for biodiversity under the proposals. Consideration should be given to the laying of wildflower turfs, comprising locally appropriate native species, to establish wildflower grassland. This would ensure rapid establishment of these habitats, and reduce the timeframe for delivering the range of ecological benefits that are proposed.
- 6.2.5 **EE4 Wetland Features.** The proposals include a new drainage features in the south of the site, while the opportunity also exists under the proposals to create other attenuation features such as ponds. Creation of such habitats would provide opportunities for a range of wildlife while also helping to attenuate surface water run-off.

<u>Bats</u>

6.2.6 **EE5 - Bat Boxes.** A number of bat boxes will be incorporated within the proposed development. The provision of bat boxes will provide new roosting opportunities for bats in the area, such as Soprano Pipistrelle, a national Priority Species. A proportion of the bat boxes should be situated on suitable retained trees, erected as high up as possible and sited in sheltered wind-free areas that are exposed to the sun for part of the day, facing a south-east, south or south-westerly direction. In addition, where architectural design allows, a number of integrated bat boxes / roost features should be incorporated into a proportion of the new build. The precise number and locations of boxes / roost features should be determined by a competent ecologist, post-planning once the relevant final development design details have been approved.

<u>Birds</u>

6.2.7 **EE6 – Bird Boxes**. A number of bird nesting boxes will be provided under the proposals. A proportion of these should be sited on suitable, retained trees, situated as high up as possible. In addition, bird boxes should be incorporated within the design of the new buildings, in order to offer nesting opportunities for declining species such as House Sparrow (Priority Species) and Swift *Apus apus* (Amber Listed species). The precise number and locations of boxes should be determined by a competent ecologist, post-planning once the relevant final development design details have been approved.

### **Invertebrates**

6.2.8 **EE7 – Habitat Piles.** A proportion of any deadwood arising from vegetation clearance works should be retained within the site in a number of wood piles located within areas of retained habitats/new planting in order to provide potential habitat opportunities for invertebrate species, which in turn could provide a prey source for a range of other wildlife. In addition, the provision and management of new native landscape planting will likely provide additional opportunities for invertebrates at the site in the long term.

### 7 Biodiversity Net Gain Assessment (BNGA)

### 7.1 **Defra Biodiversity Metric**

- 7.1.1 To quantify the level of biodiversity net gain that can be delivered under the proposed development, the proposals have been considered in accordance with the Defra Biodiversity Metric 3.0 calculation tool and associated user guide<sup>24</sup>. This takes account of the size, distinctiveness and ecological condition of existing and proposed habitat areas to provide a proxy measure of the present and forecast biodiversity value of a site, and therefore determine the overall change in biodiversity value.
- 7.1.2 Relevant outputs from the completed spreadsheet tool and associated target notes are provided at Appendix 5176/5 (a completed copy of the metric calculator tool in MS Excel (.xlsx) format can be provided on request, if required).
- 7.1.3 Broad habitat areas have been identified based on the survey work undertaken at the site, as described above. Habitat conditions and connectivity scores have then been assigned based on the guidance set out in the Technical Supplement<sup>25</sup>, other appropriate guidance and professional judgement.
- 7.1.4 The post development information used to inform the DEFRA 3.0 Biodiversity Metric Calculation Tool are based on the latest proposed drawings (see Appendix 5176/1). Specific considerations and assumptions in regard to individual habitats are noted against the relevant input line within the comments where appropriate.

### 7.2 **Biodiversity Net Gain Assessment**

### Habitat Biodiversity Impact Calculations

- 7.2.1 As set out above, the majority of the proposed development areas are dominated by arable areas, whilst other habitats within the site include woodland, scrub, grassland, ponds and orchard, along with a number of hedgerows.
- 7.2.2 The proposals are for new residential development, access, landscaping and associated works, with associated open space (see Appendix 5176/1).
- 7.2.3 On the basis of the considerations and proposals set out (including the assumptions and limitations set out above and within the comments in the spreadsheet tool, along with the condition assessment summarised at Appendix 5176/5), the DEFRA 3.0 Metric calculator indicates a net habitat biodiversity unit change for the proposals within the site boundary of approximately +6.94 Habitat Units representing a gain of 13.31% within the site boundary.
- 7.2.4 Accordingly, based on the results of the BNGA using the current Defra (3.0) metric calculator, no further offsetting or offsite provision is considered necessary in regard to the current proposals, indeed it is clear that the proposals will result in a net gain in habitat biodiversity units at the site as calculated using the Defra metric.

<sup>&</sup>lt;sup>24</sup> Natural England (July 2021) Natural England Joint Publication JP039. Biodiversity Metric 3.0: auditing and accounting for biodiversity – User Guide.

<sup>&</sup>lt;sup>25</sup> Natural England (July 2021) Natural England Joint Publication JP039. The Biodiversity Metric 3.0: auditing and accounting for biodiversity – Technical Supplement

### Hedgerow Impact Assessment

7.2.5 The proposals incorporate the retention of the majority of the existing hedgerows (with the only exceptions being sections of hedgerows H1, H5 and H8 required to facilitate access into the site and between individual fields within the site), whilst the opportunity exists for new native hedgerows to be incorporated into the proposed development, representing considerable enhancement measures in this regard. In particular, on the basis of the assumptions set out, the DEFRA 3.0 Metric calculator indicates the provision of approximately 240m new native species-rich hedgerows with trees (managed to provide moderate condition) would result in an anticipated net change of at least +1.54 hedgerow units, representing a calculated net gain of 10.67% hedgerow units.

#### **Overall BIA Consideration**

7.2.6 Overall, on the basis of the above considerations and proposed landscape information prepared in respect of the proposed development at the site, the results of the consideration with the Defra Biodiversity Metric 3.0 are summarised below at Table 7.1, below, whilst copies of the relevant sections of the completed BIA tool are provided at Appendix 5176/5.

Table 7.1. Summary results of consideration using Defra Biodiversity Metric 3.0 based on the current	
proposals (see Appendices 5176/1 and 5176/5)	

Unit type	Existing baseline 'value'	Calculated 'value' under the proposals	Identified net unit change	Identified net % change		
Habitat units	52.13 units	59.07 units	+6.94 units	+13.31%		
Hedgerow units (based on provision of at least 240m new native hedgerows with trees)	14.40 units	15.94 units	+1.54 units	+10.67%		
River units	N/A	A – No Rivers or Streams	present/affected			

- 7.2.7 A number of faunal enhancements are proposed under the scheme, which are anticipated to provide additional gains for biodiversity. These faunal enhancements include the provision of bat and bird boxes, as set out above. However, it is not possible to quantify faunal enhancements with the DEFRA 3.0 Biodiversity Impact Assessment Calculator and these are therefore additional to the calculated Net Gain figure using the tool.
- 7.2.8 On this basis (and subject to the successful implementation of the proposed measures and long term suitable management), the proposals represent the opportunity to provide substantial calculated net gains in biodiversity (in line with the 10% figure identified within emerging policy and legislative requirements).

### 8 Conclusions

- 8.1 Aspect Ecology has carried out an Ecological Appraisal of the proposed development, based on the results of a desktop study, Phase 1 habitat survey and a number of detailed protected species surveys.
- 8.2 The available information confirms that no statutory or non-statutory nature conservation designations are present within or adjacent to the site, and none of the designations within the surrounding area are likely to be adversely affected by the proposals.
- 8.3 The Phase 1 habitat survey has established that the site is dominated by habitats not considered to be of ecological importance, whilst the proposals have sought to retain those features identified to be of value. Where it has not been practicable to avoid loss of habitats, new habitat creation has been proposed to offset losses, in conjunction with the landscape proposals.
- 8.4 The habitats within the site support several protected species, including species protected under both national and European legislation. Accordingly, a number of mitigation measures have been proposed to minimise the risk of harm to protected species, with compensatory measures proposed, where appropriate, in order to maintain the conservation status of local populations.
- 8.5 In conclusion, the proposals have sought to minimise impacts and subject to the implementation of appropriate avoidance, mitigation and compensation measures, it is considered unlikely that the proposals will result in significant harm to biodiversity. On the contrary, the opportunity exists to provide a number of biodiversity net gains as part of the proposals.

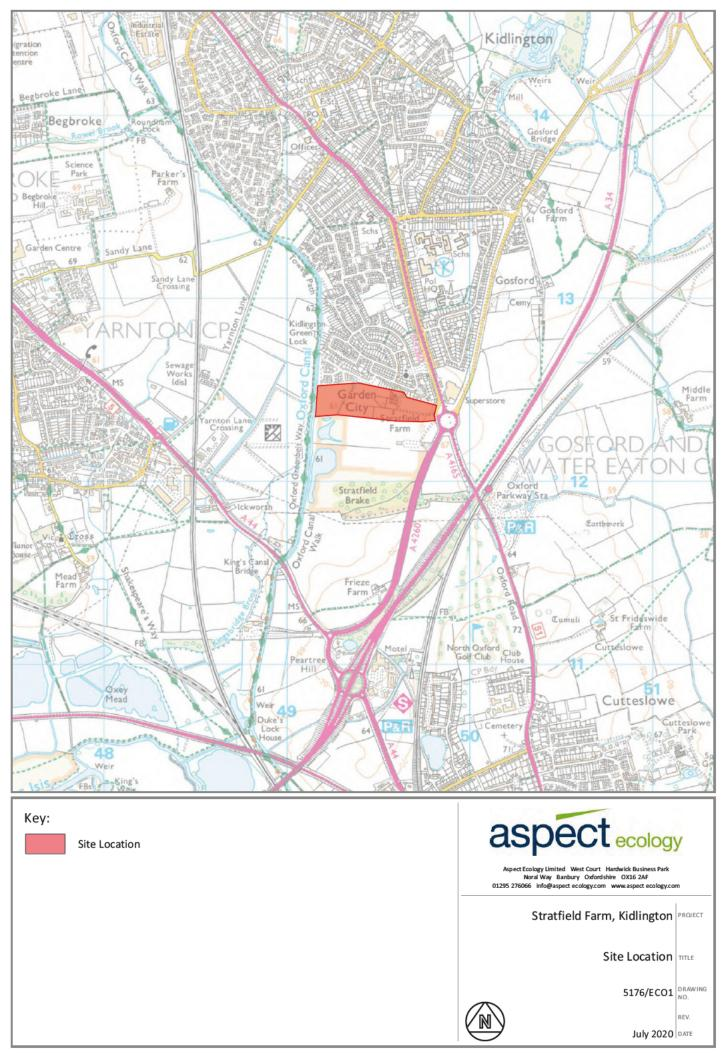


### Plans



# Plan 5176/ECO1:

Site Location

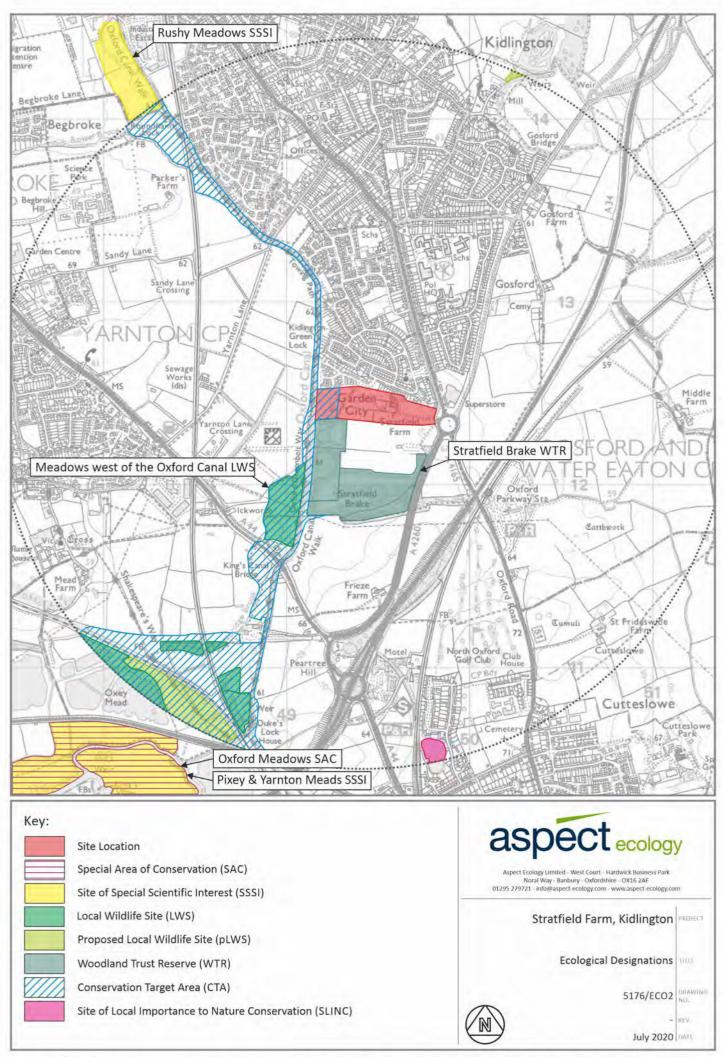


Based upon the Ordnance Survey map with permission of the Controller of Her Majesty's Stationery Office, Crown Copyright. Aspect Ecology Ltd, West Court, Hardwick Business Park, Noral Way, Banbury, Oxfordshire, OX16 2AF. Licence No. 100045262



# Plan 5176/ECO2:

Ecological Designations



Based upon the Ordnance Survey map with permission of the Controller of Her Majesty's Stationery Office. © Crown Copyright: Aspect Ecology Ltd, West Court, Hardwick Business Pack, Noral Way, Banbury, Colordshire, CXL6 2AF. Econes No. 100045262



### Plan 5176/ECO3:

Habitats and Ecological Features





# Plan 5176/ECO4:

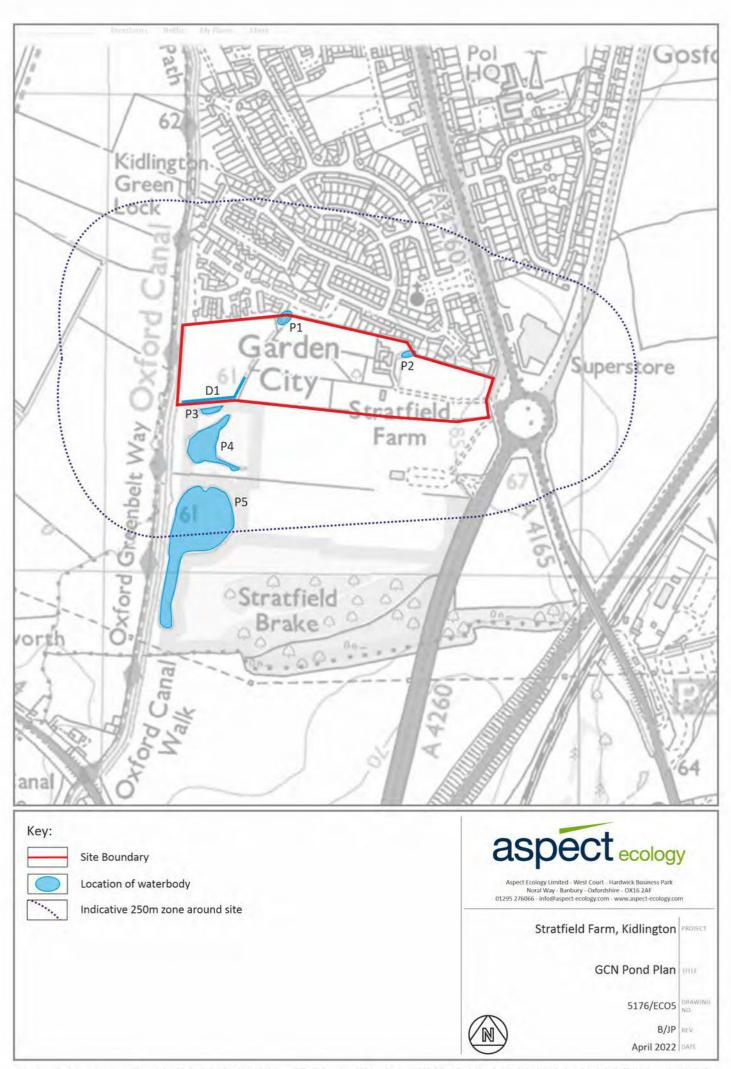
Bat Survey Plan





# Plan 5176/ECO5:

GCN Pond Plan

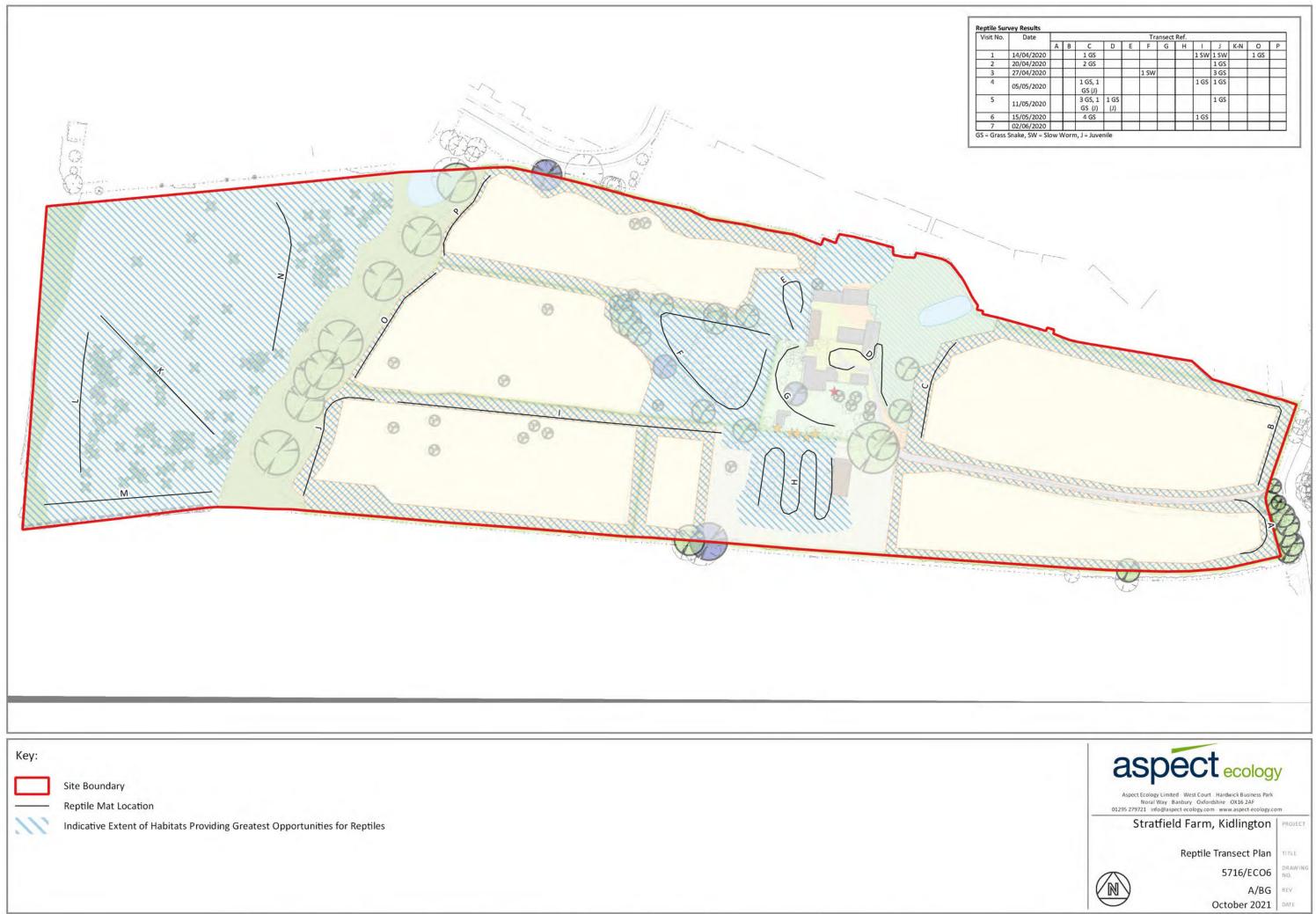


Based upon the Ordnance Survey map with permission of the Controller of Her Majesty's Stationery Office; @ Crown Copyright: Aspect Ecology Ud, West Court, Bardwick Business Park, Noral Way, Banbury, Oxfordshire, OXIG 2AF, Licence No. 100045262



# Plan 5176/ECO6:

Reptile Transect Plan



Date	1	Transect Ref.											
	A	В	С	D	Ε	F	G	н	1	J	K-N	0	P
4/04/2020			1 GS						1 SW	1 SW	-	1 GS	-
20/04/2020			2 GS							1 GS	-		-
27/04/2020						1 SW				3 GS	-		
5/05/2020			1 GS, 1 GS (J)						1 GS	1 GS			
1/05/2020			3 GS, 1 GS (J)	1 GS (J)						1 GS			
15/05/2020			4 GS						1 GS				
2/06/2020													



# Appendices



# Appendix 5176/1:

Proposed Landscape Plan

Internal Street Trees Tillia rancho Ulmus new horizon Acer campestre 'Streetwise' Tillia tomentosa Brabant Carpinus betulus 'Lucas' Corvlus colurna Malus trilobata Malus tschonoskii Pyrus calleryana Chanticleer



**Open Space Trees** Quercus robur Tillia cordata Tillia x euchlora Fagus slvatica Corpinus betula Sorbus acucuparia Sorbus aria 'Whitebeam Corylus avallana 'Hazel' Acer campestre Turkey oak Pine sylvestris



Native Shrub Planting Cornus sanguinea Corylus avellana Ligustrum vulgare Prunus spinosa Rhamnus cathartica viburnum lanata Viburnum opulus Acer campestre Alnus glutinosa Betula pendula Prunus avium





Proposed Hoggin footpath and cycle route through new species-rich wildflower and wet grassland areas provided for ecological benefits.

Established Category B tree belt which bisects the site identified as being of moderate amenity value.

> Opportunities to retain and enhance areas of Traditional Orchard within the centre of the site.

Street trees to provide vertical interest to the scheme with an emphasis on seasonal colour. Planting of these in strategic locations serve to enhance the street scene.

Pocket of Category B, predominantly self set trees identified as being of moderate amenity value.

> New native planting to t rear of the properties provides reinforcement to northern boundary.

Attenuation basin provides opportunities for extensive new species-rich wildflower and wet grassland areas that will provide localised biodiversity enhancements. ANT SK PALADING

Area of public open space within the southern portion of the site to incorporate a mosaic of habitats and native planting.

Modern Orchard

Proposed location of LEAP

Retention and enhancement of the southern site boundary, assisting to integrate the site and existing settlement edge of Kidlington into the recieving landscape fabric.

#### Attenuation planting and wetland meadow Emorsgate Wet Grass Mix EM8, Cornus sanguinea, Coppiced willow (Salix alba), Alder, Silver Birch, Osier.



**Ornamental Shrubs** 

Azalea 'Pleasant White', Cistus corbariensis, Cornus sanguinea, Euonymus fortunei 'Silver Queen', Fatsia japonica, Hebe 'Nicola's Blush', Hebe rakaiensis, Viburnum davidii

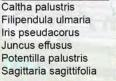


#### Native Hedge Planting

Acer campestre, Crataegus monogyna, llex aquifolium, Corylus avellana, Ligustrum vulgare, Prunus spinosa, Viburnum lanata, Viburnum opulus Marginal Planting Mix













Species Rich Wildflower Emorsgate EM2,	Office, © Crown Copyrig	ce Survey map with permission of The Controller of Her Majesty's Statione pt. nng Ltd., West Court, Herdwick Business Park, Noral Way, Barbury OX16
General Purpose Meadow Mix, EH1 Hedgerow Mix & EM10 Tussock Mix		$\bigcirc$
	0m Key:	20m 40m 100m
Garden Trees Malus hupehensis		Site Boundary
Magnolia Carpinus betula fastigiata Sorbus 'golden wonder'		Oxford Greenbelt Way
	States -	Existing/Retained Vegetation
NO AND	-	Proposed Open Space Tree Planting
	000	Proposed Street Tree Planting
	d-	Proposed Garden Tree Planting
A CONTRACTOR	Ø	Proposed Feature Tree Planting
1 ANS	manue	Proposed Native Hedge Planting
		Proposed Native Shrub Planting
ing to the perties		Proposed Ornamental Hedge Planting
ment to the ndary.		Proposed Ornamental Shrub Planting
		Attenuation Basin
		Marginal Planting
Internal ornamental trees, hedges and	and a second	Attenuation Wet Grass Mix
shrub planting is included to create a high quality landscape		Proposed Species Rich Wildflower Grass Mix
setting for the new properties, this will		Mown Grass Footpath
offer wildlife interest to the area.		Hoggin Footpath
		Proposed Tarmac Road & Path
1. 3.		Proposed Residential Parking
1 hanna the		

Ornamental Hedge Planting:





REV DATE

### aspect landscape planning

### Stratfield Farm, Kidlington Landscape Masterplan CLIENT

### Manor Oak Homes

scale	MAR 2022	DRAWN	CHK.D		
1:2500 @ A3		BS	BM		
DRAWING NUMBER 6078/ ASP3		REVISION			

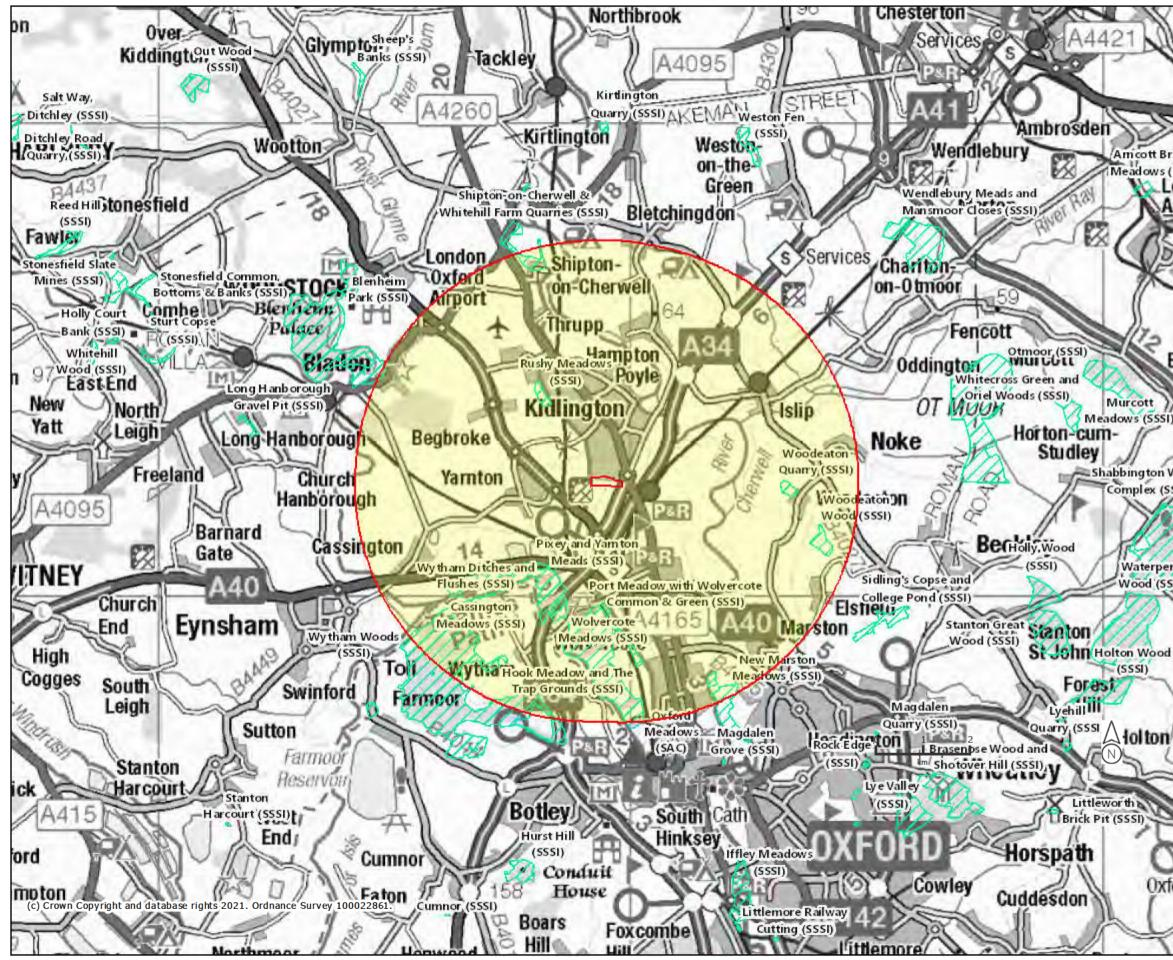


# Appendix 5176/2:

Desktop Study Data

# MAGîC

### **Statutory Designations Within 5km**



in .	
t	
1	
0	
idae	
sssi)	
ower	
meon	
0	
1	
Up	
Am	
. 9	
Boars	
IZI	
PT.	
H	
Noods	
ssi)	
14	
14	
ry 🖊	
ry sl)	
_	
1	
X	
21	
N	
Z	
5	
10	
H	
ord	
1	
Grea	

### Legend

Sites of Special Scientific Interest (England)

Special Areas of Conservation (England)

Projection = OSGB36					
xmin = 429500	0		1.5		3
ymin = 202200					
max = 469800			km		-
/max = 222700					
Map produced by MAG					
Copyright resides wit					
nust not be reproduc					
nformation in MAGIC					
hat is being maintai					
originating organisatio					
details as information				represen	tativ
ather than definitive	at this	s stage.			

#### 31/08/2021

Site Check Report Report generated on Tue Aug 31 2021 You selected the location: Centroid Grid Ref: SP49481243 The following features have been found in your search area:

Sites of Special Scientific Interest (England)

Name Reference Natural England Contact Natural England Phone Number Hectares Citation Hyperlink

Name Reference Natural England Contact Natural England Phone Number Hectares Citation Hyperlink

Name Reference Natural England Contact Natural England Phone Number Hectares Citation Hyperlink

Name Reference Natural England Contact Natural England Phone Number Hectares Citation Hyperlink

Name Reference Natural England Contact Natural England Phone Number Hectares Citation Hyperlink

Name Reference Natural England Contact Natural England Phone Number Hectares Citation Hyperlink

Name Reference Natural England Contact Natural England Phone Number Hectares Citation Hyperlink

Name Reference Natural England Contact Natural England Phone Number Hectares Citation Hyperlink

Name Reference Natural England Contact Natural England Phone Number Hectares Woodeaton Wood SSSI 1006198 Conservation Delivery Team 0845 600 3078 14.03 1001261 http://designatedsites.naturalengland.org.uk/SiteDetail.aspx?SiteCode=s1001261

Blenheim Park SSSI 1000732 SAM MERRELL 0845 600 3078 224.26 1001566 http://designatedsites.naturalengland.org.uk/SiteDetail.aspx?SiteCode=s1001566

Wytham Ditches and Flushes SSSI 1000913 Conservation Delivery Team 0845 600 3078 2.74 1004058 http://designatedsites.naturalengland.org.uk/SiteDetail.aspx?SiteCode=s1004058

Shipton-on-Cherwell & Whitehill Farm Quarries SSSI 1000433 Conservation Delivery Team 0845 600 3078 26.97 1000312 http://designatedsites.naturalengland.org.uk/SiteDetail.aspx?SiteCode=s1000312

Rushy Meadows SSSI 1000951 Conservation Delivery Team 0845 600 3078 8.93 1001685 <u>http://designatedsites.naturalengland.org.uk/SiteDetail.aspx?SiteCode=s1001685</u>

Wolvercote Meadows SSSI 1000952 Conservation Delivery Team 0845 600 3078 7.06 1001707 http://designatedsites.naturalengland.org.uk/SiteDetail.aspx?SiteCode=s1001707

Wytham Woods SSSI 1000812 Conservation Delivery Team 0845 600 3078 423.83 1001309 http://designatedsites.naturalengland.org.uk/SiteDetail.aspx?SiteCode=s1001309

Cassington Meadows SSSI 1000771 Conservation Delivery Team 0845 600 3078 6.89 1006658 http://designatedsites.naturalengland.org.uk/SiteDetail.aspx?SiteCode=s1006658

Hook Meadow and The Trap Grounds SSSI 1000569 Conservation Delivery Team 0845 600 3078 11.85

#### 31/08/2021

Citation Hyperlink

Name Reference Natural England Contact Natural England Phone Number Hectares Citation Hyperlink

Name Reference Natural England Contact Natural England Phone Number Hectares Citation Hyperlink

Name Reference Natural England Contact Natural England Phone Number Hectares Citation Hyperlink

Name Reference Natural England Contact Natural England Phone Number Hectares Citation Hyperlink

Special Areas of Conservation (England)

Name Reference Hectares Hyperlink 1002183

http://designatedsites.naturalengland.org.uk/SiteDetail.aspx?SiteCode=s1002183

New Marston Meadows SSSI 1000756 Conservation Delivery Team 0845 600 3078 44.7 1006612 http://designatedsites.naturalengland.org.uk/SiteDetail.aspx?SiteCode=s1006612

Pixey and Yarnton Meads SSSI 1000777 Conservation Delivery Team 0845 600 3078 86.38 1000131 http://designatedsites.naturalengland.org.uk/SiteDetail.aspx?SiteCode=s1000131

Port Meadow with Wolvercote Common & Green SSSI 1000778 Conservation Delivery Team 0845 600 3078 167.14 1000153 http://designatedsites.naturalengland.org.uk/SiteDetail.aspx?SiteCode=s1000153

Woodeaton Quarry SSSI 1000810 Conservation Delivery Team 0845 600 3078 7.3 1001234 http://designatedsites.naturalengland.org.uk/SiteDetail.aspx?SiteCode=s1001234

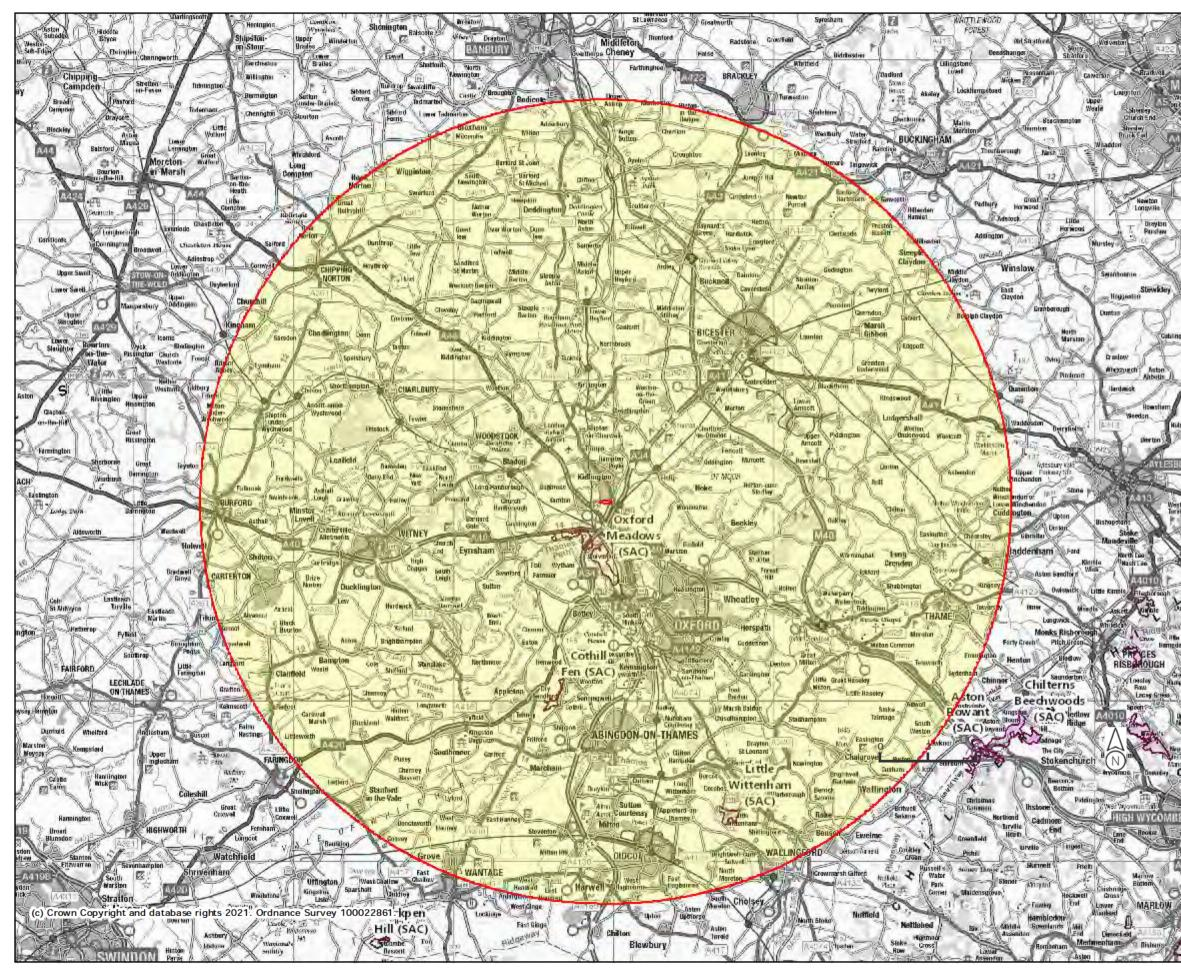
OXFORD MEADOWS UK0012845 265.31 http://jncc.defra.gov.uk/protectedsites/sacselection/sac.asp?eucode=UK0012845 Site Check Report Report generated on Tue Aug 31 2021 You selected the location: Centroid Grid Ref: SP49481242 The following features have been found in your search area:

SSSI Impact Risk Zones - to assess planning applications for likely impacts on SSSIs/SACs/SPAs & Ramsar sites (England)

1. DOES PLANNING PROPOSAL FALL INTO ONE OR MORE ( THE CATEGORIES BELOW?	OF2. IF YES, CHECK THE CORRESPONDING DESCRIPTION(S) BELOW. LPA SHOULD CONSULT NATURAL ENGLAND ON LIKELY RISKS FROM THE FOLLOWING:
All Planning Applications	NATURAL ENGLAND ON LIKELT RISKS FROM THE FOLLOWING.
Infrastructure	Airports, helipads and other aviation proposals.
Wind & Solar Energy	
Minerals, Oil & Gas	Planning applications for quarries, including: new proposals, Review of Minerals Permissions
Willerais, Oli & Gas	(ROMP), extensions, variations to conditions etc. Oil & gas exploration/extraction.
Rural Non Residential	
Residential	
Rural Residential	
Air Pollution	Any industrial/agricultural development that could cause AIR POLLUTION (incl: industrial processes,
	livestock & poultry units with floorspace > 500m <sup>2</sup> , slurry lagoons > 750m <sup>2</sup> & manure stores > 3500t).
Combustion	General combustion processes >50MW energy input. Incl: energy from waste incineration, other incineration, landfill gas generation plant, pyrolysis/gasification, anaerobic digestion, sewage treatment works, other incineration/ combustion.
Waste	
Composting	
Discharges	Any discharge of water or liquid waste of more than 5m³/day to ground (ie to seep away) or to surface water, such as a beck or stream.
Water Supply	
Notes 1	
Notes 2	
GUIDANCE - How to use the Impact Risk Zones	/Metadata_for_magic/SSSI IRZ User Guidance MAGIC.pdf
1. DOES PLANNING PROPOSAL FALL INTO ONE OR MORE ( THE CATEGORIES BELOW?	OF2. IF YES, CHECK THE CORRESPONDING DESCRIPTION(S) BELOW. LPA SHOULD CONSULT NATURAL ENGLAND ON LIKELY RISKS FROM THE FOLLOWING:
All Planning Applications	
Infrastructure	Pipelines, pylons and overhead cables. Any transport proposal including road, rail and by water (excluding routine maintenance). Airports, helipads and other aviation proposals.
Wind & Solar Energy	
Minerals, Oil & Gas	Planning applications for quarries, including: new proposals, Review of Minerals Permissions (ROMP), extensions, variations to conditions etc. Oil & gas exploration/extraction.
Rural Non Residential	
Residential	
Rural Residential	
Air Pollution	Any industrial/agricultural development that could cause AIR POLLUTION (incl: industrial processes, livestock & poultry units with floorspace > 500m², slurry lagoons > 200m² & manure stores > 250t).
Combustion	General combustion processes >20MW energy input. Incl: energy from waste incineration, other incineration, landfill gas generation plant, pyrolysis/gasification, anaerobic digestion, sewage treatment works, other incineration/ combustion.
Waste	Landfill. Incl: inert landfill, non-hazardous landfill, hazardous landfill.
Composting	Any composting proposal with more than 75000 tonnes maximum annual operational throughput. Incl: open windrow composting, in-vessel composting, anaerobic digestion, other waste management.
Discharges	Any discharge of water or liquid waste of more than 5m³/day to ground (ie to seep away) or to surface water, such as a beck or stream.
Water Supply	Large infrastructure such as warehousing / industry where total net additional gross internal floorspace following development is 1,000m² or more.
Notes 1	
Notes 2	
GUIDANCE - How to use the Impact Risk Zones	/Metadata_for_magic/SSSI IRZ User Guidance MAGIC.pdf

# MAGiC

### International Designations Within 25km



Braat unford Willian	Legend
HIT	Special Areas of Conservation (England)
ILTON tophtin () u	
A FE	
H	
Seathing	
(A)	
nor	
. Are	
1 Con	
with the second	
SRI Pr	
an Alexandre	
a Ca Halton	
Street Came	
namore )	
1	
Gre	
P	
freat Kingshill	
	Projection = OSGB36
16	xmin = 390800     0     4.5     9       ymin = 184800     1     1       xmax = 509600     1
E E	ymax = 241800 Map produced by MAGIC on 31 August, 2021.
Nert	Copyright resides with the data suppliers and the map must not be reproduced without their permission. Some information in MAGIC is a snapshot of the information
C Doan	that is being maintained or continually updated by the originating organisation. Please refer to the metadata for details as information may be illustrative or representative
T Lecond	rather than definitive at this stage.

#### 31/08/2021

Site Check Report Report generated on Tue Aug 31 2021 You selected the location: Centroid Grid Ref: SP49491243 The following features have been found in your search area:

#### Special Areas of Conservation (England)

Name Reference Hectares Hyperlink

Name Reference Hectares Hyperlink

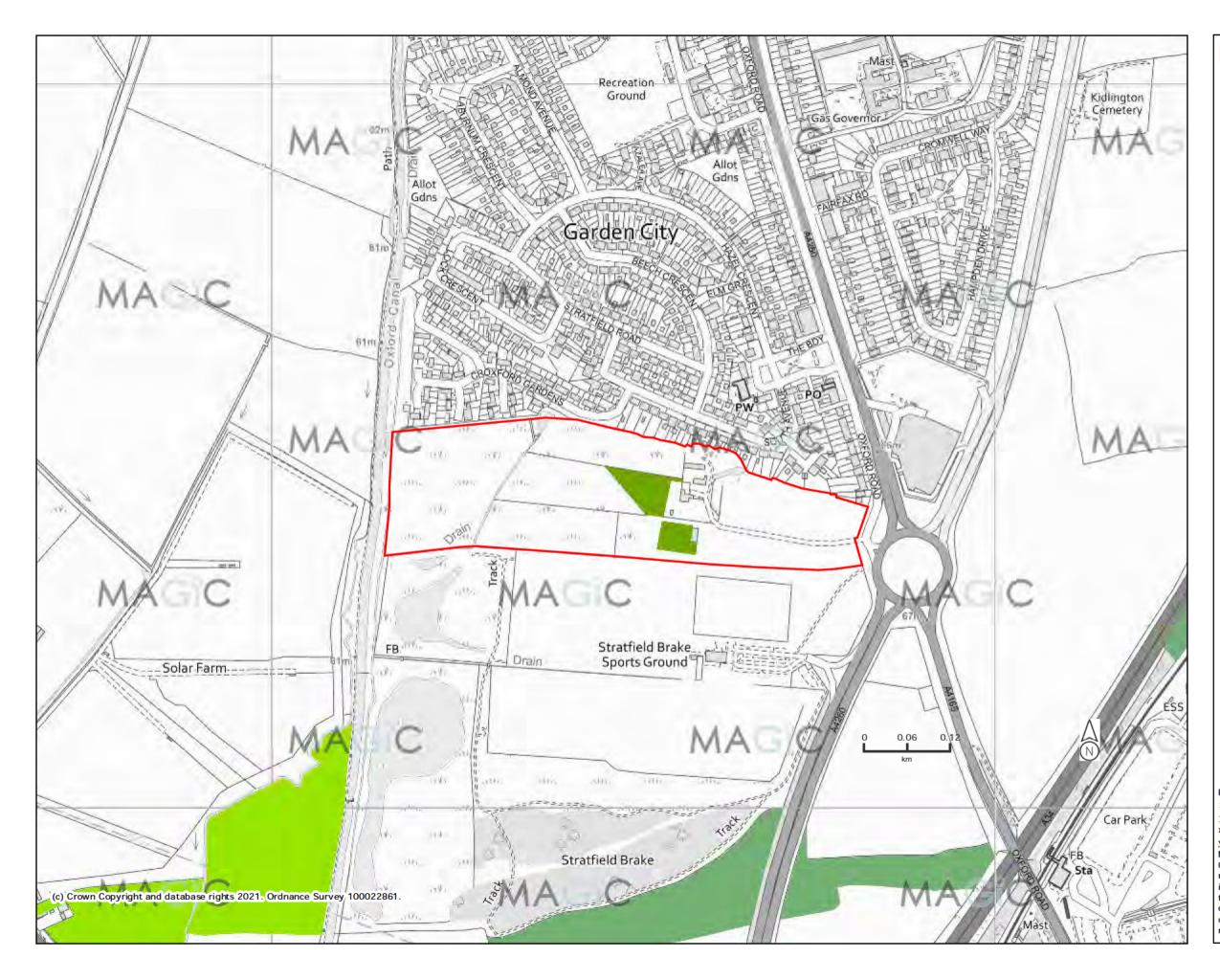
Name Reference Hectares Hyperlink LITTLE WITTENHAM UK0030184 68.92 http://jncc.defra.gov.uk/protectedsites/sacselection/sac.asp?eucode=UK0030184 OXFORD MEADOWS UK0012845 265.31 http://jncc.defra.gov.uk/protectedsites/sacselection/sac.asp?eucode=UK0012845 COTHILL FEN UK0012889 43.26

http://jncc.defra.gov.uk/protectedsites/sacselection/sac.asp?eucode=UK0012889

1/1

# MAGîC

### On Site / Nearby Priority Habitats



### Legend

Priority Habitat Inventory -Lowland Meadows (England) Priority Habitat Inventory -Deciduous Woodland (England) Priority Habitat Inventory -Traditional Orchards (England)

Projection = OSGB36		
xmin = 448200	0.0 0.0	95 0.19
ymin = 211800		
kmax = 450700	kn	n
ymax = 213100		
Map produced by MAG		
Copyright resides wit		
must not be reproduce		
nformation in MAGIC		
that is being maintai priginating organisatio		
details as information		
ather than definitive		e or representativ
	3	



## Appendix 5176/3:

Evaluation Methodology

### **Evaluation Methodology**

 The evaluation of ecological features and resources is based on professional judgement whilst also drawing on the latest available industry guidance and research. The approach taken in this report is based on that described by the Chartered Institute of Ecology and Environmental Management (CIEEM) 'Guidelines for Ecological Impact Assessment in the UK and Ireland' (2018)<sup>1</sup>.

#### Importance of Ecological Features

- 2. Ecological features within the site/study area have been evaluated in terms of whether they qualify as 'important ecological features'. In this regard, CIEEM guidance states that *"it is not necessary to carry out detailed assessment of features that are sufficiently widespread, unthreatened and resilient to project impacts and will remain viable and sustainable".*
- 3. Various characteristics contribute to the importance of ecological features, including:
  - Naturalness;
  - Animal or plant species, sub-species or varieties that are rare or uncommon, either internationally, nationally or more locally, including those that may be seasonally transient;
  - Ecosystems and their component parts, which provide the habitats required by important species, populations and/or assemblages;
  - Endemic species or locally distinct sub-populations of a species;
  - Habitat diversity;
  - Habitat connectivity and/or synergistic associations;
  - Habitats and species in decline;
  - Rich assemblages of plants and animals;
  - Large populations of species or concentrations of species considered uncommon or threatened in a wider context;
  - Plant communities (and their associated animals) that are considered to be typical of valued natural/semi-natural vegetation types, including examples of naturally species-poor communities; and
  - Species on the edge of their range, particularly where their distribution is changing as a result of global trends and climate change.
- 4. As an objective starting point for identifying important ecological features, European, national and local governments have identified sites, habitats and species which form a key focus for biodiversity conservation in the UK, supported by policy and legislation. These are summarised by CIEEM guidance as follows:

#### Designated Sites

 Statutory sites designated or classified under international conventions or European legislation, for example World Heritage Sites, Biosphere Reserves, Wetlands of International Importance (Ramsar sites), Special Areas of Conservation (SAC), Special Protection Areas (SPA);

<sup>&</sup>lt;sup>1</sup> CIEEM (2018) 'Guidelines for Ecological Impact Assessment in the UK and Ireland: Terrestrial, Freshwater, Coastal and Marine', Chartered Institute of Ecology and Environmental Management, Winchester



- Statutory sites designated under national legislation, for example Sites of Special Scientific Interest (SSSI), National Nature Reserves (NNR) and Local Nature Reserves (LNR);
- Locally designated wildlife sites, e.g. Local Wildlife Sites (LWS).

#### Biodiversity Lists

- Habitats and species of principal importance for the conservation of biodiversity in England and Wales (largely drawn from UK BAP priority habitats and priority species), often referred to simply as Priority Habitats / Species;
- Local BAP priority species and habitats.

#### Red Listed, Rare, Legally Protected Species

- Species of conservation concern, Red Data Book (RDB) species;
- Birds of Conservation Concern;
- Nationally rare and nationally scarce species;
- Legally protected species.
- 5. In addition to this list, other features may be considered to be of importance on the basis of local rarity, where they enable effective conservation of other important features, or play a key functional role in the landscape.

#### Assigning Level of Importance

- 6. The importance of an ecological feature should then be considered within a defined geographical context. Based on CIEEM guidance, the following frame of reference is used:
  - International (European);
  - National;
  - Regional;
  - County;
  - District;
  - Local (e.g. Parish or Neighbourhood);
  - Site (not of importance beyond the immediate context of the site).
- 7. Features of 'local' importance are those considered to be below a district level of importance, but are considered to appreciably enrich the nature conservation resource or are of elevated importance beyond the context of the site.
- 8. Where features are identified as 'important' based on the list of key sites, habitats and species set out above, but are very limited in extent or quality (in terms of habitat resource or species population) and do not appreciably contribute to the biodiversity interest beyond the context of the site, they are considered to be of 'site' importance.
- 9. In terms of assigning the level of importance, the following considerations are relevant:



#### Designated Sites

10. For designated sites, importance should reflect the geographical context of the designation (e.g. SAC/SPA/Ramsar sites are designated at the international level whereas SSSIs are designated at the national level). Consideration should be given to multiple designations as appropriate (where an area is subject to differing levels of nature conservation designations).

Habitats

- 11. In certain cases, the value of a habitat can be measured against known selection criteria, e.g. SAC selection criteria, 'Guidelines for the selection of biological SSSIs' and the Hedgerows Regulations 1997. However, for the majority of commonly encountered sites, the most relevant habitat evaluation will be at a more localised level and based on relevant factors such as antiquity, size, species-diversity, potential, naturalness, rarity, fragility and typicalness (Ratcliffe, 1977). The ability to restore or re-create the habitat is also an important consideration, for example in the case of ancient woodland.
- 12. Whether habitats are listed as priorities for conservation at a national level in accordance with Sections 41 and 42 of the Natural Environment and Rural Communities Act (NERC) 2006, so called 'Habitats of Principal Importance' or 'Priority Habitats', or within regional or local Biodiversity Action Plans (BAPs) is also relevant, albeit the listing of a particular habitat under a BAP does not in itself imply any specific level of importance.
- 13. Habitat inventories (such as habitat mapping on the MAGIC database) or information relating to the status of particular habitats within a district, county or region can also assist in determining the appropriate scale at which a habitat is of importance.

Species

- 14. Deciding the importance of species populations should make use of existing criteria where available. For example, there are established criteria for defining nationally and internationally important populations of waterfowl. The scale within which importance is determined could also relate to a particular population, e.g. the breeding population of common toads within a suite of ponds or an otter population within a catchment.
- 15. When determining the importance of a species population, contextual information about distribution and abundance is fundamental, including trends based on historical records. For example, a species could be considered particularly important if it is rare and its population is in decline. With respect to rarity, this can apply across the geographic frame of reference and particular regard is given to populations where the UK holds a large or significant proportion of the international population of a species.
- 16. Whether species are listed as priorities for conservation at a national level in accordance with Sections 41 and 42 of the Natural Environment and Rural Communities Act (NERC) 2006, so called 'Species of Principal Importance' or 'Priority Species', or within regional or local Biodiversity Action Plans (BAPs) is also relevant, albeit the listing of a particular species under a BAP does not in itself imply any specific level of importance.
- 17. Species populations should also be considered in terms of the potential zone of influence of the proposals, i.e. if the entire species population within the site and surrounding area were to be affected by the proposed development, would this be of significance at a local, district, county or wider scale? This should also consider the foraging and territory ranges of individual species (e.g. bats roosting some distance from site may forage within site whereas other species such as invertebrates may be more sedentary).



## Appendix 5176/4:

Legislation Summary

#### **LEGISLATION SUMMARY**

- 1. In England and Wales primary legislation is made by the UK Parliament, and in Scotland by the Scottish Parliament, in the form of Acts. The main piece of legislation relating to nature conservation in the UK is the Wildlife and Countryside Act 1981 (as amended).
- 2. Acts of Parliament confer powers on Ministers to make more detailed orders, rules or regulations by means of secondary legislation in the form of statutory instruments. Statutory instruments are used to provide the necessary detail that would be too complex to include in an Act itself<sup>1</sup>. The provisions of an Act of Parliament can also be enforced, amended or updated by secondary legislation.
- 3. In summary, the key pieces of legislation relating to nature conservation in the UK are:
  - Wildlife and Countryside Act 1981 (as amended)
  - Protection of Badgers Act 1992
  - Hedgerows Regulations 1997
  - Countryside and Rights of Way (CRoW) Act for England and Wales 2000
  - Natural Environment and Rural Communities Act 2006
  - Conservation of Habitats and Species Regulations 2017
- 4. A brief summary of the relevant legislation is provided below. The original Acts and instruments should be referred to for the full and most up to date text of the legislation.
- 5. **Wildlife and Countryside Act 1981 (as amended)**. The WCA Act provides for the notification and confirmation of Sites of Special Scientific Interest (SSSIs) identified for their flora, fauna, geological or physiographical features. The Act contains strict measures for the protection and management of SSSIs.
- 6. The Act also refers to the treatment of UK wildlife including protected species listed under Schedules 1 (birds), 5 (mammals, herpetofauna, fish, invertebrates) and 8 (plants).
- 7. Under Section 1(1) of the Act, all wild birds are protected such that is an offence to intentionally:
  - Kill, injure or take any wild bird;
  - Take, damage or destroy the nest of any wild bird whilst in use\* or being built;
  - Take or destroy an egg of any wild bird.
  - \* The nests of birds that re-use their nests as listed under Schedule ZA1, e.g. Golden Eagle, are protected against taking, damage or destruction irrespective of whether they are in use or not.
- 8. Offences in respect of Schedule 1 birds are subject to special, i.e. higher, penalties. Schedule 1 birds also receive greater protection such that it is an offence to intentionally or recklessly:
  - Disturb any wild bird included in Schedule 1 while it is building a nest or while it is in, on or near a nest containing eggs or young;
  - Disturb dependent young of such a bird.

<sup>&</sup>lt;sup>1</sup> http://www.parliament.uk/business/bills-and-legislation/secondary-legislation/statutory-instruments/



- 9. Under Section 9(1) of the Act, it is an offence to:
  - Intentionally kill, injure or take any wild animal included in Schedule 5.
- 10. In addition, under Section 9(4) it is an offence to intentionally or recklessly:
  - Obstruct access to, any structure or place which any wild animal included in Schedule 5 uses for shelter or protection; or
  - Disturb any wild animal included in Schedule 5 while occupying a structure or place which it uses for that purpose.
- 11. Under Section 13(1) it is an offence:
  - To intentionally pick, uproot or destroy any wild plant listed in Schedule 8; or
  - Unless the authorised person, to intentionally uproot any wild plant not included in Schedule 8.
- 12. The Act also contains measures (S.14) for preventing the establishment of non-native species that may be detrimental to native wildlife, prohibiting the introduction into the wild of animals (releases or allows to escape) and plants (plants or causes to grow) listed under Schedule 9.
- 13. **Protection of Badgers Act 1992.** The Act aims to protect the species from persecution, rather than being a response to an unfavourable conservation status, as the species is in fact common over most of Britain. It should be noted that the legislation is not intended to prevent properly authorised development. Under the Act it is an offence to:
  - Wilfully kill, injure, take, possess or cruelly ill-treat\* a Badger, or attempt to do so;
  - To intentionally or recklessly interfere with a sett<sup>#</sup> (this includes disturbing Badgers whilst they are occupying a sett, as well as damaging or destroying a sett or obstructing access to it).
  - \* the intentional elimination of sufficient foraging area to support a known social group of Badgers may, in certain circumstances, be construed as an offence
  - # A sett is defined as "any structure or place which displays signs indicating current use by a Badger". Natural England advice (June 2009) is that a sett is protected so long as such signs remain present, which in practice could potentially be for some time after the last actual occupation by Badger. Interference with a sett includes blocking tunnels or damaging the sett in any way
- 14. Licences can be obtained from the Statutory Nature Conservation Organisation (SNCO) for development activities that would otherwise be unlawful under the legislation, provided there is suitable justification. The SNCO for England is Natural England.
- 15. **Hedgerows Regulations 1997.** 'Important' hedgerows (as defined by the Regulations) are protected from removal (up-rooting or otherwise destroying). Various criteria specified in the Regulations are employed to identify 'important' hedgerows for wildlife, landscape or historical reasons.
- 16. **Countryside and Rights of Way (CRoW) Act for England and Wales 2000.** The CRoW Act provides increased measures for the management and protection of SSSIs and strengthens wildlife enforcement legislation. Schedule 12 of the Act amends the species provisions of the WCA 1981, strengthening the legal protection for threatened species. The Act also introduced a duty on Government to have regard to the conservation of biodiversity and maintain lists of species and habitats for which conservation steps should be taken or promoted, in accordance with the Convention on Biological Diversity.



- 17. **Natural Environment and Rural Communities Act 2006.** Section 41 of the NERC Act requires the Secretary of State to publish a list of habitats and species that are of principal importance for the conservation of biodiversity in England. The S41 list is used to guide decision-makers such as local planning authorities, in implementing their duty under Section 40 of the Act, to have regard to the conservation of biodiversity in England, when exercising their normal functions. 56 habitats and 943 species of principal importance are included on the S41 list. These are all the habitats and species in England that were identified as requiring action in the UK Biodiversity Action Plan (BAP).
- 18. Conservation of Habitats and Species Regulations 2017 (as amended). The Regulations enact the European Union's Habitats Directive (92/43/EEC) in the UK. The Habitats Directive was designed to contribute to the maintenance of biodiversity within member states through the conservation of sites, known in the UK as Special Areas of Conservation (SACs), containing habitats and species selected as being of EC importance (as listed in Annexes I and II of the Habitats Directive respectively). Member states are required to take measures to maintain or restore these natural and semi-natural habitats and wild species at a favourable conservation status.
- 19. The Regulations also require the compilation and maintenance of a register of European sites, to include SACs and Special Protection Areas (SPAs)<sup>2</sup> classified under Council Directive 79/409/EEC on the Conservation of Wild Birds (the Birds Directive). These sites constitute the Natura 2000 network. The Regulations impose restrictions on planning decisions likely to significantly affect SPAs or SACs.
- 20. The Regulations also provide protection to European Protected Species of animals that largely overlaps with the WCA 1981, albeit the provisions are generally stricter. Under Regulation 43 it is an offence, *inter alia*, to:
  - Deliberately capture, injure or kill any wild animal of a European Protected Species;
  - Deliberately disturb any wild animals of any such species, including in particular any disturbance likely to impair their ability to survive, to breed or reproduce, to rear or nurture their young, to hibernate or migrate, or which is likely to affect significantly their local distribution or abundance;
  - Deliberately take or destroy the eggs of such an animal;
  - Damage or destroy a breeding site or resting place of such an animal.
- 21. Similar protection is afforded to European Protected Species of plants, as detailed under Regulation 47.
- 22. The Regulations do provide a licensing system that permits otherwise illegal activities in relation to European Protected Species, subject to certain tests being fulfilled.

<sup>&</sup>lt;sup>2</sup> Special Protection Areas (SPAs) are protected sites classified in accordance with Article 4 of the EC Directive on the Conservation of Wild Birds (79/409/EEC) (aka the Birds Directive), which came into force in April 1979. SPAs are classified for rare and vulnerable birds (as listed on Annex I of the Directive), and for regularly occurring migratory species.

### **Appendix 5176/5:**

Relevant output from the DEFRA 3.0 Metric Calculation Tool

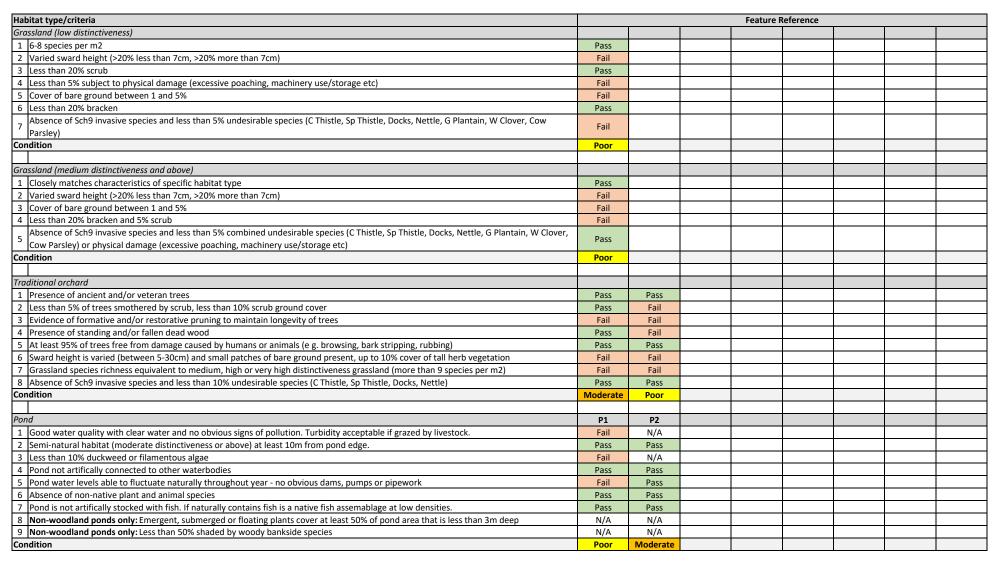




#### HABITAT CONDITION ASSESSMENT MATRIX

#### PROJECT NAME: Stratfield Farm, Kidlington

PROJECT NUMBER: 5176





Scrub					
Habitat is representative of UKHab description. At least 3 woody species, with no one species more than 75% cover (except Juniper, Sea					
<sup>1</sup> Buckthorn and Box)	Pass				
2 Good age range with seedlings, young shrubs and mature shrubs present	Fail				
Absence of Sch9 invasive species and less than 5% undesirable species (C Thistle, Nettle, Cherry Laurel, Snowberry, Buddleia, Cotoneaster, Spanish Bluebell)	Pass				
4 Scrub has well developed edge with scattered scrub and tall grassland/herbs present between scrub and adjacent habitats	Pass				
5 Clearings, glades or rides present providing sheltered edges	Pass				
	Moderate				
Woodland (assign scores of 3/2/1 accordingly)					
1 Three/two/one age classes present	2				
2 No significant browsing/browsing across no more than 40% of woodland/browsing across more than 40% of woodland	3				
3 No invasive species/Rhododendron or Laurel absent, other species less than 10% cover/Rhododendron or Laurel present, other species more than 10% cover	2				
4 5+ native tree or species/3-4 native tree or shrub species/up to 2 native tree or shrub species (per 10m radius, across woodland parcel)	2				
5 More than 80% canopy trees and understorey shrubs are native/50-80% are native/less than 50% are native	2				
Less than 20% temporary open space, or 10,20% temporary open space if woodland over 10ha/21-40% temporary open space/more than					
6 40% temporary open space	3				
7 Three/two/one classes of regeneration present - trees 4-7cm dbh; saplings/seedlings; advanced coppice regrowth	2				
Remortality less than 10%, no pests, diseases or crown dieback/11-25% mortality, low risk pests, diseases or crown dieback/more than	3				
25% mortality, high risk pests or diseases	,				
9 Ground flora - AWI present/recognisable NVC plant community present/no recognisable NVC community	1				
10 Woodland vertical structure (across all survey plots) - three or more storeys/two storeys/one or less storey	2				
11 2+ veteran trees per ha/1 veteran tree per ha/no veteran trees	1				
12 50% of survey plots have standing deadwood, large dead branches, stems and stumps/25-50% deadwood/less than 25% deadwood	2				
13 No nutrient enrichment or damaged ground/less than 1ha nutrient enrichment or 20% damaged ground/more than 1ha nutrient enrichment or 20% damaged ground	2				
Condition	Moderate				
Wood pasture and parkland					
1 Presence of ancient and/or veteran trees					
2 At least three age classes present, including at least one of mature, late mature and ancient/veteran					
3 80% of ancient and veteran trees have standing deadwood, large dead branches, stems and stumps associated with them					
4 Little or no evidence of impact on tree health by anthropogenic activities, livestock, wild animals, pests or diseases (e.g. no poaching,					
nettles, ground compaction, grazing damage)		 	 	 	
5 Ground cover comprises semi-natural grassland or heathland					
6 Grassland - varied sward height (>20% less than 7cm, >20% more than 7cm) / heathland - pioneer heather 10-40%, building/mature					
heather - 20-80%, degenerate heather <30% and dead heather <10%		 			
Condition					

Urban / Sparsely vegetated land - ruderal/ephemeral					
Varied vegetation structure providing opportunities for insects, birds and bats to live and breed. No more than 80% of area comprises a					
1 single habitat type (i.e. early successional vegetation, grassland, herb dominated, heathland, woodland and scrub, wetland, water	Fail				
features).					
2 Diverse range of flowering plant species providing nectar sources for insects.	Fail				
- Above criteria satisfied by native species only.	N/A				
3 Sch9 invasive species cover less than 5% of total vegetated area.	Pass				
- Complete absence of Sch9 invasive species.	Pass				
Open mosaic habitat on previously developed land only: Forms a mosaic of at least four early successional communities (annuals;					
4a mosses/liverworts; lichens; ruderals; inundation species; open grassland; flower-rich grassland; heathland) PLUS bare substrate PLUS	Fail				
pools.					
Ab Bioswale and SUDS only: Water table is at or near the surface throughout the year - forming open water or saturation of the soil at the	Fail				
surface.	1 dil				
Condition	Poor				
Wetland					
1 Water table is at or near the surface throughout the year - forming open water or saturation of the soil at the surface. No artifical drainage					
unless specifically to maintain water levels as above.					
2 Appearance and composition of vegetation matches characteristics of specific wetland habitat type and indicator species clearly visible.					
3 Water supply to the wetland is of good water quality with clear water indicating no obvious signs of pollution.					
4 Cover of scrub and scattered trees less than 10%.					
5 Cover of bare ground less than 5%.					
6 Absence of Sch9 invasive species and less than 5% undesirable species (C Thistle, S Thistle, Nettle, Docks, Cherry Laurel, C Ragwort)			 		
7a Fen / purple moor grass and rush pasture only: No more than 25% of area has continuous cover of litter (i.e. dead vegetation) preventing					
regeneration.					
7b Bog only: Sphagnum and cottongrasses at least frequent, cover of ericaceous dwarf shrubs less than 75%					
7c Reedbed only: Diverse structure with between 60-80% reeds and at least 10% open water, may also include species-rich fen and/or wet					
/ woodland.		 			
7d Floodplain wetland mosaic (CFGM) only: All ditches within habitat achieve good condition.		 			
Condition					

# The Biodiversity Metric 3.0 - Calculation Tool Start page

	Project details	Instructions
Planning authority:	Cherwell District Council	
Project name:	Stratfield Farm, Kidlington	
Applicant:	Manor Oak Homes	
Application type:	Outline	Main menu
Planning application reference:	TBC	Mainmenu
Assessor:	Aspect Ecology	
Reviewer:		
Metric version:	Defra 3.0	
Assessment date:	26/04/2022	Results
Planning authority reviewer:		

Cell style conventions	
View	
Enter data	
Automatic lookup	
Result	

On-site baseline map

Insert	On-site post intervention map

v all view

Insert



Stratfield Farm, Kidlington


Headline Results

Return to results menu

\_\_\_\_\_

	Habitat units	52.13
On-site baseline	Hedgerow units	14.40
	River units	0.00
	Habitat units	59.07
On-site post-intervention	Hedgerow units	15.94
(Including habitat retention, creation & enhancement)	River units	0.00
	Habitat units	13.31%
On-site net % change	Hedgerow units	10.67%
(Including habitat retention, creation & enhancement)	River units	0.00%
	Habitat units	0.00
Off-site baseline	Hedgerow units	0.00
	River units	0.00
	Habitat units	0.00
Off-site post-intervention	Hedgerow units	0.00
(Including habitat retention, creation & enhancement)	River units	0.00
	Habitat units	6.94
Total net unit change	Hedgerow units	1.54
(including all on-site & off-site habitat retention, creation & enhancement)	River units	0.00
	Habitat units	13.31%
Total on-site net % change plus off-site surplus	Hedgerow units	10.67%
(including all on-site & off-site habitat retention, creation & enhancement)	River units	0.00%
Trading rules Satisfied?	Y	es








			_				
		Image: second					
Image: Constraint of the second se		Image:					
		Image:		Image: Constraint of the second sec			
		Image: second		Image: Constraint of the second sec			
		Image:		Image: Constraint of the second sec			
		Image: Section of the section of th					
		Image:					
		Image: second					
		Image: second					
		Image: Section of the sectio					
		Image: Section of the sectio					
	Image: select	Image: Section of the section of th		Image: selection of the selection			
		Image: Section of the section of t					
Image: Section of the section of th	Image: Sector	Image: selection of the selection		Image: select			
		Image: second		Image: second			
		Image: second		Image: Constraint of the second sec			
		Image: second		Image: Constraint of the second sec			
		Image:					
		Image:		Image: constraint of the second sec			
		Image:		Image: Constraint of the second sec			
		Image: second					
		Image: second					
		Image: second					
		Image: Section of the sectio					
	Image: Sector	Image: Section of the sectio					
	Image: second	Image: Section of the sectio		Image: second			
	Image: Sector	Image: Section of the section of t		Image: second			
	Image: Sector	Image: Section of the section of t		Image: selection of the selection			
	Image: Sector	Image: Section of the section of th		Image: second			
		Image: second					
		Image: Section of the sectio					
	Image: Sector	Image: second		Image: Constraint of the second sec			
		Image: second					





			4/	/			
			/				
			<u>ا</u>				
			· · · · · · · · · · · · · · · · · · ·				
			/				
			//	Y			
			/				
			· · · · · · · · · · · · · · · · · · ·				
			· · · · · · · · · · · · · · · · · · ·				
			· · · · · · · · · · · · · · · · · · ·				
			//				
			(/	Y			
			· · · · · · · · · · · · · · · · · · ·	/			
			4/				
			4/	/			
			/	/			
			//	Y			
			′				
			· · · · · · · · · · · · · · · · · · ·				
			· · · · · · · · · · · · · · · · · · ·				
<u> </u> _			· · · · · · · · · · · · · · · · · · ·				
<del> </del>			//				
			//				
<b> </b>			<u>ا</u>			+	
			<b>↓</b> /				
			<u>ا</u>				
			4/				
			4/				
			/				
			· · · · · · · · · · · · · · · · · · ·				
i			· · · · · · · · · · · · · · · · · · ·				
<del> </del> _			//				
<del> </del> _			//			l	
<b> </b>			//			l	
			t/				
			<b>↓</b> /				
			4/				
			4/				
			· · · · · · · · · · · · · · · · · · ·				
			,				
			· · · · · · · · · · · · · · · · · · ·				
<del> </del> _			· · · · · · · · · · · · · · · · · · ·				
<del> </del>			//				
<u>+</u> _			//			l	
	I		<b>↓</b> /				
			<u>ا</u>				
			4/				
			4/				
			/				
			· · · · · · · · · · · · · · · · · · ·				
			· · · · · · · · · · · · · · · · · · ·				
			· · · · · · · · · · · · · · · · · · ·				
<del> </del>			//				
			//				
<b> </b>			//			+	
			t/				
			4/				
			4/				
			4/				
			<u> </u>				
			· · · · · · · · · · · · · · · · · · ·				
			· · · · · · · · · · · · · · · · · · ·				
<del> </del>			//				
			//				
			t/				
			<u>ا</u>				
			4/				
			4/				
			//				

		Image: Second se					Image: Sector and Sec				
		Image: series of the series		Image: second		Image: second	Image: second				
		Image: series of the series		Image: Constraint of the second se		Image: second	Image: second				
		Image: series of the series		Image: Constraint of the second se	Image: set of the	Image: constraint of the second sec	Image: second				
		Image: series of the		Image: second		Image: Constraint of the second sec	Image: series of the				
		Image: series of the series		Image: Sector	Image: select	Image: select	Image: selection of the selection	Image: Sector			
		Image: section of the section of th		Image: second		Image: second	Image: second		 		
		Image: series of the series		Image: Constraint of the second se		Image: second	Image: second				
		Image: series of the series				Image: constraint of the second sec	Image: second				
		Image: state stat		Image: second		Image: select	Image: second				
		Image: state stat		Image: Sector		Image: second	Image: Second	•••••••       •••••••       •••••••       ••••••••       •••••••••       •••••••••••       •••••••••••••       ••••••••••••••••••••••••••••••••••••			
		Image: state stat		Image: Sector	Image: set of the	Image: select	Image: second				
		Image: series of the		Image: Sector		Image: constraint of the second sec	Image: second				
		Image: second				Image: second	Image: second				
		Image: second		Image: Sector		Image: second	Image: second				
		Image: series of the series				Image: second	Image: second				
		Image: series of the series		Image: Constraint of the second se	Image: select	Image: second	Image: second				
		Image: series of the series		Image: Constraint of the second se		Image: constraint of the second sec	Image: second				
		Image: series of the series		Image: Constraint of the second se		Image: section of the section of t	Image: second				
		Image: series of the series		Image: state		Image: second	Image: second				
		Image: series of the series				Image: constraint of the second sec	Image: second				
		Image: state stat		Image: Sector	Image: Section of the section of th	Image: Constraint of the second sec					
		Image: series of the series		Image: second		Image: second	Image: second				
		Image: series of the series		Image: Sector	Image: Sector	Image: select	Image: selection of the selection	Image: Sector			
Image:	Image: Constraint of the second sec	Image: series of the series		Image: Sector of the sector	Image: Section of the section of t	Image: select	Image: selection of the selection	Image: select		Image: Second	
		Image: series of the series				Image: second	Image: selection of the selection				
		Image: series of the series		Image: Constraint of the second se		Image: constraint of the second sec	Image: second				
		Non-state			Image: set of the	Image: second	Image: second				
		Matrix		Image: Sector		Image: second	Image: second				
		Image: series of the		Image: Sector		Image: selection of the selection	Image: selection of the selection	Image: state			
		Image: series of the		Image: Sector	Image: Section of the section of t	Image: second	Image: selection of the selection				
		Image: series of the		Image: Constraint of the second sec		Image: second	Image: second				
		Image: state stat		Image: Sector	Image: set of the	Image: second	Image: second				
		Image: series of the series		Image: Sector of the sector	Image: Section of the section of t	Image: second	Image: second				
		Image: series of the series		Image: Sector	Image: Section of the section of t	Image: second	Image: sector				
		Image: series of the series		Image: Sector	Image: Section of the section of t	Image: select	Image: second				
		Non-stateNon-s				Image: second	Image: second				
		Non-stateNon-stateNon-stateNon-stateNon-stateIndex <td< td=""><td></td><td></td><td></td><td>Image: second second</td><td>Image: second second</td><td></td><td></td><td></td><td></td></td<>				Image: second	Image: second				
		And ControlAnd ControlAnd ControlAnd 		Image: second		Image: select	Image: second				
		Image: series of the series		Image: Constraint of the second se		Image: select	Image: second				
		Image: series of the series		Image: Constraint of the second se		Image: select	Image: selection of the selection	Image: state			

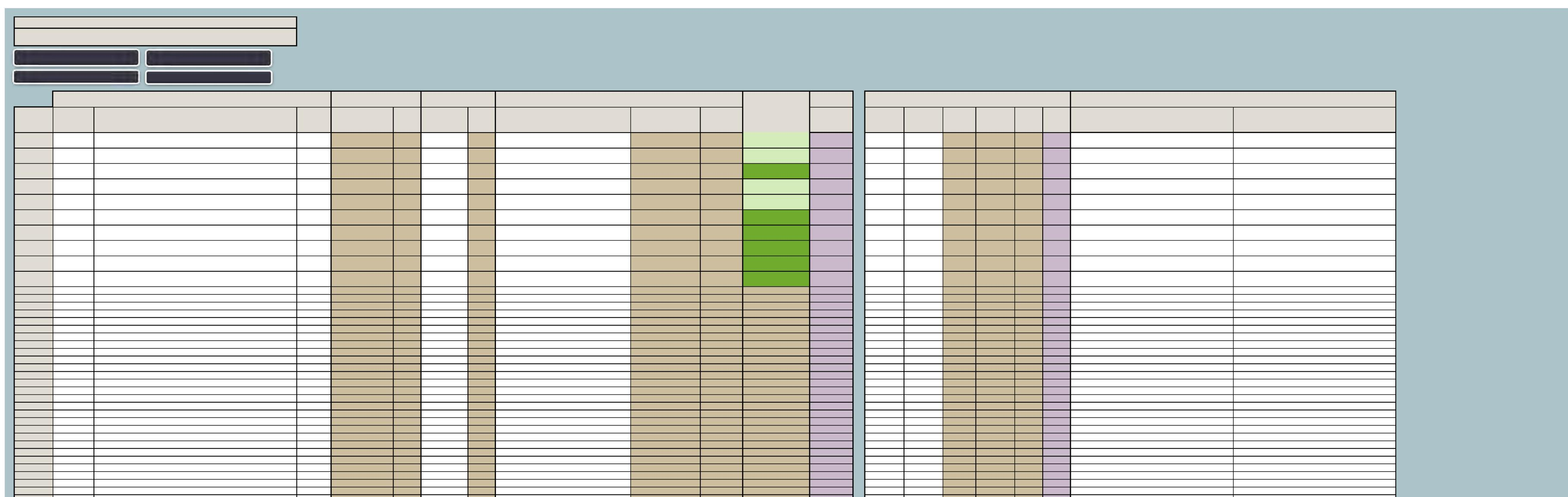
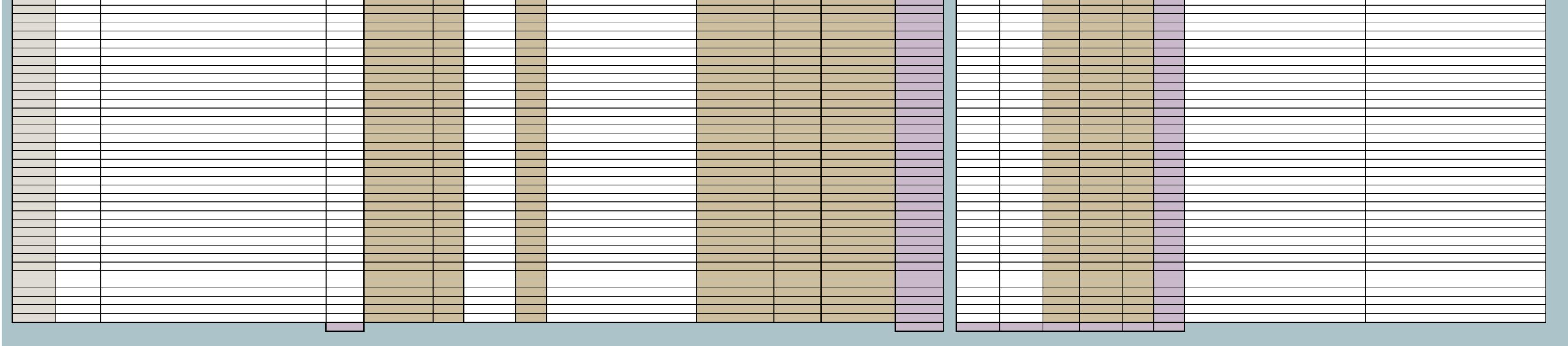


			Image: second		
	Image:		Image: select		
			Image: select		
			Image: select	Image: select	
	Image: second		Image: second	Image: select	
Image: Section of the section of th	Image: second		Image: section of the section of th	Image: select	
Image: Section of Sectio	Image: section of the section of t		Image: select	Image: select	
	Image: select		Image: selection of the	Image: select	
Image: Section of the section of th	Image: section of the section of th		Image: section of the section of th	Image: select	
	Image: section of the section of th		Image: section of the section of th	Image: select	
Image: Section of the section of th	Image: section of the section of th		Image: section of the section of th	Image: set of the	
Image: Section of the section of th	Image: section of the section of th		Image: section of the section of th	Image: set of the	
Image: Section of the section of th	Image: section of the section of th		Image: set of the	Image: set of the	
Image: section of the section of th	Image: section of the section of th		Image: section of the section of th	Image: set of the	
Image: section of the section of th	Image: section of the section of th		Image: section of the section of th	Image: set of the	
Image: section of the section of th	Image: section of the section of th		Image: set of the	Image: set of the	
Number of the second	Image: section of the section of th		Image: set of the	Image: set of the	
Image: section of the section of th	Image: section of the section of th		Image: section of the section of th	Image: set of the	
Image: section of the section of th	Image: section of the section of th		Image: section of the section of th	Image: set of the	
Image: Section of the section of t	Image: set of the		Image: set in the	Image: set of the	
Image: Section of the section of th	Image: set of the		Image: set in the	Image: set of the	
Image: Problem interface     Image: Problem interface       Image: Problem interface <td>Image: set of the set of the</td> <td></td> <td>Image: set of the set of the</td> <td>Image: state s</td> <td></td>	Image: set of the		Image: set of the	Image: state s	
Image: style interpretationImage: style interpretationImage	Image: section of the section of th		Image: state s	Image: set of the	
Image: style is a	Image: section of the section of th		Image: set of the	Image: section of the section of th	
Note	Image: section of the section of th	Image: Provide and the second of the seco	Index <td< td=""><td>Image: set of the set of the</td><td></td></td<>	Image: set of the	
Note	Image: section of the section of th	Image: Provide and i	Index <td< td=""><td>Image: section of the section of th</td><td></td></td<>	Image: section of the section of th	
NoteNetworkNoteNet	Image: section of the section of th		Image: state intermediation of the state i	Image: state s	
Image: Section of the section of t	Image: section of the section of th		Image: state intermediation of the state i	Image: state s	
Image: Section of the section of t	Image: state s	Image: Product of the sector of the secto	Image: set in the	Image: state s	
Image: Section of the section of t	Image: state s	Image: Product of the sector of the secto	Image: state image:	Image: state s	
Image: style is a	Image: state s	Image: Product of the sector of the secto	Image: set in the	Image: state s	
Image: Section of the section of t	Image: state s	Image: Product of the sector of the secto	Image: set in the	Note	
Image: Problem in the section of t	Image: state s	Image: Product of the section of t	NetworkNetworkNetworkName<	Not </td <td></td>	
Image: Section of the section of t	Image: state s	Image: Product of the sector of the secto	Image: state image:	<table-row><table-row><table-row><table-row><table-row><table-row><table-row><table-row><table-row><table-row><table-row><table-row><table-row><table-row><table-row><table-row><table-row><table-row><table-row></table-row></table-row></table-row></table-row></table-row></table-row></table-row></table-row></table-row></table-row></table-row></table-row></table-row></table-row></table-row></table-row></table-row></table-row></table-row>	
NoteN	Image: state s		NetworkNetworkNetworkName<	NoteN	
NoteN	Image: stateImage: state </td <td></td> <td>NetworkNet</td> <td>Image: state s</td> <td></td>		NetworkNet	Image: state s	
NoteN	Image: stateImage: stateImage		Image: stateImage: state <td>NoteN</td> <td></td>	NoteN	
NoteN	Image: stateImage: stateImage		NetworkNet	Not </td <td></td>	
Image: Section of the section of th	Image: stateImage: state <td></td> <td>NetworkNet</td> <td>NoteN</td> <td></td>		NetworkNet	NoteN	
NoteN	Note </td <td></td> <td>NoteN</td> <td>NoteN</td> <td></td>		NoteN	NoteN	
Image: Section of the section of t	Image: stateImage: stateImage		NoteN	Image: style is a style iImage: style i </td <td></td>	
Image: Section of the section of t	Image: stateImage: stateImage		Image: styleImage: style </td <td>Image: style is a style iImage: style i<!--</td--><td></td></td>	Image: style is a style iImage: style i </td <td></td>	
Note	NoteNot		Image: stateImage: state </td <td>Image: state intermImage: state in</td> <td></td>	Image: state intermImage: state in	
Note	Note </td <td></td> <td>Note</td> <td>NoteN</td> <td></td>		Note	NoteN	
	Note </td <td></td> <td>Image: styleImage: style<!--</td--><td>Image: state intermImage: state in</td><td></td></td>		Image: styleImage: style </td <td>Image: state intermImage: state in</td> <td></td>	Image: state intermImage: state in	
Note	Note </td <td></td> <td>Index<td< td=""><td>Image: state interfact state interfact sta</td><td></td></td<></td>		Index <td< td=""><td>Image: state interfact state interfact sta</td><td></td></td<>	Image: state interfact state interfact sta	
Note	Note </td <td></td> <td>Note</td> <td>NoteN</td> <td></td>		Note	NoteN	
Note <td< td=""><td>Note<!--</td--><td></td><td>Note</td><td>NoteN</td><td></td></td></td<>	Note </td <td></td> <td>Note</td> <td>NoteN</td> <td></td>		Note	NoteN	
Note <td< td=""><td>Network<td></td><td>Note</td><td>NoteNo</td><td></td></td></td<>	Network <td></td> <td>Note</td> <td>NoteNo</td> <td></td>		Note	NoteNo	
Note			Note	NoteNo	



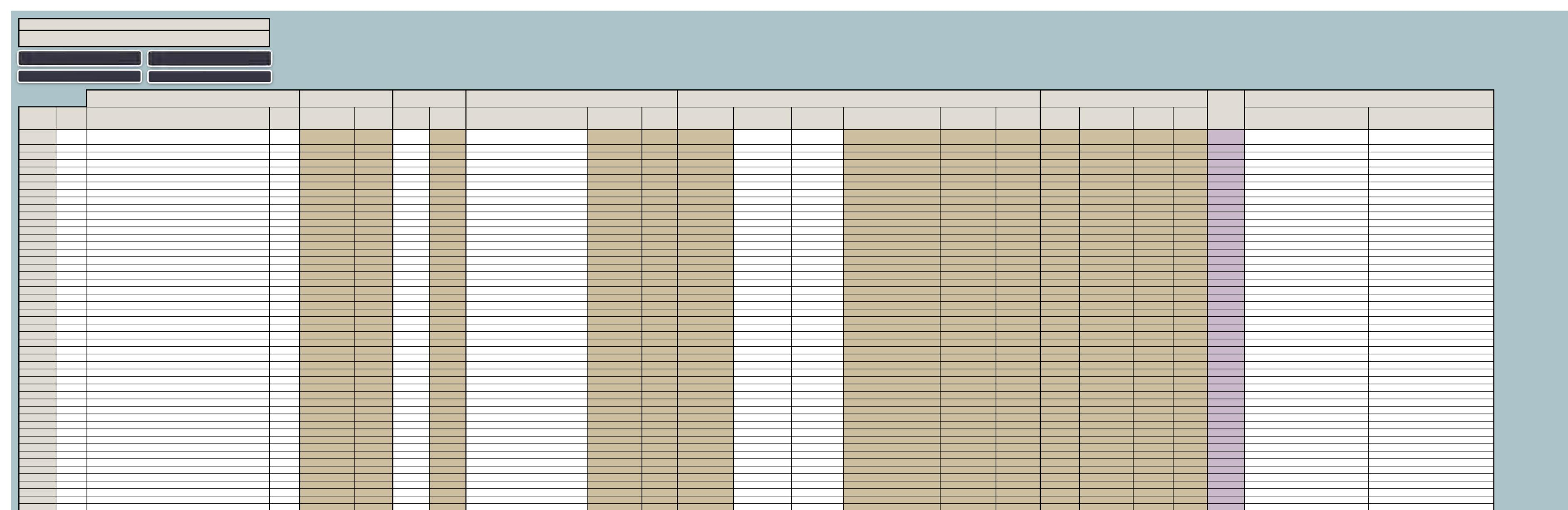
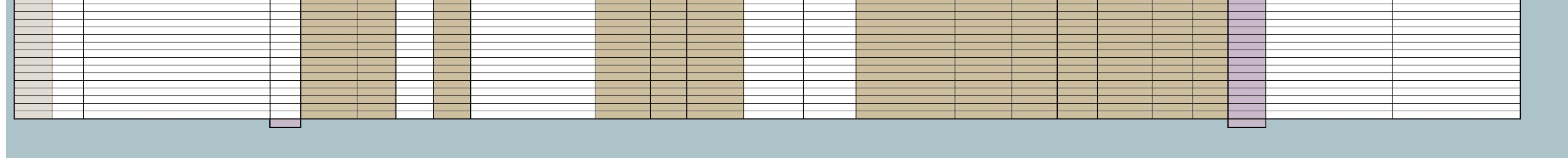


								Image: state         Image: state<			
								Image: state         Image: state<			
								Image: state stat			
								Image: state stat			
								Image: state			
								Image: Constraint of the second se	Image: state		
								Image: Section of the section of th	Image: state		
								Image: Section of the section of th	Image: Constraint of the second se		
				Image: select				Image: Problem in the second secon	Image: set of the set of		
				Image: Constraint of the sector of the se				Image: set of the	Image: set of the set of		
Image: Section of the section of th				Image:				Image: set of the		.           .	
Image: Section of the section of t				Image:				Image: set of the			
Image: Section of the section of th								Image: set of the			
Image: Section of the section of t								Image: section of the section of th			
Image: Section of the section of t								Image: set of the			
								Image: set of the	Image: style s		
Image: Section of the section of t								Image: set of the	Image: state s		
Image: section of the section of th								Image: A state of the state	Image: style s		
					<			Image: state s	<tt><tt><tt>III&lt;</tt></tt></tt>		
Note		Image: Control of the sector of the			Image: Construct of the sector of t			Image: style s	Image: state s	III<	
Image: state of the state of		Image: Section of the sectio			<	II	III<	Image: set of the	Image: state s	III<	
Image: Section of the section of t	Image: Product of the sector of the	Image: Section of the sectio			<	Image: state strain    Image: state strain      Image: strain    Image: strain      Image: s	III<	Image: style s	Image: style	<	
Image: Section of the section of t	Image: Product of the sector of the	Image: Construct of the sector of t			Image: state interpretation into the state into th	Image: strain	III<	Image: style is a	Image: style iteration iterati	Image: Product of the sector	
Image: Section of the section of t					Image: style s		Image: stress of the sector	Image: style is a			
Image: Section of the section of t	Image: Part of the sector of the se				Image: style s			Image: style s	Image image image image image image image 		
	I           I		Image: Product of the section of th					Image: style is a	Image image <br< td=""><td></td><td></td></br<>		
Image: bit is a strain of the strain of th	<		Image: Product of the section of th					Image and the set of the set	Image image <br< td=""><td></td><td></td></br<>		
Image: Section of the section of th								Note	Image Image		
Note			Image: Product of the section of th					Note	Image Image		
Note			Image: Product of the section of th					Note	Image Ima		
Note			Image: Product of the section of th					Note	< <table-container><table-container><table-container><table-container><table-container><table-container><table-container><table-container><table-container><table-container><table-container><table-container><table-container><table-container><table-container><table-container><table-container><table-container><table-container><table-container><table-container><table-container><table-container><table-container><table-container><table-container><table-container><table-container><table-container><table-container><table-container><table-container></table-container></table-container></table-container></table-container></table-container></table-container></table-container></table-container></table-container></table-container></table-container></table-container></table-container></table-container></table-container></table-container></table-container></table-container></table-container></table-container></table-container></table-container></table-container></table-container></table-container></table-container></table-container></table-container></table-container></table-container></table-container></table-container>		
Note								Note	< <table><table-container><table-container><table-container><table-container><table-container><table-container><table-container><table-container><table-container><table-container><table-container><table-container><table-container><table-container><table-container><table-container><table-container><table-container><table-container><table-container><table-container><table-container><table-container><table-container><table-container><table-container><table-container><table-container><table-container><table-container><table-container></table-container></table-container></table-container></table-container></table-container></table-container></table-container></table-container></table-container></table-container></table-container></table-container></table-container></table-container></table-container></table-container></table-container></table-container></table-container></table-container></table-container></table-container></table-container></table-container></table-container></table-container></table-container></table-container></table-container></table-container></table-container></table>		I           I
Image: Section of the section of th								Note	<table-row><table-row><table-row><table-row><table-row><table-row><table-row><table-row><table-row><table-row><table-row><table-row><table-row><table-row><table-row><table-row><table-row><table-row><table-row><table-row><table-row><table-row><table-row><table-row></table-row></table-row></table-row></table-row></table-row></table-row></table-row></table-row></table-row></table-row></table-row></table-row></table-row></table-row></table-row></table-row></table-row></table-row></table-row></table-row></table-row></table-row></table-row></table-row>		
								Note	<table-row><table-row><table-row><table-row><table-row><table-row><table-row><table-row><table-row><table-row><table-row><table-row><table-row><table-row><table-row><table-row><table-row><table-row><table-row><table-row><table-row><table-row><table-row></table-row></table-row></table-row></table-row></table-row></table-row></table-row></table-row></table-row></table-row></table-row></table-row></table-row></table-row></table-row></table-row></table-row></table-row></table-row></table-row></table-row></table-row></table-row>		
								Interpretation <tr< td=""><td><table-row><table-row><table-row><table-row><table-row><table-row><table-row><table-row><table-row><table-row><table-row><table-row><table-row><table-row><table-row><table-row><table-row><table-row><table-row><table-row><table-row><table-row></table-row></table-row></table-row></table-row></table-row></table-row></table-row></table-row></table-row></table-row></table-row></table-row></table-row></table-row></table-row></table-row></table-row></table-row></table-row></table-row></table-row></table-row></td><td></td><td></td></tr<>	<table-row><table-row><table-row><table-row><table-row><table-row><table-row><table-row><table-row><table-row><table-row><table-row><table-row><table-row><table-row><table-row><table-row><table-row><table-row><table-row><table-row><table-row></table-row></table-row></table-row></table-row></table-row></table-row></table-row></table-row></table-row></table-row></table-row></table-row></table-row></table-row></table-row></table-row></table-row></table-row></table-row></table-row></table-row></table-row>		
								Interpretation <tr< td=""><td><table-row><table-row><table-row><table-row><table-row><table-row><table-row><table-row><table-row><table-row><table-row><table-row><table-row><table-row><table-row><table-row><table-row><table-row><table-row><table-row><table-row><table-row><table-row></table-row></table-row></table-row></table-row></table-row></table-row></table-row></table-row></table-row></table-row></table-row></table-row></table-row></table-row></table-row></table-row></table-row></table-row></table-row></table-row></table-row></table-row></table-row></td><td></td><td></td></tr<>	<table-row><table-row><table-row><table-row><table-row><table-row><table-row><table-row><table-row><table-row><table-row><table-row><table-row><table-row><table-row><table-row><table-row><table-row><table-row><table-row><table-row><table-row><table-row></table-row></table-row></table-row></table-row></table-row></table-row></table-row></table-row></table-row></table-row></table-row></table-row></table-row></table-row></table-row></table-row></table-row></table-row></table-row></table-row></table-row></table-row></table-row>		
Image: Section of the section of th								Interpretation <tr< td=""><td><table-row><table-row><table-row><table-row><table-row><table-row><table-row><table-row><table-row><table-row><table-row><table-row><table-row><table-row><table-row><table-row><table-row><table-row><table-row><table-row><table-row><table-row></table-row></table-row></table-row></table-row></table-row></table-row></table-row></table-row></table-row></table-row></table-row></table-row></table-row></table-row></table-row></table-row></table-row></table-row></table-row></table-row></table-row></table-row></td><td>&lt;<table><table-container><table-container><table-container><table-container><table-container><table-container><table-container><table-container><table-container><table-container><table-container><table-container><table-container><table-container><table-container><table-container><table-container><table-container><table-container><table-container><table-container><table-container><table-container><table-container><table-container><table-container><table-container><table-container><table-container><table-container><table-container></table-container></table-container></table-container></table-container></table-container></table-container></table-container></table-container></table-container></table-container></table-container></table-container></table-container></table-container></table-container></table-container></table-container></table-container></table-container></table-container></table-container></table-container></table-container></table-container></table-container></table-container></table-container></table-container></table-container></table-container></table-container></table></td><td></td></tr<>	<table-row><table-row><table-row><table-row><table-row><table-row><table-row><table-row><table-row><table-row><table-row><table-row><table-row><table-row><table-row><table-row><table-row><table-row><table-row><table-row><table-row><table-row></table-row></table-row></table-row></table-row></table-row></table-row></table-row></table-row></table-row></table-row></table-row></table-row></table-row></table-row></table-row></table-row></table-row></table-row></table-row></table-row></table-row></table-row>	< <table><table-container><table-container><table-container><table-container><table-container><table-container><table-container><table-container><table-container><table-container><table-container><table-container><table-container><table-container><table-container><table-container><table-container><table-container><table-container><table-container><table-container><table-container><table-container><table-container><table-container><table-container><table-container><table-container><table-container><table-container><table-container></table-container></table-container></table-container></table-container></table-container></table-container></table-container></table-container></table-container></table-container></table-container></table-container></table-container></table-container></table-container></table-container></table-container></table-container></table-container></table-container></table-container></table-container></table-container></table-container></table-container></table-container></table-container></table-container></table-container></table-container></table-container></table>	
Norm <td< td=""><td></td><td></td><td></td><td></td><td></td><td></td><td></td><td><table-container><table-container><table-container><table-container><table-container><table-container><table-container><table-container><table-container><table-container><table-container><table-container><table-container><table-container><table-container><table-container><table-container><table-container><table-container><table-container><table-container><table-container><table-container><table-container></table-container></table-container></table-container></table-container></table-container></table-container></table-container></table-container></table-container></table-container></table-container></table-container></table-container></table-container></table-container></table-container></table-container></table-container></table-container></table-container></table-container></table-container></table-container></table-container></td><td><table-row><table-row><table-row><table-row><table-row><table-row><table-row><table-row><table-row><table-row><table-row><table-row><table-row><table-row><table-row><table-row><table-row><table-row><table-row><table-row><table-row><table-row><table-row><table-row></table-row></table-row></table-row></table-row></table-row></table-row></table-row></table-row></table-row></table-row></table-row></table-row></table-row></table-row></table-row></table-row></table-row></table-row></table-row></table-row></table-row></table-row></table-row></table-row></td><td></td><td></td></td<>								<table-container><table-container><table-container><table-container><table-container><table-container><table-container><table-container><table-container><table-container><table-container><table-container><table-container><table-container><table-container><table-container><table-container><table-container><table-container><table-container><table-container><table-container><table-container><table-container></table-container></table-container></table-container></table-container></table-container></table-container></table-container></table-container></table-container></table-container></table-container></table-container></table-container></table-container></table-container></table-container></table-container></table-container></table-container></table-container></table-container></table-container></table-container></table-container>	<table-row><table-row><table-row><table-row><table-row><table-row><table-row><table-row><table-row><table-row><table-row><table-row><table-row><table-row><table-row><table-row><table-row><table-row><table-row><table-row><table-row><table-row><table-row><table-row></table-row></table-row></table-row></table-row></table-row></table-row></table-row></table-row></table-row></table-row></table-row></table-row></table-row></table-row></table-row></table-row></table-row></table-row></table-row></table-row></table-row></table-row></table-row></table-row>		



# landscape planning . ecology . arboriculture



#### Aspect Ecology Ltd

West Court Hardwick Business Park Noral Way Banbury Oxfordshire OX16 2AF

T: 01295 276066 E: info@aspect-ecology.com W: www.aspect-ecology.com