

Bignel

date drawn: 20/09/2021 drawn by: CJM

approx. map centre: easting: 457460, northing: 224430

Estate



AccsMap - Accident Analysis System

TRAFFMAP

Accidents between dates 01/01/2016 and 31/07/2021 (67) months Selection: Notes:

Selected using Manual Selection

Monday 11/01/2016 Time 0838 Slight at BUCKNELL ROAD APPROX 620M N OF J/W ACCESS TO HAWKSWELL FARM CAVERSFIELD

E: 456453 N: 224862 Junction Detail: 0 Control

Raining without high winds Road surface Flood Daylight

Vehicle Reference 1 Car Moving from W to SE Going ahead right bend

Casualty Reference: 1 Age: 32 Female Driver/rider Severity: Slight Injured by vehicle: 1

Run on: 20/09/2021

Thursday 28/01/2016 Time 1015 Slight at B4030 J/W A4095 HOWES LANE CHESTERTON

E: 456428 N: 222729 Junction Detail: 1 Control 4

Fine without high winds Road surface Dry Daylight

Vehicle Reference 1 Car Moving from E to W Going ahead other

Vehicle Reference 2 Pedal Cycle Moving from N to S Going ahead other

Casualty Reference: 1 Age: 43 Male Driver/rider Severity: Slight Injured by vehicle: 2

Tuesday 29/03/2016 Time 1210 Serious at A4095 HOWES LANE J/W ACCESS TO POLICE STATION BICESTER

E: 457016 N: 223708 Junction Detail: 3 Control 4

Fine without high winds Road surface Dry Daylight

Vehicle Reference 1 Motorcycle over 500cc Moving from N to S Turning right

Casualty Reference: 1 Age: 38 Male Driver/rider Severity: Serious Injured by vehicle: 1

TRAFFMAP AccsMap - Accident Analysis System

Accidents between dates 01/01/2016 and 31/07/2021 (67) months Selection: Notes:

Selected using Manual Selection

Wednesday 18/05/2016	Time 1608 Serie	ous at A409	95 LORDS LANE APPRO	X 50M E OF RBT J	W BUCKNELL ROAD	BICESTER
187201 223782	ion Detail: 0 Control					
Raining without high winds	Road surface	Wet/Damp	Daylight			
Vehicle Reference 1	Car		Moving from	NE to S	Going ahead other	
Casualty	y Reference: 1	Age: 51	Female D:	river/rider	Severity: Serious	Injured by vehicle: 1
Vehicle Reference 2	Car		Moving from	S to NE	Going ahead but held	up
Vehicle Reference 3	Car		Moving from	S to NE	Going ahead other	
Casualty	y Reference: 2	Age: 28	Female D	river/rider	Severity: Slight	Injured by vehicle: 3
Tuesday 13/09/2016	Time 1751 Sligh	nt at A409	95 HOWES LANE APPRO	OX 300M SW OF SH	IAKESPEARE DRIVE	BICESTER
E: 456746 N: 223355 Juncti Fine without high winds	ion Detail: 0 Control Road surface	Dry	Daylight			
Vehicle Reference 1	Motor Cycle over 50 co	and up to 125cc	Moving from	S to NE	Stopping	
Casualty	y Reference: 1	Age: 26	Male D	river/rider	Severity: Slight	Injured by vehicle: 1
Vehicle Reference 2	Car		Moving from	S to NE	Stopping	

TRAFFMAP AccsMap - Accident Analysis System

Accidents between dates 01/01/2016 and 31/07/2021 (67) months Selection: Notes:

Selected using Manual Selection

Sunday 02/10/2016 Time 1212 Sligh E: 459034 N: 224298 Junction Detail: 0 Control		MMINGDISH LANE APPROX 40M SE	E OF RBT J/W A4421 BUCKINGHAM ROAD LAUNTON
Fine without high winds Road surface	Dry	Daylight	
Vehicle Reference 1 Car		Moving from N to SE	Going ahead other
Casualty Reference: 1	Age: 28 Male	Driver/rider	Severity: Slight Injured by vehicle: 1
Vehicle Reference 2 Car		Moving from SE to N	Going ahead other
Casualty Reference: 2	Age: 34 Male	Driver/rider	Severity: Slight Injured by vehicle: 2
Vehicle Reference 3 Car		Moving from SE to N	Going ahead other
Casualty Reference: 3	Age: 49 Fem	ale Driver/rider	Severity: Slight Injured by vehicle: 3
Sunday 16/10/2016 Time 0932 Sligh E: 457621 N: 225784 Junction Detail: 3 Control Raining without high winds Road surface	t at B4100 AT . 4 Flood	Daylight	RSFIELD LAYBY APPROX 820M N OF HOME FARM CA
Vehicle Reference 1 Car		Moving from S to N	Going ahead left bend
Casualty Reference: 1	Age: 47 Male	Driver/rider	Severity: Slight Injured by vehicle: 1
Tuesday 25/10/2016 Time 0519 Serio E: 458757 N: 224394 Junction Detail: 3 Control Fine without high winds Road surface Vehicle Reference 1 Car	us at A4095 SOU 4 Wet/Damp	THWOLD LANE J/W HORNBEAM R Darkness: street lights present and lights from S to E	
Vehicle Reference 2 Pedal Cycle			
		Moving from E to W	Going ahead other
Casualty Reference: 1	Age: 39 Male	Moving from E to W Driver/rider	Going ahead other Severity: Serious Injured by vehicle: 2

Run on: 20/09/2021 AccsMap - Accident Analysis System

Accidents between dates 01/01/2016 and 31/07/2021 (67) months Selection: **Notes:**

Selected using Manual Selection

Friday 0852 Slight at A4095 SOUTWOLD LANE RBT J/W B4100 BANBURY ROAD **CAVERSFIELD** 04/11/2016 Time

4 E: 458179 N: 224488 Junction Detail: Control

Raining without high winds Wet/Damp Daylight Road surface

Moving from N to S Going ahead other Vehicle Reference 1 Motorcycle 50cc and under

Severity: Slight Casualty Reference: 18 Female Driver/rider Injured by vehicle: 1

CAVERSFIEL Saturday 1637 Serious at A4095 SOUTHWOLD LANE AT TOUCAN CROSSING APPROX 120M E OF JRBT J/W B4100 26/11/2016 Time

E: 458301 N: 224481 Junction Detail: 3 Control 4

Fine without high winds Darkness: street lights present and lit Road surface Wet/Damp

Going ahead other Vehicle Reference 1 Moving from W to E Car

Casualty Reference: 50 Male Pedestrian Severity: Serious Injured by vehicle: 1 Age:

Wednesday 07/12/2016 Time 2246 Serious at BUCKINGHAM ROAD AT TRAFFIC CALMING BUILD OUT APPROX 120M SW OF J/W COOPERS GREEN BI

0 E: 458816 N: 224048 Junction Detail: Control

Darkness: street lights present and lit Fine without high winds Road surface Wet/Damp

Vehicle Reference 1 Motor Cycle over 125 cc and up to 500cc Moving from NE to S Going ahead other

Casualty Reference: Age: Male Driver/rider Severity: Serious Injured by vehicle: 1

TRAFFMAP AccsMap - Accident Analysis System

Accidents between dates 01/01/2016 and 31/07/2021 (67) months Selection: Notes:

Selected using Manual Selection

Saturday 1845 Serious at A44421 BUCKINGHAM ROAD AT BUS STOP APPROX 100M N OF RBT J/W A4095 SOUTHWOLD LANE 10/12/2016 Time 0 E: 459024 N: 224453 Junction Detail: Control Raining without high winds Wet/Damp Darkness: no street lighting Road surface Moving from S to NE Vehicle Reference 1 Going ahead other Car Casualty Reference: 1 16 Female Pedestrian Severity: Serious Injured by vehicle: 1 Age: Going ahead but held up Vehicle Reference 2 Moving from NE to S Bus or coach Serious Thursday 1240 at A4095 HOWES LANE J/W SHAKESPEARE DRIVE BICESTER 29/12/2016 Time E: 456938 N: 223597 Junction Detail: 2 Control Fine without high winds Dry Daylight Road surface Going ahead other Vehicle Reference 1 Moving from NE to S Car Casualty Reference: 2 Passenger Severity: Slight Injured by vehicle: 1 Age: 24 Female Vehicle Reference 2 Moving from S to SE Turning right Car Casualty Reference: 1 17 Female Driver/rider Severity: Serious Injured by vehicle: 2 Age: at NEW ROAD J/W BICESTER ROAD BUCKNELL Tuesday 2256 Slight 17/01/2017 Time 3 4 E: 455917 N: 225478 Junction Detail: Control Fine without high winds Dry Road surface Darkness: no street lighting Vehicle Reference 1 Moving from S to W Turning left Car Casualty Reference: 1 Age: 26 Male Driver/rider Severity: Slight Injured by vehicle: 1

TRAFFMAP
AccsMap - Accident Analysis System

Accidents between dates 01/01/2016 and 31/07/2021 (67) months Selection: Notes:

Casualty Reference:

Car

Vehicle Reference 2

2

Age:

72

Male

Selected using Manual Selection

Tuesday 14/02/2017 2030 Serious SKIMMINGDISH LANE J/W TURNPIKE ROAD CAVERSFIELD Time 3 4 E: 459035 N: 224559 Junction Detail: Control Fine without high winds Dry Darkness: no street lighting Road surface Moving from SE to N Vehicle Reference 1 Going ahead other Car Moving from SE to NE Turning right Vehicle Reference 2 Pedal Cycle Casualty Reference: Driver/rider Severity: Serious Age: 15 Male Injured by vehicle: 2 Slight Tuesday 1734 BUCKNELL ROAD J/W KINGSLEY ROAD BICESTER 18/04/2017 Time E: 457318 N: 223718 Junction Detail: Control 4 Fine without high winds Dry **Daylight** Road surface Vehicle Reference 1 Moving from S to N Turning left Car Vehicle Reference 2 Moving from N to SE Going ahead other Pedal Cycle Casualty Reference: Severity: Slight Injured by vehicle: 2 Age: 34 Female Driver/rider Tuesday 1117 Slight A4421 SKIMMINGDISH LANE RBT J/W BUCKINGHAM ROAD LAUNTON Time 16/05/2017 E: 458995 N: 224318 Junction Detail: 4 Control Daylight Fine without high winds Road surface Dry Vehicle Reference 1 Moving from NE to S Stopping Car Severity: Slight Casualty Reference: 1 Age: 72 Female Driver/rider Injured by vehicle: 1

Registered to: Oxfordshire County Council

Passenger

Moving from NE to S

Severity: Slight

Starting

Injured by vehicle: 1

TRAFFMAP AccsMap - Accident Analysis System

Accidents between dates 01/01/2016 and 31/07/2021 (67) months Selection: Notes:

Selected using Manual Selection

Friday 1922 Slight at A4095 RBT J/W B4100 BANBURY ROAD BICESTER 07/07/2017 Time

4 E: 458180 N: 224479 Junction Detail: Control

Other Dry **Daylight** Road surface

Going ahead other Vehicle Reference 1 Moving from E to W Car

Vehicle Reference 2 Moving from N to S Going ahead other Pedal Cycle

Severity: Slight Casualty Reference: Age: 33 Male Driver/rider Injured by vehicle: 2

Slight Wednesday 1807 at A4421 J/W SKIMMINGDISH LANE CAVERSFIELD 29/11/2017 Time

E: 459062 N: 224528 Junction Detail: 4 Control

Fine without high winds Road surface Wet/Damp Darkness: street lights present and lit

Vehicle Reference 1 Goods 7.5 tonnes mgw and over Moving from NE to S Going ahead other

Vehicle Reference 2 Moving from NE to S Waiting to turn right Car

Casualty Reference: 22 Severity: Slight Injured by vehicle: 2 Age: Female Driver/rider

Friday 0738 Slight at A4421 BUCKINGHAM ROAD RBT J/W A4095 SOUTHWOLD LANE BICESTER Time 05/01/2018

E: 458964 N: 224356 Junction Detail: 1 4 Control

Wet/Damp Fine without high winds Darkness: street lights present and lit Road surface

Going ahead other Vehicle Reference 1 Moving from N to SE Car

Turning left Vehicle Reference 2 Motor Cycle over 50 cc and up to 125cc Moving from N to NE

Casualty Reference: 1 Age: 24 Female Driver/rider Severity: Slight Injured by vehicle: 2

TRAFFMAP AccsMap - Accident Analysis System

Accidents between dates 01/01/2016 and 31/07/2021 (67) months Selection: **Notes:**

Selected using Manual Selection

Wednesday 07/02/2018 1014 Serious B4100 J/W BAINTON ROAD BUCKNELL Time

E: 457257 N: 226274 3 Junction Detail: Control 4

Fine without high winds Dry **Daylight** Road surface

> Moving from SE to N Vehicle Reference 1 Going ahead other Car

Casualty Reference: 1 24 Male Driver/rider Severity: Serious Injured by vehicle: 1 Age:

Vehicle Reference 2 Moving from SE to NE Turning right Car

Slight Tuesday 2255 at A4095 LORDS LANE RBT J/W B4100 BANBURY ROAD BICESTER 21/08/2018 Time

E: 458153 N: 224476 Junction Detail: Control 4

Fine without high winds Road surface Dry Darkness: street lights present and lit

Vehicle Reference 1 Moving from S to N Going ahead other Car

Vehicle Reference 2 Motor Cycle over 50 cc and up to 125cc Moving from E to W Going ahead other

Casualty Reference: Severity: Slight Injured by vehicle: 2 Age: 17 Male Driver/rider

at A4095 SOUTHWOLD LANE J/W FRINGFORD ROAD BICESTER Friday 1845 Slight Time 16/11/2018

E: 458269 N: 224481 Junction Detail: 3 Control 4

Raining without high winds Darkness: street lights present and lit Road surface Wet/Damp

Going ahead other Vehicle Reference 1 Moving from E to W Car

Casualty Reference: 1 Age: 37 Male Driver/rider Severity: Slight Injured by vehicle: 1

Turning right Vehicle Reference 2 Moving from N to W Car

TRAFFMAP AccsMap - Accident Analysis System

Accidents between dates 01/01/2016 and 31/07/2021 (67) months Selection: Notes:

Selected using Manual Selection

Monday 28/01/2019 Time 0820 Slight E: 457023 N: 223710 Junction Detail: 3 Control	
Fine without high winds Road surface	
Vehicle Reference 1 Car	Moving from NE to S Going ahead other
Casualty Reference: 1	Age: 23 Female Driver/rider Severity: Slight Injured by vehicle: 1
Vehicle Reference 2 Car	Moving from NE to S Waiting to turn right
Casualty Reference: 2	Age: 42 Female Driver/rider Severity: Slight Injured by vehicle: 2
Monday 22/07/2019 Time 1730 Slight E: 458976 N: 224305 Junction Detail: 1 Control	
Fine without high winds Road surface	
Vehicle Reference 1 Car	Moving from N to S Going ahead other
Vehicle Reference 2 Pedal Cycle	Moving from W to E Going ahead other
Casualty Reference: 1	Age: 12 Male Driver/rider Severity: Slight Injured by vehicle: 2
Friday 27/09/2019 Time 0835 Slight	
E: 458172 N: 224462 Junction Detail: 1 Control Fine without high winds Road surface	
•	
Vehicle Reference 1 Car	Moving from N to S Going ahead other
Casualty Reference: 2	Age: 35 Female Pedestrian Severity: Slight Injured by vehicle: 1
Vehicle Reference 2 Pedal Cycle	Moving from W to E Going ahead other
Casualty Reference: 1	Age: 5 Female Driver/rider Severity: Slight Injured by vehicle: 2

Registered to: Oxfordshire County Council

Run on: 20/09/2021

TRAFFMAP AccsMap - Accident Analysis System

Accidents between dates 01/01/2016 and 31/07/2021 (67) months Selection: Notes:

Selected using Manual Selection

Wednesday 27/11/2019	Гіте 1658	Serious a	t A4095	LORDS	LANE APPROX	X 30M	SW OF J/V	W GERMANDER WAY	BICESTER	
E: 457916 N: 224364 Junction	Detail: 0	Control								
Raining without high winds	Road	I surface Wet/I	amp]	Darkness: street l	ights	present and	lit		
Vehicle Reference 1	Car				Moving from	S to	NE	Stopping		
Casualty Re	eference: 1	Age:	20	Female	Driv	er/rid	er	Severity: Serious	Injured by vehicle:	1
Vehicle Reference 2	Car				Moving from	S to	NE	Stopping		
Vehicle Reference 3	Car				Moving from	S to	NE	Stopping		
Friday 10/01/2020 The E: 457375 N: 226152 Junction Fine without high winds		Slight a Control 4 I surface Dry	t B4100		CLASSIFIED RC	AD T	O BUCKN			
Vehicle Reference 1	Goods 7.5 tonne	es mgw and over			Moving from	N to) SE	Going ahead other		
Vehicle Reference 2	Car				Moving from	N to	SE SE	Stopping		
Casualty Re		A 221	28	Male	Drix	er/rid	or	0 1 01 1		2
	eference: 1	Age:	20	Maic	DIIV	/ei/IIu	CI	Severity: Slight	Injured by vehicle:	_
Casualty Re		Age:	14	Female		senger		Severity: Slight Severity: Slight	Injured by vehicle: Injured by vehicle:	
•					Pass					

TRAFFMAP AccsMap - Accident Analysis System

Accidents between dates 01/01/2016 and 31/07/2021 (67) months Selection:

Selected using Manual Selection

Wednesday 15/01/2020 Time 0726 Slight at A4421 BUCKINGHAM RD J/W SIMMINGDISH LANE BICESTER E: 459062 N: 224529 3 4 Junction Detail: Control Fine without high winds Wet/Damp Darkness: no street lighting Road surface Vehicle Reference 1 Moving from W to NE Turning left Car Moving from S to NE Going ahead other Vehicle Reference 2 Motorcycle over 500cc Severity: Slight Casualty Reference: Injured by vehicle: 2 1 Age: 51 Male Passenger Tuesday 0811 Slight at FRINGFORD ROAD POSS AT BEND APPROX 150M N OF J/W A4095 CAVERSFIELD 28/01/2020 Time Control E: 458318 N: 224626 Junction Detail: Other Road surface Frost/Ice Daylight Vehicle Reference 1 Moving from S to NE Going ahead right bend Car Casualty Reference: 31 Driver/rider Severity: Slight Injured by vehicle: 1 Age: Male Slight Friday at A4095 SOUTHWOLD LANE 116M WEST OF RBT BY PED CROSSING BICESTER 22/05/2020 Time 1705 4 E: 458293 N: 224482 Junction Detail: Control Fine without high winds Dry Daylight Road surface Vehicle Reference 1 Car Moving from W to E Stopping 2 Injured by vehicle: 1 Casualty Reference: Age: 42 Male Driver/rider Severity: Slight Going ahead but held up Vehicle Reference 2 Moving from W to E Car Casualty Reference: Age: 55 Male Driver/rider Severity: Slight Injured by vehicle: 2

TRAFFMAP AccsMap - Accident Analysis System

Accidents between dates 01/01/2016 and 31/07/2021 (67) months **Notes:** Selection:

Selected using Manual Selection

Monday Time 0732 Slight at A4095 J/W HEATHER ROAD BICESTER 31/08/2020

3 4 E: 458479 N: 224444 Junction Detail: Control

Fine without high winds Dry **Daylight** Road surface

> Going ahead left bend Vehicle Reference 1 Moving from SE to N Car

Going ahead other Vehicle Reference 2 Moving from S to NE Pedal Cycle

Severity: Slight Injured by vehicle: 2 Casualty Reference: Age: 40 Male Driver/rider

Slight Friday 1530 at B4100 BANBURY ROAD AT CYCLE / PED CROSSING POINT AT SPLITTER ISLAND JUST S OF RBT J/W A409 Time 04/09/2020

E: 458171 N: 224457 Junction Detail: Control 4

Fine without high winds Road surface Wet/Damp **Daylight**

> Vehicle Reference 1 Moving from N to S Going ahead other Car

> Vehicle Reference 2 Moving from W to E Going ahead other Pedal Cycle

Casualty Reference: Severity: Slight Injured by vehicle: 2 Age: 10 Male Driver/rider

Slight 0920 HEATHER ROAD J/W A4095 SOUTHWOLD LANE BICESTER Sunday Time 27/09/2020

E: 458474 N: 224438 Junction Detail: 3 Control 4

Dry Daylight Fine without high winds Road surface

Going ahead other Vehicle Reference 1 Moving from W to E Pedal Cycle

> Casualty Reference: Severity: Slight Age: 29 Male Driver/rider Injured by vehicle: 1

Vehicle Reference 2 Stopping Moving from S to N Car

TRAFFMAP AccsMap - Accident Analysis System

Accidents between dates 01/01/2016 and 31/07/2021 (67) months Selection: Notes:

Selected using Manual Selection

Tuesday 20/10/2020 Time 1653 Serious at A4095 100M SW FROM PURSLANE DRIVE BICESTER

0 E: 457448 N: 224067 Junction Detail: Control

Fine without high winds Wet/Damp **Daylight** Road surface

> Vehicle Reference 1 Moving from NE to S Going ahead other Car

> > Casualty Reference: 1 38 Male Driver/rider Severity: Serious Injured by vehicle: 1 Age:

0729 Serious Wednesday at A4095 LORDS LANE J/W PURSLANE DRIVE BICESTER 23/12/2020 Time

3 E: 457531 N: 224133 Junction Detail: Control 4

Raining without high winds Wet/Damp Darkness: street lights present and lit Road surface

Turning right Vehicle Reference 1 Moving from S to E Car

Going ahead other Vehicle Reference 2 Pedal Cycle Moving from NE to S

Casualty Reference: Age: Driver/rider Severity: Serious Injured by vehicle: 2 43 Male

0656 Serious BUCKINGHAM ROAD AT TRAFFIC CALMING BUILD OUT 300M S OF RBT J/W A4421 & A4095 **BICESTE** Friday 08/01/2021 Time

0 E: 458808 N: 224044 Junction Detail: Control

Snowing without high winds Snow Darkness: street lights present and lit Road surface

Going ahead other Vehicle Reference 1 Goods 3.5 tonnes mgw and under Moving from NE to S

Vehicle Reference 2 Moving from S to NE Going ahead other Car

Severity: Serious Casualty Reference: 1 Age: 39 Female Driver/rider Injured by vehicle: 2

AccsMap - Accident Analysis System

Accidents between dates 01/01/2016 and 31/07/2021 (67) months Selection: Notes:

Selected using Manual Selection

Saturday 30/01/2021 Time 2020 Serious at B4100 45M NW OF J/W CAVERSFIELD TURN CAVERSFIELD

E: 458087 N: 225120 Junction Detail: 0 Control

Fine without high winds Road surface Wet/Damp Darkness: no street lighting

Vehicle Reference 1 Car Moving from SE to N Going ahead other

Vehicle Reference 2 Car Moving from N to SE Going ahead other

Casualty Reference: 1 Age: 37 Male Driver/rider Severity: Serious Injured by vehicle: 2

AccsMap - Accident Analysis System

Accidents between dates

01/01/2016 and 31/07/2021

(67) months **Notes:**

Selected using Manual Selection

Accidents involving:

Selection:

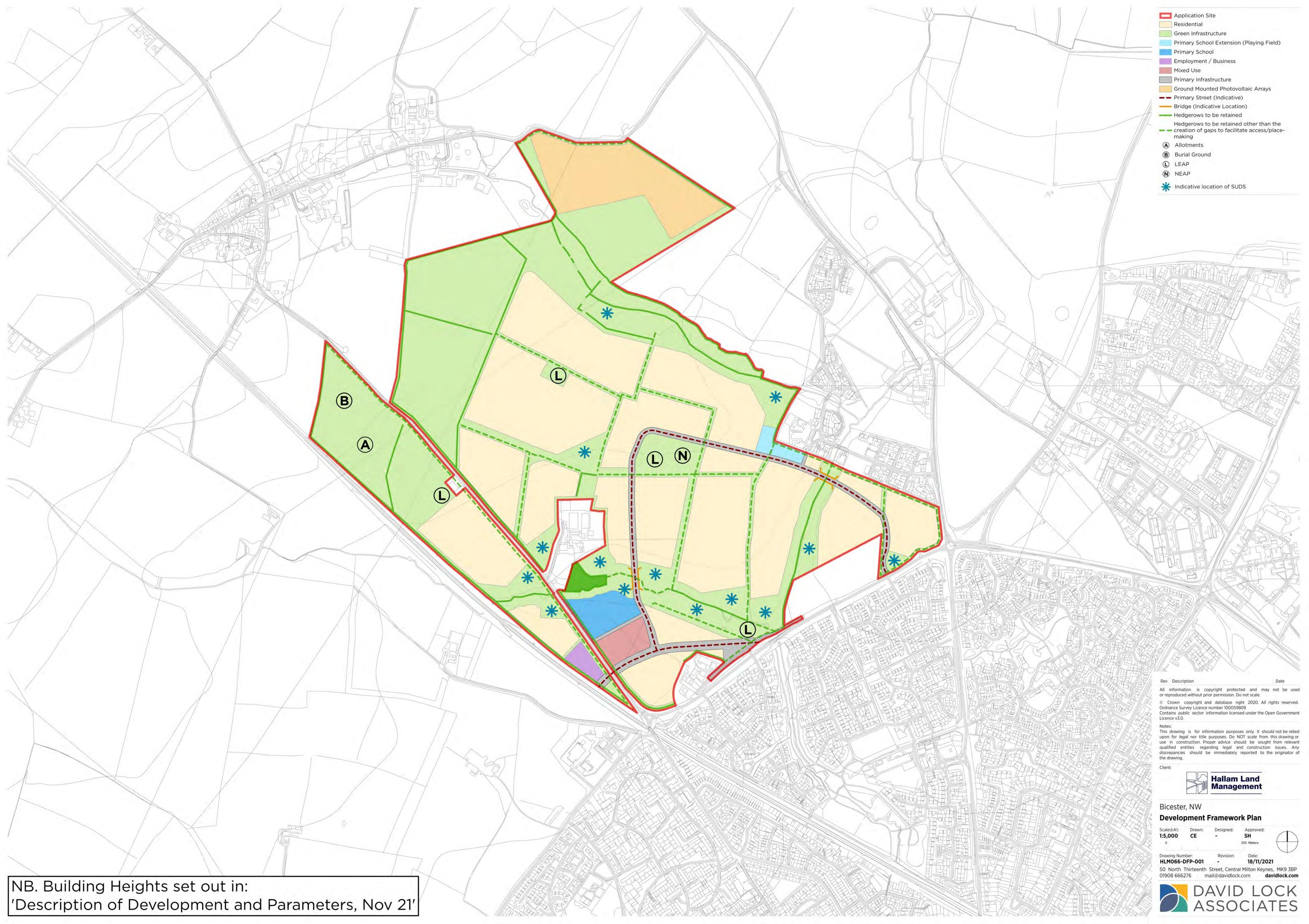
	Fatal	Serious	Slight	Total
Motor vehicles only (excluding 2-wheels)	0	9	11	20
2-wheeled motor vehicles	0	2	5	7
Pedal cycles	0	3	8	11
Horses & other	0	0	0	0
Total	0	14	24	38

Casualties:

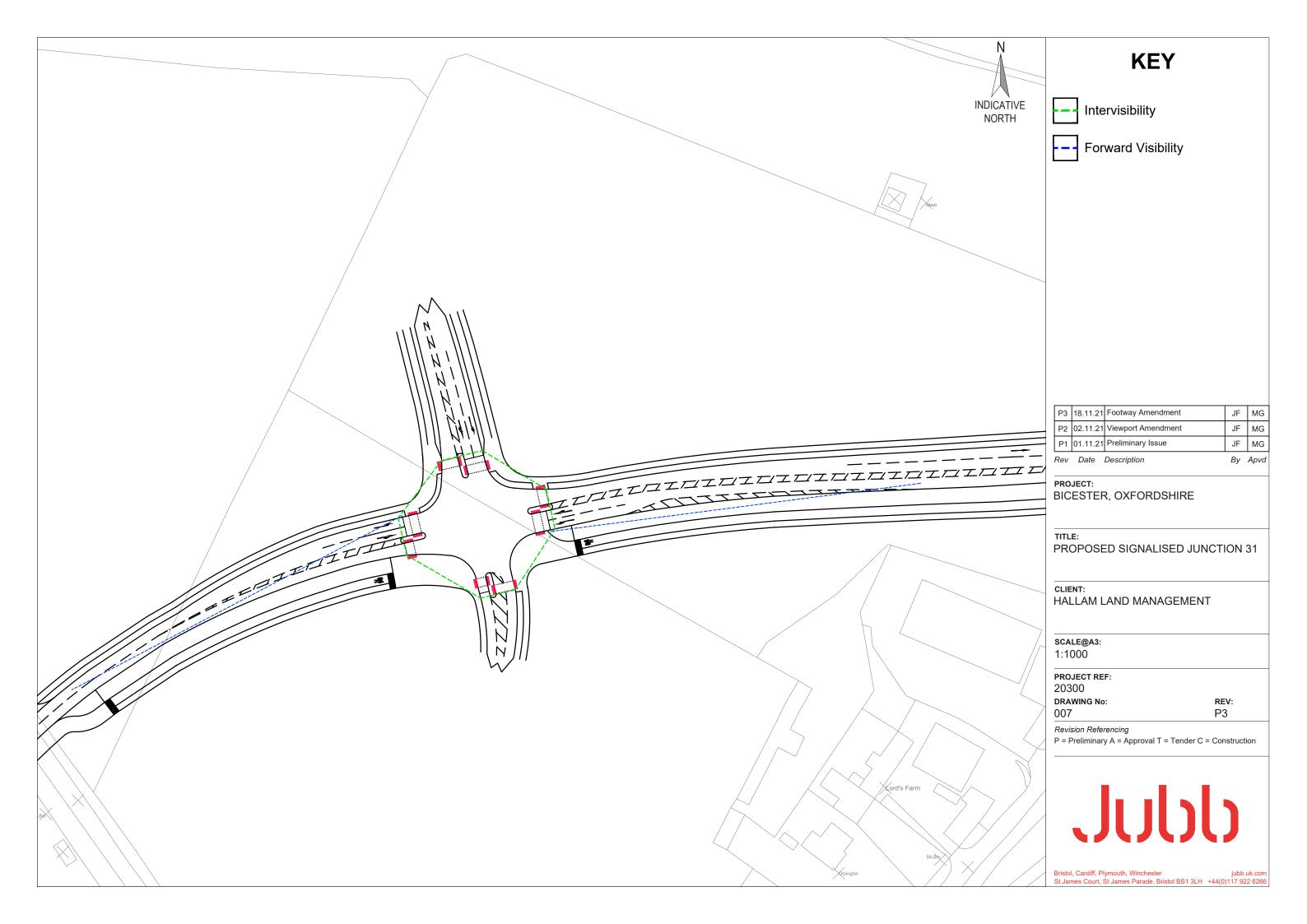
	Fatal	Serious	Slight	Total
Vehicle driver	0	7	17	24
Passenger	0	0	4	4
Motorcycle rider	0	2	4	6
Cyclist	0	3	8	11
Pedestrian	0	2	1	3
Other	0	0	0	0
Total	0	14	34	48

Number of casualties meeting the criteria: 48

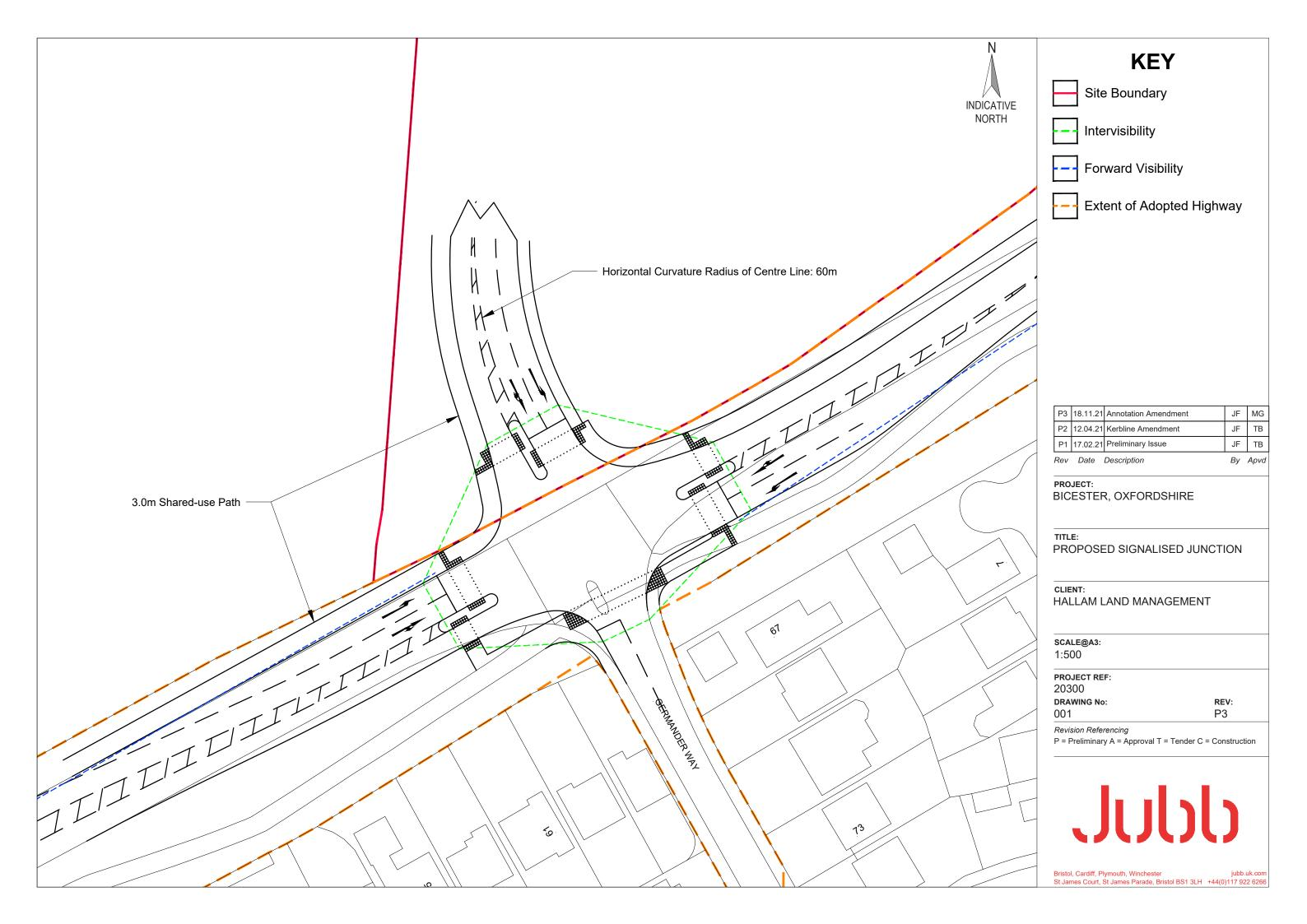
Appendix C: Development Framework Plan



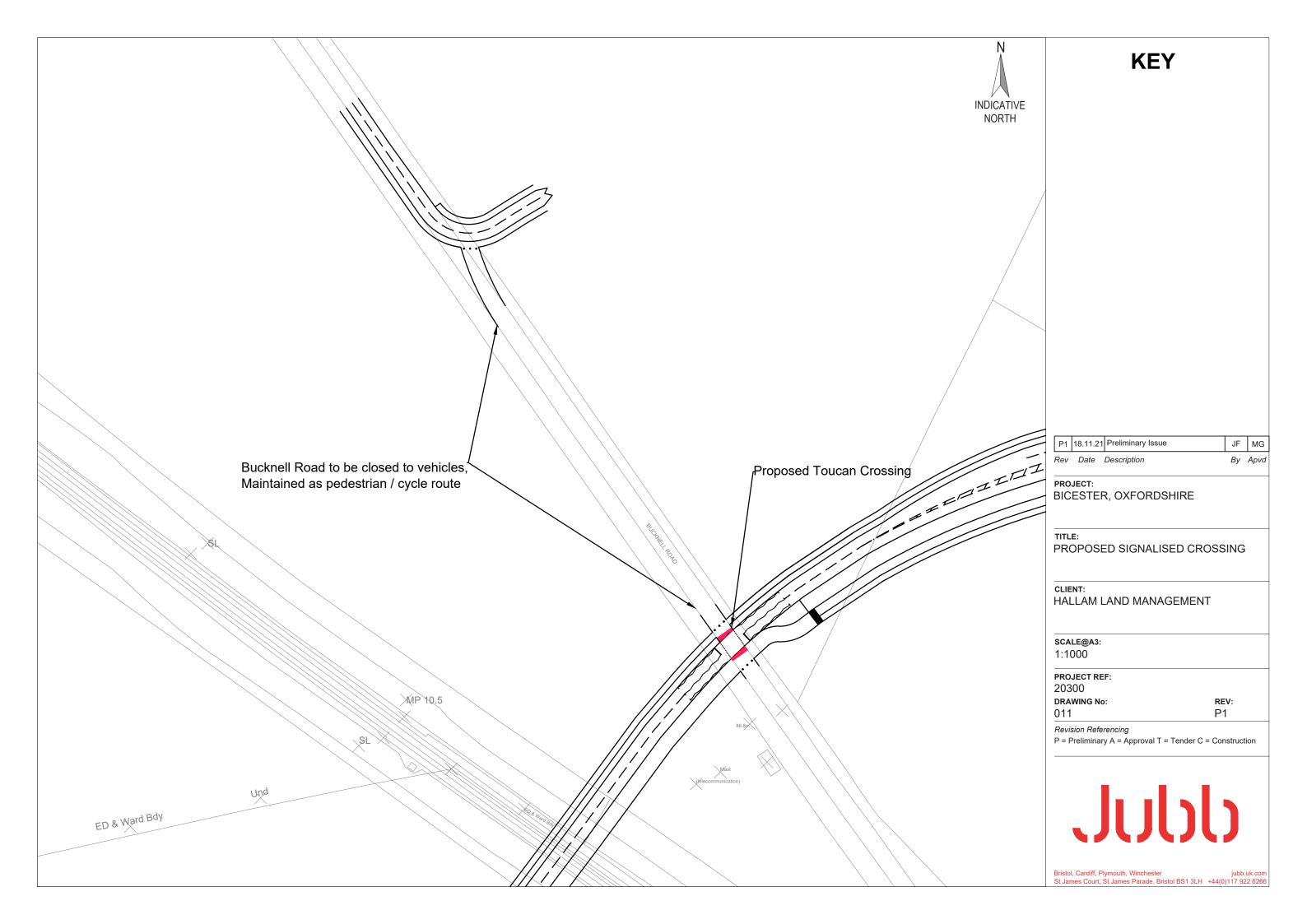
Appendix D: Drawing 20300_SK_T007_P3



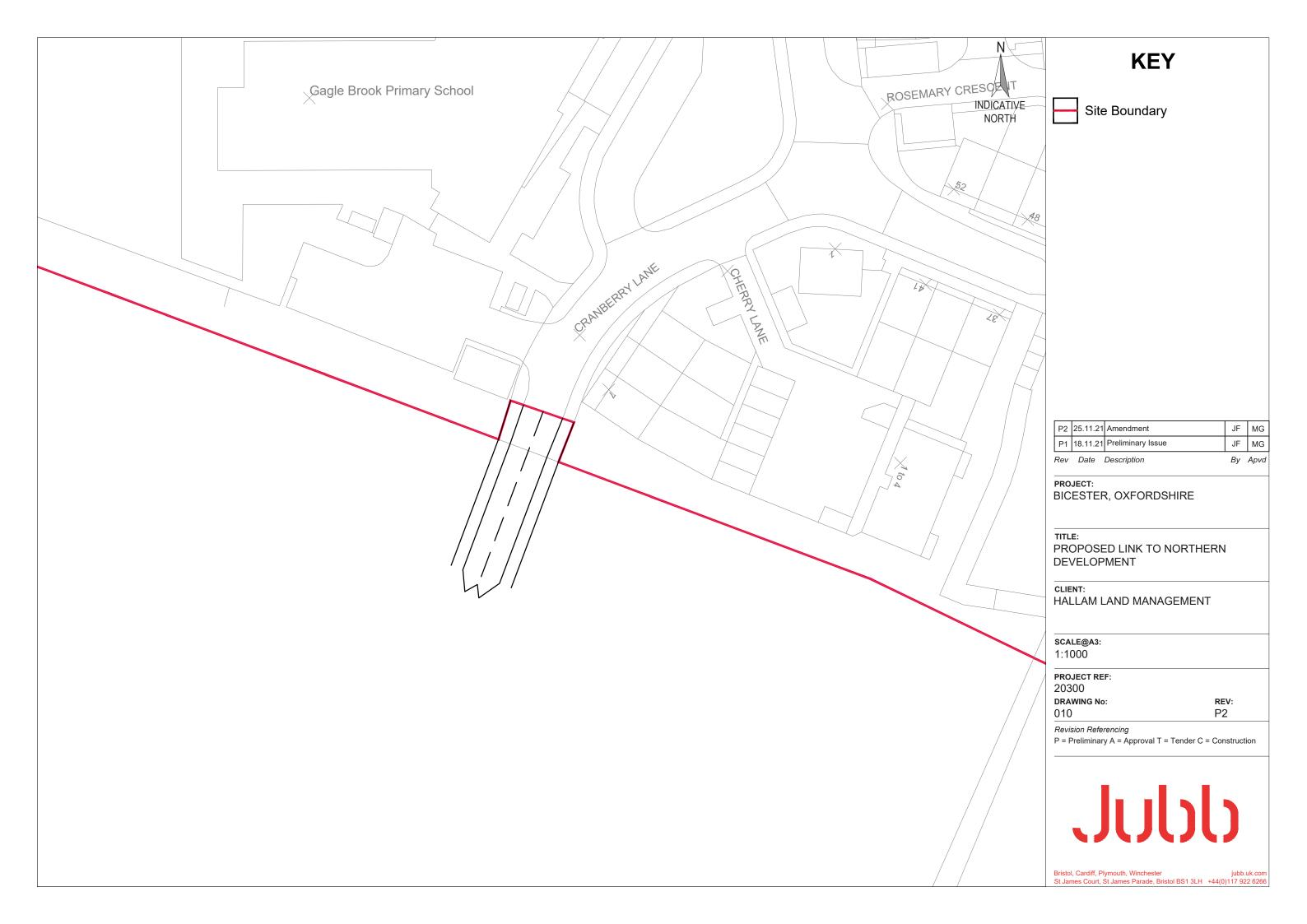
Appendix E: Drawing 20300_SK_T_001_P3



Appendix F: Drawing 20300_SK_T_011_P1




Appendix G: Drawing 20300_SK_T_010_P2



Appendix H: Framework Travel Plan

Framework Travel Plan



Hawkwell Village

North West Bicester



Contents

1	Project Information	3
1.1	Project Information	3
1.2	Project Details	3
1.3	Report Details	3
1.4	Project Authorisation	3
2	Introduction	4
2.1	Preamble	4
2.2	Travel Plans	5
2.3	Developer's Commitment	6
3	Aims and Objectives	7
3.1	Aims	7
3.2	Objectives	7
4	Development Proposals	8
4.1	Development Proposals	8
4.2	Access and Movement Strategy	9
4.3	Vehicle Access Strategy	9
4.4	Walking and Cycling Strategy	12
4.5	Public Transport Strategy	13
4.6	Mobility Hub	14
4.7	Baseline Travel Pattern	15
5	Site Accessibility Audit	16
5.1	Introduction	16
5.2	Local Facilities and Services	16
5.3	Future Local Facilities and Services	18
5.4	Pedestrian Accessibility	19
5.5	Public Rights of Way	21
5.6	Cyclist Accessibility	22
5.7	Public Transport Accessibility – Bus	23
5.8	Public Transport Accessibility - Rail	25
6	Management, Marketing and Consultation	27
6.1	Management	27
6.2	Marketing and Consultation	28
7	Travel Plan Target	29
8	Measure and Initiatives	30
8.1	Introduction	30
8.2	Improving Information and Awareness	30
8.3	Walking/Cycling	31

8.4	Public Transport	32
8.5	Car Sharing	32
8.6	Residential Measures and Initiatives	32
8.7	Commercial/Employment Initiatives and Measures	32
9	Action Plan	34
10	Monitoring	35
10.1	Preamble	35
10.2	2 Monitoring Process	35
10.3	3 Travel Surveys	35
10.4	Reporting	35
Appe	endix A: Development Layout	36
Appe	endix B: Bus Timetables	37
Арре	endix C: Sample Questionnaires	38

1 Project Information

1.1 Project Information

Client Hallam Land Management

1.2 Project Details

Project Name Hawkwell Village, North West Bicester

Location Bicester

Jubb Project Number 20300

1.3 Report Details

Version 1

Status Draft

Date November 2021

1.4 Project Authorisation

ISSUE HISTORY: AUTHORISATION:

Version	Date	Detail	Prepared By	Approved By
1	Nov 2021	First Draft	J. Ford	A. Waites

20300-FTP-01 / Version 1 3

2 Introduction

2.1 Preamble

- 2.1.1 Jubb has been commissioned by Hallam Land Management Ltd (HLM) to provide transport and highways advise in relation to a residential led mixed-use development on Land North East of the railway line in North West Bicester ('The Site').
- 2.1.2 The detailed description of the development proposals is set out below:
 - "Mixed Use Development of up to 3,100 dwellings (including extra care); residential and care accommodation(C2); mixed use local centre (comprising Commercial, Business and Service Uses, residential uses, C2 uses, Local Community Uses (F2(a) and F2(b)), hot food takeaways, public house, wine bar); employment area (B2, B8, E(g)); Learning and Non-residential institutions (Class F1) including primary school (plus land to allow extension of existing Gagle Brook primary school); Green Infrastructure including formal (including playing fields) and informal open space, allotments, landscape, biodiversity and amenity space; burial ground; play space (including Neaps/Leaps/MUGA); changing facilities; ground mounted photovoltaic arrays; sustainable drainage systems; movement network comprising new highway, cycle and pedestrian routes and access from highway network; car parking; infrastructure (including utilities); engineering works (including ground modelling); demolition".
- 2.1.3 The development site comprises some 177 hectares and lies on north-western fringe of Bicester and is located between the London to Birmingham railway line in the west and a consented development off the B4100 Banbury Road known as the Exemplar Development to the east. The village of Bucknell lies to the north and Bure Park residential estate which forms the existing extent of the town lies to the south. Caversfield is to the east and Middleton Stoney to the west.
- 2.1.4 The proposed development site forms part of the wider North West Bicester (NWB) development that is allocated within the Cherwell Local Plan 2011 2031 under 'Policy Bicester 1'.
- 2.1.5 The site location is set out in **Figure 2.1** below.

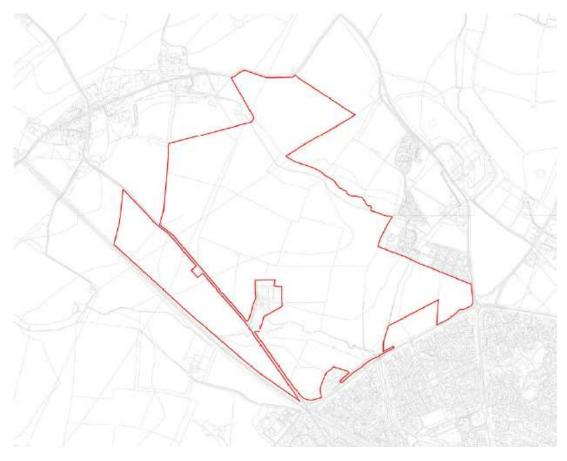


Figure 2.1 – Site Location

2.2 Travel Plans

- 2.2.1 Travel Plans are seen by the Government as a strategic management tool in achieving traffic reduction and accelerating the development of more sustainable travel trends on both the strategic and local highway networks. Furthermore, they are being increasingly used as part of a tool kit to secure reductions in carbon emissions and contribute to the UK's target of an 80% reduction in CO_2 by 2050.
- 2.2.2 The National Planning Policy Framework states "transport policies have an important role to play in facilitating sustainable development, and contributing to wider sustainability and health objectives".
- 2.2.3 To echo this, the Planning Practice Guidance on "Travel Plans, Transport Assessment or Statement" further adds that "Travel Plans should where possible, be considered in parallel to development proposals and readily integrated into the design and occupation of the new site rather than retrofitted after occupation".
- 2.2.4 A Travel Plan is a long-term strategy for encouraging multi modal travel to and from the development with the objective of reducing the dependence on private car usage in favour of more sustainable modes of travel. It will bring a number of benefits to individuals using the development as well as the wider community. These include:
 - Improvements to the environmental image of the site;
 - Reduced traffic generation resulting in improved air quality, reduced noise levels, better local traffic conditions and a cleaner more attractive environment;
 - A reduction in stress caused by driving allied with improved health from adopting alternative travel habits;

20300-FTP-01 / Version 1 5

- Enhancement of the role of safe walking and cycling in the local area and therefore an improved environment for all pedestrians and cyclists;
- A reviewable process which allows any adverse transport impact to be quickly dealt with and emerging opportunities maximised.

2.3 Developer's Commitment

- 2.3.1 In line with the Local Authority's aspiration and thus to deliver a sustainable development that promotes a balanced and vigorous local community, and contributes to the Government's shared priorities of reducing congestion, the developer has committed to the implementation of an overarching Site Framework Travel Plan. This should be read in conjunction with the Transport Assessment that has been submitted as part of the planning application for the development proposal.
- 2.3.2 This Framework Travel Plan forms an overarching strategy for the site, defining key objectives for the plan and containing a package of initiatives and mechanisms designed to reduce the number and length of car trips generated by the envisaged development. Measures include greater support for more sustainable forms of travel, with the aim to positively influence future users travel behaviour. It should be noted that a separate Travel Plan for each development phase would be produced.

20300-FTP-01 / Version 1 6