

client

L&Q Estates Ltd

project title

Land North of Gavray Drive, Bicester

drawing title

Figure 8.6: Landscape Strategy

date 14 JULY 2021 drawn by drawing number edp0124_d167a checked CJM cscale Refer to scale bar @ A3 QA RB



the environmental dimension partnership

Registered office: 01285 740427 - www.edp-uk.co.uk - info@edp-uk.co.uk

Figure 8.7: Photoviewpoints

(edp0124_d164a 14 July 2021 JTF/AH)

Photoviewpoint EDP 1	Bicester Footpath 3 at sites north-eastern corner
Photoviewpoint EDP 2	Bicester Footpath 3 along sites northern boundary
Photoviewpoint EDP 3	Bicester Footpath 3 over railway footbridge
Photoviewpoint EDP 4	Bicester Footpath 4 running along the foot/cycleway along Gavray Drive
Photoviewpoint EDP 5	Bicester Footpath 4 running along the foot/cycleway along Gavray Drive
Photoviewpoint EDP 6	Launton Footpath 8 at southern edge of village
Photoviewpoint EDP 7	Western extent of Launton Footpath 4 on A4421
Photoviewpoint EDP 8	Launton Footpath 3 and 4 on southern side of railway line
Photoviewpoint EDP 9	Blackthorn bridleway 9 on Blackthorn Hill
Photoviewpoint EDP 10	Ambrosden Footpath 5 south of Scheduled Monument
Photoviewpoint EDP 11	Bicester Footpath 5 through Langford Village Public Open Space
Photoviewpoint EDP 12	Mallard Way
Photoviewpoint EDP 13	Launton Road
Photoviewpoint EDP 14	Ongoing development at Graven Hill
Photoviewpoint EDP 15	Garth Park
Photoviewpoint EDP 16	Bicester Footpath 3 on footbridge over railway line

This page has been left blank intentionally



the environmental dimension partnership

Registered office: 01285 740427 www.edp-uk.co.uk info@edp-uk.co.uk

| Containates: 459279, 222478 | Horizontal Field of View: 90
| Date and Time: 31/03/2020 @ 12:45 | Height of Camera: 1.6m | Make, Model, Sensor: Canon 5 | Make, Model, Se

Make, Model, Sensor: Canon 5D MK2, FFS aOD: 65m

Enlargement Factor: 96% @ A1 width Focal Length: 50mm

client L&Q Estates Ltd



the environmental dimension partnership and dimension partnership dimension partnership and dimension partnership dimension partnership and dimension partnership dimension partnership dimension partnership and dimension partnership dimension dimension partnership dimension dimension

Grid Coordinates: 459342, 222547 Horizontal Field of View: 90° Visualisation Type: 1

Make, Model, Sensor: Canon 5D MK2, FFS aOD: 65m

Distance: 0m Enlargement Factor: 96% @ A1 width Focal Length: 50mm date 14 JULY 2021
drawing number edp0124_d164a
JTF
checked AH
QA RB

drawing title Photoviewpoint EDP 2

client L&Q Estates Ltd project title Land North of Gavray Drive, Bicester




Grid Coordinates: 459357, 222596 Horizontal Field of View: 90° the environmental dimension partnership and dimension partnership and dimension partnership dimension partnership and dime Visualisation Type: 1

Make, Model, Sensor: Canon 5D MK2, FFS aOD: 75m Enlargement Factor: 96% @ A1 width Focal Length: 50mm

date 14 JULY 2021
drawing number drawn by JTF
checked AH
QA RB

client L&Q Estates Ltd

project title Land North of Gavray Drive, Bicester






Visualisation Type: 1

Make, Model, Sensor: Canon 5D MK2, FFS aOD: 65m

Enlargement Factor: 96% @ A1 width Focal Length: 50mm

client L&Q Estates Ltd

project title Land North of Gavray Drive, Bicester





the environmental dimension partnership

Registered office: 01285 740427 www.edp-uk.co.uk info@edp-uk.co.uk

| Registered office: 01285 740427 www.edp-uk.co.uk info@edp-uk.co.uk | Projection: Cylindrical | Height of Camera: 1.6m | Make, Model, Sensor: Canon 5 | Make, Model, Sens

Make, Model, Sensor: Canon 5D MK2, FFS aOD: 65m Enlargement Factor: 96% @ A1 width Focal Length: 50mm

client L&Q Estates Ltd



the environmental dimension partnership dimension dimension partnership dimension dimension partnership dimension dimension

Make, Model, Sensor: Canon 5D MK2, FFS aOD: 68m
Enlargement Factor: 96% @ A1 width Focal Length: 50mm

client L&Q Estates Ltd



the environmental three environmental dimension partnership dimension dimens Visualisation Type: 1

Make, Model, Sensor: Canon 5D MK2, FFS aOD: 65m
Enlargement Factor: 96% @ A1 width Focal Length: 50mm

client L&Q Estates Ltd

project title Land North of Gavray Drive, Bicester



the environmental dimension partnership

Registered office: 01285 740427 www.edp-uk.co.uk info@edp-uk.co.uk

Registered office: 01285 740427 www.edp-uk.co.uk
info@edp-uk.co.uk

Registered office: 01285 740427 www.edp-uk.co.uk
info@edp-uk.co.uk

Date and Time: Date and Time: Date and Time: Date and Time: Projection: Cylindrical Wake, Model, Sensor: Canon 5D MK2, FFS aOD: 66m

Enlargement Factor: 96% @ A1 width Focal Length: 50mm

date 14 JULY 2021
drawing number edp0124_d164a
JTF
checked AH
QA RB

client L&Q Estates Ltd





Registered office: 01285 740427

Grid Coordinates: 461211, 220772 Horizontal Field of View: 39.6° Date and Time: 31/03/2020 @ 12:10 Height of Camera: 1.6m

Visualisation Type: 1

Projection: Planar Make, Model, Sensor: Canon 5D MK2, FFS aOD: 75m Enlargement Factor: 100% @ A3

Direction of View: W Distance: 1.7km Focal Length: 50mm

date 14 JULY 2021 drawing number drawn by JTF checked AH QA RB

L&Q Estates Ltd



the environmental dimension partnership

Registered office: 01285 740427 www.edp-uk.co.uk

Projection:

Visualisation Type:

Visualisation Type:

Crid Coordinates: 459739, 221158

Horizontal Field of View: 90°

Direction of View: N

Distance: 875m

Make, Model, Sensor:
Canon 5D MK2, FFS

Oching Time: 96% @ A1 width

Distance: 875m

Make, Model, Sensor:
Canon 5D MK2, FFS

Oching Time: 96% @ A1 width

Focal Length: 50mm

client L&Q Estates Ltd



Grid Coordinates: 459116, 221873 Horizontal Field of View: 90° the environmental dimension partnership

Registered office: 01285 740427 www.edp-uk.co.uk info@edp-uk.co.uk

The environmental dimension partnership

Registered office: 01285 740427 bate and Time: 31/03/2020 @ 12:25 bate and Time: Distance: 575m bate and Time: Projection: Cylindrical bate and Time: Distance: 575m bate and

client L&Q Estates Ltd






he environmental dimension partnership dimension partnership and partnership dimension partnership and partnership dimension dimension partnership dimension dimension partnership dimension dimensi

client L&Q Estates Ltd

project title Land North of Gavray Drive, Bicester





the environmental dimension partnership and dimension partnership and dimension partnership dimension partnership and dime

Make, Model, Sensor: Canon 5D MK2, FFS aOD: 70m
Enlargement Factor: 96% @ A1 width Focal Length: 50mm

client L&Q Estates Ltd project title Land North of Gavray Drive, Bicester



Height of Camera: 1.6m Distance: 1.7km

Make, Model, Sensor: Canon 5D MK2, FFS aOD: 80m

Enlargement Factor: 96% @ A1 width Focal Length: 50mm

client L&Q Estates Ltd project title Land North of Gavray Drive, Bicester



the environmental dimension partnership

Registered office: 01285 740427 www.edp-uk.co.uk info@edp-uk.co.uk

Info@edp-uk.co.uk

Newsignities: 458592, 222342 Horizontal relation of view: 90**

Date and Time: 25/03/2021 @ 15:10 Height of Camera: 1.6m

Make, Model, Sensor: Canon 5

Following Times (1) Canon

Make, Model, Sensor: Canon 5D MK2, FFS aOD: 70m
Enlargement Factor: 96% @ A1 width Focal Length: 50mm

client L&Q Estates Ltd

project title Land North of Gavray Drive, Bicester



Grid Coordinates: 459034, 222447 Horizontal Field of View: 90°

the environmental dimension partnership

Registered office: 01285 740427 www.edp-uk.co.uk

Info@edp-uk.co.uk

Visualisation Type: 1

Make, Model, Sensor:

Enlargement Factor:

96% @ A1 width

Focal Length: 50mm

date 14 JULY 2021
drawing number drawn by JTF
checked AH
QA RB

client L&Q Estates Ltd

project title Land North of Gavray Drive, Bicester



CARDIFF 02921 671900

CHELTENHAM 01242 903110

CIRENCESTER 01285 740427

info@edp-uk.co.uk www.edp-uk.co.uk

The Environmental Dimension Partnership Ltd. Registered as a Limited Company in England and Wales. Company No. 09102431. Registered Office: Tithe Barn, Barnsley Park Estate, Barnsley, Cirencester, Gloucestershire GL7 5EG



URBANGARE DESIGNES BROUPS BY STILL BY S

IEMA Transforming the world to sustainability

Landscape Institute Registered practice