

0897-RFM-XX-00-RP-L-0002-S3-P04 / September 2022

Landscape & Visual Assessment Figures
Axis J9 Phase 3, Bicester



### Contents

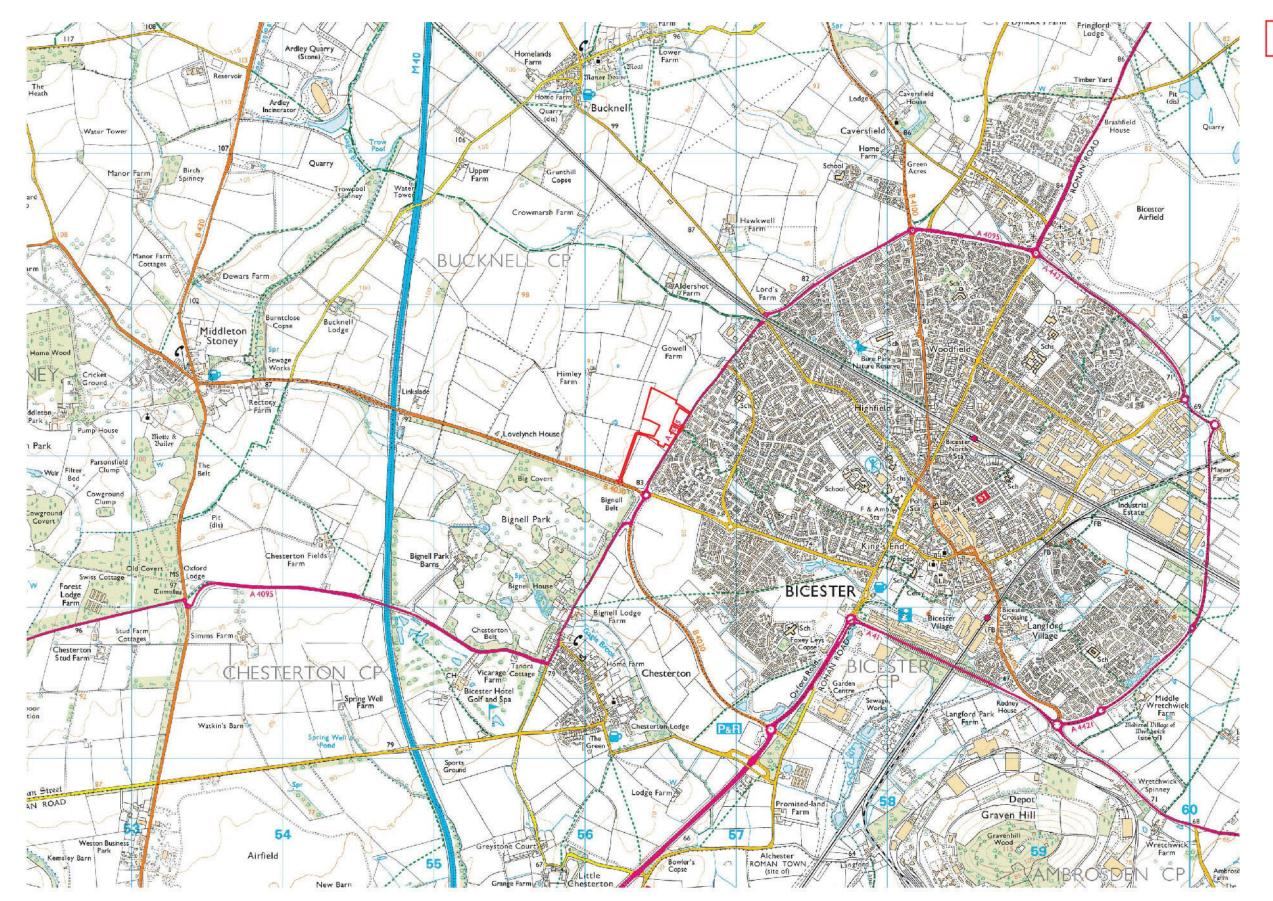
### List of figures

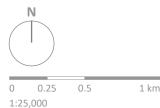
#### Baseline Analysis

- 1.1 Site location
- 1.2 Landscape context
- 1.3 Landscape designations
- 1.4 Settlement pattern, significant vegetation & open space
- 1.5 Topography
- 1.6 Localised landscape character areas
- 1.7 Zone of Theoretical Visibility (ZTV)
- 1.8 Viewpoint locations

www.re-formlandscape.com

Baseline assessment Key:





Site location

## landscape architecture

Project:

Axis J9 Phase 3, Bicester

Albion Land

1.1 Site location

Sheet size: Scale: Revision: 1:25,000

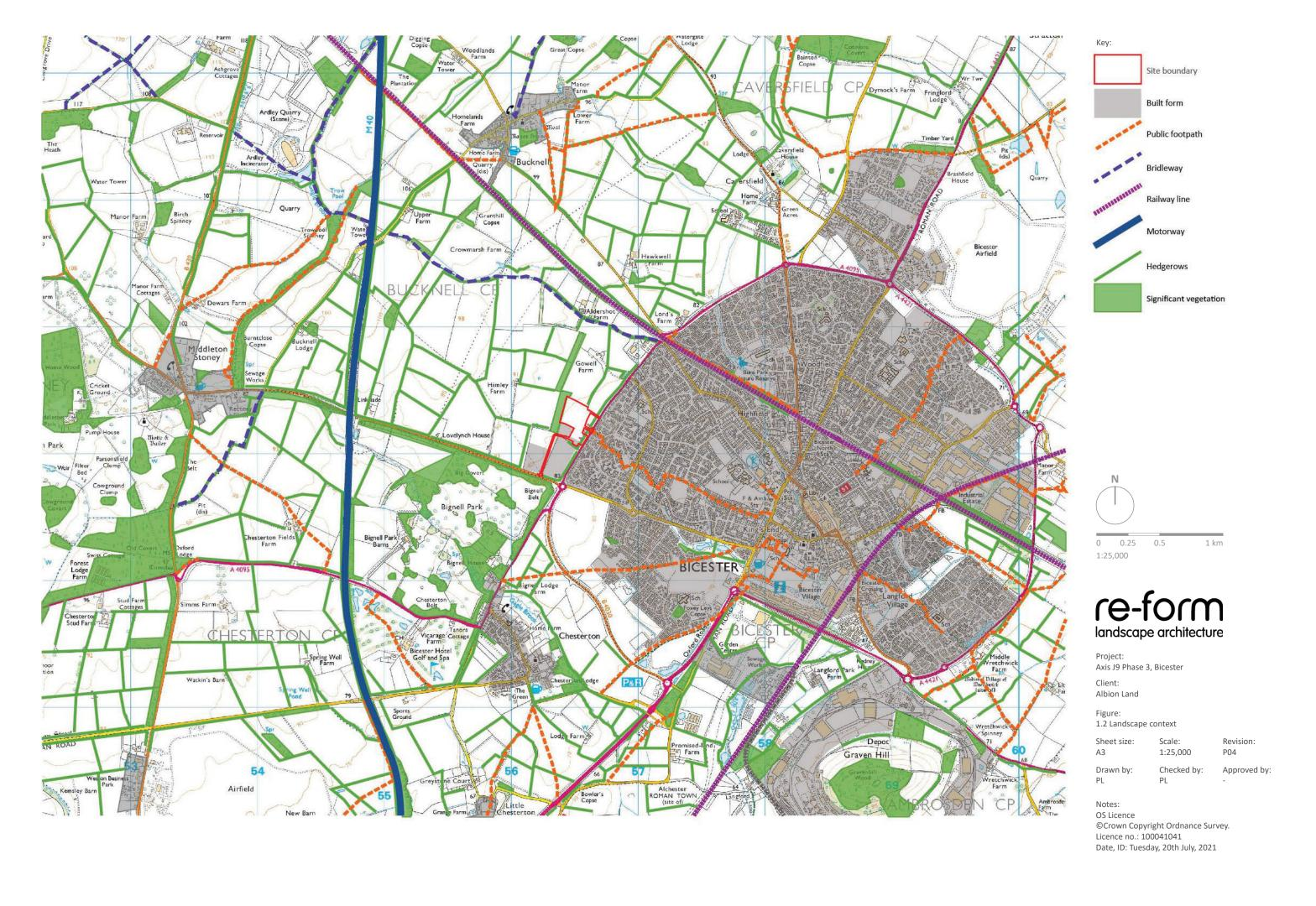
Drawn by: Checked by: Approved by:

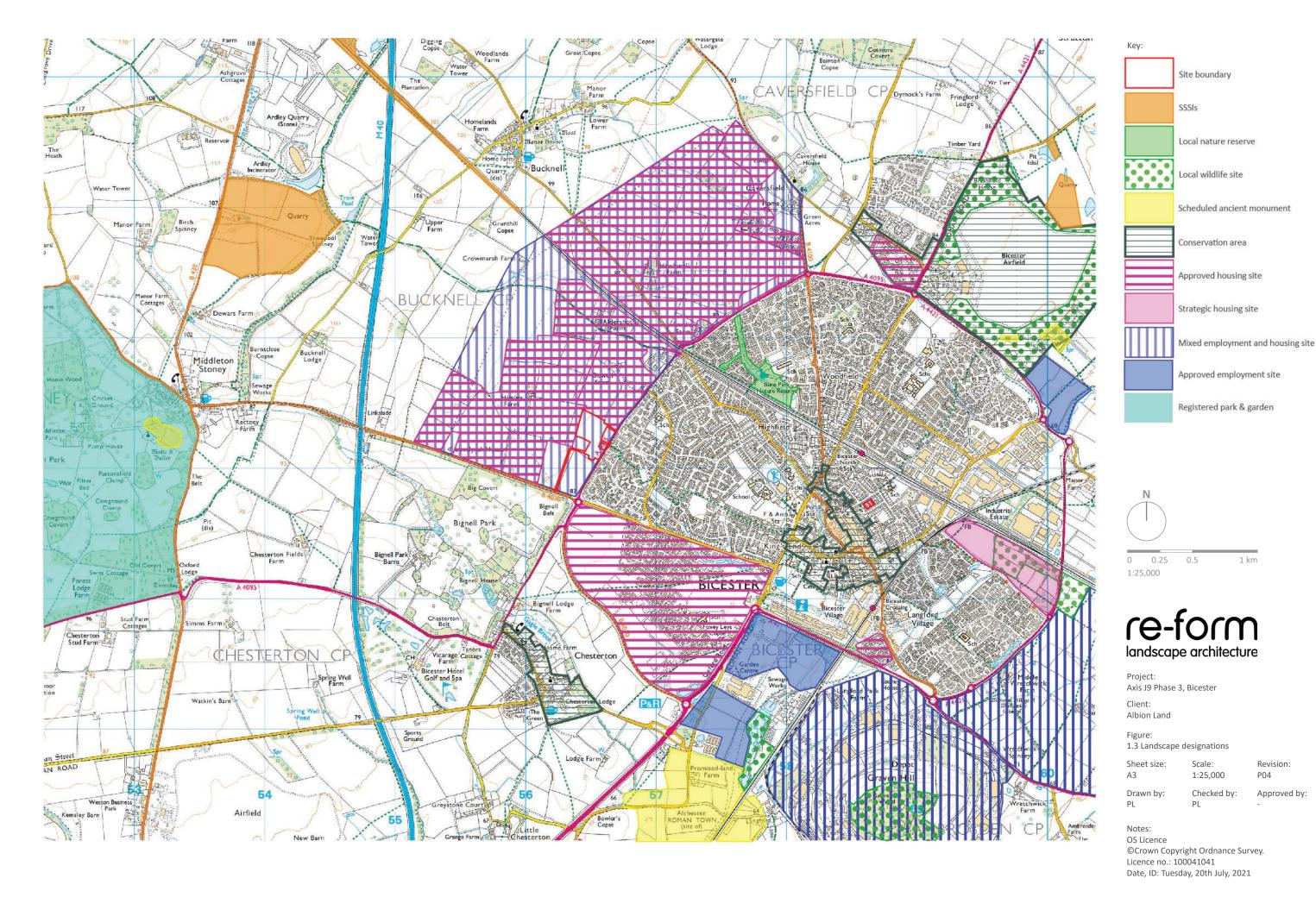
PL PL

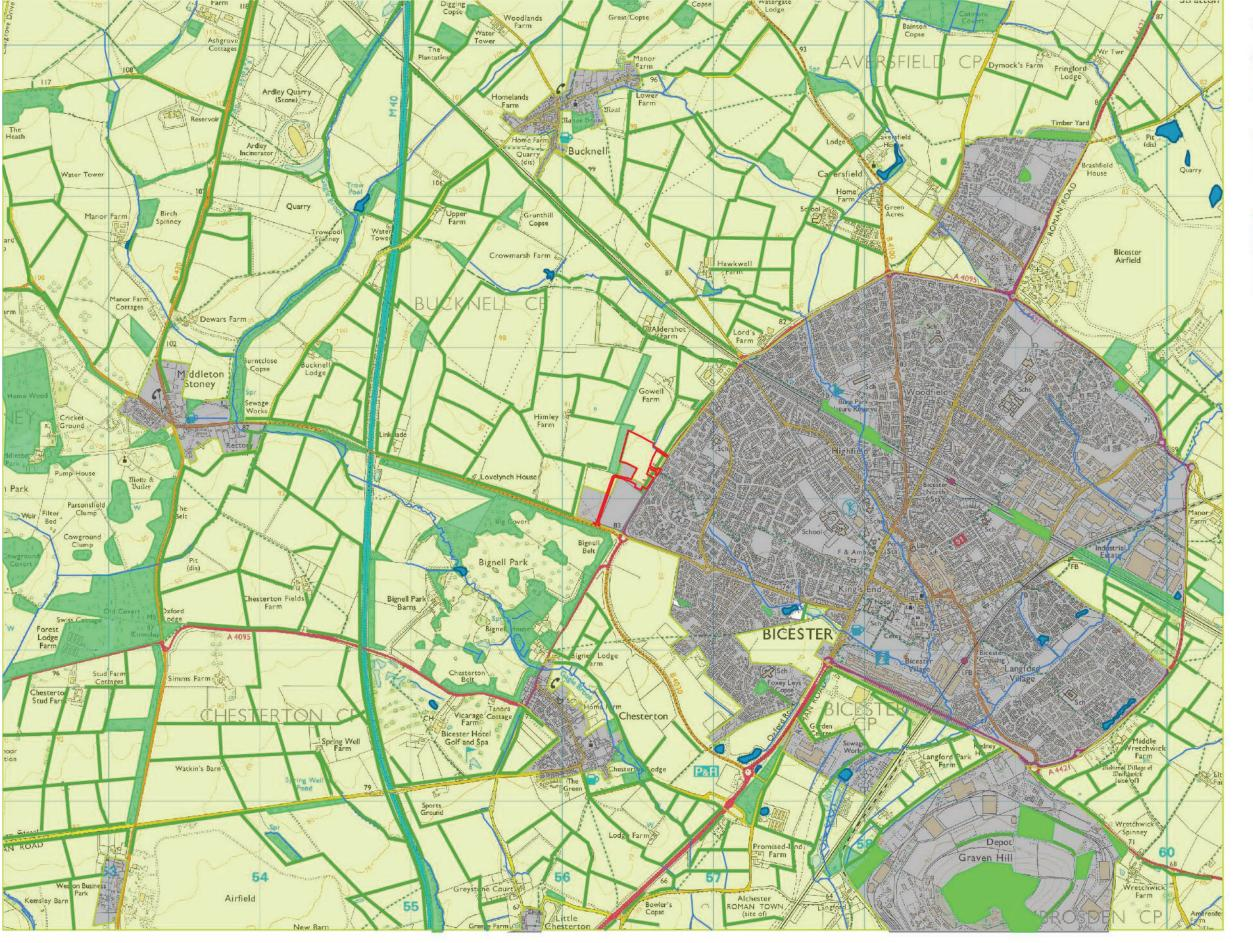
Notes: OS Licence

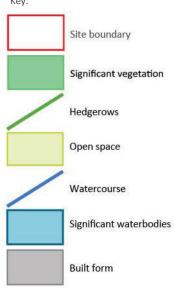
©Crown Copyright Ordnance Survey. Licence no.: 100041041

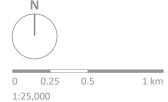
Date, ID: Tuesday, 20th July, 2021











## re-form landscape architecture

Project:

Axis J9 Phase 3, Bicester

Client:

Albion Land

Figure

1.4 Urban form, open space, significant vegetation

Sheet size: Scale: Revision:

1:25,000 P04

Drawn by: Checked by: Approved by: PL PL -

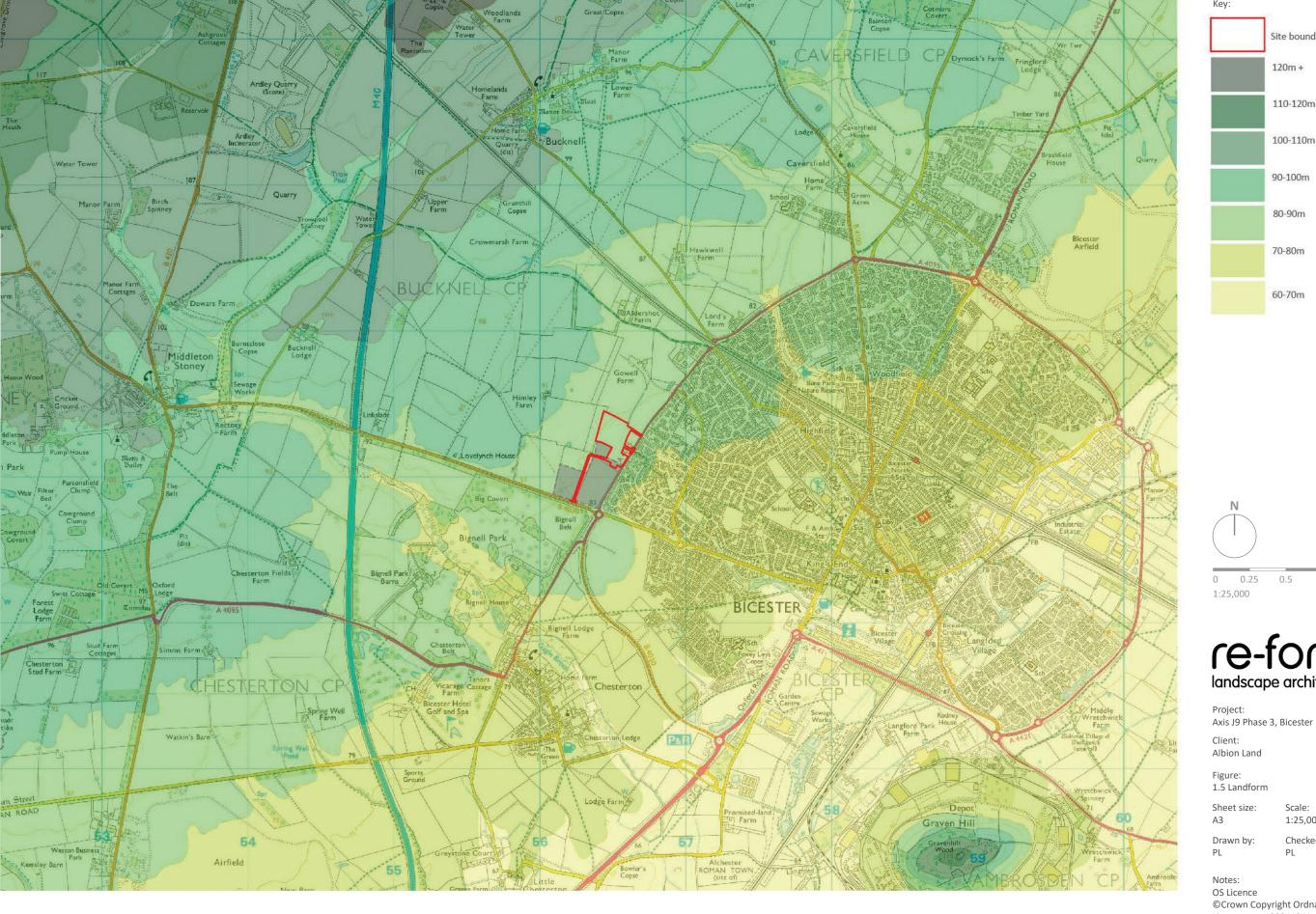
Notes:


OS Licence

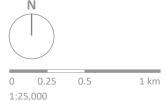
©Crown Copyright Ordnance Survey.

Licence no.: 100041041

Date, ID: Tuesday, 20th July, 2021







# landscape architecture

Scale: Revision: 1:25,000 P04

Checked by: Approved by:

PL

©Crown Copyright Ordnance Survey.

Licence no.: 100041041

Date, ID: Tuesday, 20th July, 2021