Historical Mapping Legends

Gravel Pit Other Orchard Mixed Wood Deciduous Brushwood Furze Rough Pasture Arrow denotes Trigonometrical flow of water Station Site of Antiquities Bench Mark Pump, Guide Post, Well, Spring, Signal Post **Boundary Post** ·285 Surface Level Sketched Instrumental Contour Contour Fenced Main Roads Minor Roads Un-Fenced Raised Road Sunken Road Railway over Road over Railway Ri∨er Railway over Level Crossing Road Road over Road over Road over County Boundary (Geographical) County & Civil Parish Boundary Administrative County & Civil Parish Boundary County Borough Boundary (England) Co. Boro. Bdy. County Burgh Boundary (Scotland) Rural District Boundary RD. Bdy.

····· Civil Parish Boundary

Ordnance Survey County Series 1:10,560

Ordnance Survey Plan 1:10,000

لإسراس	Chalk Pit, Clay Pit or Quarry	0 % \$ \$ \$ \$ \$ \$ \$ \$ \$ \$ \$ \$ \$ \$ \$ \$ \$ \$	Gravel Pit
	Sand Pit	(Disused Pit or Quarry
	Refuse or Slag Heap		Lake, Loch or Pond
	Dunes		Boulders
* * :	Coniferous Trees	446	Non-Coniferous Trees
ቀ ቀ	Orchard n_	Scrub	Υ _N Coppice
។ ជ	Bracken	Heath	、、 , , , , Rough Grassland
<u> </u>	- Marsh www.	Reeds	스 <u>노</u> Saltings
	Dire	ction of Flow of	F Water
	Building	15	Shingle
	4	<i>#</i>	
XX	Glasshouse		Sand
مم	Glassificase	Pylon	
		- Fyloli	Electricity
	Sloping Masonry		 Transmission
LLLLEI	pg,	Pole	Line
Cutting	g Embankn		
	**************		'' Multiple Track
Road ' Under			
			Siding, Tramway or Mineral Line
			→ Narrow Gauge
	Geographical Co	ounty	
	— — Administrative Cor County of Cit		Borough
	Municipal Borou Burgh or Distric		tural District,
	Borough, Burgh Shown only when r		
	Civil Parish Shown alternately	when coincidence	of boundaries occurs
BP, BS	Boundary Post or Stone	Pol Sta	Police Station
Ch	Church	PO Sta	Post Office
CH	Club House	PC	Public Convenience
F E Sta	Fire Engine Station	PH	Public House
FB	Foot Bridge	SB	Signal Box
Fn	Fountain	Spr	Spring
GP	Guide Post	TCB	Telephone Call Box
	Mile Deek	TCP	Telephone Call Post
MP	Mile Post	ICF	relephone Call rost

1:10,000 Raster Mapping

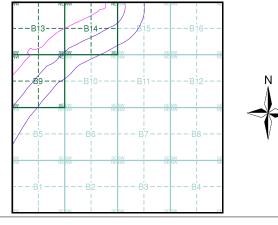
	Gravel Pit	(EE)	Refuse tip or slag heap
	Rock		Rock (scattered)
	Boulders		Boulders (scattered)
	Shingle	Mud	Mud
Sand	Sand		Sand Pit
*******	Slopes		Top of cliff
	General detail		Underground detail
	- Overhead detail		Narrow gauge railway
	Multi-track railway		Single track railway
_•-•	County boundary (England only)	• • • • • •	Civil, parish or community boundary
	District, Unitary, Metropolitan, London Borough boundary		Constituency boundary
۵ ⁰	Area of wooded vegetation	م م م	Non-coniferous trees
\Box	Non-coniferous trees (scattered)	**	Coniferous trees
*	Coniferous trees (scattered)	Ō	Positioned tree
4 4 4 4	Orchard	* *	Coppice or Osiers
alle alle	Rough Grassland	www.	Heath
On_	Scrub	<u>⊅</u> <u>\</u> \'L	Marsh, Salt Marsh or Reeds
4	Water feature	←	Flow arrows
MHW(S)	Mean high water (springs)	MLW(S)	Mean low water (springs)
	Telephone line (where shown)	 -	Electricity transmission line (with poles)
← BM 123.45 m	Bench mark (where shown)	Δ	Triangulation station
	Point feature (e.g. Guide Post or Mile Stone)	\boxtimes	Pylon, flare stac or lighting tower
•‡•	Site of (antiquity)		Glasshouse
	General Building		Important Building



Historical Mapping & Photography included:

Mapping Type	Scale	Date	Pg
Oxfordshire	1:10,560	1885	2
Oxfordshire	1:10,560	1900	3
Oxfordshire	1:10,560	1923	4
Oxfordshire	1:10,560	1938 - 1952	5
Historical Aerial Photography	1:10,560	1947	6
Oxfordshire	1:10,560	1952	7
Ordnance Survey Plan	1:10,000	1955	8
Ordnance Survey Plan	1:10,000	1966	9
Ordnance Survey Plan	1:10,000	1970	10
Ordnance Survey Plan	1:10,000	1988	11
Ordnance Survey Plan	1:10,000	1996	12
10K Raster Mapping	1:10,000	1999	13
10K Raster Mapping	1:10,000	2006	14
10K Raster Mapping	1:10,000	2010	15

Historical Map - Slice B



Order Details

Order Number: 31544761_1_1 Customer Ref: UA001881 National Grid Reference: 457570, 224010

Slice:

Site Area (Ha): 395.55 Search Buffer (m): 500

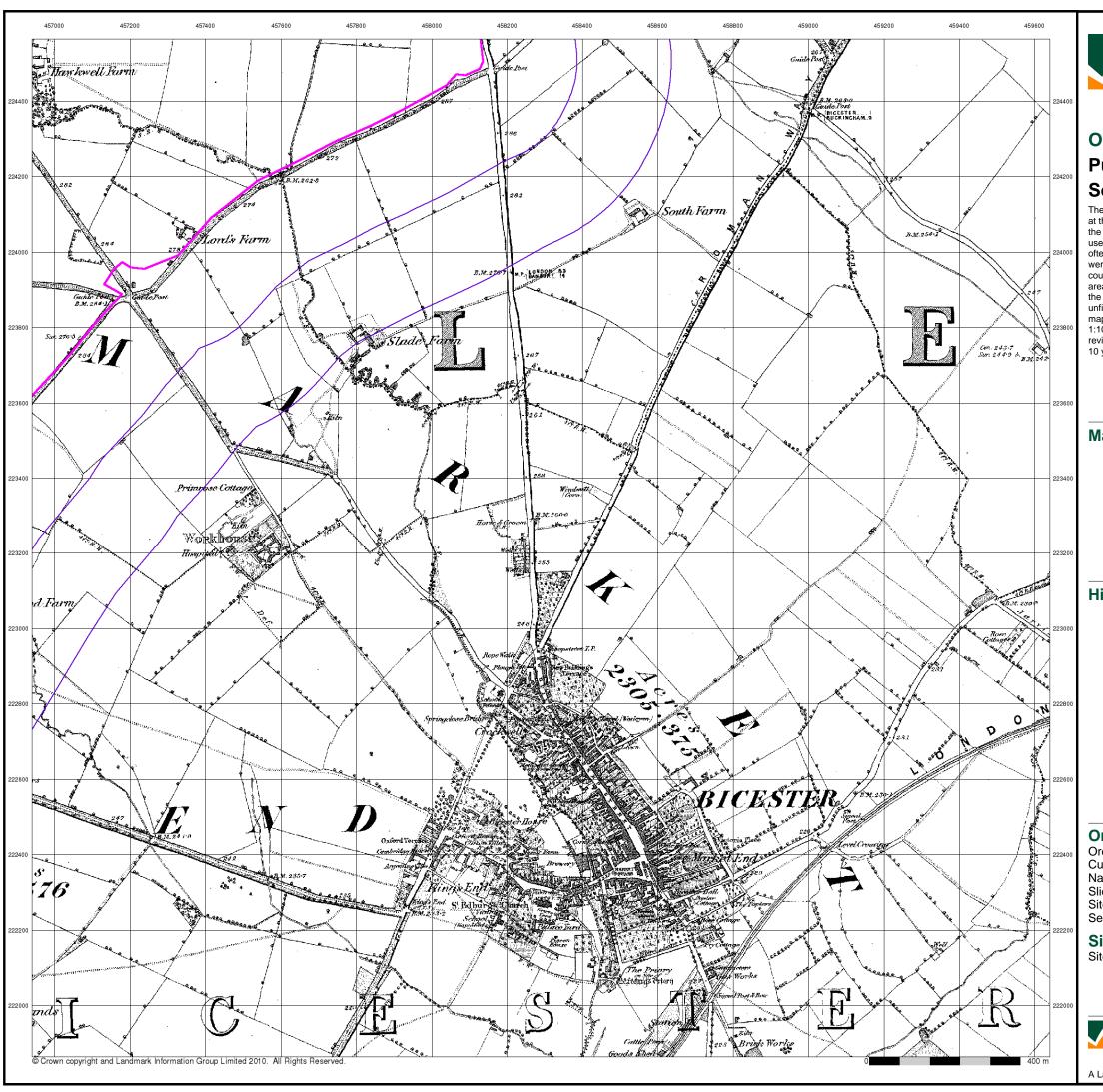
Site Details

Site at, Bicester, Oxfordshire



0844 844 9952 0844 844 9951 Fax:

A Landmark Information Group Service v40.0 14-Jun-2010 Page 1 of 15






Published 1885

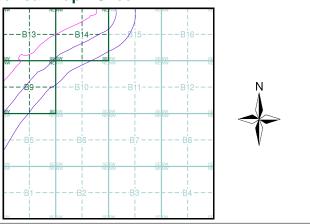
Source map scale - 1:10,560

The historical maps shown were reproduced from maps predominantly held at the scale adopted for England, Wales and Scotland in the 1840's. In 1854 the 1:2,500 scale was adopted for mapping urban areas; these maps were used to update the 1:10,560 maps. The published date given therefore is often some years later than the surveyed date. Before 1938, all OS maps were based on the Cassini Projection, with independent surveys of a single county or group of counties, giving rise to significant inaccuracies in outlying areas. In the late 1940's, a Provisional Edition was produced, which updated the 1:10,560 mapping from a number of sources. The maps appear unfinished - with all military camps and other strategic sites removed. These maps were initially overprinted with the National Grid. In 1970, the first 1:10,000 maps were produced using the Transverse Mercator Projection. The revision process continued until recently, with new editions appearing every 10 years or so for urban areas.

Map Name(s) and Date(s)



Historical Map - Slice B



Order Details

Order Number: 31544761_1_1 Customer Ref: UA001881 National Grid Reference: 457570, 224010

Slice:

Site Area (Ha): 395.55 Search Buffer (m): 500

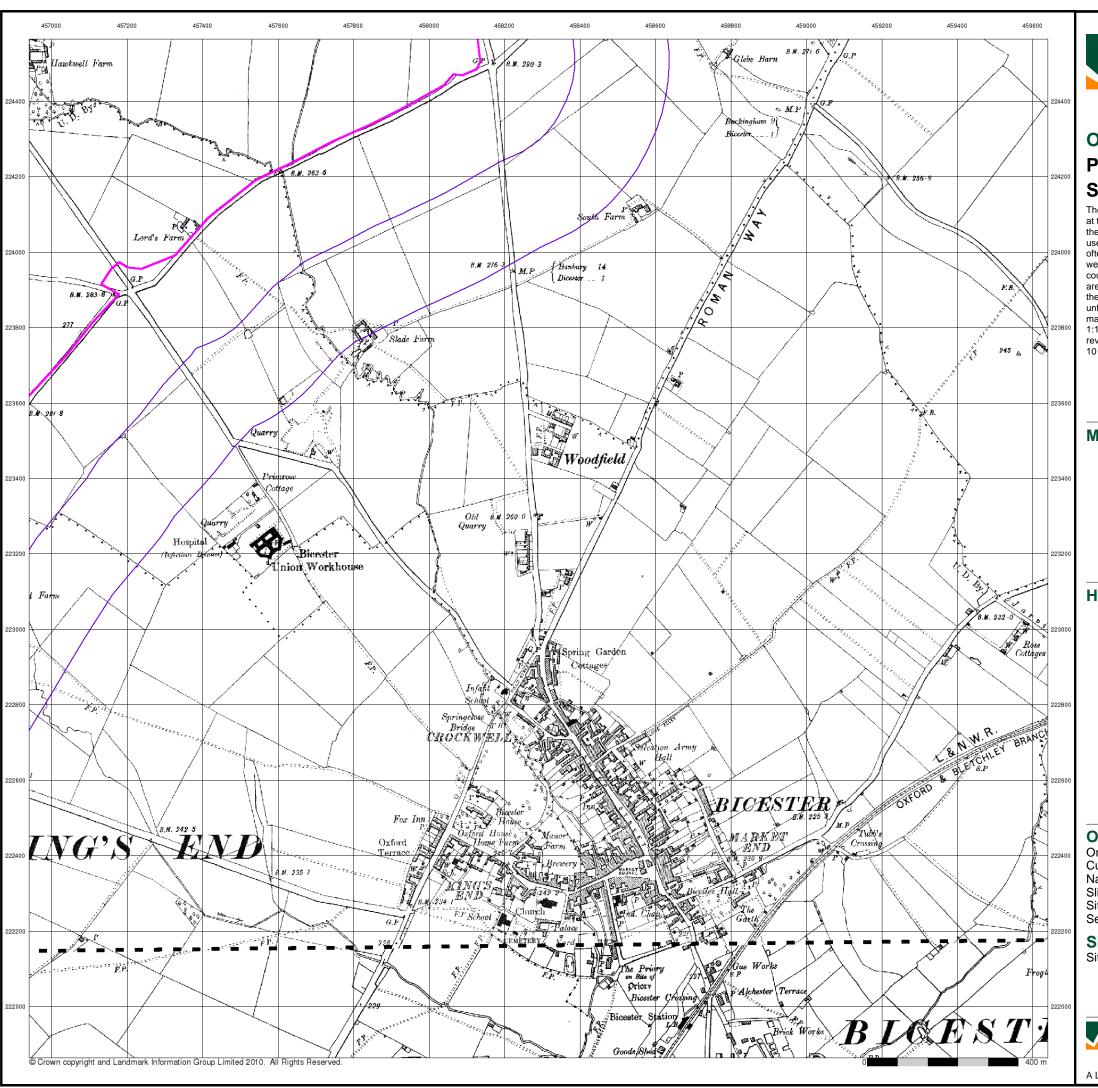
Site Details

Site at, Bicester, Oxfordshire



Tel: Fax: 0844 844 9952 0844 844 9951

A Landmark Information Group Service v40.0 14-Jun-2010 Page 2 of 15

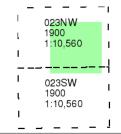




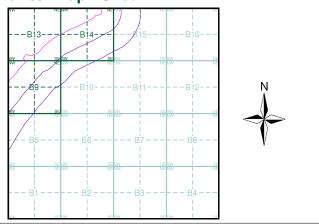
Published 1900 Source map scale - 1:10,560

The historical maps shown were reproduced from maps predominantly held at the scale adopted for England, Wales and Scotland in the 1840's. In 1854 the 1:2,500 scale was adopted for mapping urban areas; these maps were used to update the 1:10,560 maps. The published date given therefore is often some years later than the surveyed date. Before 1938, all OS maps were based on the Cassini Projection, with independent surveys of a single county or group of counties, giving rise to significant inaccuracies in outlying areas. In the late 1940's, a Provisional Edition was produced, which updated the 1:10,560 mapping from a number of sources. The maps appear unfinished - with all military camps and other strategic sites removed. These maps were initially overprinted with the National Grid. In 1970, the first 1:10,000 maps were produced using the Transverse Mercator Projection. The revision process continued until recently, with new editions appearing every 10 years or so for urban areas.

Map Name(s) and Date(s)



Historical Map - Slice B



Order Details

Order Number: 31544761_1_1 Customer Ref: UA001881 National Grid Reference: 457570, 224010 Slice:

Site Area (Ha): 395.55 Search Buffer (m): 500

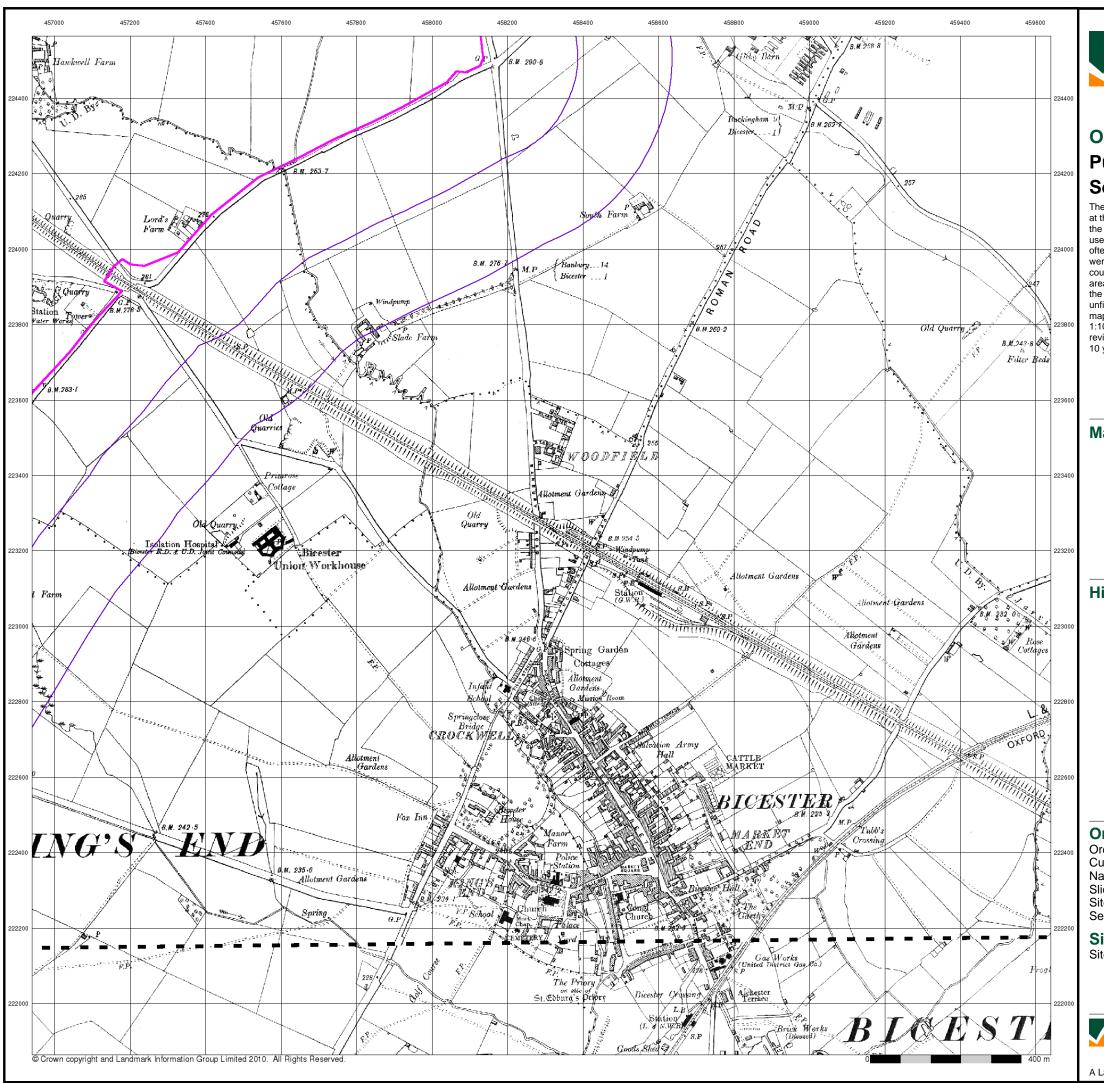
Site Details

Site at, Bicester, Oxfordshire



0844 844 9952 Fax: 0844 844 9951

A Landmark Information Group Service v40.0 14-Jun-2010 Page 3 of 15

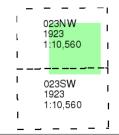




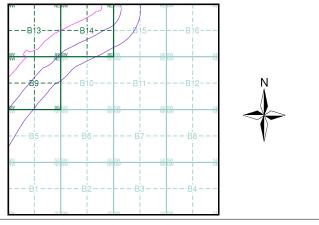
Oxfordshire Published 1923 Source map scale - 1:10,560

The historical maps shown were reproduced from maps predominantly held at the scale adopted for England, Wales and Scotland in the 1840's. In 1854 the 1:2,500 scale was adopted for mapping urban areas; these maps were used to update the 1:10,560 maps. The published date given therefore is often some years later than the surveyed date. Before 1938, all OS maps were based on the Cassini Projection, with independent surveys of a single county or group of counties, giving rise to significant inaccuracies in outlying areas. In the late 1940's, a Provisional Edition was produced, which updated the 1:10,560 mapping from a number of sources. The maps appear unfinished - with all military camps and other strategic sites removed. These maps were initially overprinted with the National Grid. In 1970, the first 1:10,000 maps were produced using the Transverse Mercator Projection. The revision process continued until recently, with new editions appearing every 10 years or so for urban areas.

Map Name(s) and Date(s)



Historical Map - Slice B



Order Details

Order Number: 31544761_1_1 Customer Ref: UA001881 National Grid Reference: 457570, 224010 Slice:

Site Area (Ha): 395.55 Search Buffer (m): 500

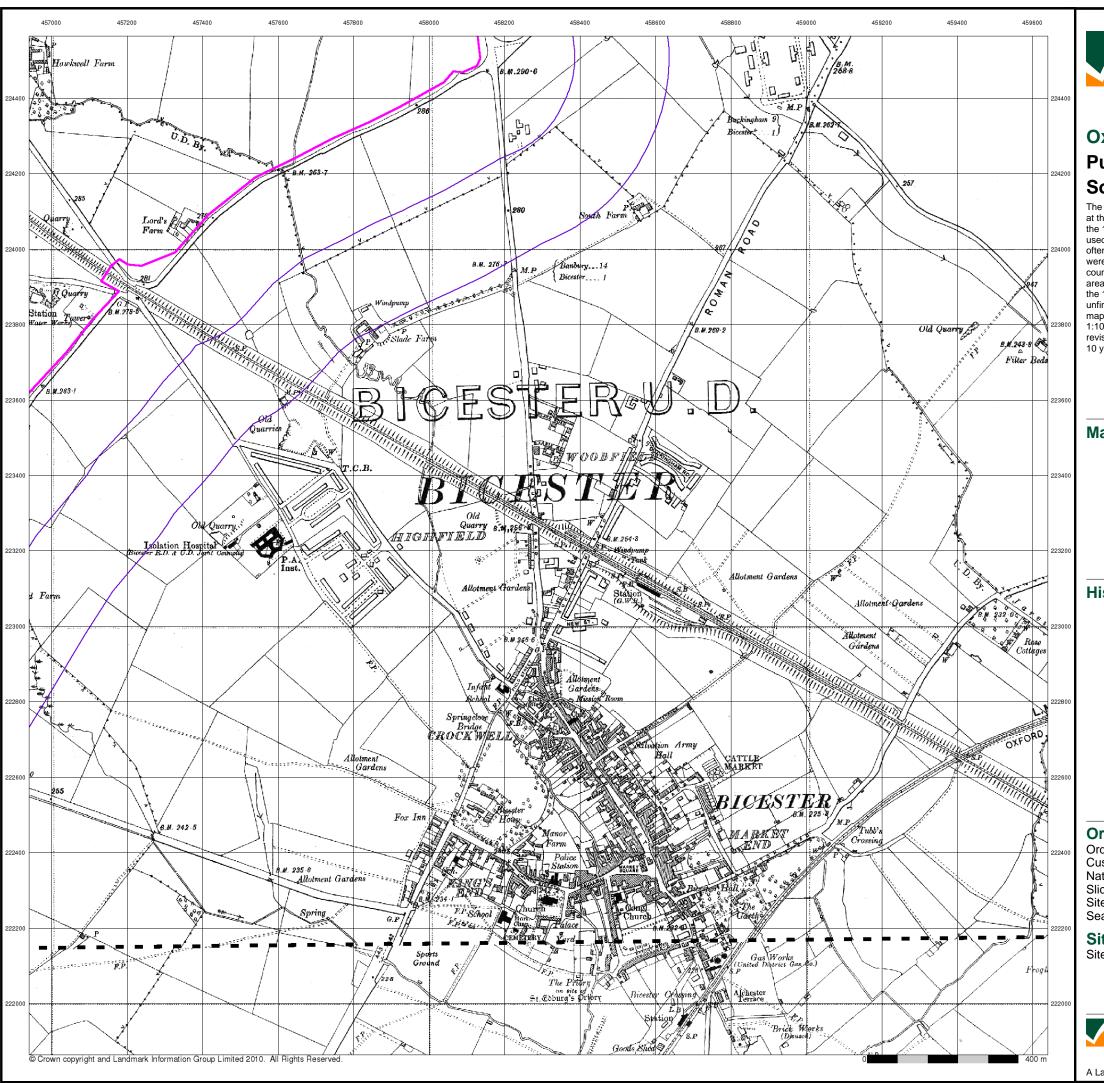
Site Details

Site at, Bicester, Oxfordshire



0844 844 9952 Fax: 0844 844 9951

A Landmark Information Group Service v40.0 14-Jun-2010 Page 4 of 15

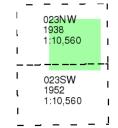




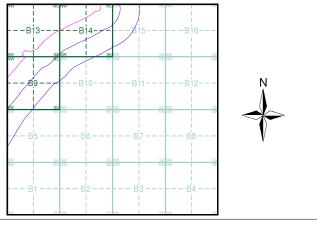
Published 1938 - 1952 Source map scale - 1:10,560

The historical maps shown were reproduced from maps predominantly held at the scale adopted for England, Wales and Scotland in the 1840's. In 1854 the 1:2,500 scale was adopted for mapping urban areas; these maps were used to update the 1:10,560 maps. The published date given therefore is often some years later than the surveyed date. Before 1938, all OS maps were based on the Cassini Projection, with independent surveys of a single county or group of counties, giving rise to significant inaccuracies in outlying areas. In the late 1940's, a Provisional Edition was produced, which updated the 1:10,560 mapping from a number of sources. The maps appear unfinished - with all military camps and other strategic sites removed. These maps were initially overprinted with the National Grid. In 1970, the first 1:10,000 maps were produced using the Transverse Mercator Projection. The revision process continued until recently, with new editions appearing every 10 years or so for urban areas.

Map Name(s) and Date(s)



Historical Map - Slice B



Order Details

Order Number: 31544761_1_1 Customer Ref: UA001881 National Grid Reference: 457570, 224010 Slice:

Site Area (Ha): 395.55 Search Buffer (m): 500

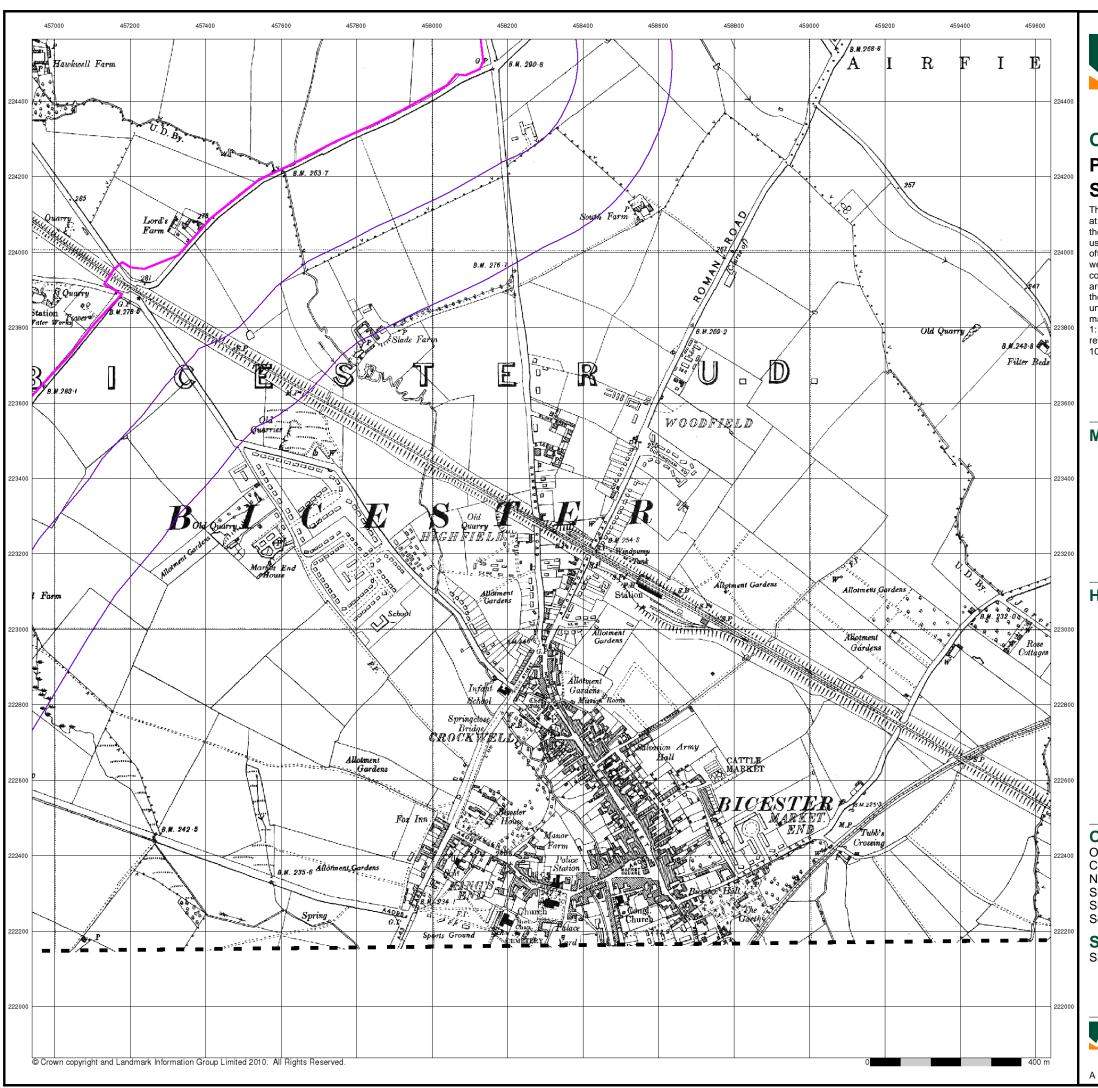
Site Details

Site at, Bicester, Oxfordshire



0844 844 9952 Fax: 0844 844 9951

A Landmark Information Group Service v40.0 14-Jun-2010 Page 5 of 15



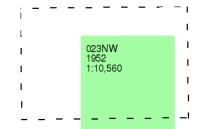


Published 1952

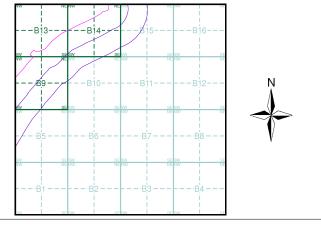
Source map scale - 1:10,560

The historical maps shown were reproduced from maps predominantly held at the scale adopted for England, Wales and Scotland in the 1840's. In 1854 the 1:2,500 scale was adopted for mapping urban areas; these maps were used to update the 1:10,560 maps. The published date given therefore is often some years later than the surveyed date. Before 1938, all OS maps were based on the Cassini Projection, with independent surveys of a single county or group of counties, giving rise to significant inaccuracies in outlying areas. In the late 1940's, a Provisional Edition was produced, which updated the 1:10,560 mapping from a number of sources. The maps appear unfinished - with all military camps and other strategic sites removed. These maps were initially overprinted with the National Grid. In 1970, the first 1:10,000 maps were produced using the Transverse Mercator Projection. The revision process continued until recently, with new editions appearing every 10 years or so for urban areas.

Map Name(s) and Date(s)



Historical Map - Slice B



Order Details

Order Number: 31544761_1_1 Customer Ref: UA001881 National Grid Reference: 457570, 224010 Slice:

Site Area (Ha): 395.55 Search Buffer (m): 500

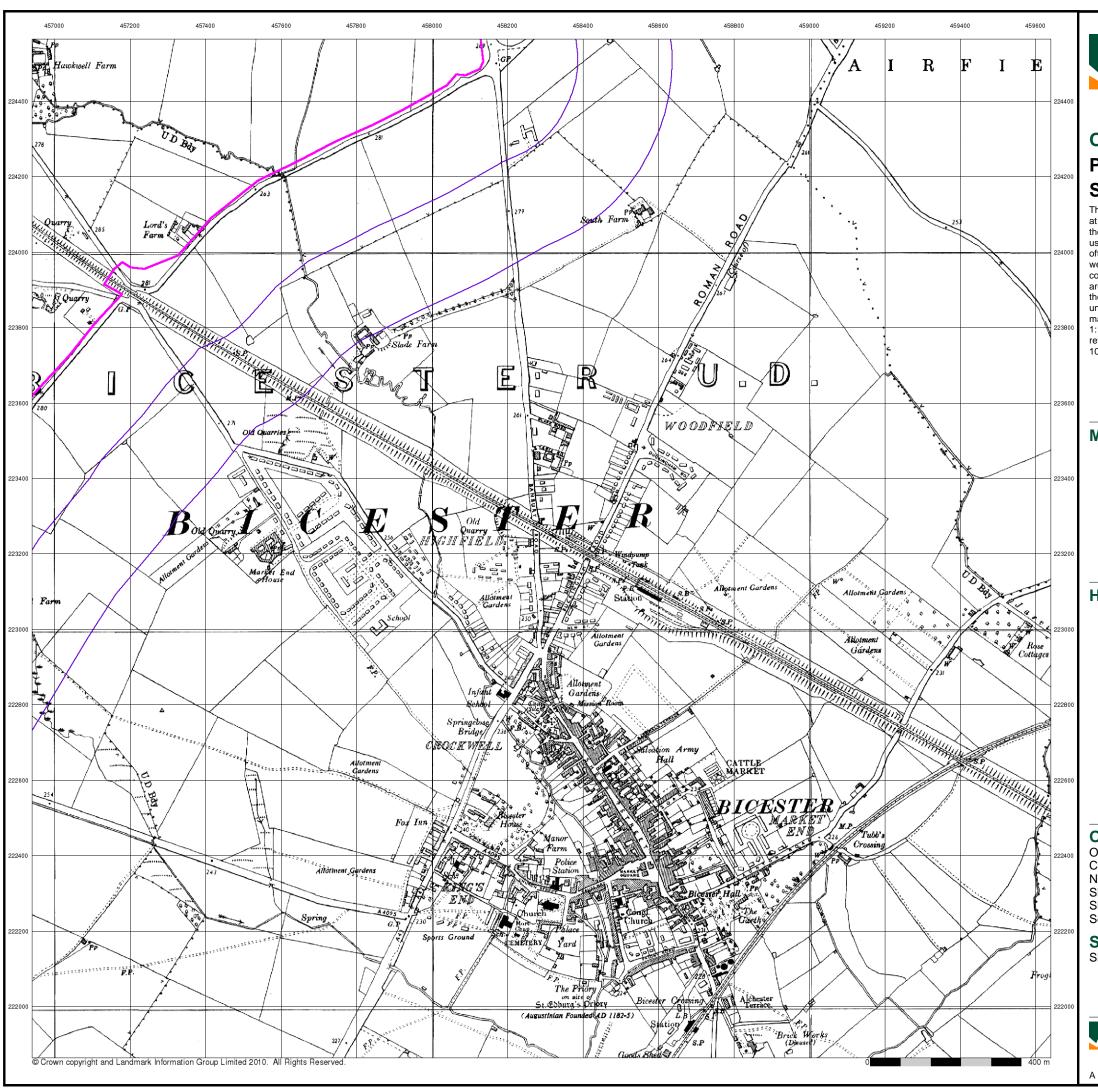
Site Details

Site at, Bicester, Oxfordshire



0844 844 9952 Fax: 0844 844 9951

A Landmark Information Group Service v40.0 14-Jun-2010 Page 7 of 15






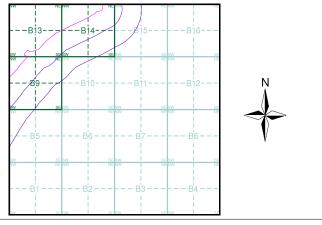
Ordnance Survey Plan Published 1955 Source map scale - 1:10,000

The historical maps shown were reproduced from maps predominantly held at the scale adopted for England, Wales and Scotland in the 1840's. In 1854 the 1:2,500 scale was adopted for mapping urban areas; these maps were used to update the 1:10,560 maps. The published date given therefore is often some years later than the surveyed date. Before 1938, all OS maps were based on the Cassini Projection, with independent surveys of a single county or group of counties, giving rise to significant inaccuracies in outlying areas. In the late 1940's, a Provisional Edition was produced, which updated the 1:10,560 mapping from a number of sources. The maps appear unfinished - with all military camps and other strategic sites removed. These maps were initially overprinted with the National Grid. In 1970, the first 1:10,000 maps were produced using the Transverse Mercator Projection. The revision process continued until recently, with new editions appearing every 10 years or so for urban areas.

Map Name(s) and Date(s)



Historical Map - Slice B



Order Details

Order Number: 31544761_1_1
Customer Ref: UA001881
National Grid Reference: 457570, 224010
Slice: B

Site Area (Ha): B 395.55

Search Buffer (m): 500

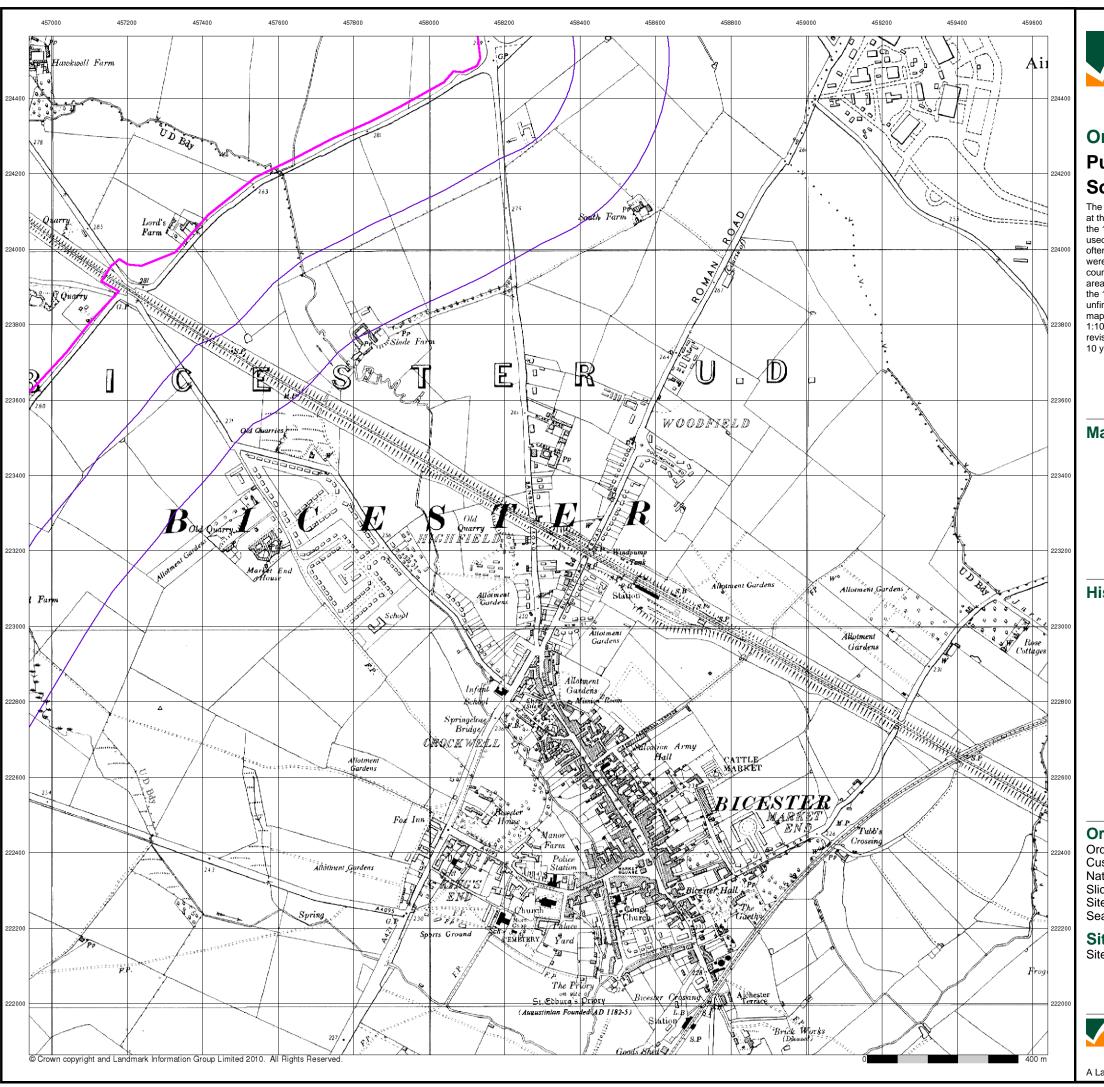
Site Details

Site at, Bicester, Oxfordshire



Tel: 0844 844 9952 Fax: 0844 844 9951 Web: www.envirocheck.

A Landmark Information Group Service v40.0 14-Jun-2010 Page 8 of 15






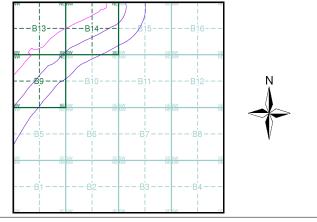
Ordnance Survey Plan Published 1966 Source map scale - 1:10,000

The historical maps shown were reproduced from maps predominantly held at the scale adopted for England, Wales and Scotland in the 1840's. In 1854 the 1:2,500 scale was adopted for mapping urban areas; these maps were used to update the 1:10,560 maps. The published date given therefore is often some years later than the surveyed date. Before 1938, all OS maps were based on the Cassini Projection, with independent surveys of a single county or group of counties, giving rise to significant inaccuracies in outlying areas. In the late 1940's, a Provisional Edition was produced, which updated the 1:10,560 mapping from a number of sources. The maps appear unfinished - with all military camps and other strategic sites removed. These maps were initially overprinted with the National Grid. In 1970, the first 1:10,000 maps were produced using the Transverse Mercator Projection. The revision process continued until recently, with new editions appearing every 10 years or so for urban areas.

Map Name(s) and Date(s)



Historical Map - Slice B



Order Details

Order Number: 31544761_1_1 Customer Ref: UA001881 National Grid Reference: 457570, 224010 Slice:

Site Area (Ha): 395.55 Search Buffer (m): 500

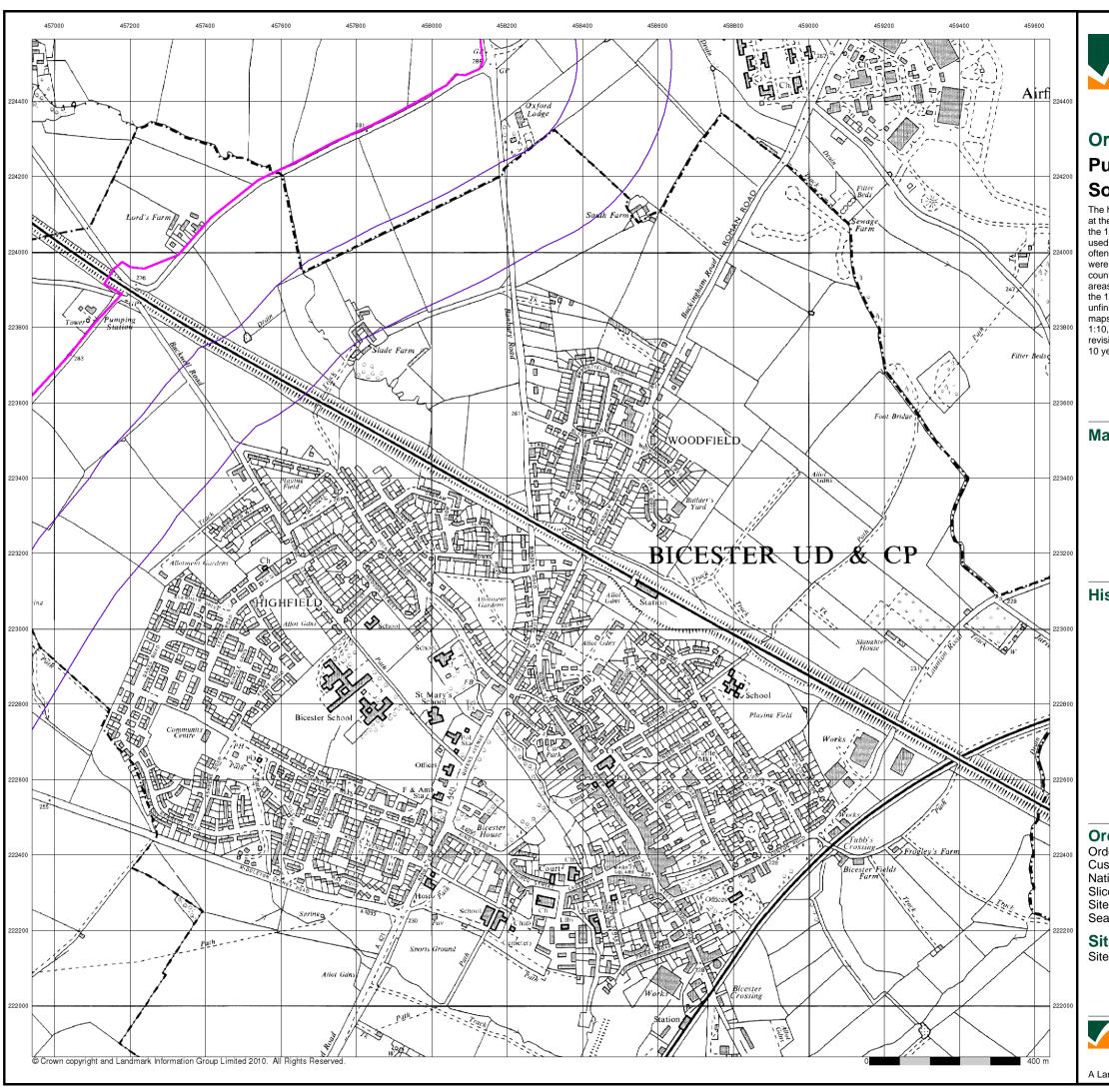
Site Details

Site at, Bicester, Oxfordshire



Tel: Fax: 0844 844 9952 0844 844 9951

A Landmark Information Group Service v40.0 14-Jun-2010 Page 9 of 15






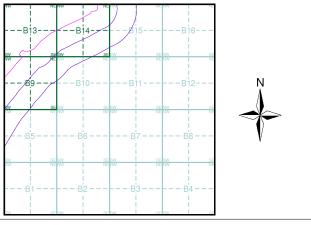
Ordnance Survey Plan Published 1970 Source map scale - 1:10,000

The historical maps shown were reproduced from maps predominantly held at the scale adopted for England, Wales and Scotland in the 1840's. In 1854 the 1:2,500 scale was adopted for mapping urban areas; these maps were used to update the 1:10,560 maps. The published date given therefore is often some years later than the surveyed date. Before 1938, all OS maps were based on the Cassini Projection, with independent surveys of a single county or group of counties, giving rise to significant inaccuracies in outlying areas. In the late 1940's, a Provisional Edition was produced, which updated the 1:10,560 mapping from a number of sources. The maps appear unfinished - with all military camps and other strategic sites removed. These maps were initially overprinted with the National Grid. In 1970, the first 1:10,000 maps were produced using the Transverse Mercator Projection. The revision process continued until recently, with new editions appearing every 10 years or so for urban areas.

Map Name(s) and Date(s)



Historical Map - Slice B



Order Details

Order Number: 31544761_1_1 Customer Ref: UA001881 National Grid Reference: 457570, 224010 Slice:

Site Area (Ha): 395.55 Search Buffer (m):

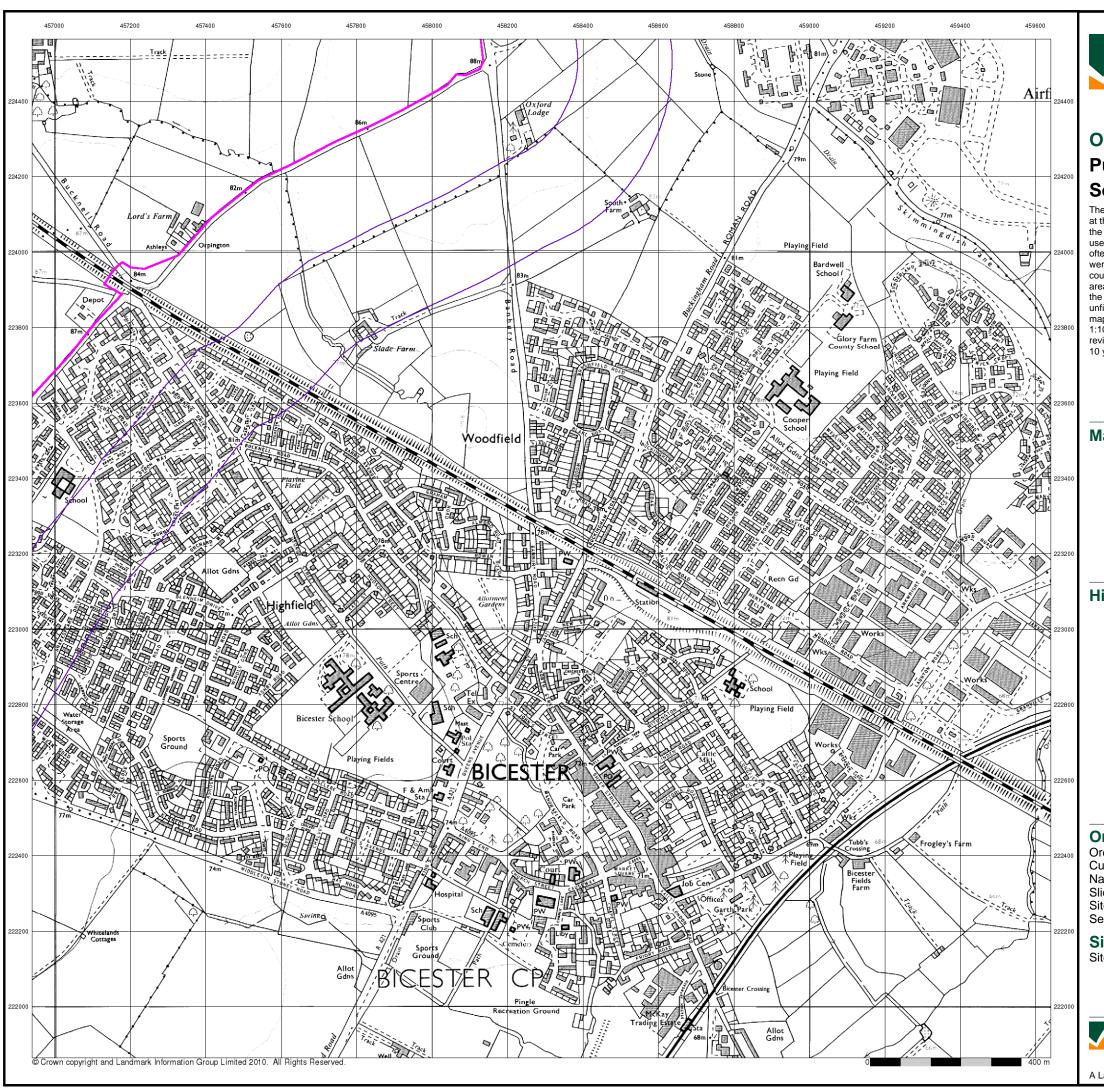
Site Details

Site at, Bicester, Oxfordshire



0844 844 9952 0844 844 9951

A Landmark Information Group Service v40.0 14-Jun-2010 Page 10 of 15






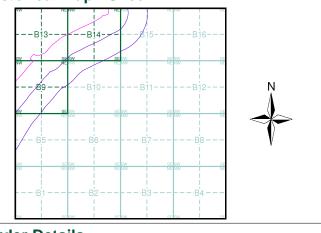
Ordnance Survey Plan Published 1988 Source map scale - 1:10,000

The historical maps shown were reproduced from maps predominantly held at the scale adopted for England, Wales and Scotland in the 1840's. In 1854 the 1:2,500 scale was adopted for mapping urban areas; these maps were used to update the 1:10,560 maps. The published date given therefore is often some years later than the surveyed date. Before 1938, all OS maps were based on the Cassini Projection, with independent surveys of a single county or group of counties, giving rise to significant inaccuracies in outlying areas. In the late 1940's, a Provisional Edition was produced, which updated the 1:10,560 mapping from a number of sources. The maps appear unfinished - with all military camps and other strategic sites removed. These maps were initially overprinted with the National Grid. In 1970, the first 1:10,000 maps were produced using the Transverse Mercator Projection. The revision process continued until recently, with new editions appearing every 10 years or so for urban areas.

Map Name(s) and Date(s)



Historical Map - Slice B



Order Details

Order Number: 31544761_1_1 Customer Ref: UA001881 National Grid Reference: 457570, 224010 Slice:

Site Area (Ha): Search Buffer (m): 395.55

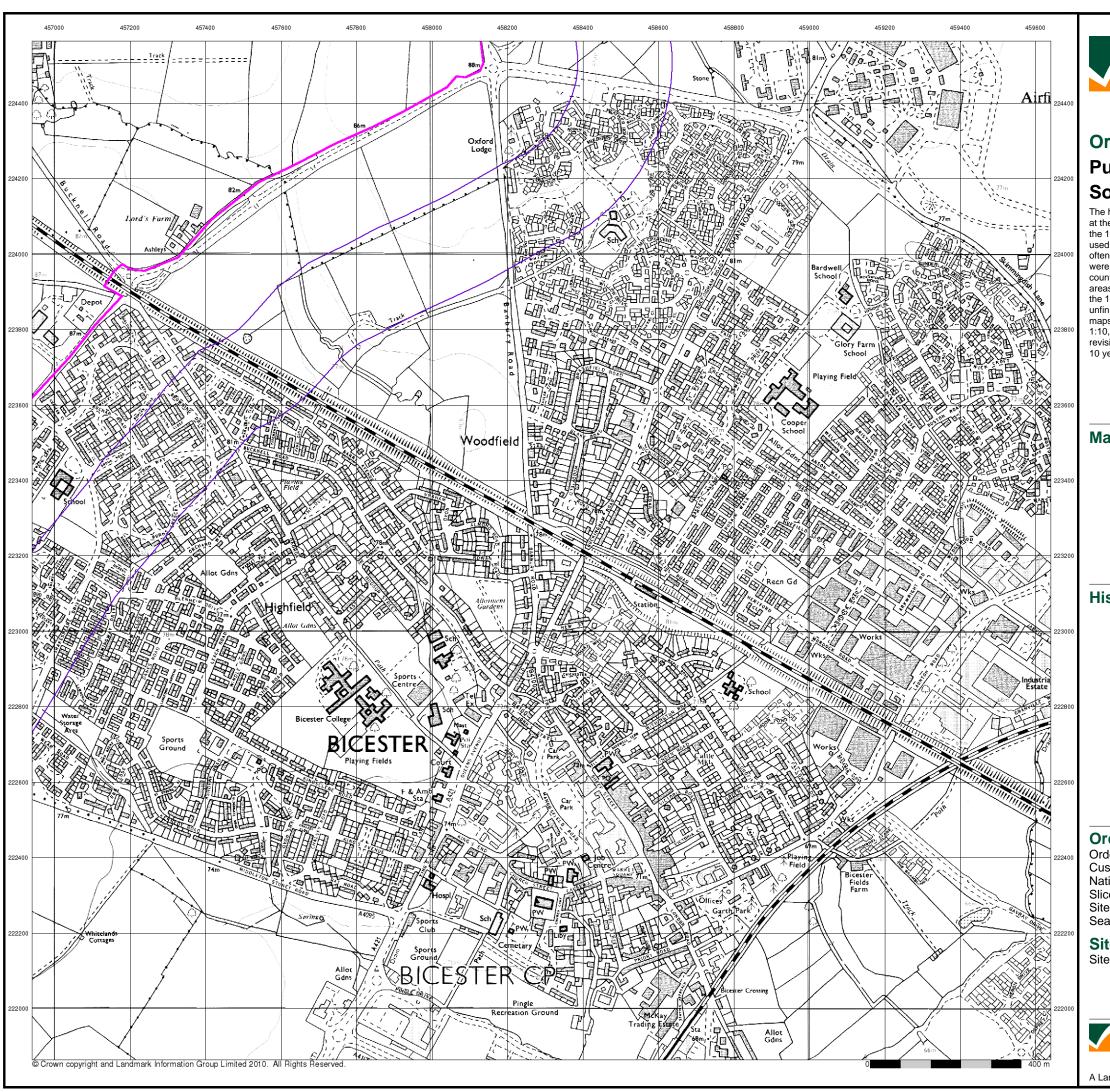
Site Details

Site at, Bicester, Oxfordshire



0844 844 9952 0844 844 9951

A Landmark Information Group Service v40.0 14-Jun-2010 Page 11 of 15






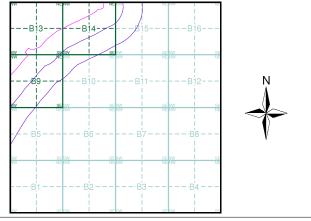
Ordnance Survey Plan Published 1996 Source map scale - 1:10,000

The historical maps shown were reproduced from maps predominantly held at the scale adopted for England, Wales and Scotland in the 1840's. In 1854 the 1:2,500 scale was adopted for mapping urban areas; these maps were used to update the 1:10,560 maps. The published date given therefore is often some years later than the surveyed date. Before 1938, all OS maps were based on the Cassini Projection, with independent surveys of a single county or group of counties, giving rise to significant inaccuracies in outlying areas. In the late 1940's, a Provisional Edition was produced, which updated the 1:10,560 mapping from a number of sources. The maps appear unfinished - with all military camps and other strategic sites removed. These maps were initially overprinted with the National Grid. In 1970, the first 1:10,000 maps were produced using the Transverse Mercator Projection. The revision process continued until recently, with new editions appearing every 10 years or so for urban areas.

Map Name(s) and Date(s)



Historical Map - Slice B



Order Details

Order Number: 31544761_1_1 Customer Ref: UA001881 National Grid Reference: 457570, 224010 Slice:

Site Area (Ha): Search Buffer (m): 395.55

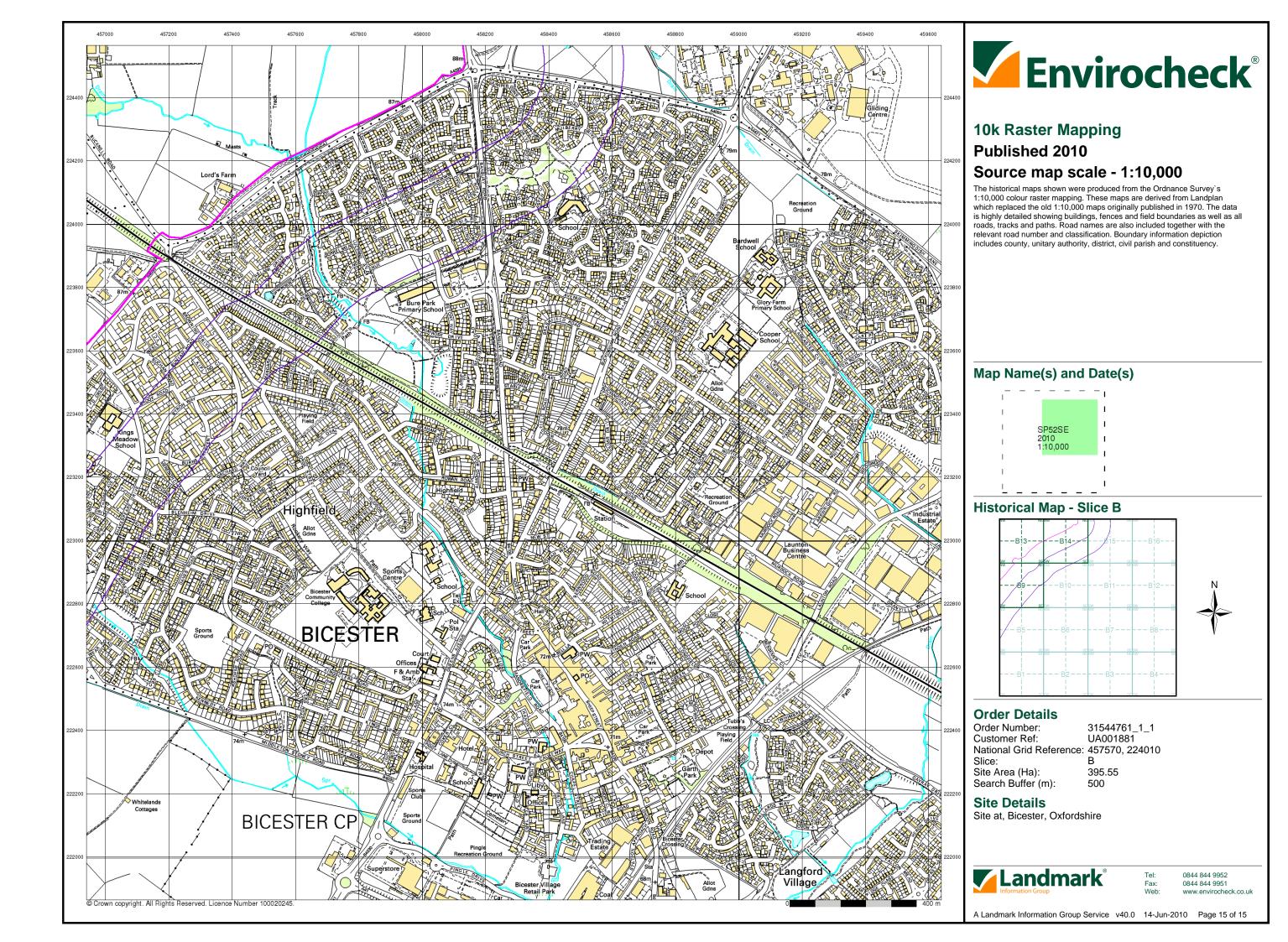
Site Details

Site at, Bicester, Oxfordshire



0844 844 9952 0844 844 9951

A Landmark Information Group Service v40.0 14-Jun-2010 Page 12 of 15



Historical Mapping Legends

Ordnance Survey County Series 1:10,560 Gravel Pit Other Orchard Mixed Wood Deciduous Brushwood Furze Rough Pasture Arrow denotes Trigonometrical flow of water Station Site of Antiquities Bench Mark Pump, Guide Post, Well, Spring, Signal Post **Boundary Post** ·285 Surface Level Sketched Instrumental Contour Contour Fenced Main Roads Minor Roads Un-Fenced Raised Road Sunken Road Railway over Road over Railway Ri∨er Railway over Level Crossing Road Road over Road over Road over County Boundary (Geographical) County & Civil Parish Boundary Administrative County & Civil Parish Boundary County Borough Boundary (England) Co. Boro. Bdy.

County Burgh Boundary (Scotland)

Rural District Boundary

····· Civil Parish Boundary

RD. Bdy.

Ordnance Survey Plan 1:10,000

E CHUMA Chuma	∽ Chalk Pit, Clay P ∽ or Quarry	it	Gravel Pit
	Sand Pit		、 Disused Pit ✓ or Quarry
(.0	Refuse or Slag Heap		Lake, Loch or Pond
	Dunes		Boulders
*	Coniferous Trees	$\varphi \varphi \varphi$	Non-Coniferous Trees
φ φ	Orchard Ωn_	Scrub	∖Υ _n , Coppice
ជ ជ	Bracken	· Heath '	、 , , , , Rough Grassland
<u> عا،د</u> د	- Marsh ····V//	, Reeds	→ <u>ა</u> Saltings
	Dir Building	ection of Flow of	Water Shingle
	Glasshouse	*//	Sand
	Sloping Masonry	Pylon	ElectricityTransmissionLine
		well Foot ssing Bridge	Multiple Track ⊨ Standard Gauge Single Track
			→ Narrow Gauge
	Geographical C	County	
	— — Administrative or County of C	County, County I ity	Borough
	Municipal Boro Burgh or Distri	ough, Urban or Ru ct Council	ural District,
		h or County Con not coincident with	
	Civil Parish Shown alternately	/ when coincidence	of boundaries occurs
BP, BS Ch CH F E Sta FB Fn	Boundary Post or Stone Church Club House Fire Engine Station Foot Bridge Fountain	PO PC PH SB	Police Station Post Office Public Convenience Public House Signal Box Spring
GP MB	Guide Post		Telephone Call Box

Mile Post

TCP

Telephone Call Post

1:10,000 Raster Mapping

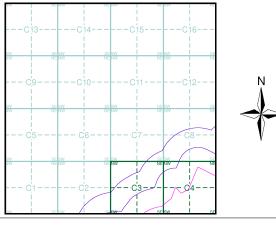
	Gravel Pit		Refuse tip or slag heap
	Rock	3 3 3	Rock (scattered)
	Boulders	0 0	Boulders (scattered)
	Shingle	Mud	Mud
Sand	Sand		Sand Pit
*********	Slopes		Top of cliff
	General detail		Underground detail
	Overhead detail		Narrow gauge railway
	Multi-track railway		Single track railway
•	County boundary (England only) District, Unitary,	• • • • •	Ci∨il, parish or community boundary
	Metropolitan, London Borough boundary		Constituency boundary
۵ ^۵	Area of wooded vegetation	۵۵ م	Non-coniferous trees
^			
<i>۵</i>	Non-coniferous trees (scattered)	**	Coniferous trees
		** Q	
۵ *	trees (scattered) Coniferous	**	trees Positioned
\$ \$ \$	trees (scattered) Coniferous trees (scattered)	Ö **	trees Positioned tree Coppice
\$ \$ \$ \$ \$ \$ \$ \$ \$ \$ \$ \$ \$ \$ \$ \$ \$ \$ \$	trees (scattered) Coniferous trees (scattered) Orchard Rough	₩ ₩ ₩	trees Positioned tree Coppice or Osiers
\$ \$ \$ \$ \$ \$ \$ \$ \$ \$ \$ \$ \$ \$ \$ \$ \$ \$ \$	trees (scattered) Coniferous trees (scattered) Orchard Rough Grassland	A MILLING WALLEN	trees Positioned tree Coppice or Osiers Heath Marsh, Salt
\$ \$ \$ \$ \$ \$ \$ \$ \$ \$ \$ \$ \$ \$ \$ \$ \$ \$ \$	trees (scattered) Coniferous trees (scattered) Orchard Rough Grassland Scrub	A MILLING WALLEN	trees Positioned tree Coppice or Osiers Heath Marsh, Salt Marsh or Reeds
\$ \$ \$ \$ \$ \$ \$ \$ \$ \$ \$ \$ \$ \$ \$ \$ \$ \$ \$	trees (scattered) Coniferous trees (scattered) Orchard Rough Grassland Scrub Water feature Mean high	\$ \$\\\\\\\\\\\\\\\\\\\\\\\\\\\\\\\\\\\	trees Positioned tree Coppice or Osiers Heath Marsh, Salt Marsh or Reeds Flow arrows Mean low
\$ \$ \$ \$ \$ \$ \$ \$ \$ \$ \$ \$ \$ \$ \$ \$ \$ \$ \$	trees (scattered) Coniferous trees (scattered) Orchard Rough Grassland Scrub Water feature Mean high water (springs) Telephone line	\$ \$\\\\\\\\\\\\\\\\\\\\\\\\\\\\\\\\\\\	trees Positioned tree Coppice or Osiers Heath Marsh, Salt Marsh or Reeds Flow arrows Mean low water (springs) Electricity transmission line
\$ \$ \$ \$ \$ \$ \$ \$ \$ \$ \$ \$ \$ \$ \$ \$ \$ \$ \$	trees (scattered) Coniferous trees (scattered) Orchard Rough Grassland Scrub Water feature Mean high water (springs) Telephone line (where shown) Bench mark	∴ ∴ ∴ ∴ ∴ ∴ ∴ ∴ ∴ ∴ ∴ ∴ ∴ ∴ ∴ ∴ ∴ ∴ ∴	trees Positioned tree Coppice or Osiers Heath Marsh, Salt Marsh or Reeds Flow arrows Mean low water (springs) Electricity transmission line (with poles) Triangulation
\$ \$ \$ \$ \$ \$ \$ \$ \$ \$ \$ \$ \$ \$ \$ \$ \$ \$ \$	trees (scattered) Coniferous trees (scattered) Orchard Rough Grassland Scrub Water feature Mean high water (springs) Telephone line (where shown) Bench mark (where shown) Point feature (e.g. Guide Post	∴ ↑ ↑ ↑ ↑ ↑ ↑ ↑ ↑ ↑ ↑ ↑ ↑ ↑ ↑ ↑ ↑ ↑ ↑ ↑	trees Positioned tree Coppice or Osiers Heath Marsh, Salt Marsh or Reeds Flow arrows Mean low water (springs) Electricity transmission line (with poles) Triangulation station Pylon, flare stack



Historical Mapping & Photography included:

Mapping Type	Scale	Date	Pg
Oxfordshire	1:10,560	1884 - 1885	2
Oxfordshire	1:10,560	1900	3
Oxfordshire	1:10,560	1923	4
Oxfordshire	1:10,560	1923	5
Oxfordshire	1:10,560	1938 - 1952	6
Historical Aerial Photography	1:10,560	1947	7
Oxfordshire	1:10,560	1952	8
Ordnance Survey Plan	1:10,000	1955	9
Ordnance Survey Plan	1:10,000	1966	10
Ordnance Survey Plan	1:10,000	1970	11
Ordnance Survey Plan	1:10,000	1982 - 1988	12
Ordnance Survey Plan	1:10,000	1993 - 1996	13
10K Raster Mapping	1:10,000	1999	14
10K Raster Mapping	1:10,000	2006	15
10K Raster Mapping	1:10,000	2010	16

Historical Map - Slice C



Order Details

Order Number: 31544761_1_1 Customer Ref: UA001881 National Grid Reference: 456330, 224990 Slice:

Site Area (Ha): 395.55 Search Buffer (m): 500

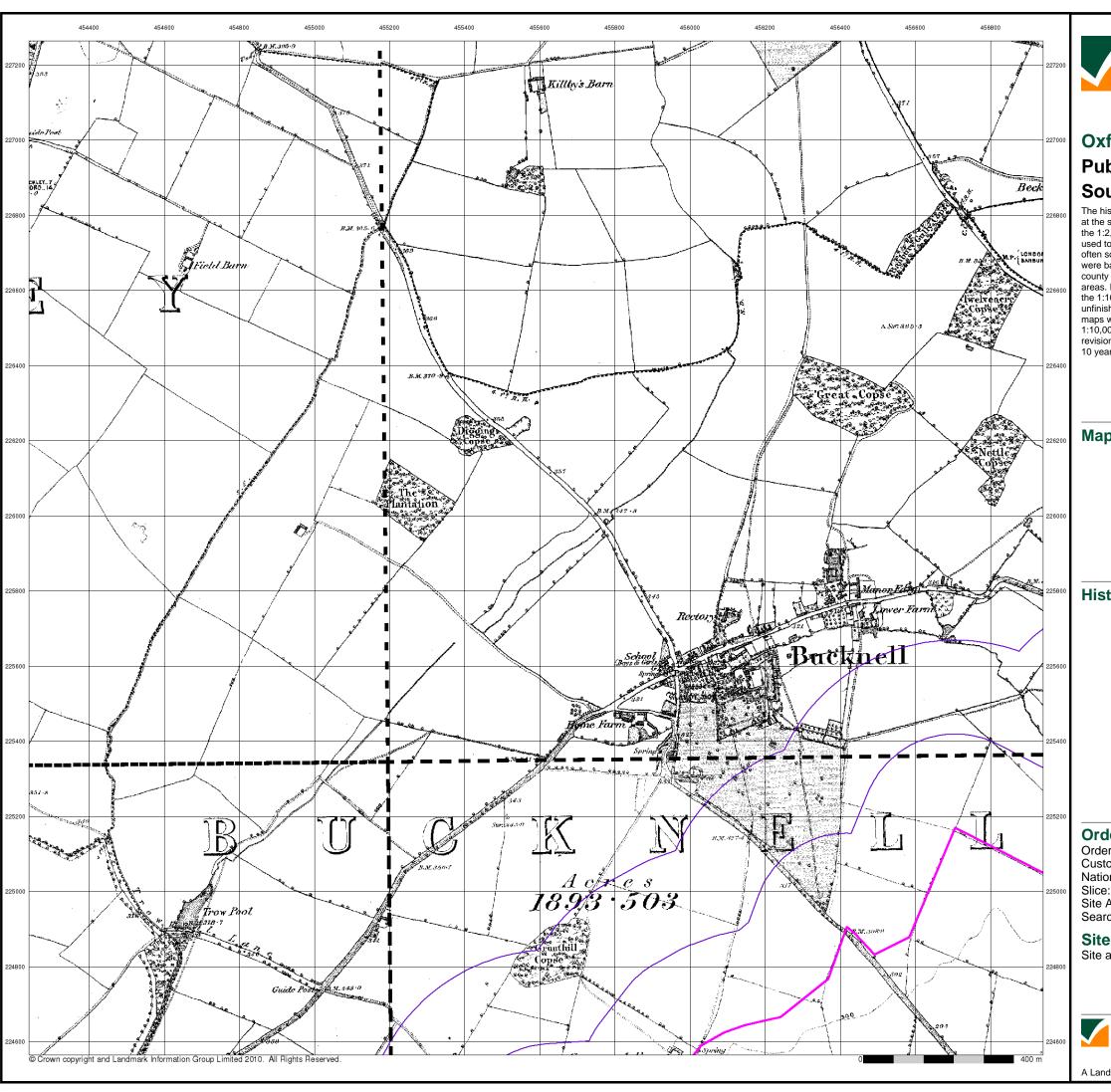
Site Details

Site at, Bicester, Oxfordshire



0844 844 9952 0844 844 9951 Fax:

A Landmark Information Group Service v40.0 14-Jun-2010 Page 1 of 16






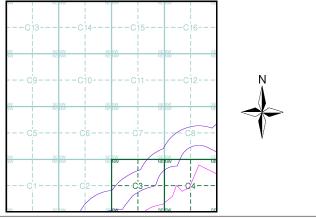
Published 1884 - 1885 Source map scale - 1:10,560

The historical maps shown were reproduced from maps predominantly held at the scale adopted for England, Wales and Scotland in the 1840's. In 1854 the 1:2,500 scale was adopted for mapping urban areas; these maps were used to update the 1:10,560 maps. The published date given therefore is often some years later than the surveyed date. Before 1938, all OS maps were based on the Cassini Projection, with independent surveys of a single county or group of counties, giving rise to significant inaccuracies in outlying areas. In the late 1940's, a Provisional Edition was produced, which updated the 1:10,560 mapping from a number of sources. The maps appear unfinished - with all military camps and other strategic sites removed. These maps were initially overprinted with the National Grid. In 1970, the first 1:10,000 maps were produced using the Transverse Mercator Projection. The revision process continued until recently, with new editions appearing every 10 years or so for urban areas.

Map Name(s) and Date(s)



Historical Map - Slice C



Order Details

Order Number: 31544761_1_1 Customer Ref: UA001881 National Grid Reference: 456330, 224990

395.55 Site Area (Ha): Search Buffer (m): 500

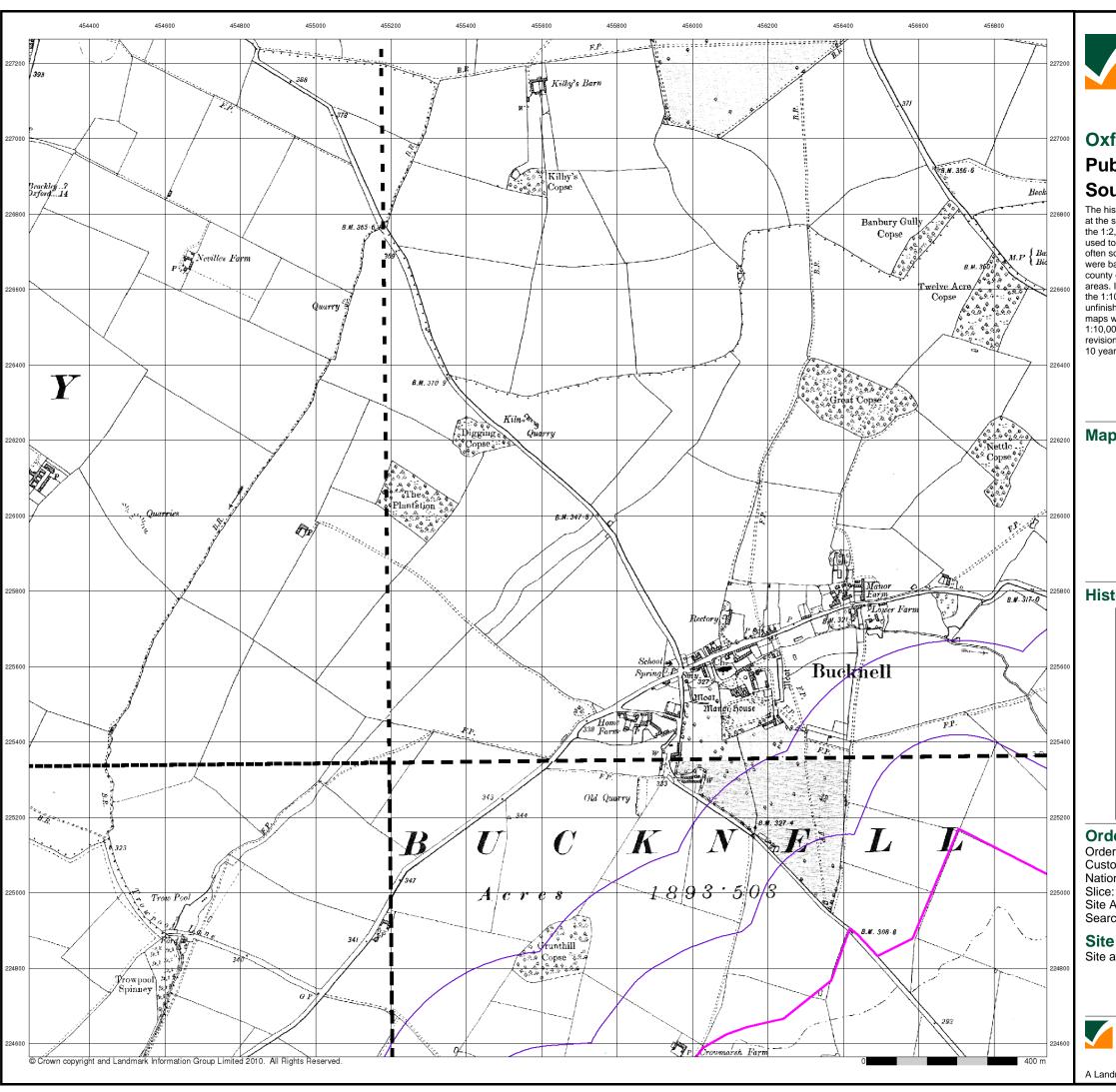
Site Details

Site at, Bicester, Oxfordshire



Tel: Fax: 0844 844 9952 0844 844 9951

A Landmark Information Group Service v40.0 14-Jun-2010 Page 2 of 16






Oxfordshire Published 1900

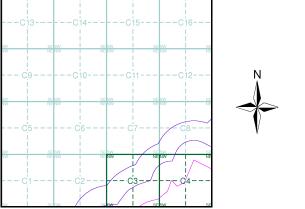
Source map scale - 1:10,560

The historical maps shown were reproduced from maps predominantly held at the scale adopted for England, Wales and Scotland in the 1840's. In 1854 the 1:2,500 scale was adopted for mapping urban areas; these maps were used to update the 1:10,560 maps. The published date given therefore is often some years later than the surveyed date. Before 1938, all OS maps were based on the Cassini Projection, with independent surveys of a single county or group of counties, giving rise to significant inaccuracies in outlying areas. In the late 1940's, a Provisional Edition was produced, which updated the 1:10,560 mapping from a number of sources. The maps appear unfinished - with all military camps and other strategic sites removed. These maps were initially overprinted with the National Grid. In 1970, the first 1:10,000 maps were produced using the Transverse Mercator Projection. The revision process continued until recently, with new editions appearing every 10 years or so for urban areas.

Map Name(s) and Date(s)



Historical Map - Slice C



Order Details

Order Number: 31544761_1_1 Customer Ref: UA001881 National Grid Reference: 456330, 224990 С

Site Area (Ha): 395.55 Search Buffer (m): 500

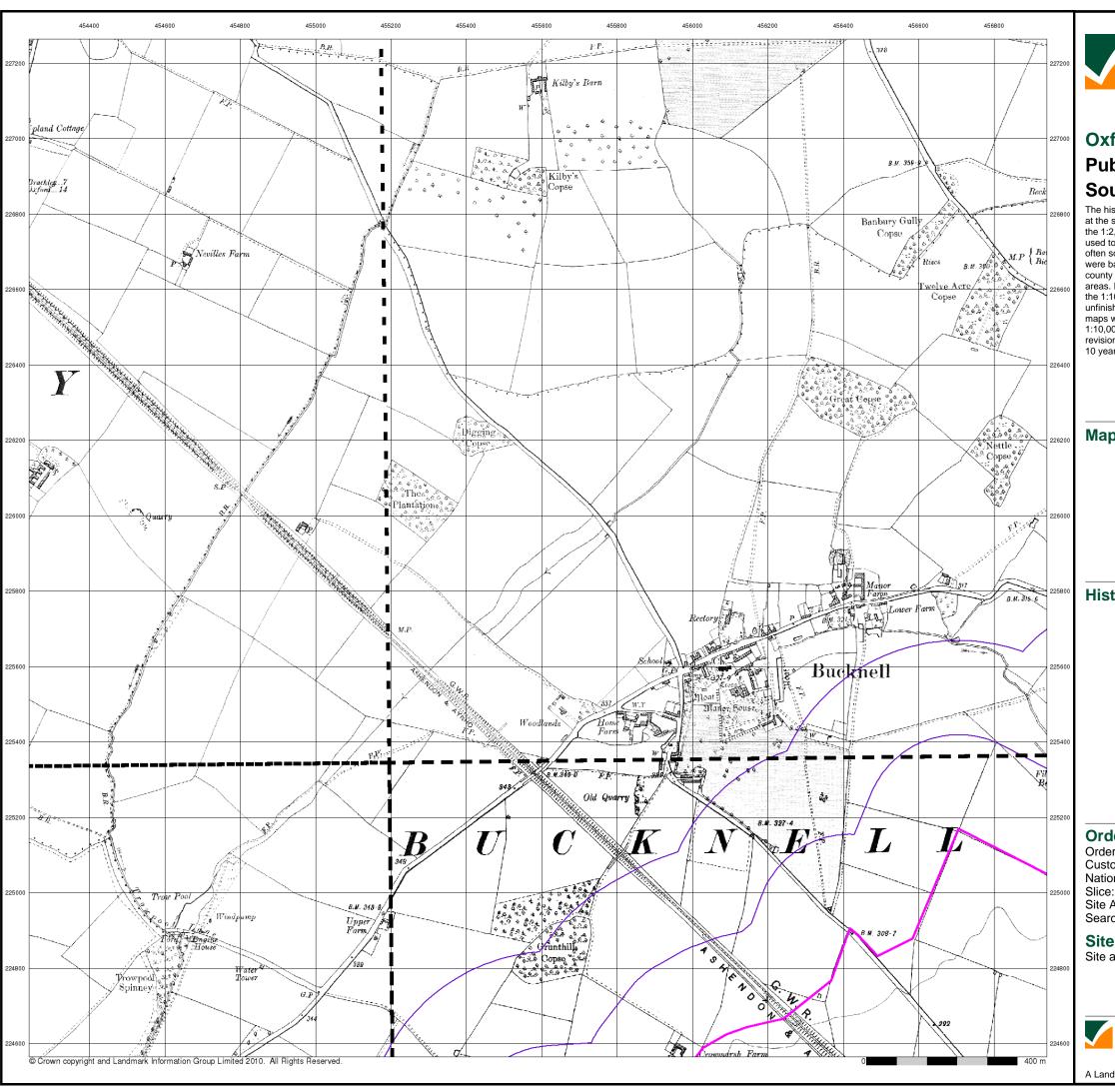
Site Details

Site at, Bicester, Oxfordshire



Tel: Fax: 0844 844 9952 0844 844 9951

A Landmark Information Group Service v40.0 14-Jun-2010 Page 3 of 16

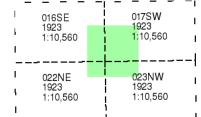




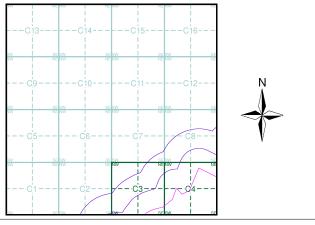
Oxfordshire Published 1923 Source map scale - 1:10,560

The historical maps shown were reproduced from maps predominantly held at the scale adopted for England, Wales and Scotland in the 1840's. In 1854 the 1:2,500 scale was adopted for mapping urban areas; these maps were used to update the 1:10,560 maps. The published date given therefore is often some years later than the surveyed date. Before 1938, all OS maps were based on the Cassini Projection, with independent surveys of a single county or group of counties, giving rise to significant inaccuracies in outlying areas. In the late 1940's, a Provisional Edition was produced, which updated the 1:10,560 mapping from a number of sources. The maps appear unfinished - with all military camps and other strategic sites removed. These maps were initially overprinted with the National Grid. In 1970, the first 1:10,000 maps were produced using the Transverse Mercator Projection. The revision process continued until recently, with new editions appearing every 10 years or so for urban areas.

Map Name(s) and Date(s)



Historical Map - Slice C



Order Details

Order Number: 31544761_1_1 Customer Ref: UA001881 National Grid Reference: 456330, 224990 С

Site Area (Ha):

395.55 Search Buffer (m): 500

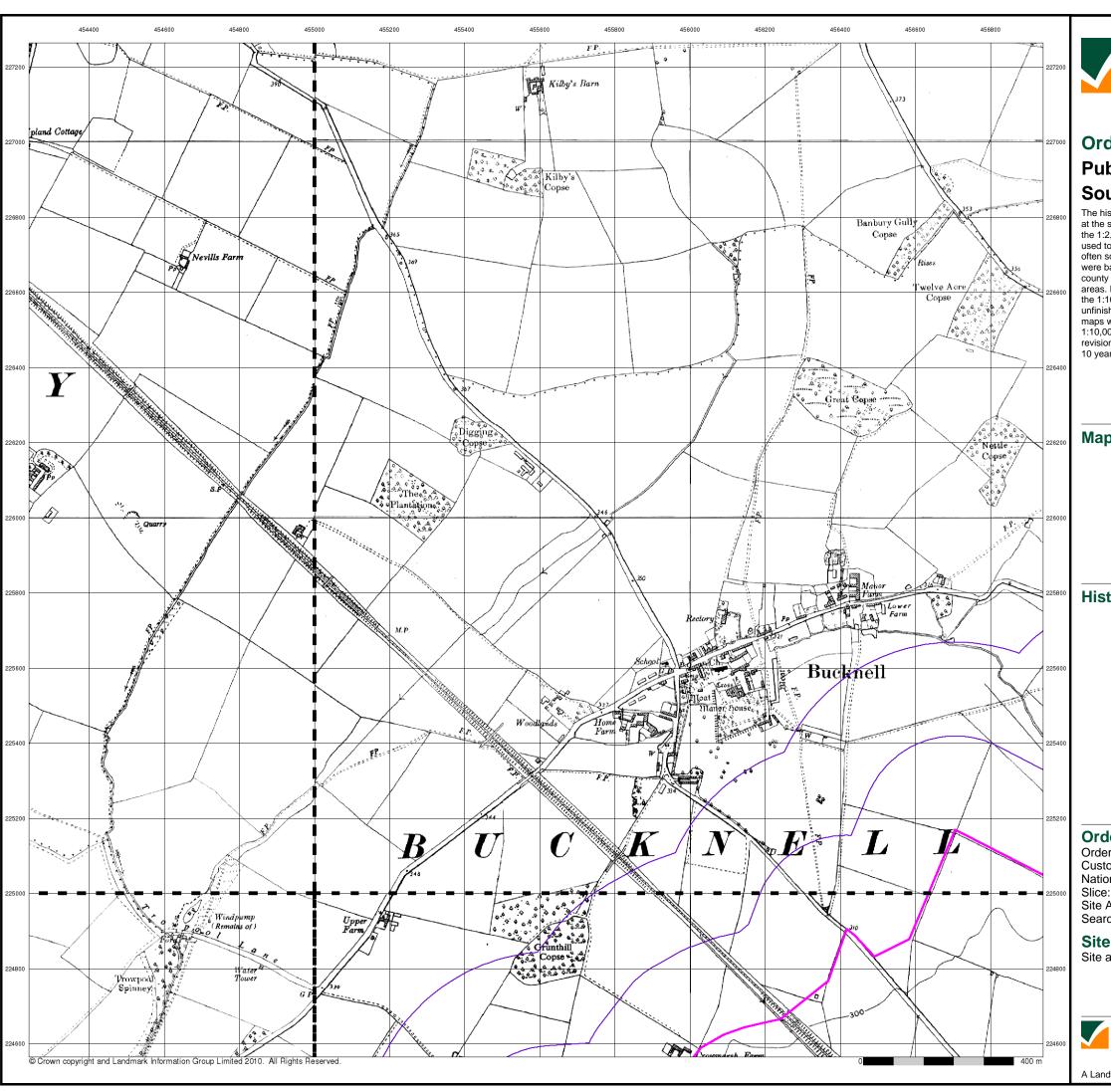
Site Details

Site at, Bicester, Oxfordshire



Tel: Fax: 0844 844 9952 0844 844 9951

A Landmark Information Group Service v40.0 14-Jun-2010 Page 4 of 16






Ordnance Survey Plan Published 1955 Source map scale - 1:10,000

The historical maps shown were reproduced from maps predominantly held at the scale adopted for England, Wales and Scotland in the 1840's. In 1854 the 1:2,500 scale was adopted for mapping urban areas; these maps were used to update the 1:10,560 maps. The published date given therefore is often some years later than the surveyed date. Before 1938, all OS maps were based on the Cassini Projection, with independent surveys of a single county or group of counties, giving rise to significant inaccuracies in outlying areas. In the late 1940's, a Provisional Edition was produced, which updated the 1:10,560 mapping from a number of sources. The maps appear unfinished - with all military camps and other strategic sites removed. These maps were initially overprinted with the National Grid. In 1970, the first 1:10,000 maps were produced using the Transverse Mercator Projection. The revision process continued until recently, with new editions appearing every 10 years or so for urban areas.

Map Name(s) and Date(s)

_	_	_		_	_	_
I	SP52	2NW	I		52NE	ı
I	1955 1:10,	560	_	195	5 0,560	ı
I			1		,,,,,,	ı
_						
_	_	_	_		_	_
_ 	SP52	- SW	ī		— 52SE	_,
 	1955		 	195	5	_
 - - -			 	195		 - -

Historical Map - Slice C



Order Details

Order Number: 31544761_1_1 Customer Ref: UA001881 National Grid Reference: 456330, 224990

Site Area (Ha):

395.55 Search Buffer (m): 500

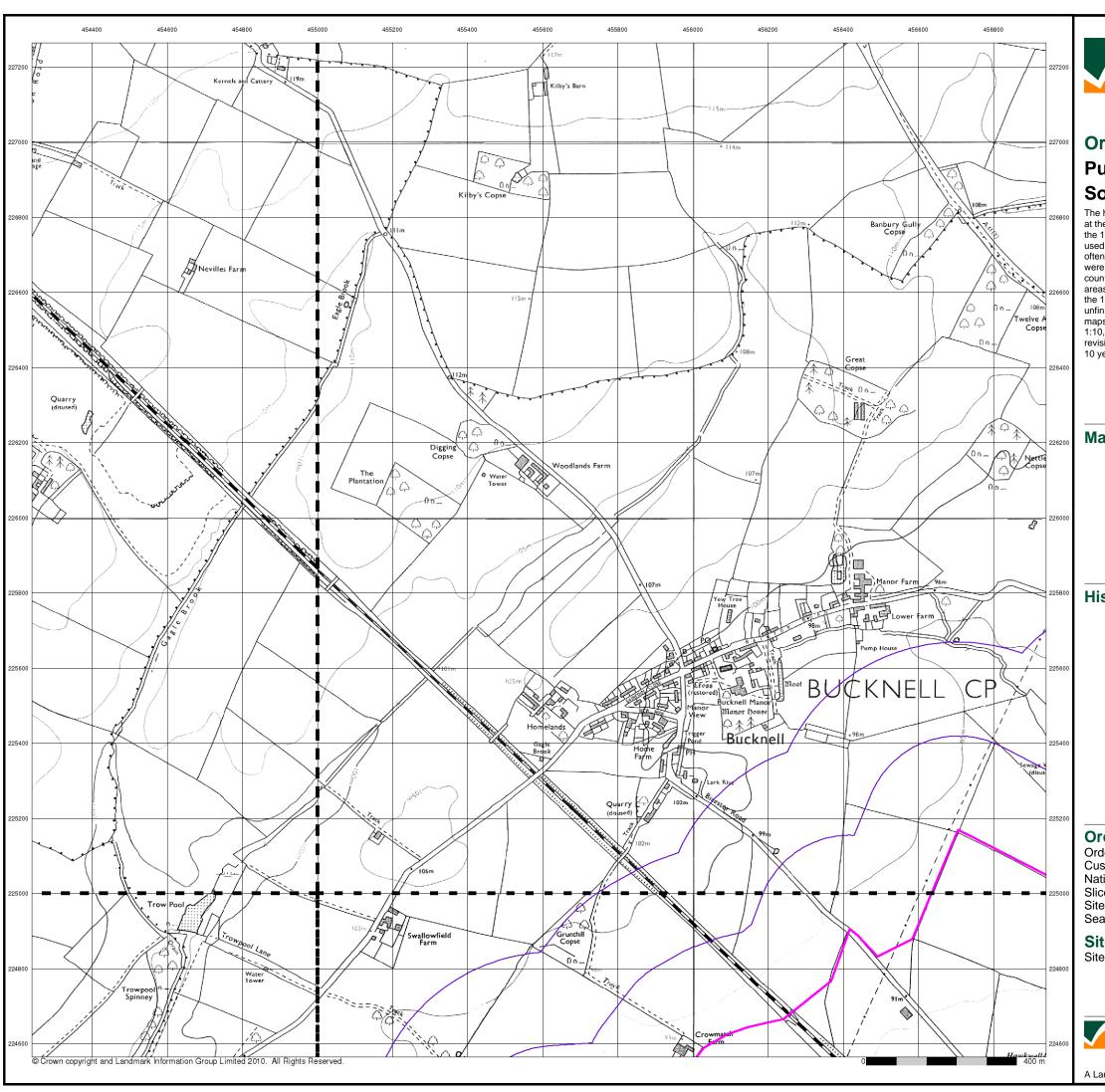
Site Details

Site at, Bicester, Oxfordshire



Tel: Fax: 0844 844 9952 0844 844 9951

A Landmark Information Group Service v40.0 14-Jun-2010 Page 9 of 16





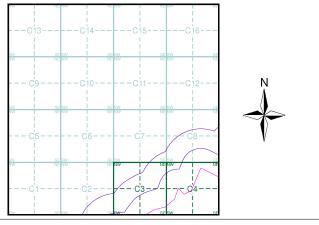
Ordnance Survey Plan Published 1982 - 1988 Source map scale - 1:10,000

The historical maps shown were reproduced from maps predominantly held at the scale adopted for England, Wales and Scotland in the 1840's. In 1854 the 1:2,500 scale was adopted for mapping urban areas; these maps were used to update the 1:10,560 maps. The published date given therefore is often some years later than the surveyed date. Before 1938, all OS maps were based on the Cassini Projection, with independent surveys of a single county or group of counties, giving rise to significant inaccuracies in outlying areas. In the late 1940's, a Provisional Edition was produced, which updated the 1:10,560 mapping from a number of sources. The maps appear unfinished - with all military camps and other strategic sites removed. These maps were initially overprinted with the National Grid. In 1970, the first 1:10,000 maps were produced using the Transverse Mercator Projection. The revision process continued until recently, with new editions appearing every 10 years or so for urban areas.

Map Name(s) and Date(s)

_	_	_		_	_	_
I	SP52		I		2NE	ı
I	1982 1:10,		_	1982	2	ı
I			-1			ı
_	_	_	_		_	_
 	SP52		-		_ 2SE	_,
 	1982		 	1988	3	_
 			 	1988		-

Historical Map - Slice C



Order Details

Order Number: 31544761_1_1 **Customer Ref:** UA001881 National Grid Reference: 456330, 224990

Slice:

Site Area (Ha): Search Buffer (m): 395.55 500

Site Details

Site at, Bicester, Oxfordshire



Tel: Fax: 0844 844 9952 0844 844 9951

A Landmark Information Group Service v40.0 14-Jun-2010 Page 12 of 16

