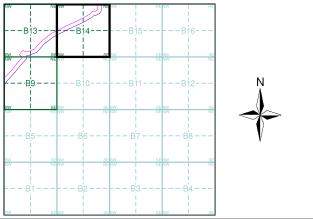


## 

### **Historical Mapping & Photography included:**

Mapping Type	Scale	Date	Pg
Oxfordshire	1:2,500	1881	2
Oxfordshire	1:2,500	1899	3
Oxfordshire	1:2,500	1922	4
Ordnance Survey Plan	1:2,500	1967 - 1968	5
Ordnance Survey Plan	1:2,500	1971 - 1976	6
Additional SIMs	1:2,500	1972 - 1991	7
Supply of Unpublished Survey Information	1:2,500	1973 - 1975	8
Ordnance Survey Plan	1:2,500	1977 - 1982	9
Additional SIMs	1:2,500	1978 - 1993	10
Additional SIMs	1:2,500	1981	11
Additional SIMs	1:2,500	1985	12
Additional SIMs	1:2,500	1990	13
Additional SIMs	1:2,500	1991	14
Large-Scale National Grid Data	1:2,500	1994	15
Large-Scale National Grid Data	1:2,500	1995	16
Large-Scale National Grid Data	1:2,500	1996 - 1997	17
Large-Scale National Grid Data	1:2,500	1996	18

#### **Historical Map - Segment B14**



#### **Order Details**

31544761\_1\_1 Order Number: UA001881 Customer Ref: National Grid Reference: 457570, 224010 Slice В 395.55 Site Area (Ha): Search Buffer (m): 50

#### Site Details

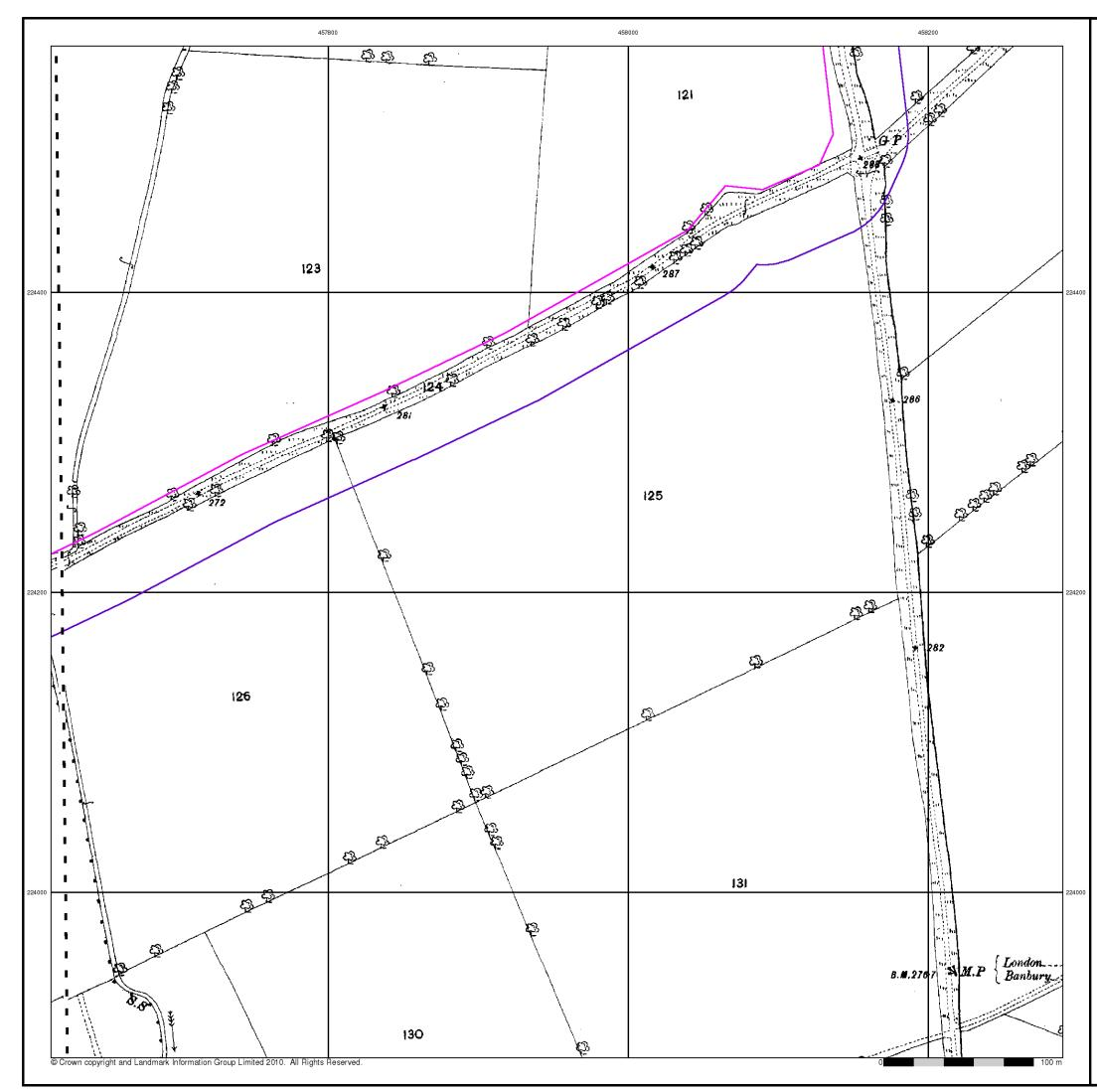
Site at, Bicester, Oxfordshire



Tel:

Fax:

Web



### Oxfordshire

## Published 1881

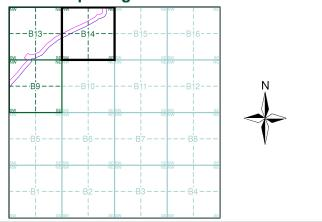
## Source map scale - 1:2,500

The historical maps shown were reproduced from maps predominantly held at the scale adopted for England, Wales and Scotland in the 1840's. In 1854 the 1:2,500 scale was adopted for mapping urban areas and by 1896 it covered the whole of what were considered to be the cultivated parts of Great Britain. The published date given below is often some years later than the surveyed date. Before 1938, all OS maps were based on the Cassini Projection, with independent surveys of a single county or group of counties, giving rise to significant inaccuracies in outlying areas.

## Map Name(s) and Date(s)

				1
I		1		I
I	023_01 1881	1	023_02 1881	1
I	1:2,500		1:2,500	
1				I
1				'

### Historical Map - Segment B14



#### **Order Details**

Order Number: 31544761\_1\_1 UA001881 Customer Ref: National Grid Reference: 457570, 224010 В Slice: Site Area (Ha): Search Buffer (m): 395.55 50

#### Site Details

Site at, Bicester, Oxfordshire

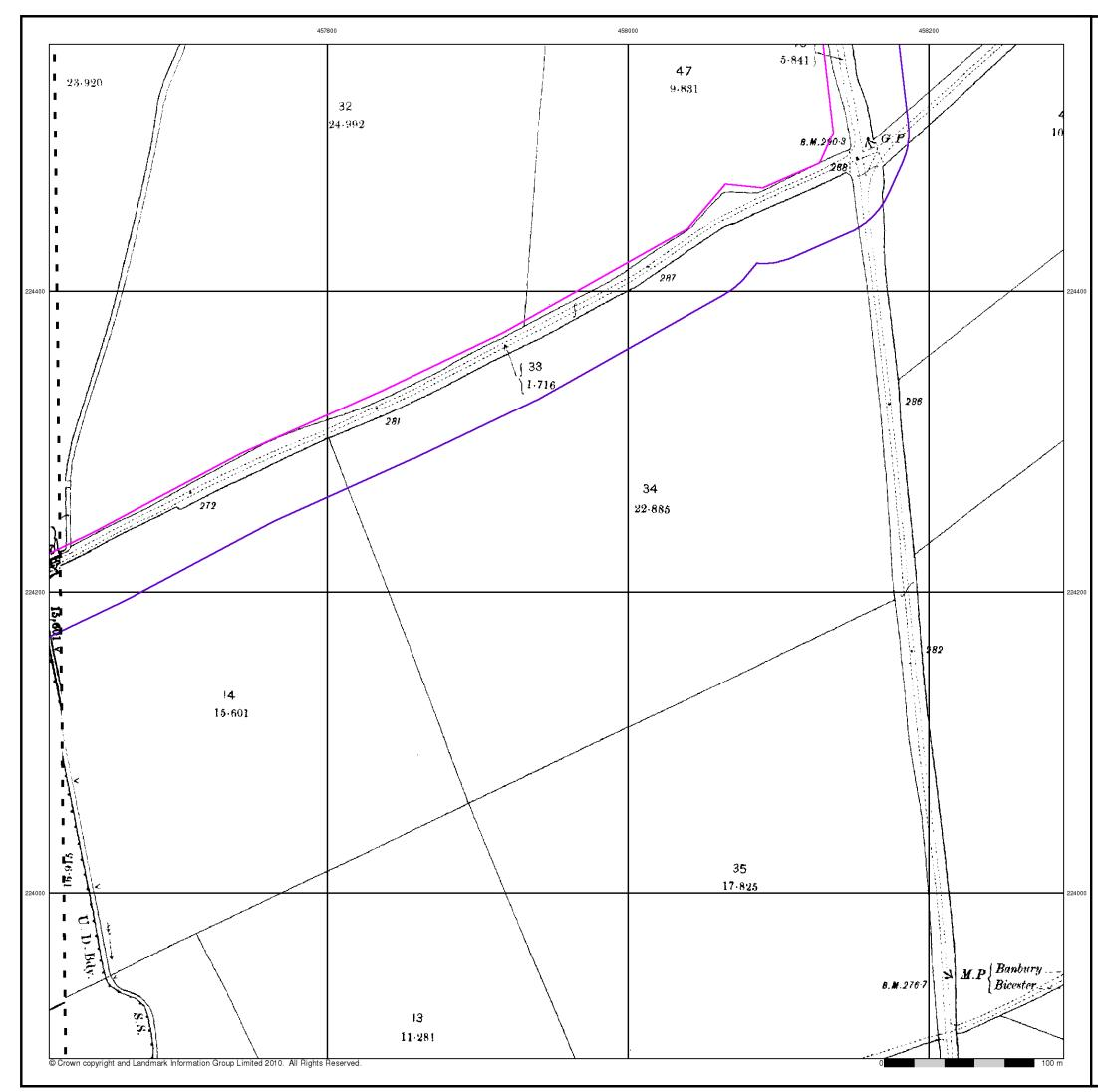


0844 844 9952

Tel: Fax:

Web:

0844 844 9951 www.envirocheck.co.uk



### Oxfordshire

## Published 1899

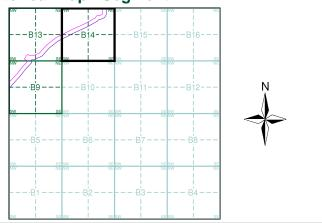
## Source map scale - 1:2,500

The historical maps shown were reproduced from maps predominantly held at the scale adopted for England, Wales and Scotland in the 1840's. In 1854 the 1:2,500 scale was adopted for mapping urban areas and by 1896 it covered the whole of what were considered to be the cultivated parts of Great Britain. The published date given below is often some years later than the surveyed date. Before 1938, all OS maps were based on the Cassini Projection, with independent surveys of a single county or group of counties, giving rise to significant inaccuracies in outlying areas.

## Map Name(s) and Date(s)

				1
I		1		I
I	023_01 1899		023_02 1899	1
I	1:2,500		1:2,500	
1				1
1				I
'				

### Historical Map - Segment B14



#### **Order Details**

 Order Number:
 31544761\_1\_1

 Customer Ref:
 UA001881

 National Grid Reference:
 457570, 224010

 Slice:
 B

 Site Area (Ha):
 395.55

 Search Buffer (m):
 50

#### Site Details

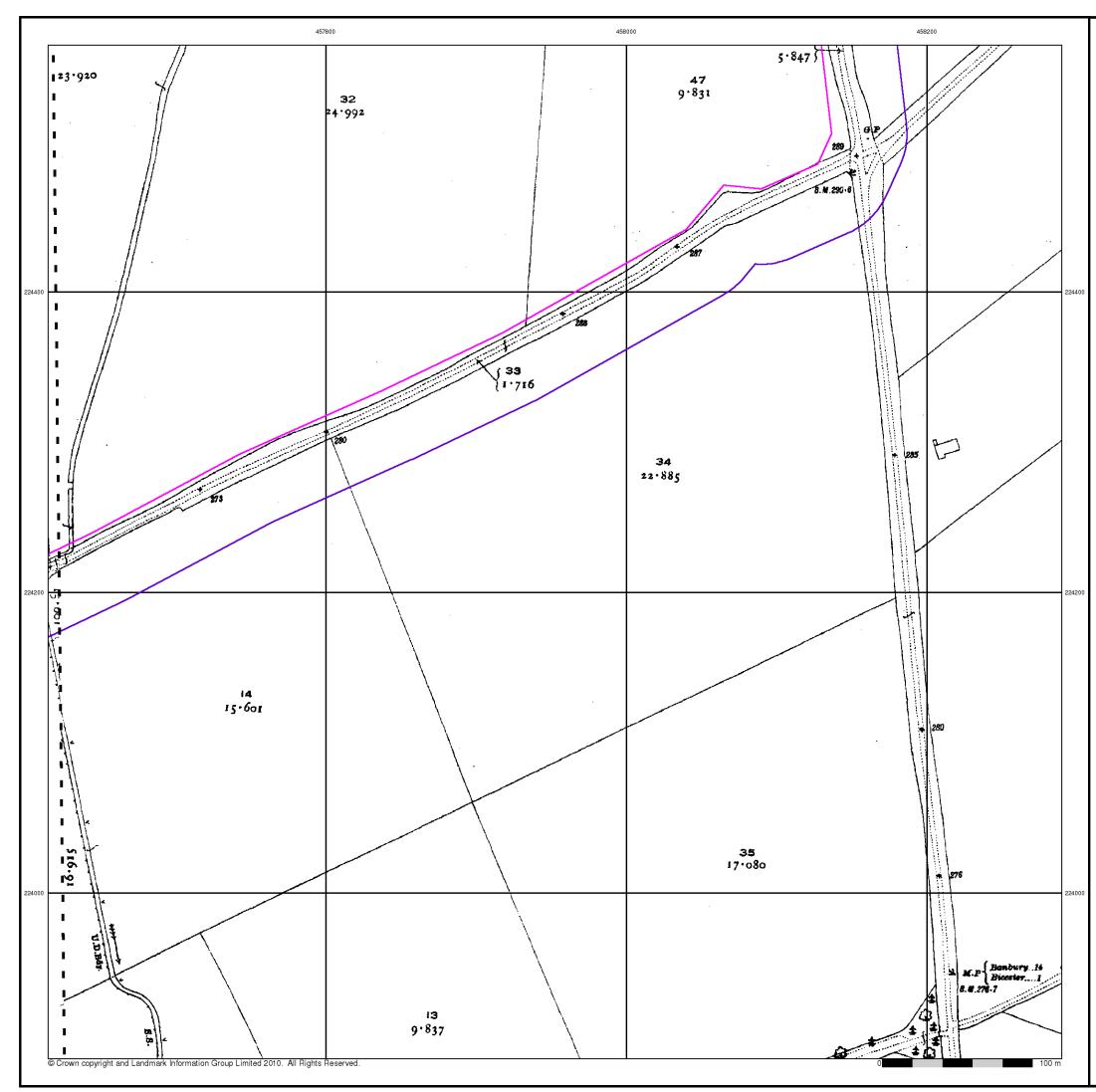
Site at, Bicester, Oxfordshire



0844 844 9952 0844 844 9951 www.envirocheck.co.uk

A Landmark Information Group Service v40.0 14-Jun-2010 Page 3 of 18

Tel: Fax:



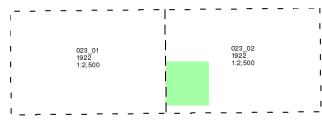
## Oxfordshire

## Published 1922

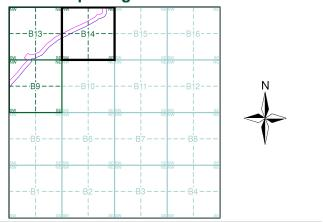
## Source map scale - 1:2,500

The historical maps shown were reproduced from maps predominantly held at the scale adopted for England, Wales and Scotland in the 1840's. In 1854 the 1:2,500 scale was adopted for mapping urban areas and by 1896 it covered the whole of what were considered to be the cultivated parts of Great Britain. The published date given below is often some years later than the surveyed date. Before 1938, all OS maps were based on the Cassini Projection, with independent surveys of a single county or group of counties, giving rise to significant inaccuracies in outlying areas.

## Map Name(s) and Date(s)



#### Historical Map - Segment B14



#### **Order Details**

 Order Number:
 31544761\_1\_1

 Customer Ref:
 UA001881

 National Grid Reference:
 457570, 224010

 Slice:
 B

 Site Area (Ha):
 395.55

 Search Buffer (m):
 50

#### Site Details

Site at, Bicester, Oxfordshire

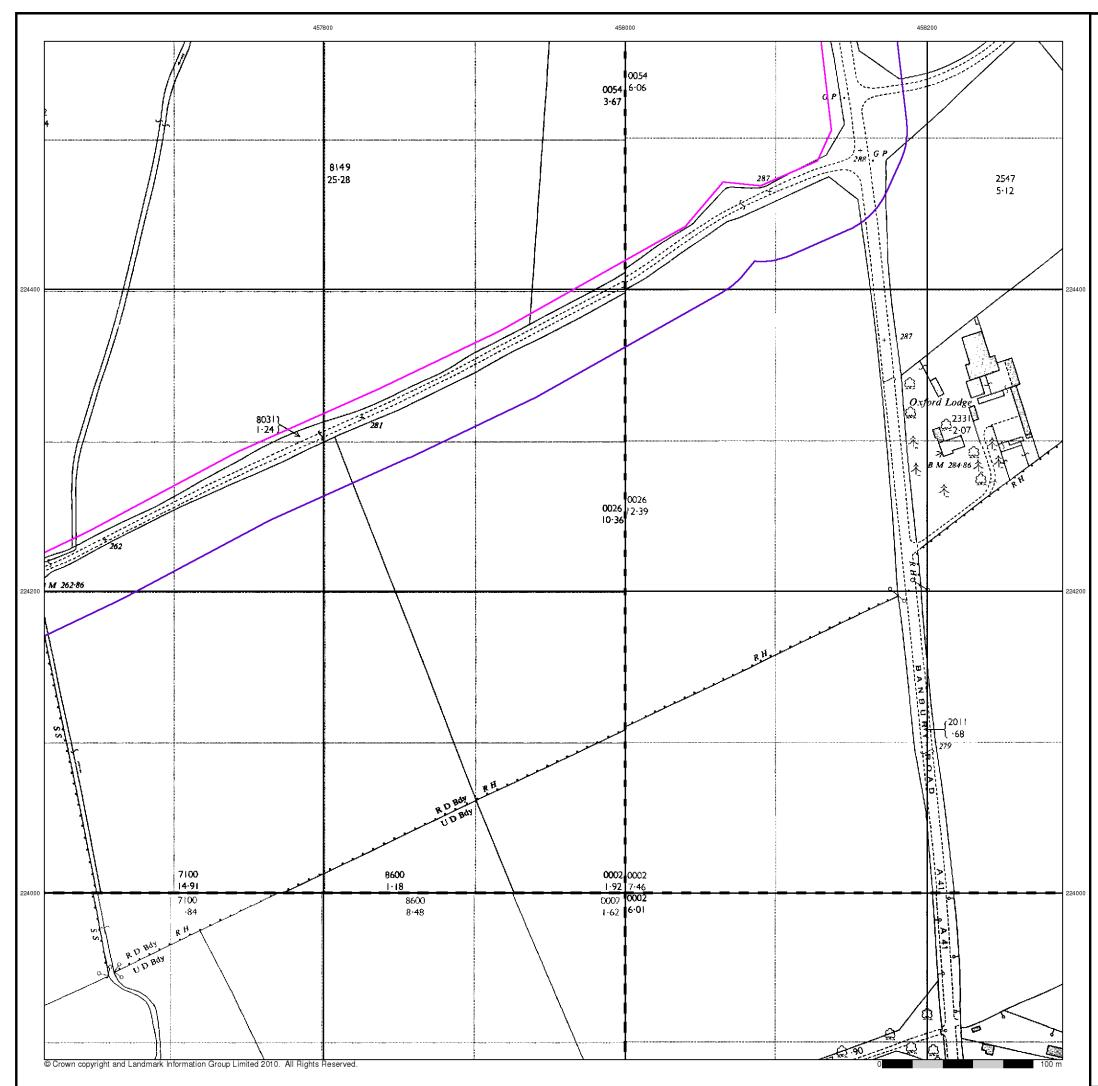


0844 844 9952 0844 844 9951 www.envirocheck.co.uk

Tel: Fax:

Web:

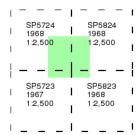
A Landmark Information Group Service v40.0 14-Jun-2010 Page 4 of 18



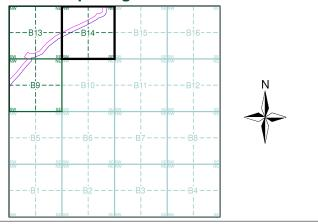
## Ordnance Survey Plan Published 1967 - 1968 Source map scale - 1:2,500

The historical maps shown were reproduced from maps predominantly held at the scale adopted for England, Wales and Scotland in the 1840's. In 1854 the 1:2,500 scale was adopted for mapping urban areas and by 1896 it covered the whole of what were considered to be the cultivated parts of Great Britain. The published date given below is often some years later than the surveyed date. Before 1938, all OS maps were based on the Cassini Projection, with independent surveys of a single county or group of counties, giving rise to significant inaccuracies in outlying areas.

#### Map Name(s) and Date(s)



#### Historical Map - Segment B14



#### **Order Details**

 Order Number:
 31544761\_1\_1

 Customer Ref:
 UA001881

 National Grid Reference:
 457570, 224010

 Slice:
 B

 Site Area (Ha):
 395.55

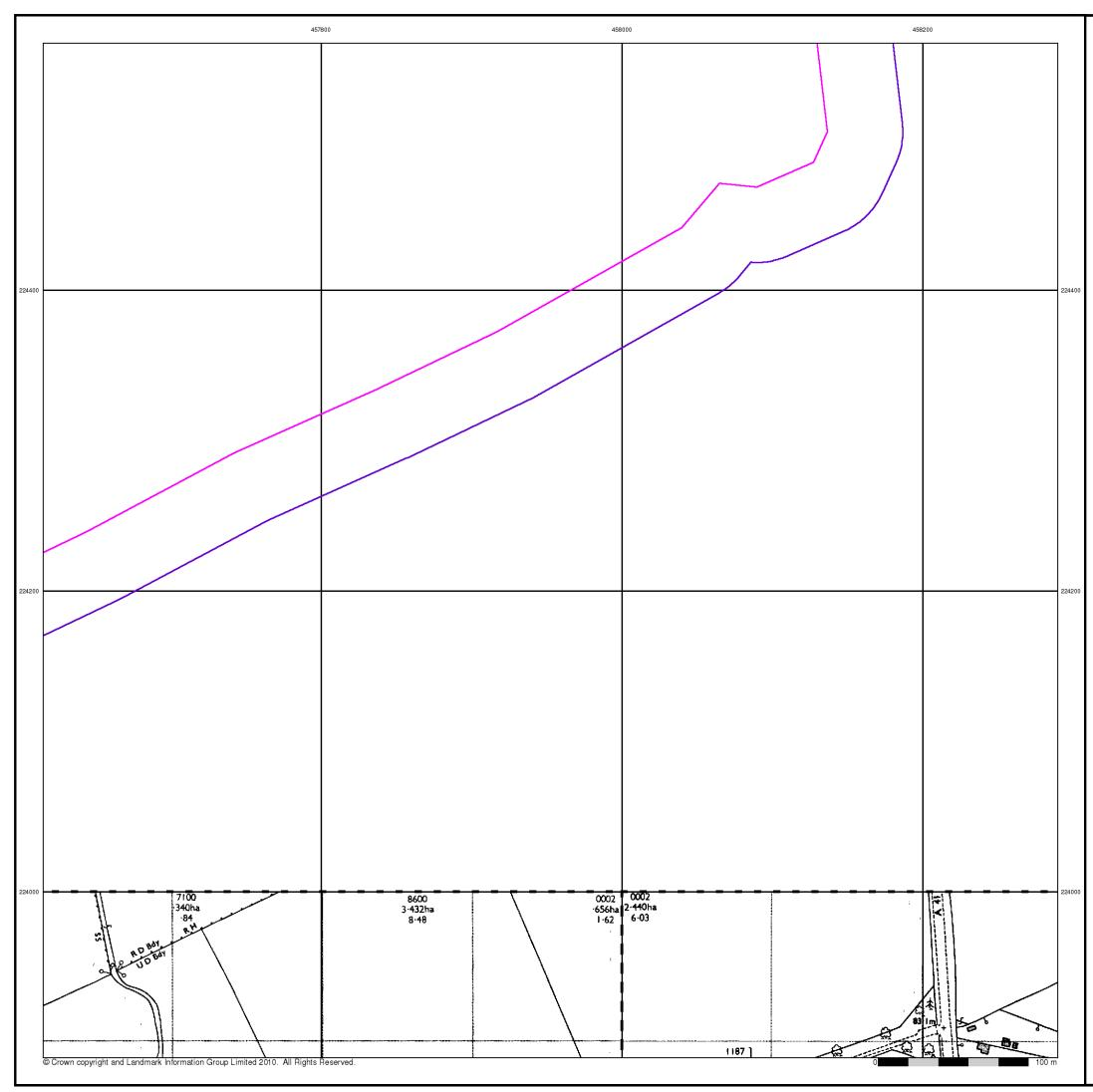
 Search Buffer (m):
 50

#### Site Details

Site at, Bicester, Oxfordshire




Tel: Fax: Web:



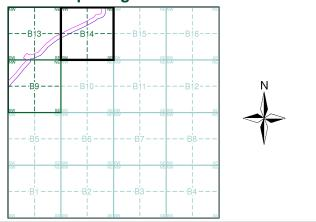
## Ordnance Survey Plan Published 1971 - 1976 Source map scale - 1:2,500

The historical maps shown were reproduced from maps predominantly held at the scale adopted for England, Wales and Scotland in the 1840's. In 1854 the 1:2,500 scale was adopted for mapping urban areas and by 1896 it covered the whole of what were considered to be the cultivated parts of Great Britain. The published date given below is often some years later than the surveyed date. Before 1938, all OS maps were based on the Cassini Projection, with independent surveys of a single county or group of counties, giving rise to significant inaccuracies in outlying areas.

### Map Name(s) and Date(s)



## Historical Map - Segment B14



#### **Order Details**

 Order Number:
 31544761\_1\_1

 Customer Ref:
 UA001881

 National Grid Reference:
 457570, 224010

 Slice:
 B

 Site Area (Ha):
 395.55

 Search Buffer (m):
 50

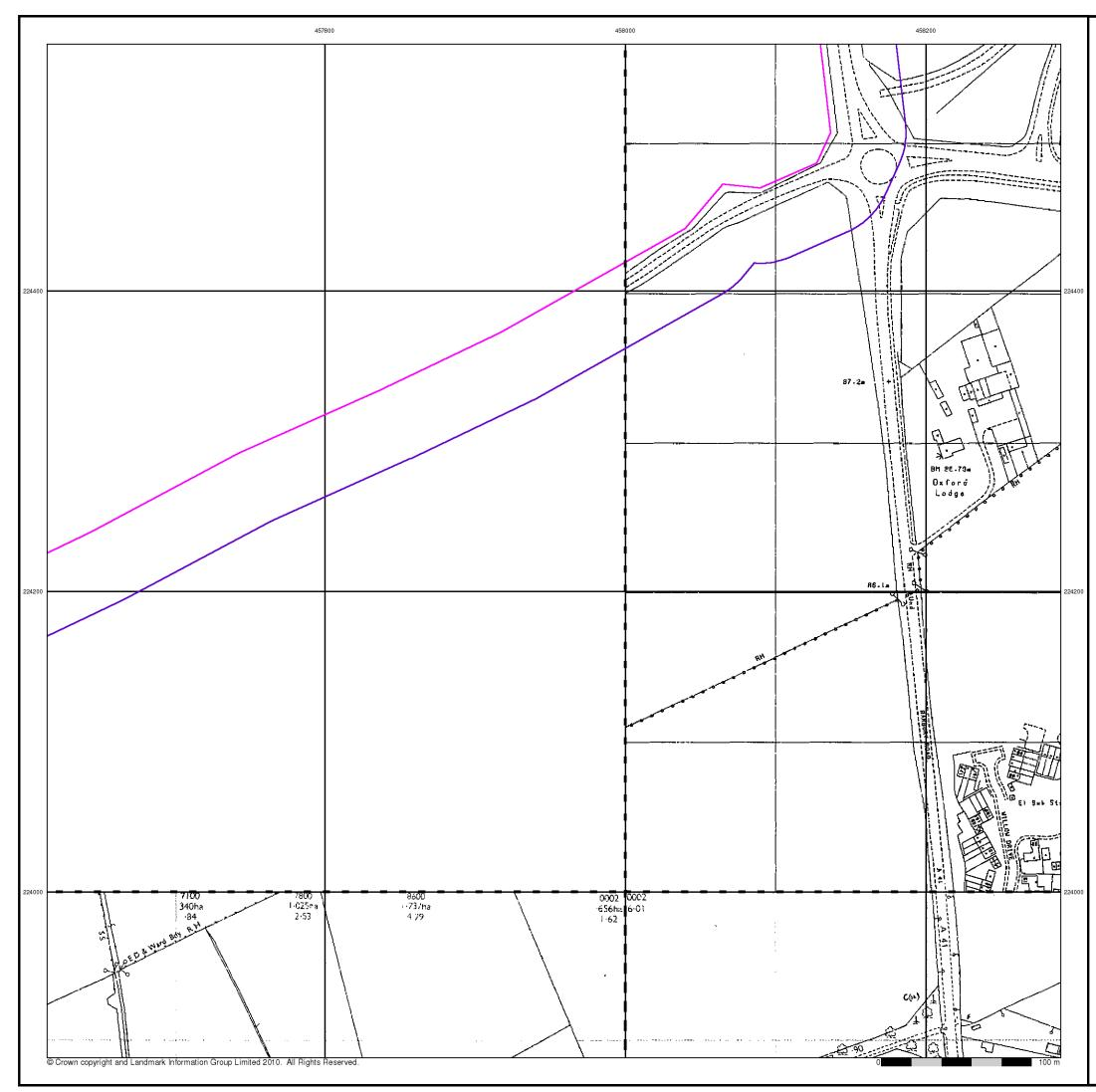
#### Site Details

Site at, Bicester, Oxfordshire



0844 844 9952 0844 844 9951 www.envirocheck.co.uk

Tel: Fax:



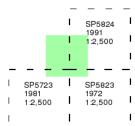
## **Additional SIMs**

## Published 1972 - 1991

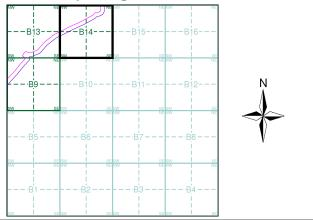
## Source map scale - 1:2,500

The SIM cards (Ordnance Survey's `Survey of Information on Microfilm') are further, minor editions of mapping which were produced and published in between the main editions as an area was updated. They date from 1947 to 1994, and contain detailed information on buildings, roads and land-use. These maps were produced at both 1:2,500 and 1:1,250 scales.

## Map Name(s) and Date(s)



### Historical Map - Segment B14



#### **Order Details**

 Order Number:
 31544761\_1\_1

 Customer Ref:
 UA001881

 National Grid Reference:
 457570, 224010

 Slice:
 B

 Site Area (Ha):
 395.55

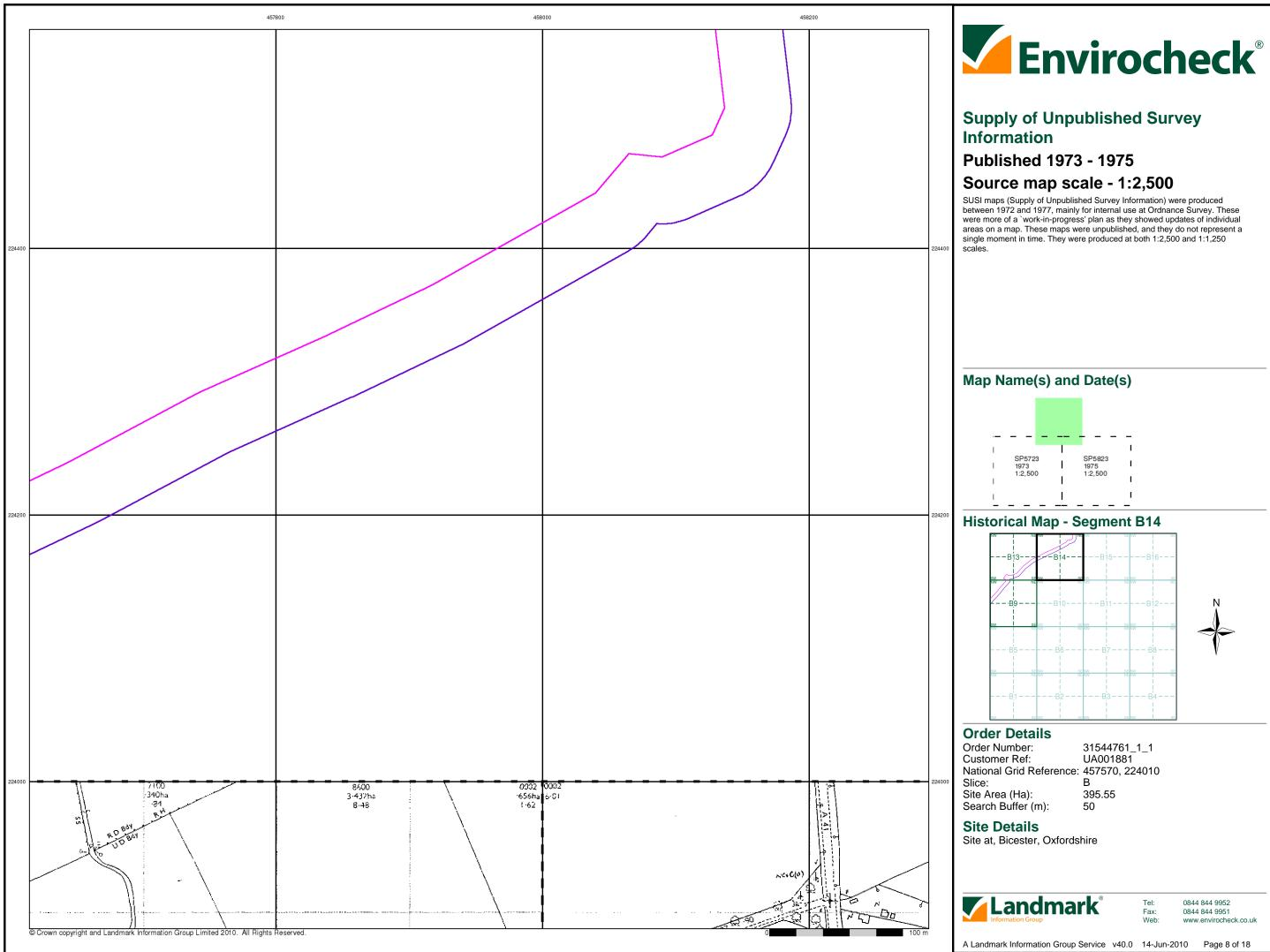
 Search Buffer (m):
 50

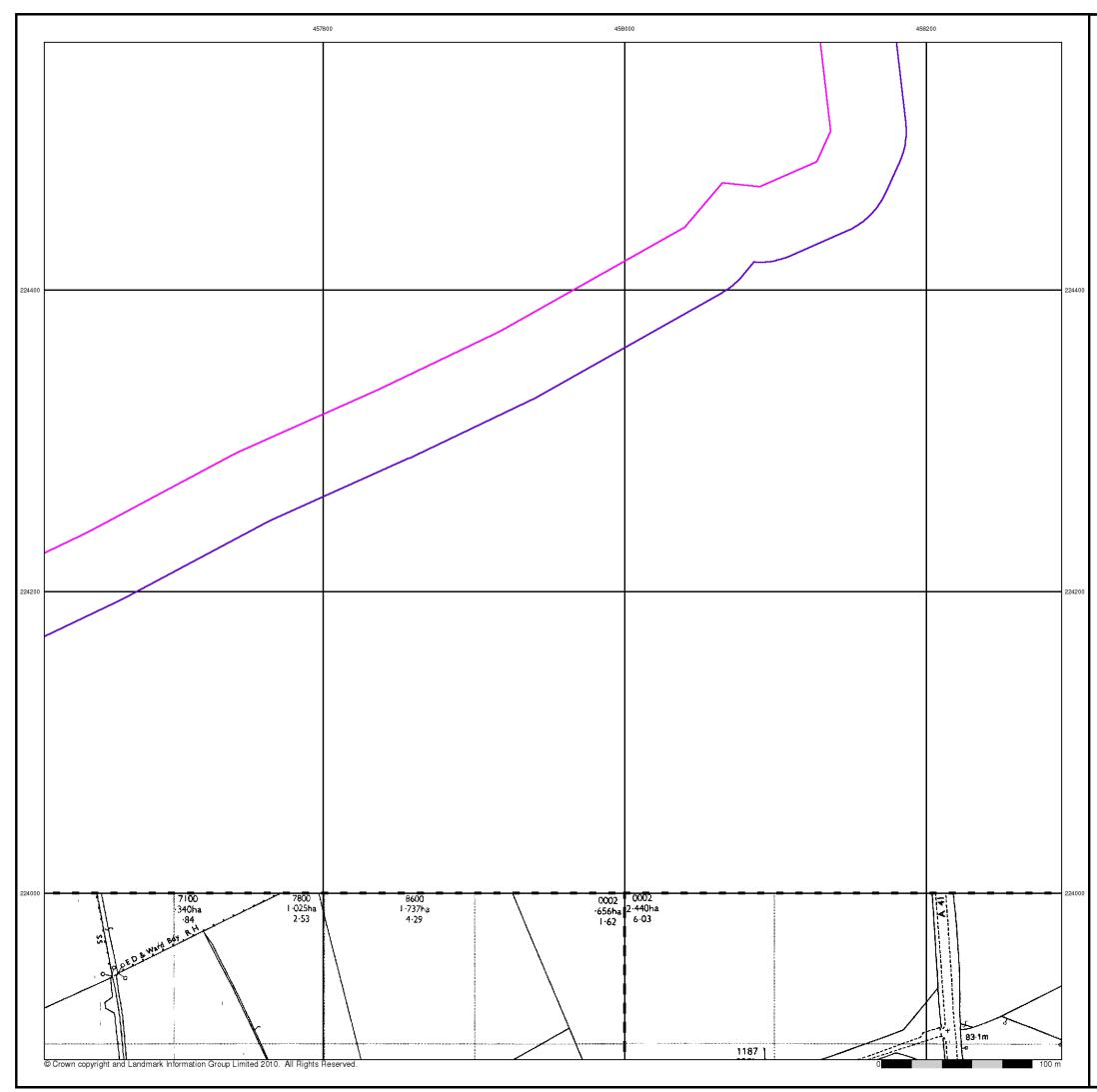
#### Site Details

Site at, Bicester, Oxfordshire



Tel: Fax: Web:






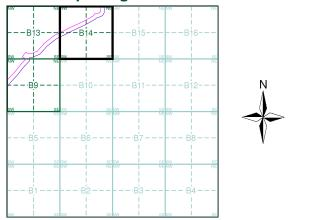
## Ordnance Survey Plan Published 1977 - 1982 Source map scale - 1:2,500

The historical maps shown were reproduced from maps predominantly held at the scale adopted for England, Wales and Scotland in the 1840's. In 1854 the 1:2,500 scale was adopted for mapping urban areas and by 1896 it covered the whole of what were considered to be the cultivated parts of Great Britain. The published date given below is often some years later than the surveyed date. Before 1938, all OS maps were based on the Cassini Projection, with independent surveys of a single county or group of counties, giving rise to significant inaccuracies in outlying areas.

### Map Name(s) and Date(s)



## Historical Map - Segment B14



#### **Order Details**

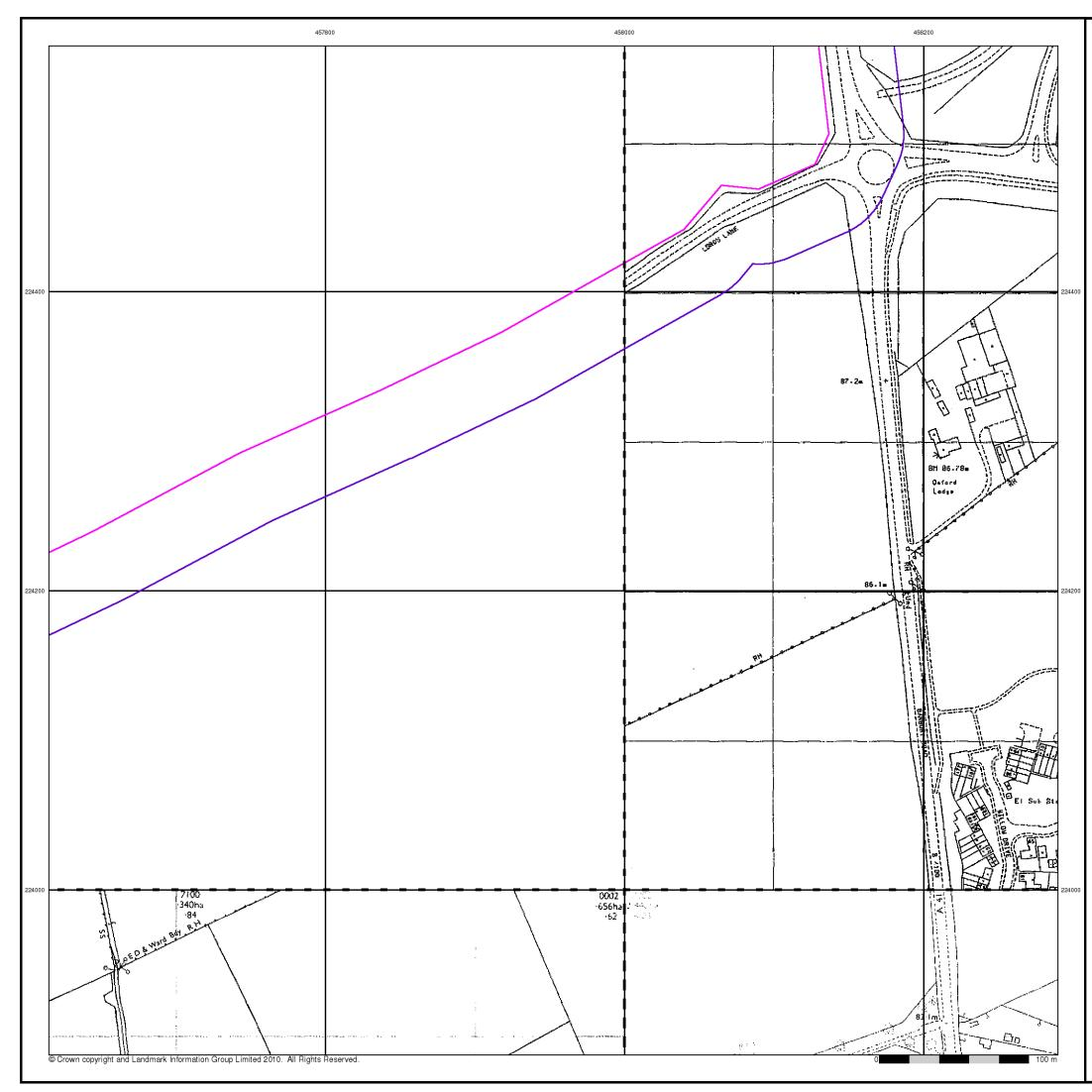
Order Number:31544761\_1\_1Customer Ref:UA001881National Grid Reference:457570, 224010Slice:BSite Area (Ha):395.55Search Buffer (m):50

#### Site Details

Site at, Bicester, Oxfordshire



Tel: Fax: Web:



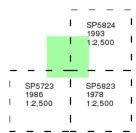
## **Additional SIMs**

### Published 1978 - 1993

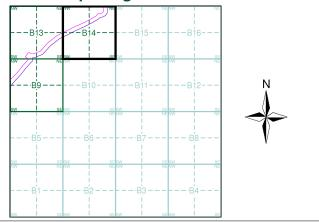
## Source map scale - 1:2,500

The SIM cards (Ordnance Survey's `Survey of Information on Microfilm') are further, minor editions of mapping which were produced and published in between the main editions as an area was updated. They date from 1947 to 1994, and contain detailed information on buildings, roads and land-use. These maps were produced at both 1:2,500 and 1:1,250 scales.

### Map Name(s) and Date(s)



#### Historical Map - Segment B14



#### **Order Details**

 Order Number:
 31544761\_1\_1

 Customer Ref:
 UA001881

 National Grid Reference:
 457570, 224010

 Slice:
 B

 Site Area (Ha):
 395.55

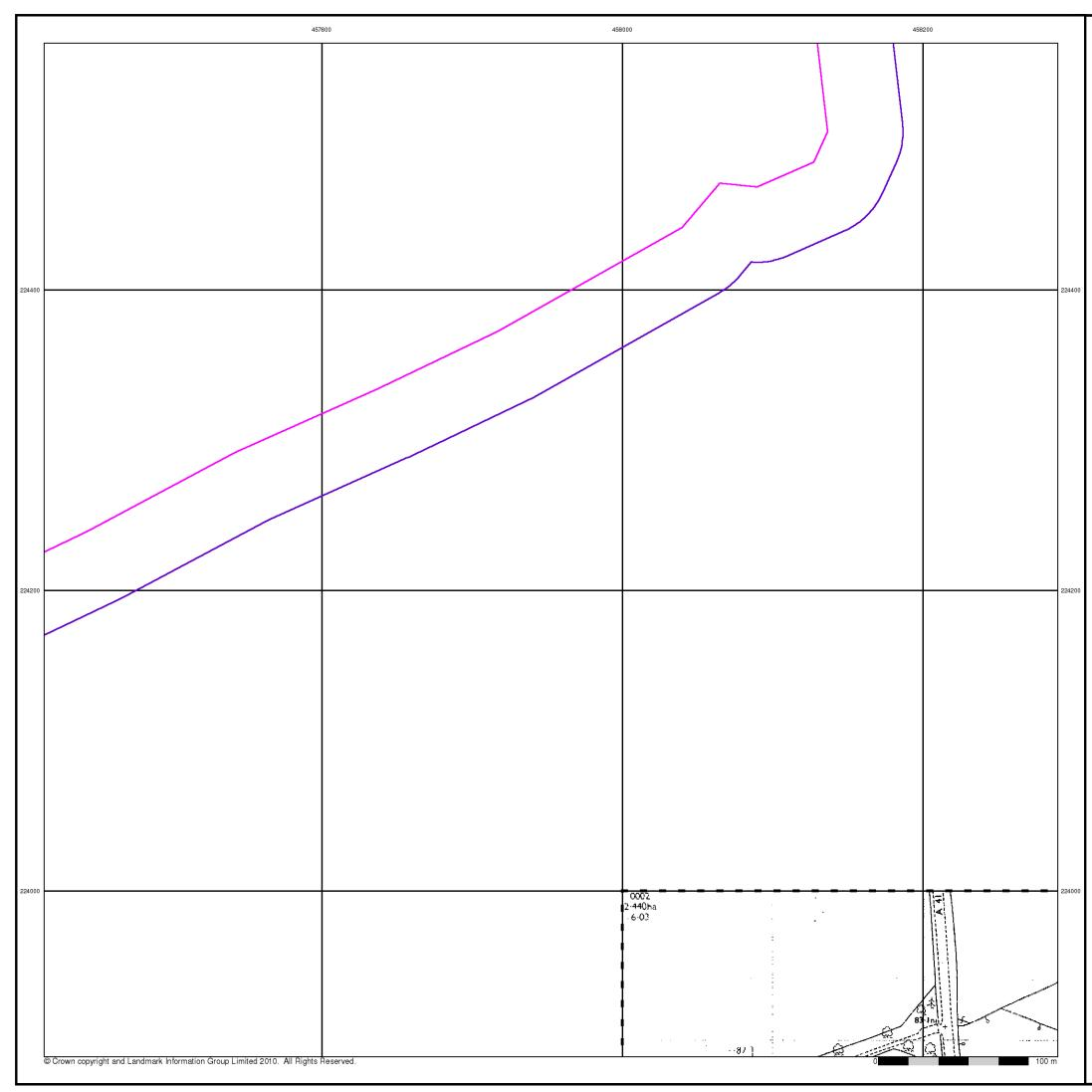
 Search Buffer (m):
 50

#### Site Details

Site at, Bicester, Oxfordshire



Tel: Fax: Web:




## Additional SIMs

#### Published 1981

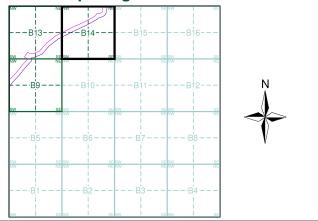
## Source map scale - 1:2,500

The SIM cards (Ordnance Survey's `Survey of Information on Microfilm') are further, minor editions of mapping which were produced and published in between the main editions as an area was updated. They date from 1947 to 1994, and contain detailed information on buildings, roads and land-use. These maps were produced at both 1:2,500 and 1:1,250 scales.

### Map Name(s) and Date(s)



#### Historical Map - Segment B14



#### **Order Details**

 Order Number:
 31544761\_1\_1

 Customer Ref:
 UA001881

 National Grid Reference:
 457570, 224010

 Slice:
 B

 Site Area (Ha):
 395.55

 Search Buffer (m):
 50

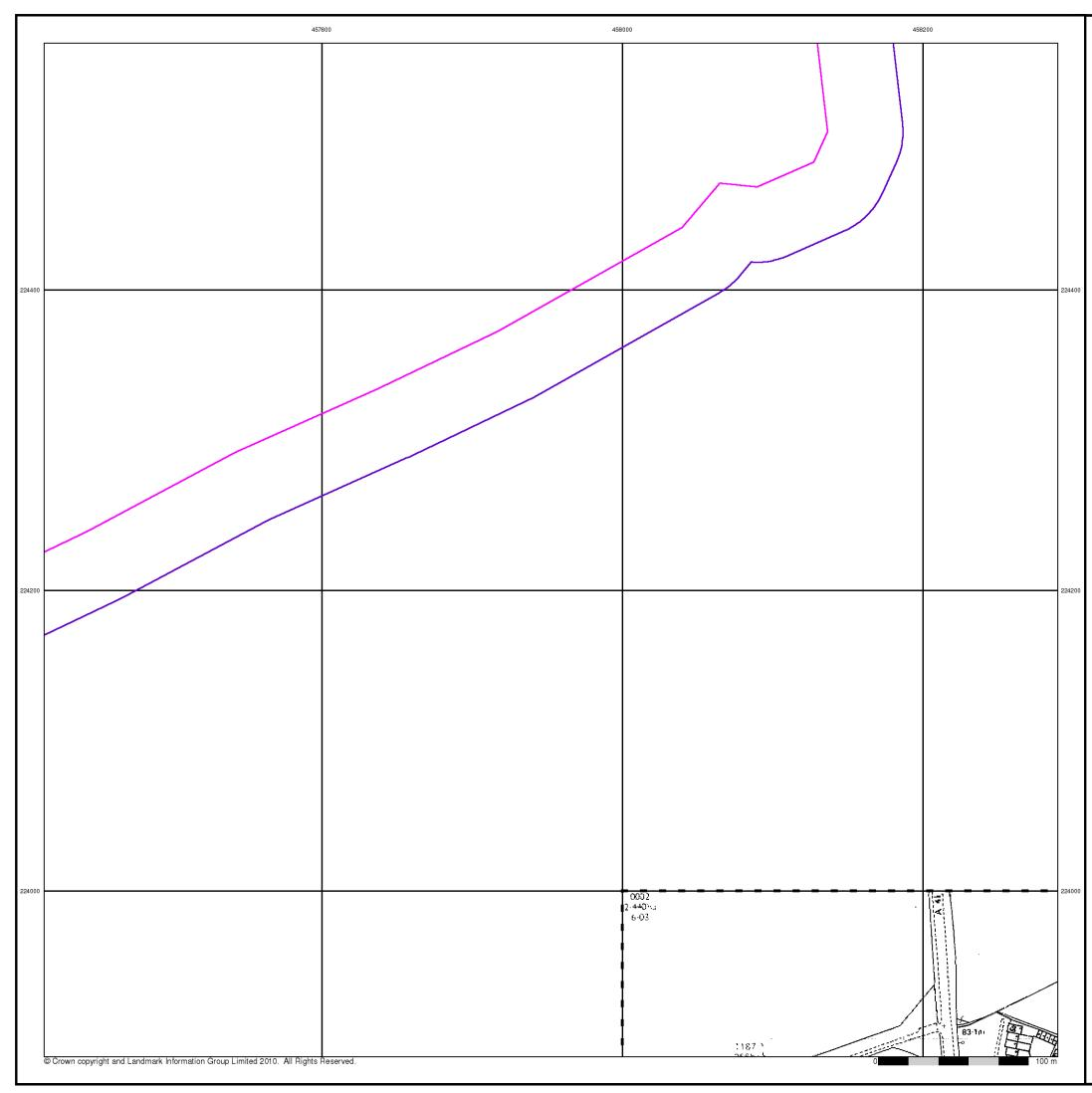
#### Site Details

Site at, Bicester, Oxfordshire



0844 844 9952 0844 844 9951 www.envirocheck.co.uk

Tel: Fax:




## Additional SIMs

#### Published 1985

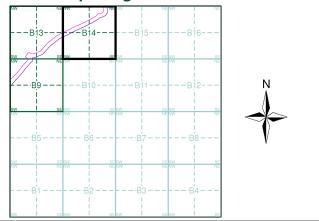
## Source map scale - 1:2,500

The SIM cards (Ordnance Survey's 'Survey of Information on Microfilm') are further, minor editions of mapping which were produced and published in between the main editions as an area was updated. They date from 1947 to 1994, and contain detailed information on buildings, roads and land-use. These maps were produced at both 1:2,500 and 1:1,250 scales.

### Map Name(s) and Date(s)



#### Historical Map - Segment B14



#### **Order Details**

 Order Number:
 31544761\_1\_1

 Customer Ref:
 UA001881

 National Grid Reference:
 457570, 224010

 Slice:
 B

 Site Area (Ha):
 395.55

 Search Buffer (m):
 50

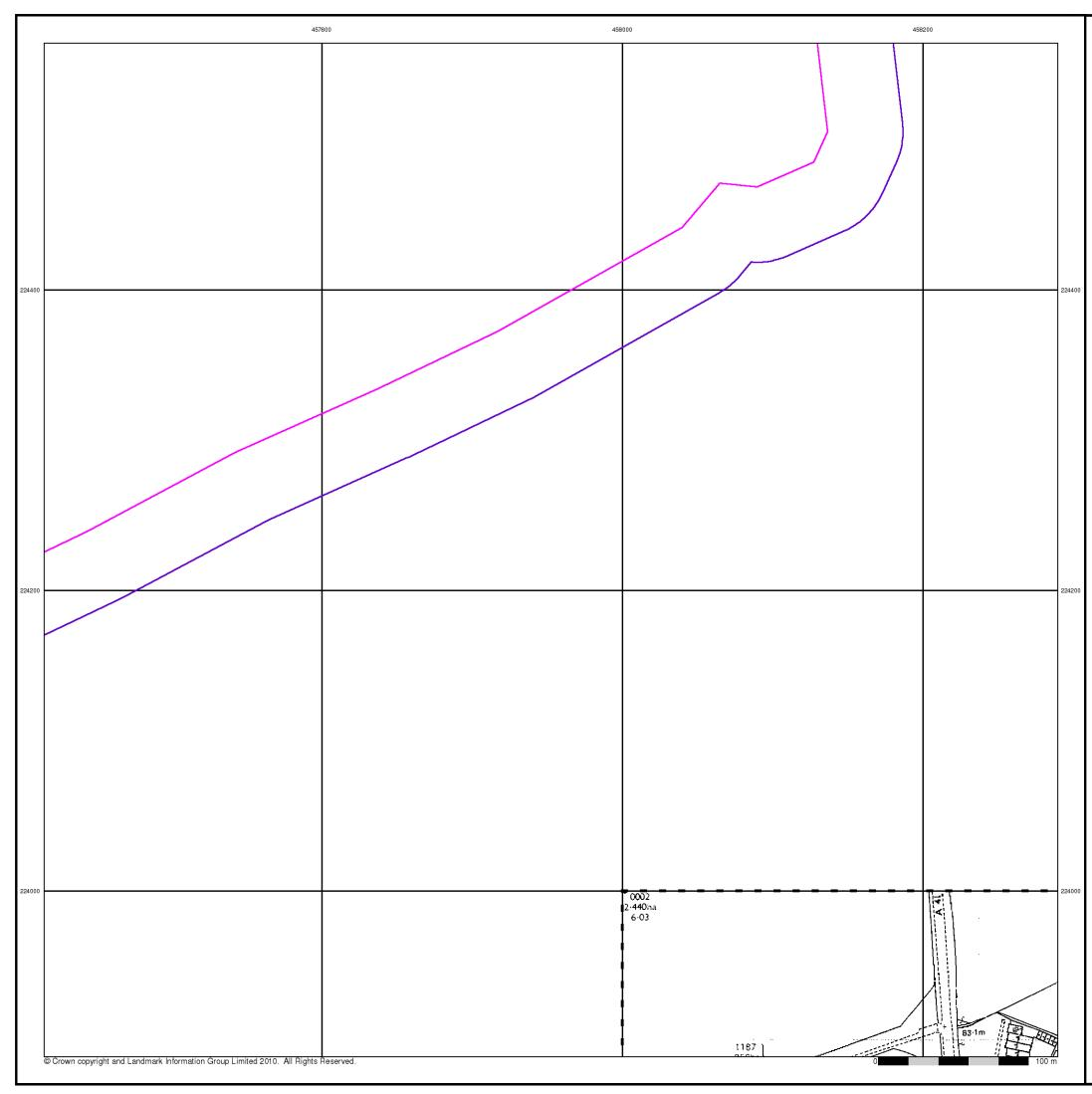
#### Site Details

Site at, Bicester, Oxfordshire



0844 844 9952 0844 844 9951 www.envirocheck.co.uk

Tel: Fax:




## Additional SIMs

#### Published 1990


## Source map scale - 1:2,500

The SIM cards (Ordnance Survey's 'Survey of Information on Microfilm') are further, minor editions of mapping which were produced and published in between the main editions as an area was updated. They date from 1947 to 1994, and contain detailed information on buildings, roads and land-use. These maps were produced at both 1:2,500 and 1:1,250 scales.

### Map Name(s) and Date(s)



#### Historical Map - Segment B14



#### **Order Details**

 Order Number:
 31544761\_1\_1

 Customer Ref:
 UA001881

 National Grid Reference:
 457570, 224010

 Slice:
 B

 Site Area (Ha):
 395.55

 Search Buffer (m):
 50

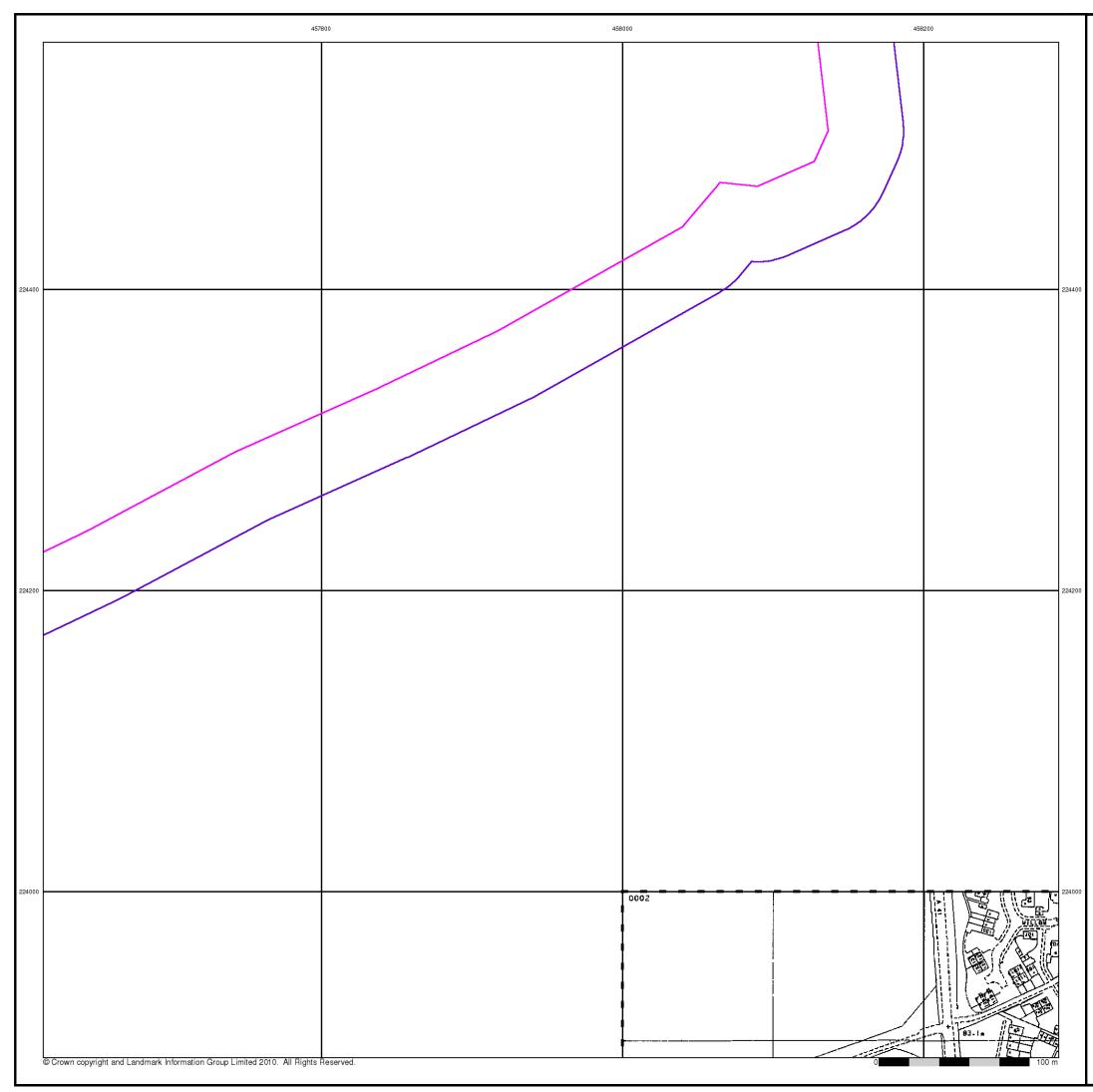
#### Site Details

Site at, Bicester, Oxfordshire



0844 844 9952 0844 844 9951 www.envirocheck.co.uk

Tel: Fax:




## Additional SIMs

### Published 1991


## Source map scale - 1:2,500

The SIM cards (Ordnance Survey's `Survey of Information on Microfilm') are further, minor editions of mapping which were produced and published in between the main editions as an area was updated. They date from 1947 to 1994, and contain detailed information on buildings, roads and land-use. These maps were produced at both 1:2,500 and 1:1,250 scales.

### Map Name(s) and Date(s)



#### Historical Map - Segment B14



#### **Order Details**

Order Number:31544761\_1\_1Customer Ref:UA001881National Grid Reference:457570, 224010Slice:BSite Area (Ha):395.55Search Buffer (m):50

#### Site Details

Site at, Bicester, Oxfordshire



0844 844 9952 0844 844 9951 www.envirocheck.co.uk

Tel: Fax:



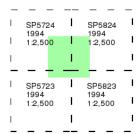
## Large-Scale National Grid Data

## Published 1994

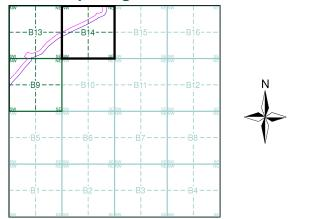
## Source map scale - 1:2,500

'Large Scale National Grid Data' superseded SIM cards (Ordnance Survey's 'Survey of Information on Microfilm') in 1992, and continued to be produced until 1999. These maps were the fore-runners of digital mapping and so provide detailed information on houses and roads, but tend to show less topographic features such as vegetation. These maps were produced at both 1:2,500 and 1:1,250 scales.

### Map Name(s) and Date(s)



#### Historical Map - Segment B14



#### **Order Details**

 Order Number:
 31544761\_1\_1

 Customer Ref:
 UA001881

 National Grid Reference:
 457570, 224010

 Slice:
 B

 Site Area (Ha):
 395.55

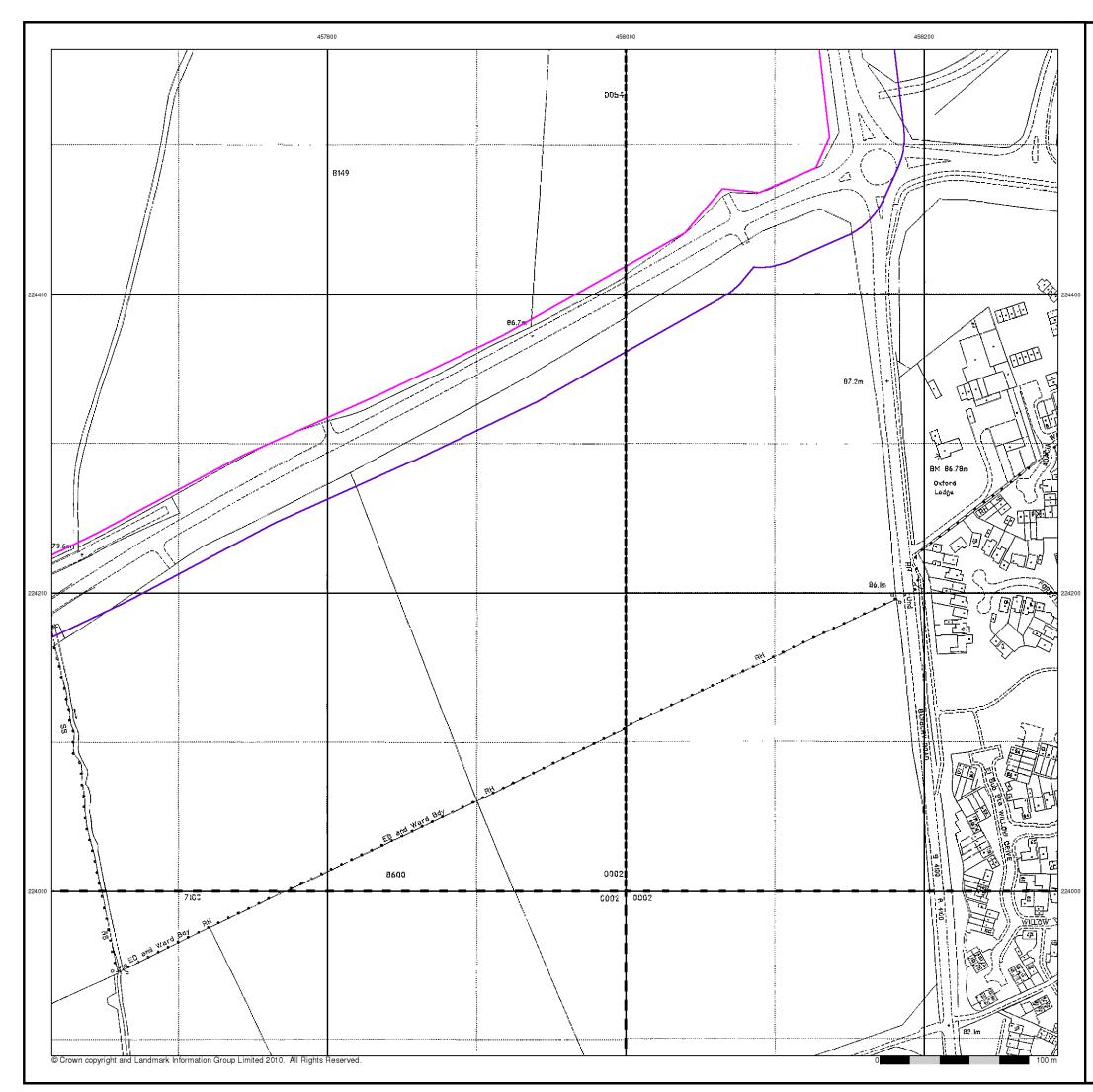
 Search Buffer (m):
 50

#### Site Details

Site at, Bicester, Oxfordshire



Tel: Fax: Web:



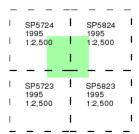
## Large-Scale National Grid Data

## Published 1995

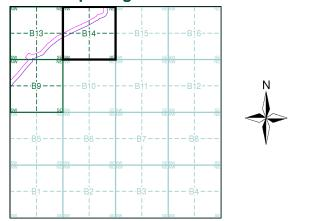
## Source map scale - 1:2,500

'Large Scale National Grid Data' superseded SIM cards (Ordnance Survey's 'Survey of Information on Microfilm') in 1992, and continued to be produced until 1999. These maps were the fore-runners of digital mapping and so provide detailed information on houses and roads, but tend to show less topographic features such as vegetation. These maps were produced at both 1:2,500 and 1:1,250 scales.

### Map Name(s) and Date(s)



#### **Historical Map - Segment B14**



#### **Order Details**

 Order Number:
 31544761\_1\_1

 Customer Ref:
 UA001881

 National Grid Reference:
 457570, 224010

 Slice:
 B

 Site Area (Ha):
 395.55

 Search Buffer (m):
 50

#### Site Details

Site at, Bicester, Oxfordshire



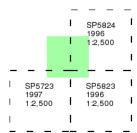
Tel: Fax: Web:



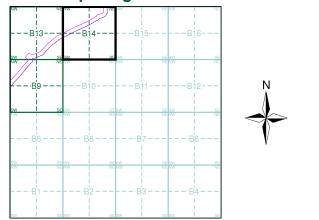
## Large-Scale National Grid Data Published 1996 - 1997 Source map scale - 1:2,500

'Large Scale National Grid Data' superseded SIM cards (Ordnance Survey's 'Survey of Information on Microfilm') in 1992, and continued to be produced until 1999. These maps were the fore-runners of digital mapping and so provide detailed information on houses and roads, but tend to show less topographic features such as vegetation. These maps were produced at both 1:2,500 and 1:1,250 scales.

### Map Name(s) and Date(s)



#### Historical Map - Segment B14



#### **Order Details**

Order Number:31544761\_1\_1Customer Ref:UA001881National Grid Reference:457570, 224010Slice:BSite Area (Ha):395.55Search Buffer (m):50

#### Site Details

Site at, Bicester, Oxfordshire



Tel: Fax: Web:



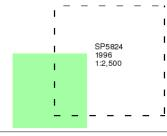
## Large-Scale National Grid Data

## Published 1996

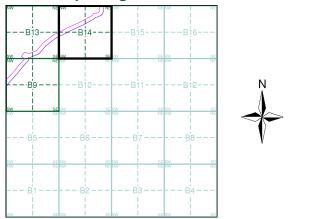
## Source map scale - 1:2,500

'Large Scale National Grid Data' superseded SIM cards (Ordnance Survey's 'Survey of Information on Microfilm') in 1992, and continued to be produced until 1999. These maps were the fore-runners of digital mapping and so provide detailed information on houses and roads, but tend to show less topographic features such as vegetation. These maps were produced at both 1:2,500 and 1:1,250 scales.

### Map Name(s) and Date(s)



#### Historical Map - Segment B14



#### **Order Details**

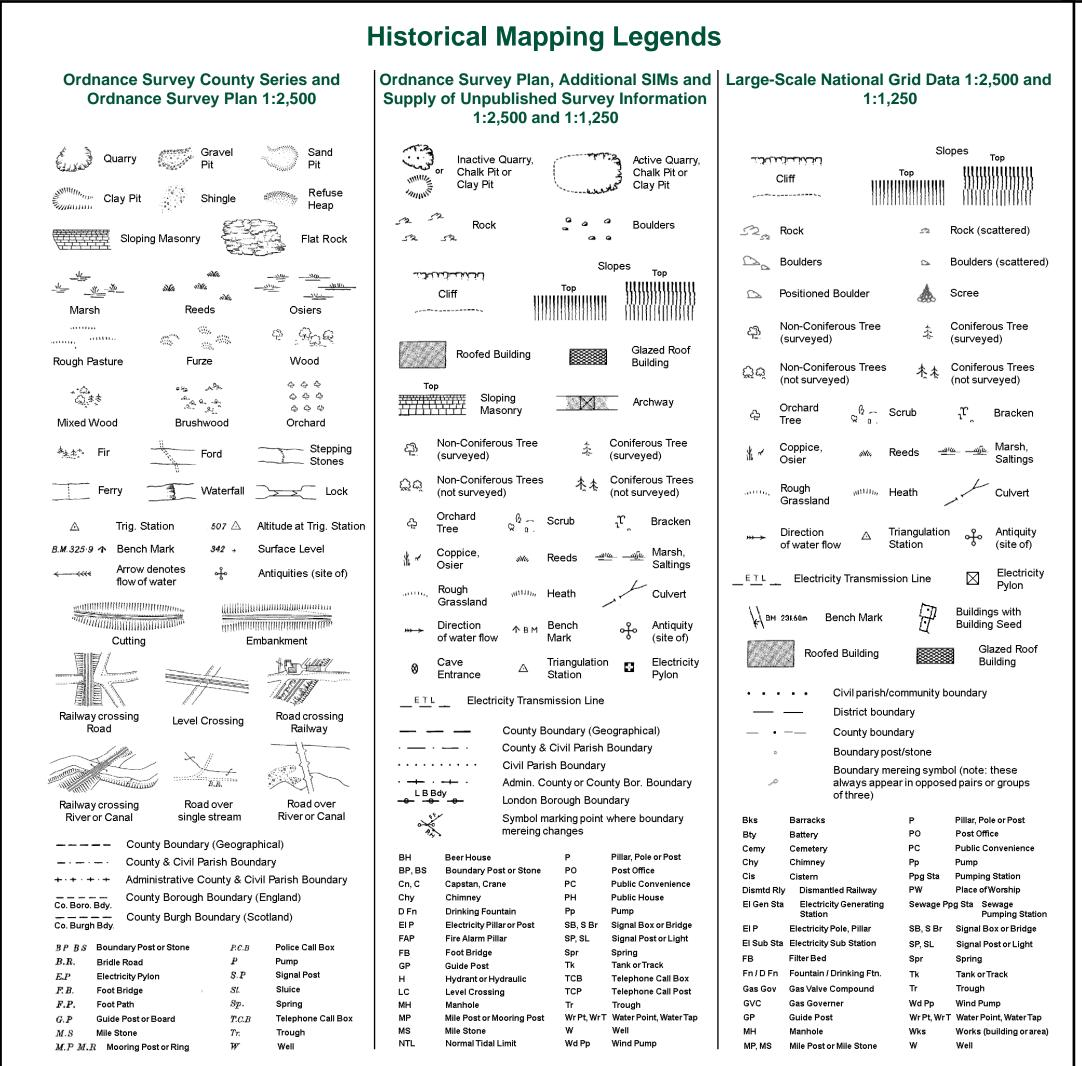
Order Number:31544761\_1\_1Customer Ref:UA001881National Grid Reference:457570, 224010Slice:BSite Area (Ha):395.55Search Buffer (m):50

#### Site Details

Site at, Bicester, Oxfordshire



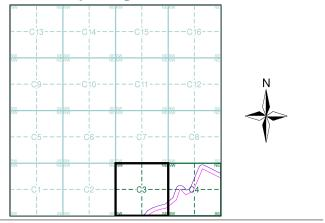
Tel: Fax: Web:



### Historical Mapping & Photography included:

Mapping Type	Scale	Date	Pg
Oxfordshire	1:2,500	1881	2
Oxfordshire	1:2,500	1899	3
Oxfordshire	1:2,500	1922	4
Ordnance Survey Plan	1:2,500	1967 - 1976	5
Additional SIMs	1:2,500	1985 - 1991	6
Large-Scale National Grid Data	1:2,500	1994	7

#### **Historical Map - Segment C3**



#### **Order Details**

 Order Number:
 31544761\_1\_1

 Customer Ref:
 UA001881

 National Grid Reference:
 456330, 224990

 Slice:
 C

 Site Area (Ha):
 395.55

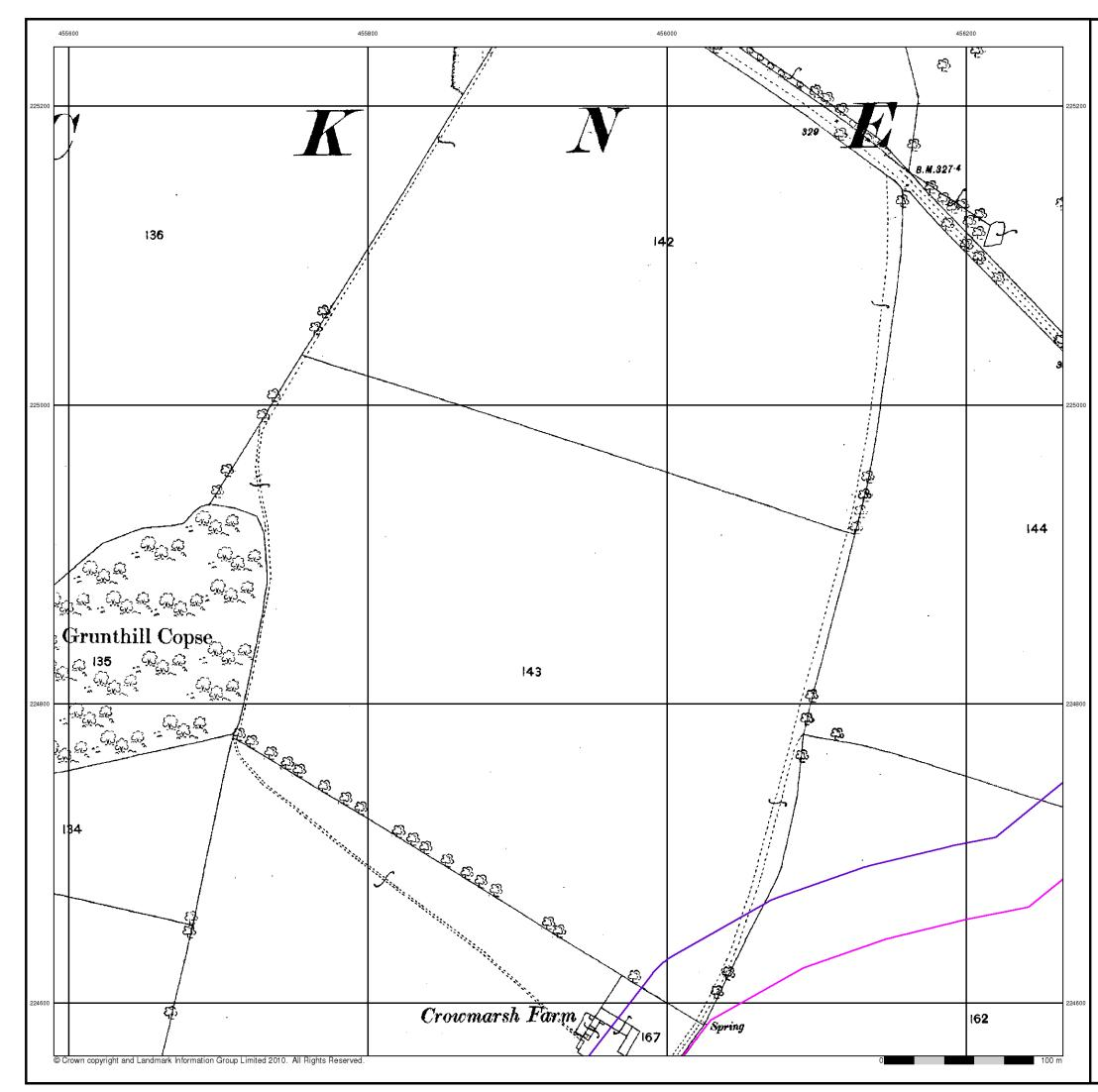
 Search Buffer (m):
 50

#### Site Details

Site at, Bicester, Oxfordshire



Tel: Fax: Web:



### Oxfordshire

## Published 1881

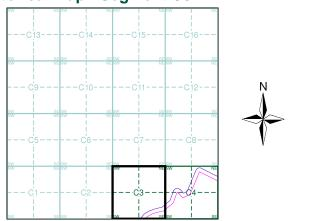
## Source map scale - 1:2,500

The historical maps shown were reproduced from maps predominantly held at the scale adopted for England, Wales and Scotland in the 1840's. In 1854 the 1:2,500 scale was adopted for mapping urban areas and by 1896 it covered the whole of what were considered to be the cultivated parts of Great Britain. The published date given below is often some years later than the surveyed date. Before 1938, all OS maps were based on the Cassini Projection, with independent surveys of a single county or group of counties, giving rise to significant inaccuracies in outlying areas.

## Map Name(s) and Date(s)



### Historical Map - Segment C3



#### **Order Details**

Order Number:31544761\_1\_1Customer Ref:UA001881National Grid Reference:456330, 224990Slice:CSite Area (Ha):395.55Search Buffer (m):50

#### Site Details

Site at, Bicester, Oxfordshire

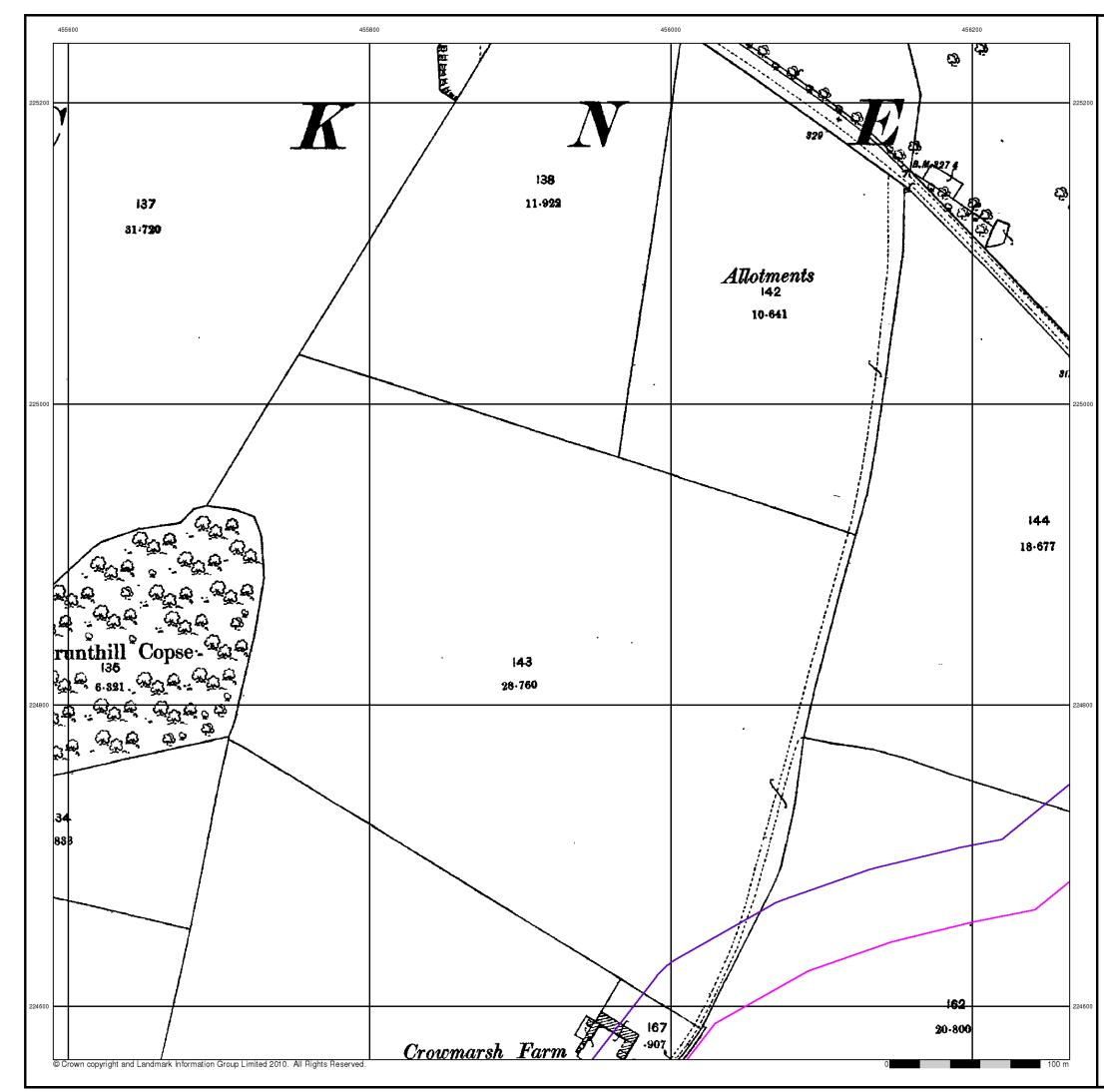


0844 844 9952 0844 844 9951 www.envirocheck.co.uk

Tel: Fax:

Web:

A Landmark Information Group Service v40.0 14-Jun-2010 Page 2 of 7



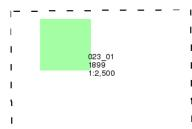
## Oxfordshire

## Published 1899

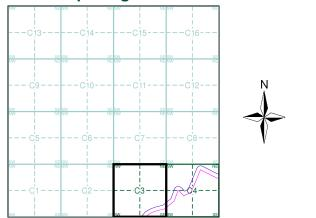
## Source map scale - 1:2,500

The historical maps shown were reproduced from maps predominantly held at the scale adopted for England, Wales and Scotland in the 1840's. In 1854 the 1:2,500 scale was adopted for mapping urban areas and by 1896 it covered the whole of what were considered to be the cultivated parts of Great Britain. The published date given below is often some years later than the surveyed date. Before 1938, all OS maps were based on the Cassini Projection, with independent surveys of a single county or group of counties, giving rise to significant inaccuracies in outlying areas.

#### Map Name(s) and Date(s)



#### **Historical Map - Segment C3**



#### **Order Details**

 Order Number:
 31544761\_1\_1

 Customer Ref:
 UA001881

 National Grid Reference:
 456330, 224990

 Slice:
 C

 Site Area (Ha):
 395.55

 Search Buffer (m):
 50

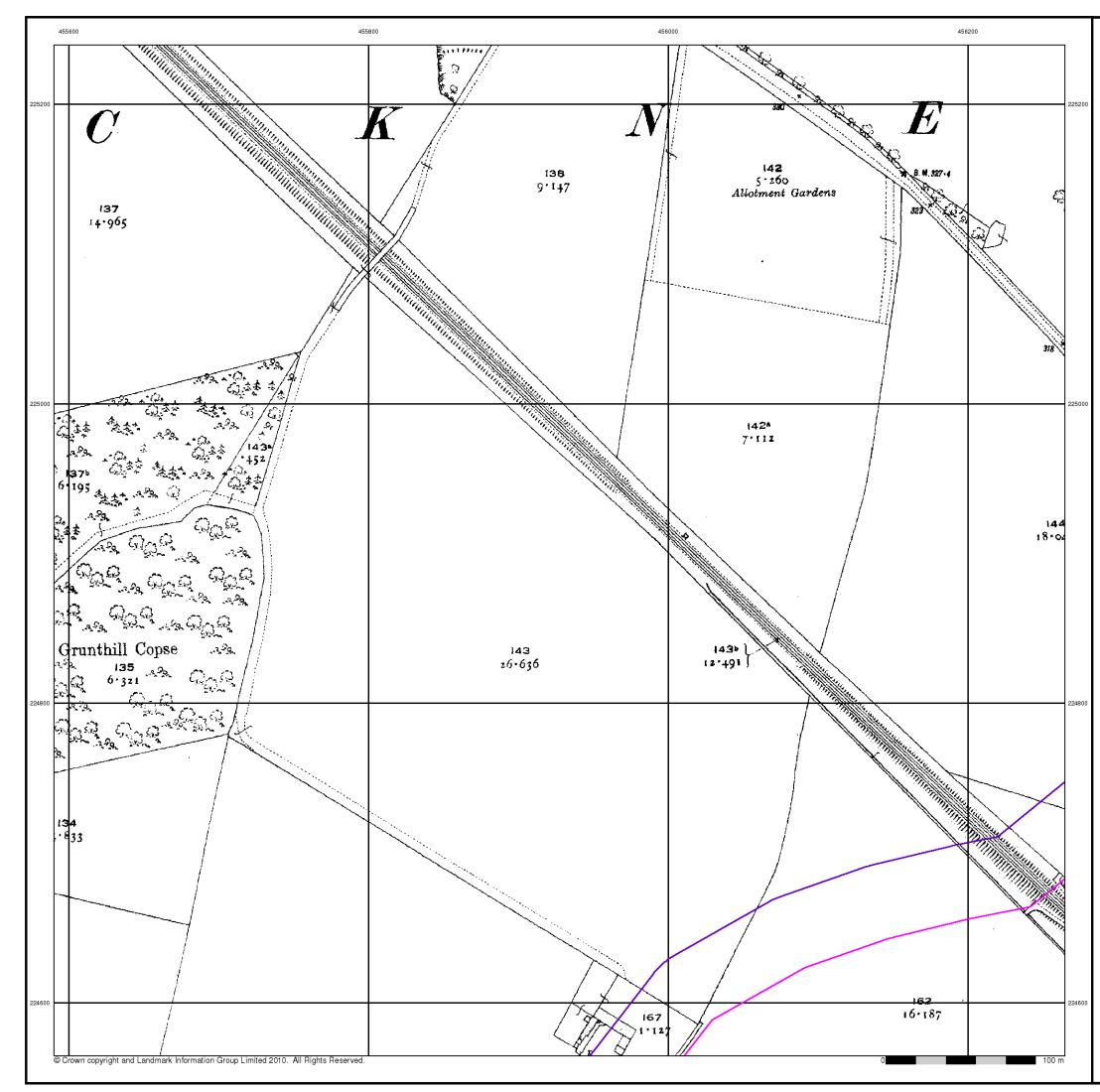
#### Site Details

Site at, Bicester, Oxfordshire



0844 844 9952 0844 844 9951 www.envirocheck.co.uk

Tel: Fax:




## Oxfordshire

## Published 1922

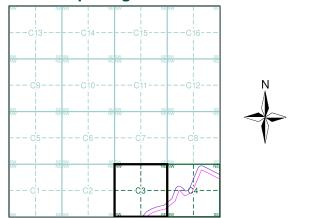
## Source map scale - 1:2,500

The historical maps shown were reproduced from maps predominantly held at the scale adopted for England, Wales and Scotland in the 1840's. In 1854 the 1:2,500 scale was adopted for mapping urban areas and by 1896 it covered the whole of what were considered to be the cultivated parts of Great Britain. The published date given below is often some years later than the surveyed date. Before 1938, all OS maps were based on the Cassini Projection, with independent surveys of a single county or group of counties, giving rise to significant inaccuracies in outlying areas.

#### Map Name(s) and Date(s)



## Historical Map - Segment C3



#### **Order Details**

Order Number:	31544761_1_1
Customer Ref:	UA001881
National Grid Reference:	456330, 224990
Slice:	С
Site Area (Ha):	395.55
Search Buffer (m):	50

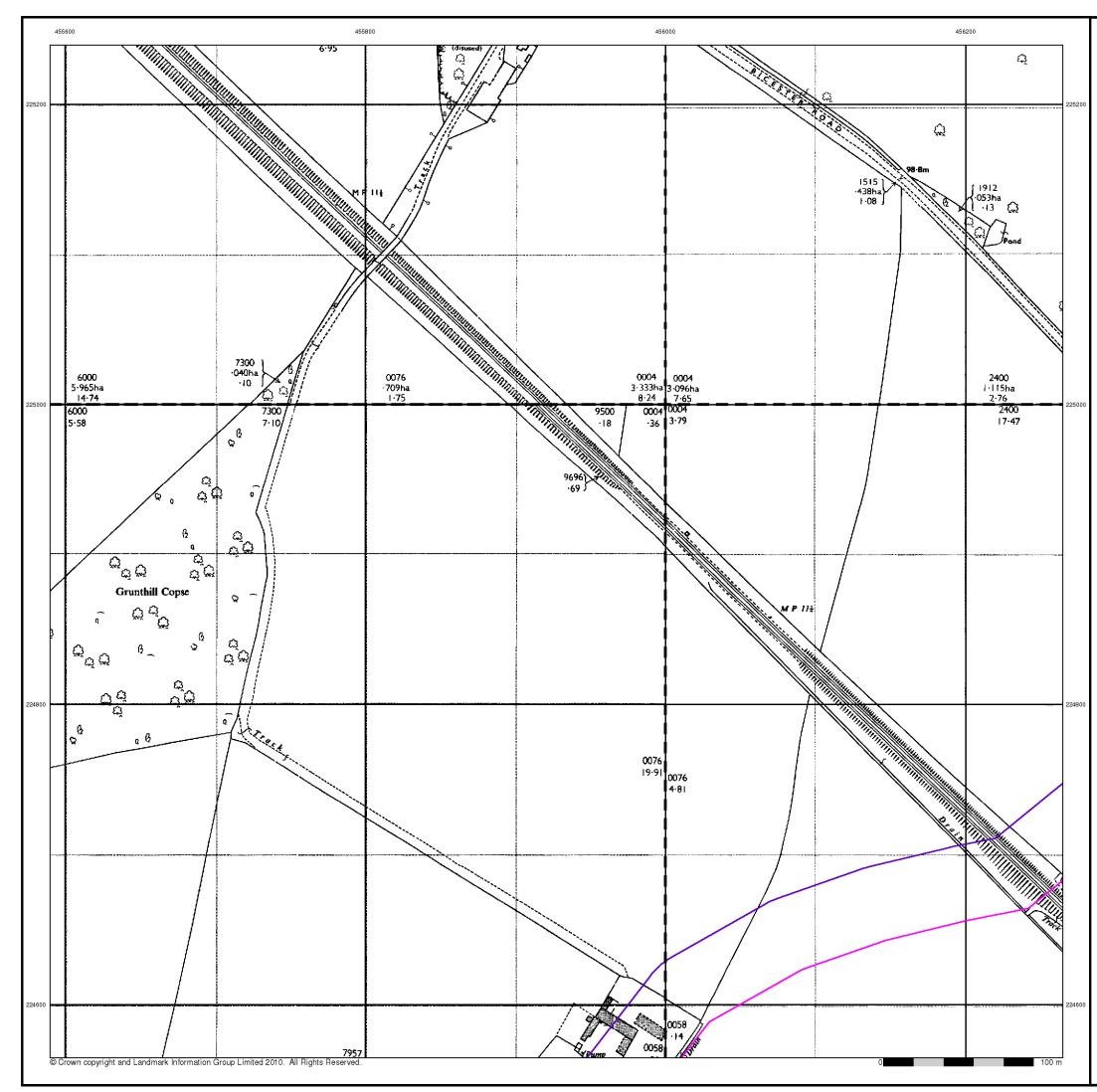
#### Site Details

Site at, Bicester, Oxfordshire



0844 844 9952 0844 844 9951 www.envirocheck.co.uk

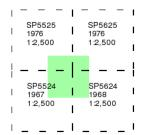
Tel: Fax:



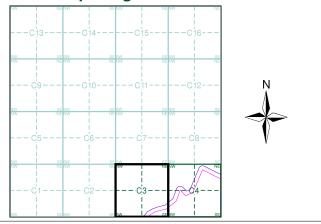
## Ordnance Survey Plan Published 1967 - 1976 Source map scale - 1:2,500

The historical maps shown were reproduced from maps predominantly held at the scale adopted for England, Wales and Scotland in the 1840's. In 1854 the 1:2,500 scale was adopted for mapping urban areas and by 1896 it covered the whole of what were considered to be the cultivated parts of Great Britain. The published date given below is often some years later than the surveyed date. Before 1938, all OS maps were based on the Cassini Projection, with independent surveys of a single county or group of counties, giving rise to significant inaccuracies in outlying areas.

#### Map Name(s) and Date(s)



### Historical Map - Segment C3



#### **Order Details**

Order Number:	31544761_1_1
Customer Ref:	UA001881
National Grid Reference:	456330, 224990
Slice:	С
Site Area (Ha):	395.55
Search Buffer (m):	50

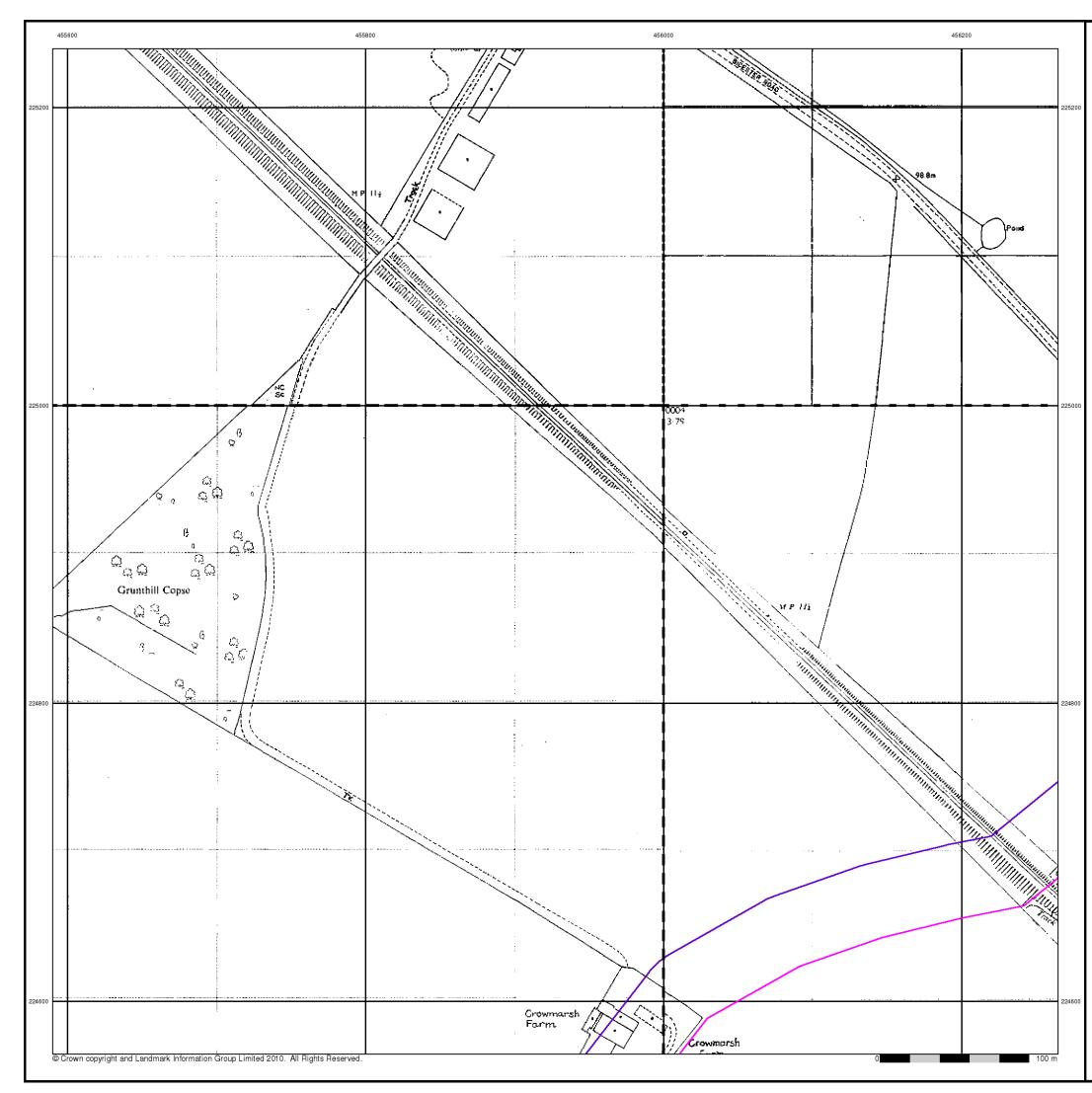
#### Site Details

Site at, Bicester, Oxfordshire



0844 844 9952 0844 844 9951 www.envirocheck.co.uk

Tel: Fax:



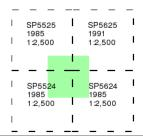
## **Additional SIMs**

#### Published 1985 - 1991

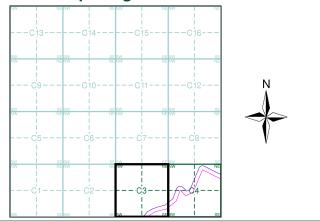
## Source map scale - 1:2,500

The SIM cards (Ordnance Survey's `Survey of Information on Microfilm') are further, minor editions of mapping which were produced and published in between the main editions as an area was updated. They date from 1947 to 1994, and contain detailed information on buildings, roads and land-use. These maps were produced at both 1:2,500 and 1:1,250 scales.

### Map Name(s) and Date(s)



#### **Historical Map - Segment C3**



#### **Order Details**

Order Number:	31544761_1_1
Customer Ref:	UA001881
National Grid Reference:	456330, 224990
Slice:	С
Site Area (Ha):	395.55
Search Buffer (m):	50

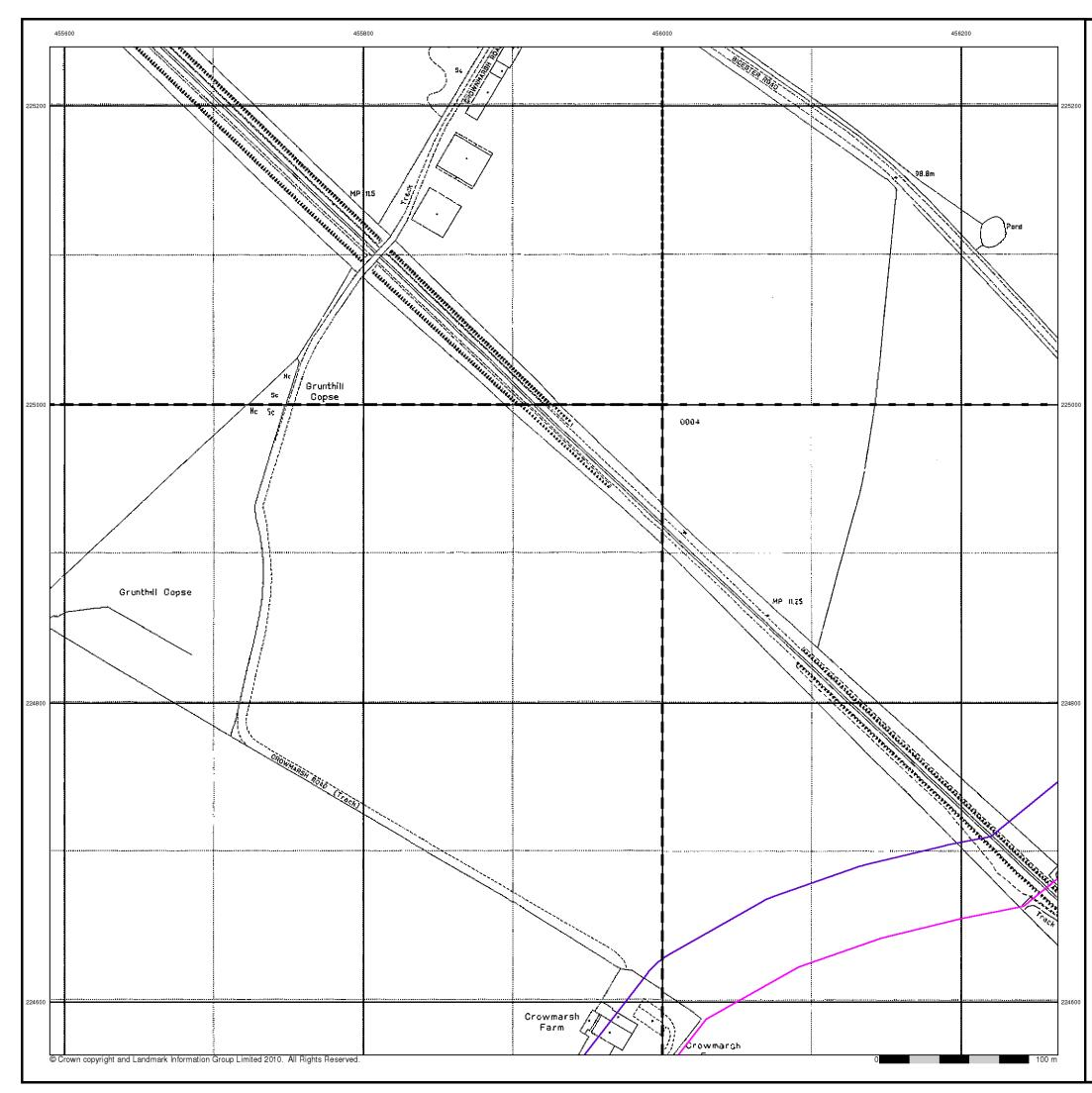
#### Site Details

Site at, Bicester, Oxfordshire



0844 844 9952 0844 844 9951 www.envirocheck.co.uk

Tel: Fax:



## Large-Scale National Grid Data

## Published 1994

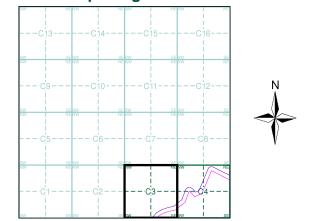
## Source map scale - 1:2,500

'Large Scale National Grid Data' superseded SIM cards (Ordnance Survey's 'Survey of Information on Microfilm') in 1992, and continued to be produced until 1999. These maps were the fore-runners of digital mapping and so provide detailed information on houses and roads, but tend to show less topographic features such as vegetation. These maps were produced at both 1:2,500 and 1:1,250 scales.

### Map Name(s) and Date(s)

_	—	_		_	_	_
T	SP5		Т	SP5		I
T	1994 1:2,5		Т	199 1:2,		I
I						I
_	_	-		-	_	_
T	SP5		1	SP5		I
T	1994 1:2,5		1	199 1:2,		I
1			Т			I
			•			

#### **Historical Map - Segment C3**



#### **Order Details**

Order Number:	31544761_1_1
Customer Ref:	UA001881
National Grid Reference:	456330, 224990
Slice:	С
Site Area (Ha):	395.55
Search Buffer (m):	50


#### Site Details

Site at, Bicester, Oxfordshire



0844 844 9952 0844 844 9951 www.envirocheck.co.uk

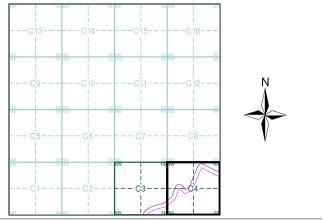
Tel: Fax:



### Historical Mapping & Photography included:

Mapping Type	Scale	Date	Pg
Oxfordshire	1:2,500	1881	2
Oxfordshire	1:2,500	1899	3
Oxfordshire	1:2,500	1922	4
Ordnance Survey Plan	1:2,500	1968 - 1976	5
Additional SIMs	1:2,500	1985 - 1991	6
Large-Scale National Grid Data	1:2,500	1994	7

#### **Historical Map - Segment C4**



#### **Order Details**

 Order Number:
 31544761\_1\_1

 Customer Ref:
 UA001881

 National Grid Reference:
 456330, 224990

 Slice:
 C

 Site Area (Ha):
 395.55

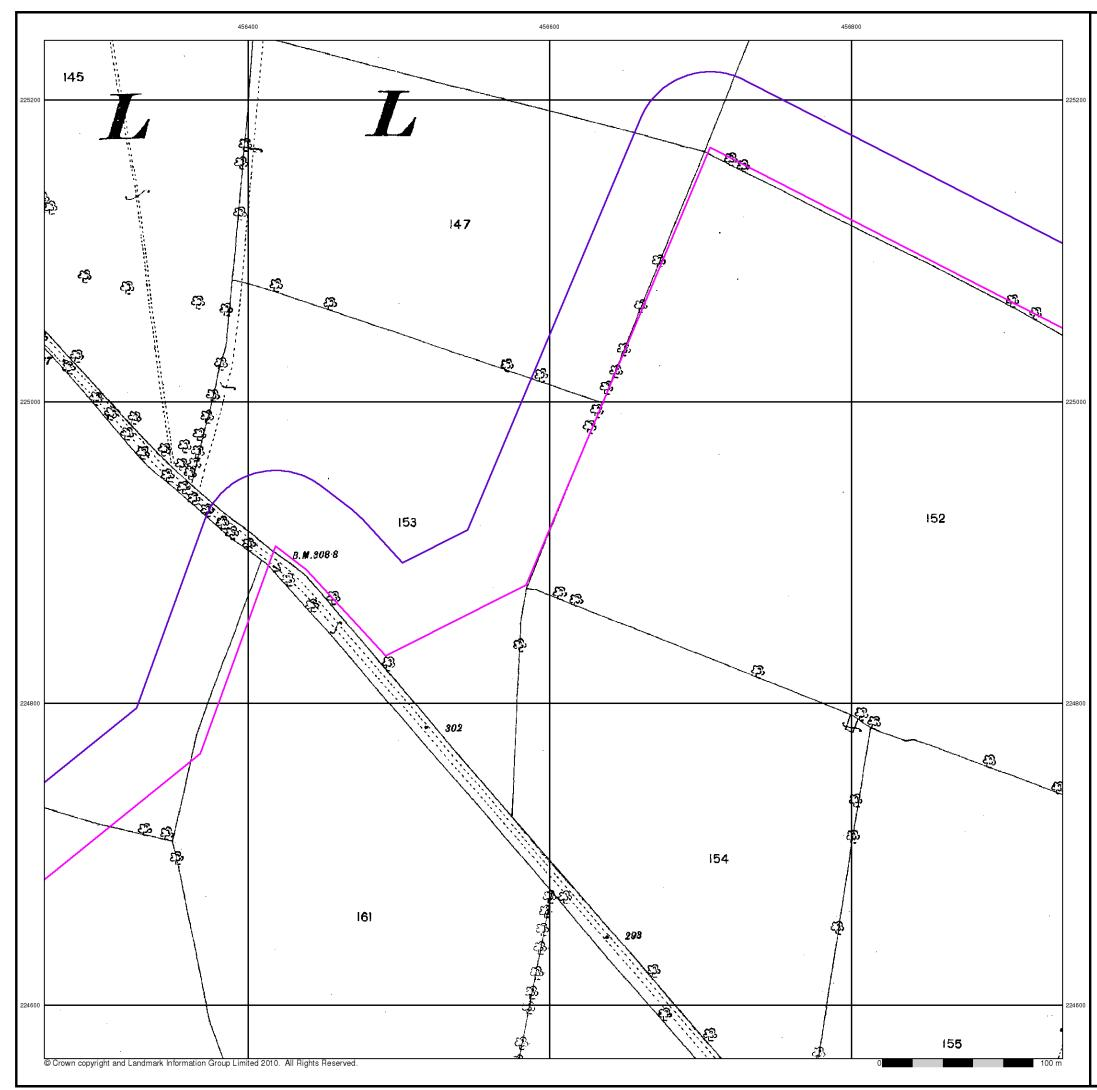
 Search Buffer (m):
 50

#### Site Details

Site at, Bicester, Oxfordshire



Tel: Fax: Web:



## 

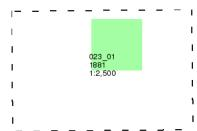
## Oxfordshire

## Published 1881

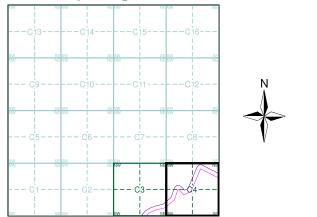
## Source map scale - 1:2,500

The historical maps shown were reproduced from maps predominantly held at the scale adopted for England, Wales and Scotland in the 1840's. In 1854 the 1:2,500 scale was adopted for mapping urban areas and by 1896 it covered the whole of what were considered to be the cultivated parts of Great Britain. The published date given below is often some years later than the surveyed date. Before 1938, all OS maps were based on the Cassini Projection, with independent surveys of a single county or group of counties, giving rise to significant inaccuracies in outlying areas.

#### Map Name(s) and Date(s)



#### **Historical Map - Segment C4**



#### **Order Details**

Order Number:	31544761_1_1
Customer Ref:	UA001881
National Grid Reference:	456330, 224990
Slice:	С
Site Area (Ha):	395.55
Search Buffer (m):	50

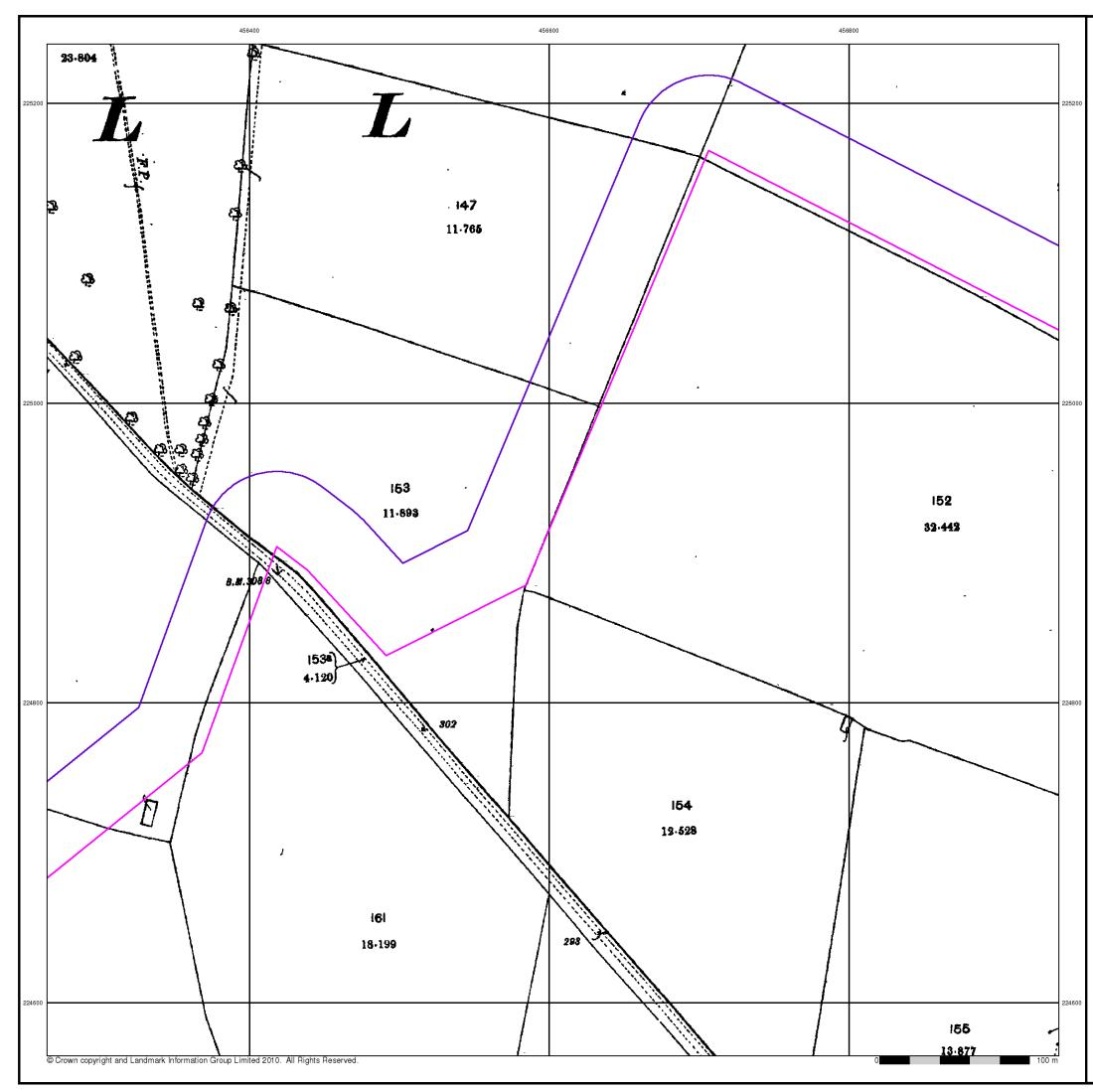
#### Site Details

Site at, Bicester, Oxfordshire



0844 844 9952 0844 844 9951 www.envirocheck.co.uk

Tel: Fax:



## 


## Oxfordshire

## Published 1899

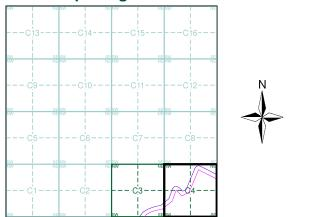
## Source map scale - 1:2,500

The historical maps shown were reproduced from maps predominantly held at the scale adopted for England, Wales and Scotland in the 1840's. In 1854 the 1:2,500 scale was adopted for mapping urban areas and by 1896 it covered the whole of what were considered to be the cultivated parts of Great Britain. The published date given below is often some years later than the surveyed date. Before 1938, all OS maps were based on the Cassini Projection, with independent surveys of a single county or group of counties, giving rise to significant inaccuracies in outlying areas.

#### Map Name(s) and Date(s)



## Historical Map - Segment C4



#### **Order Details**

Order Number:	31544761_1_1
Customer Ref:	UA001881
National Grid Reference:	456330, 224990
Slice:	С
Site Area (Ha):	395.55
Search Buffer (m):	50

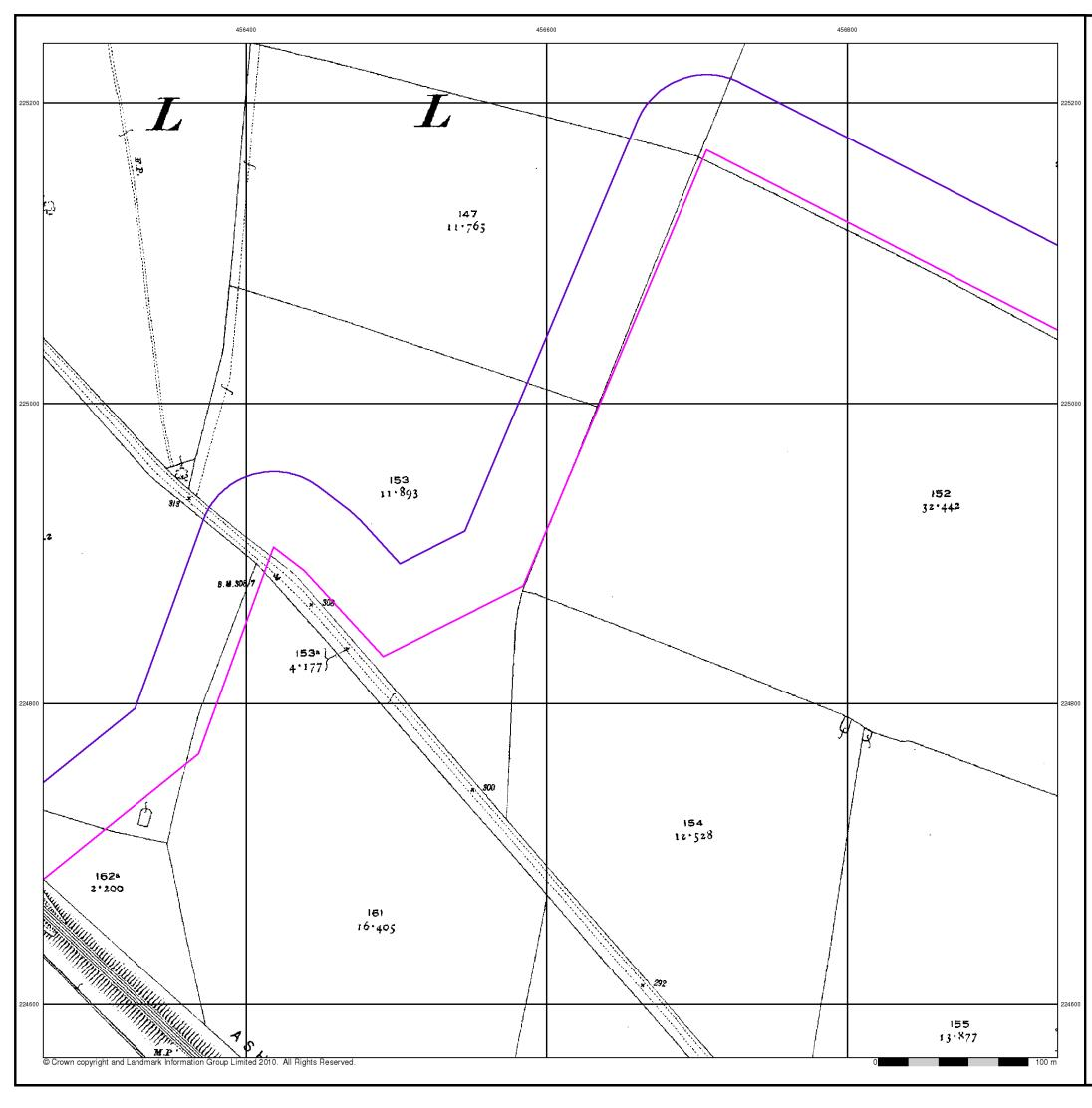
#### Site Details

Site at, Bicester, Oxfordshire



0844 844 9952 0844 844 9951 www.envirocheck.co.uk

Tel: Fax:



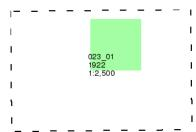
## Oxfordshire

## Published 1922

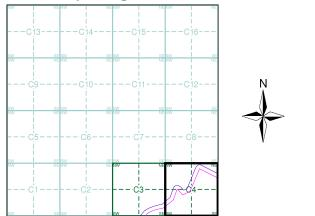
## Source map scale - 1:2,500

The historical maps shown were reproduced from maps predominantly held at the scale adopted for England, Wales and Scotland in the 1840's. In 1854 the 1:2,500 scale was adopted for mapping urban areas and by 1896 it covered the whole of what were considered to be the cultivated parts of Great Britain. The published date given below is often some years later than the surveyed date. Before 1938, all OS maps were based on the Cassini Projection, with independent surveys of a single county or group of counties, giving rise to significant inaccuracies in outlying areas.

#### Map Name(s) and Date(s)



#### **Historical Map - Segment C4**



#### **Order Details**

Order Number:	31544761_1_1
Customer Ref:	UA001881
National Grid Reference:	456330, 224990
Slice:	С
Site Area (Ha):	395.55
Search Buffer (m):	50

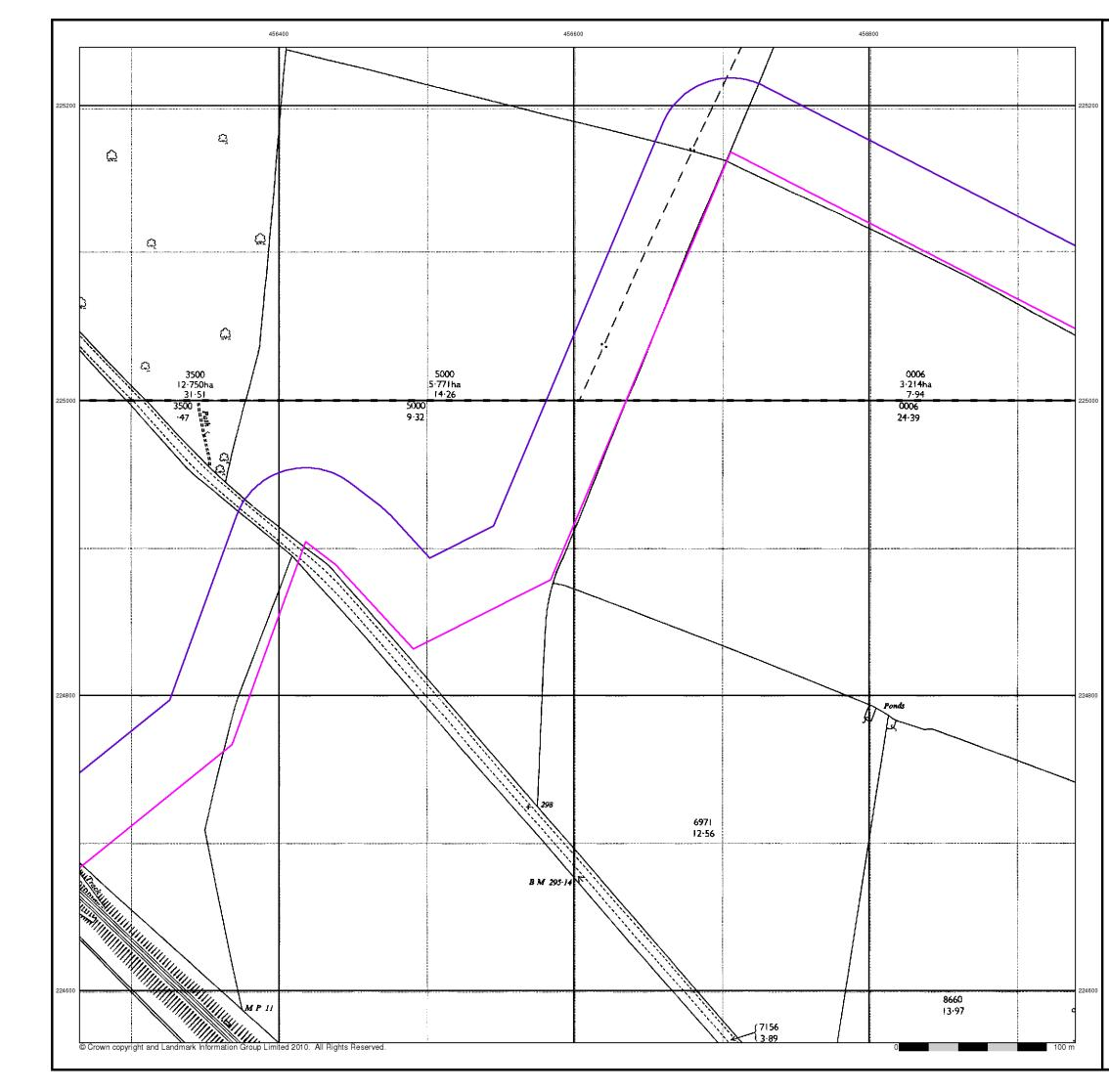
#### Site Details

Site at, Bicester, Oxfordshire



0844 844 9952 0844 844 9951 www.envirocheck.co.uk


Tel: Fax:



## Ordnance Survey Plan Published 1968 - 1976 Source map scale - 1:2,500

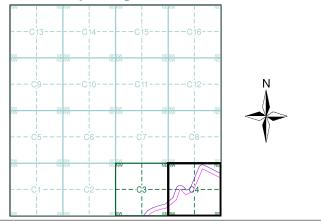
The historical maps shown were reproduced from maps predominantly held at the scale adopted for England, Wales and Scotland in the 1840's. In 1854 the 1:2,500 scale was adopted for mapping urban areas and by 1896 it covered the whole of what were considered to be the cultivated parts of Great Britain. The published date given below is often some years later than the surveyed date. Before 1938, all OS maps were based on the Cassini Projection, with independent surveys of a single county or group of counties, giving rise to significant inaccuracies in outlying areas.

### Map Name(s) and Date(s)



I \_ \_ I

#### Historical Map - Segment C4



#### **Order Details**

 Order Number:
 31544761\_1\_1

 Customer Ref:
 UA001881

 National Grid Reference:
 456330, 224990

 Slice:
 C

 Site Area (Ha):
 395.55

 Search Buffer (m):
 50

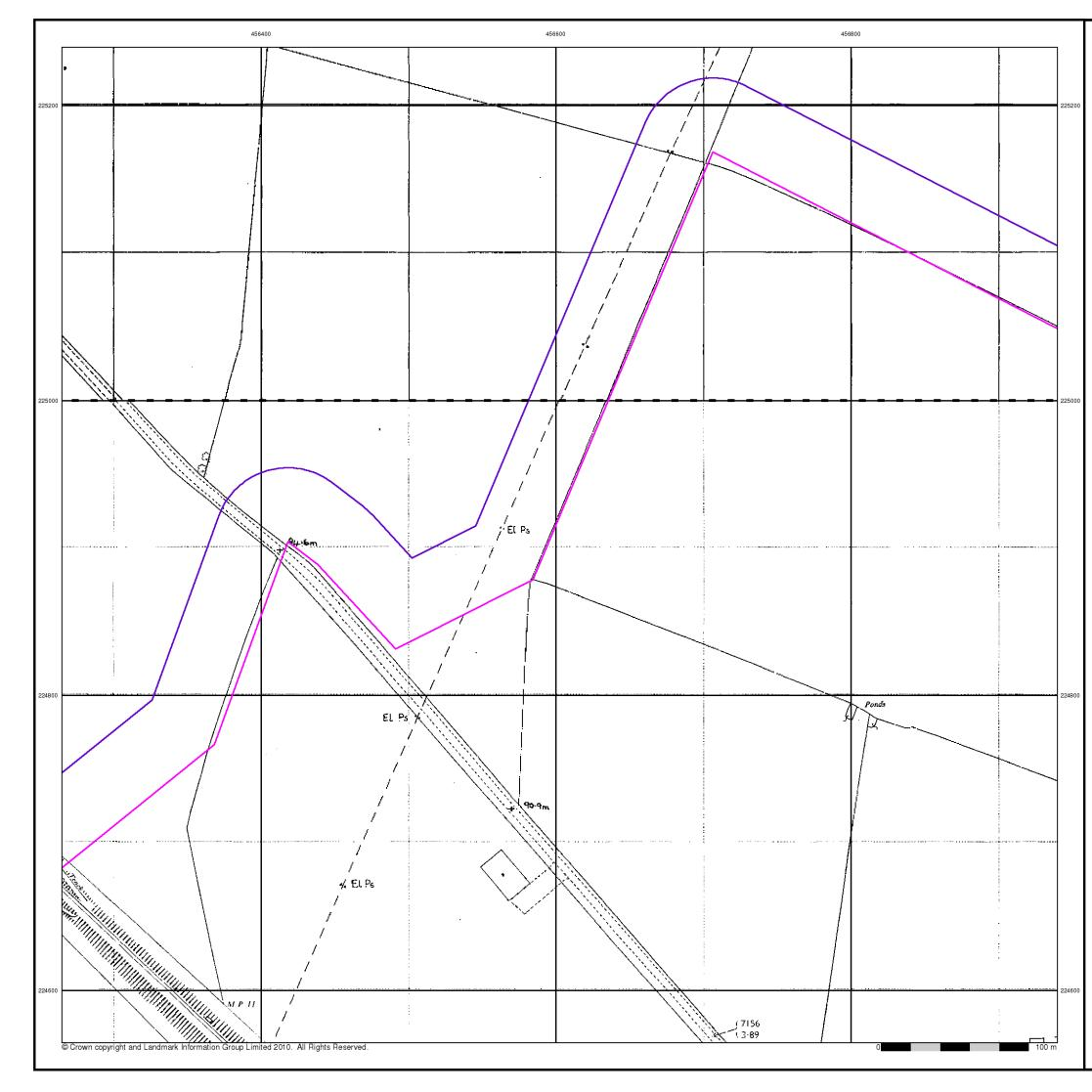
#### Site Details

Site at, Bicester, Oxfordshire



0844 844 9952 0844 844 9951 www.envirocheck.co.uk

Tel: Fax:



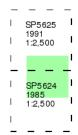
## **Additional SIMs**

## Published 1985 - 1991

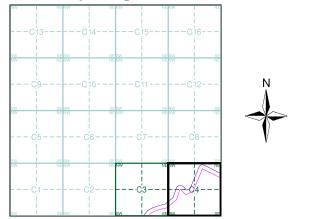
## Source map scale - 1:2,500

The SIM cards (Ordnance Survey's `Survey of Information on Microfilm') are further, minor editions of mapping which were produced and published in between the main editions as an area was updated. They date from 1947 to 1994, and contain detailed information on buildings, roads and land-use. These maps were produced at both 1:2,500 and 1:1,250 scales.

### Map Name(s) and Date(s)



## Historical Map - Segment C4



#### **Order Details**

Order Number:	31544761_1_1
Customer Ref:	UA001881
National Grid Reference:	456330, 224990
Slice:	С
Site Area (Ha):	395.55
Search Buffer (m):	50

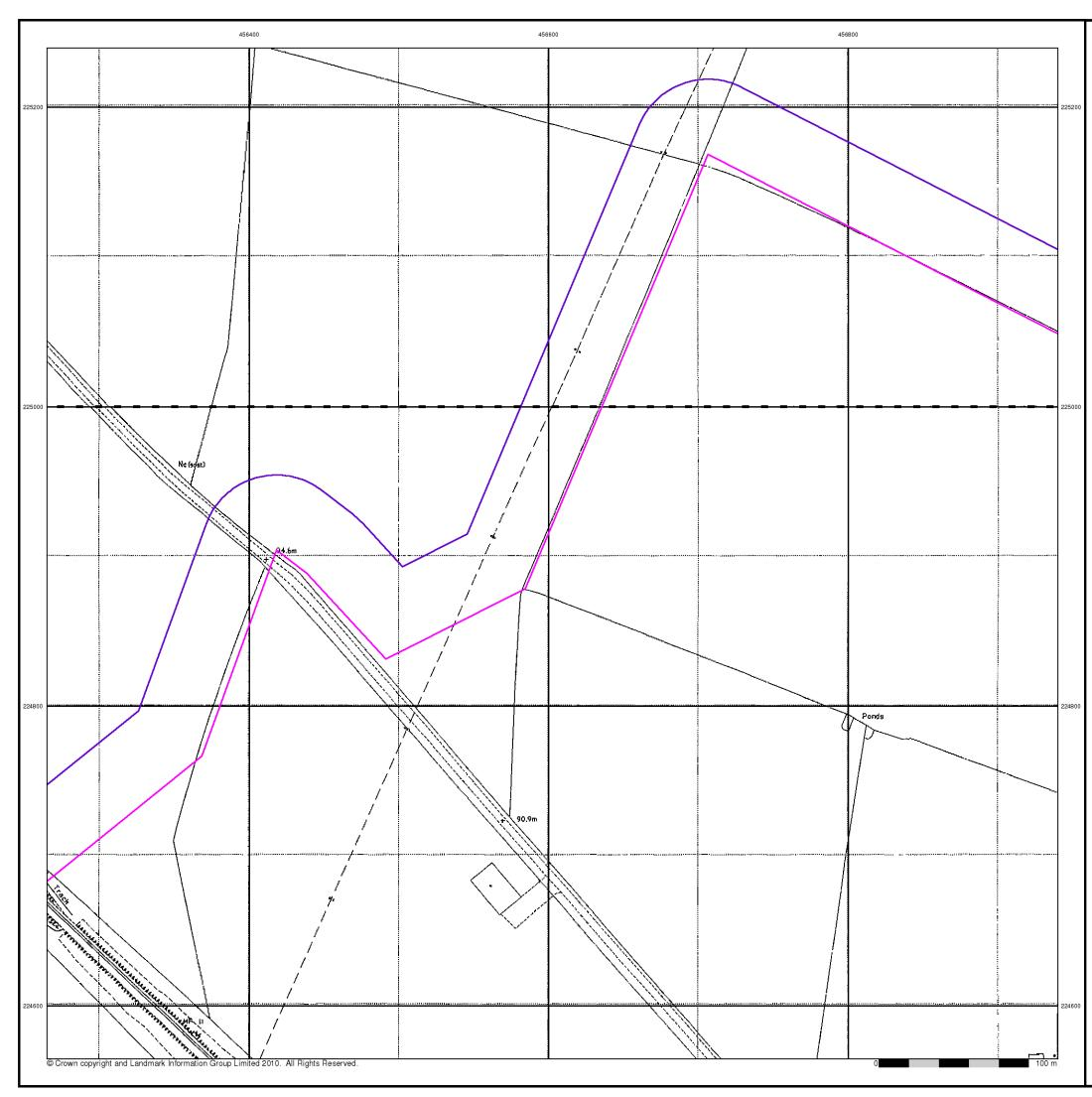
#### Site Details

Site at, Bicester, Oxfordshire



0844 844 9952 0844 844 9951 www.envirocheck.co.uk

Tel: Fax:




## Large-Scale National Grid Data

## Published 1994

## Source map scale - 1:2,500

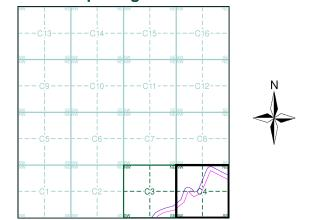
'Large Scale National Grid Data' superseded SIM cards (Ordnance Survey's 'Survey of Information on Microfilm') in 1992, and continued to be produced until 1999. These maps were the fore-runners of digital mapping and so provide detailed information on houses and roads, but tend to show less topographic features such as vegetation. These maps were produced at both 1:2,500 and 1:1,250 scales.

### Map Name(s) and Date(s)



- - - -

#### **Historical Map - Segment C4**



#### **Order Details**

 Order Number:
 31544761\_1\_1

 Customer Ref:
 UA001881

 National Grid Reference:
 456330, 224990

 Slice:
 C

 Site Area (Ha):
 395.55

 Search Buffer (m):
 50


#### Site Details

Site at, Bicester, Oxfordshire



0844 844 9952 0844 844 9951 www.envirocheck.co.uk

Tel: Fax:

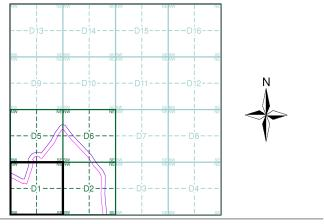


# 

## Historical Mapping & Photography included:

Mapping Type	Scale	Date	Pg
Oxfordshire	1:2,500	1881	2
Oxfordshire	1:2,500	1899	3
Oxfordshire	1:2,500	1922	4
Ordnance Survey Plan	1:2,500	1968 - 1976	5
Additional SIMs	1:2,500	1985 - 1991	6
Large-Scale National Grid Data	1:2,500	1994	7
Large-Scale National Grid Data	1:2,500	1995	8

#### Historical Map - Segment D1



#### **Order Details**

 Order Number:
 31544761\_1\_1

 Customer Ref:
 UA001881

 National Grid Reference:
 457720, 225250

 Slice:
 D

 Site Area (Ha):
 395.55

 Search Buffer (m):
 50

#### Site Details

Site at, Bicester, Oxfordshire

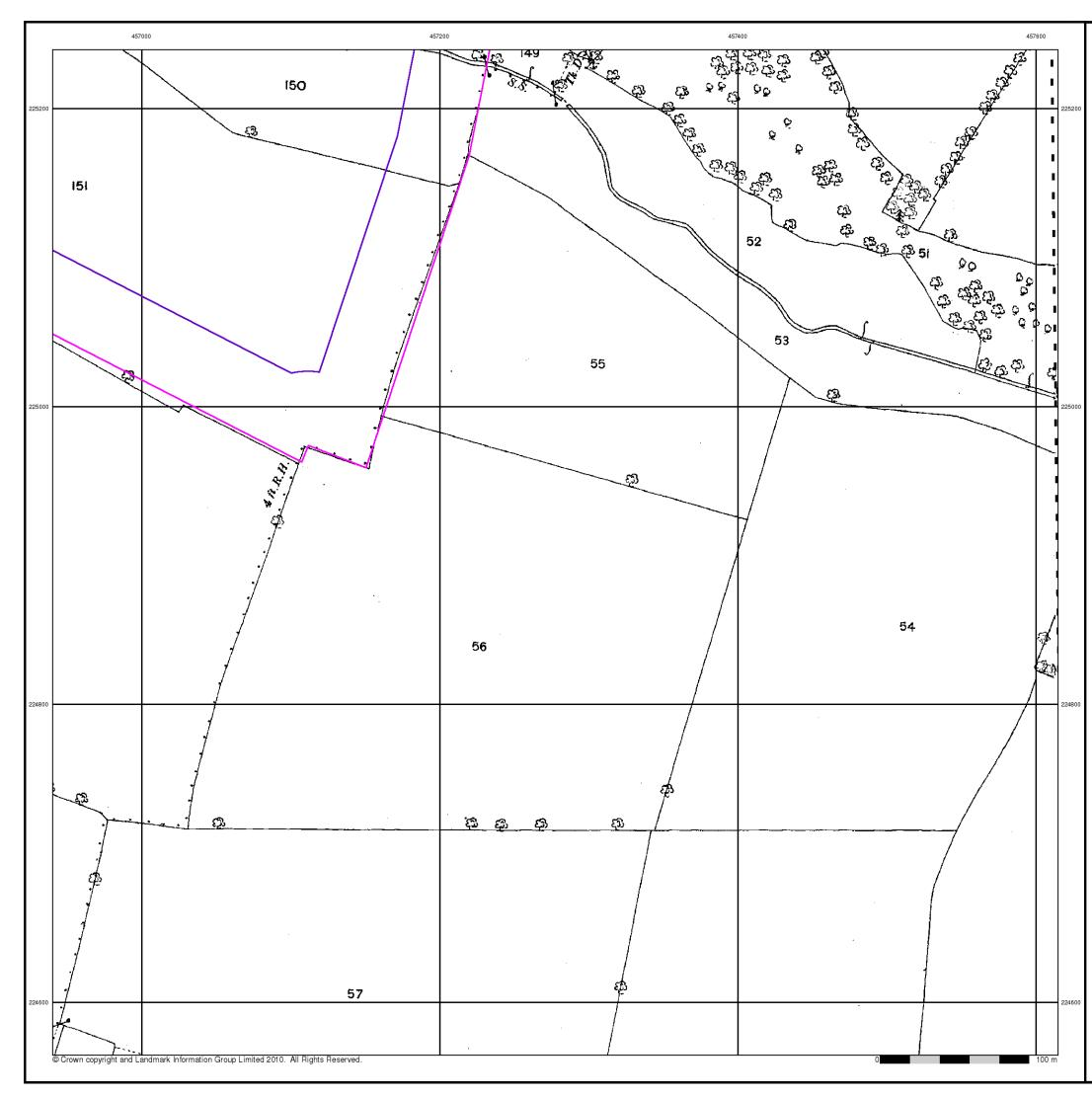


084 084

Tel:

Fax:

Web

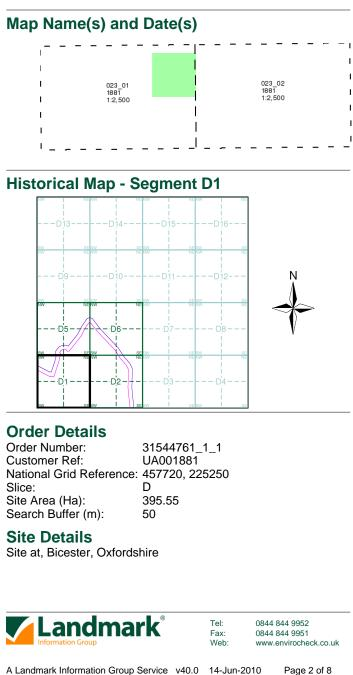


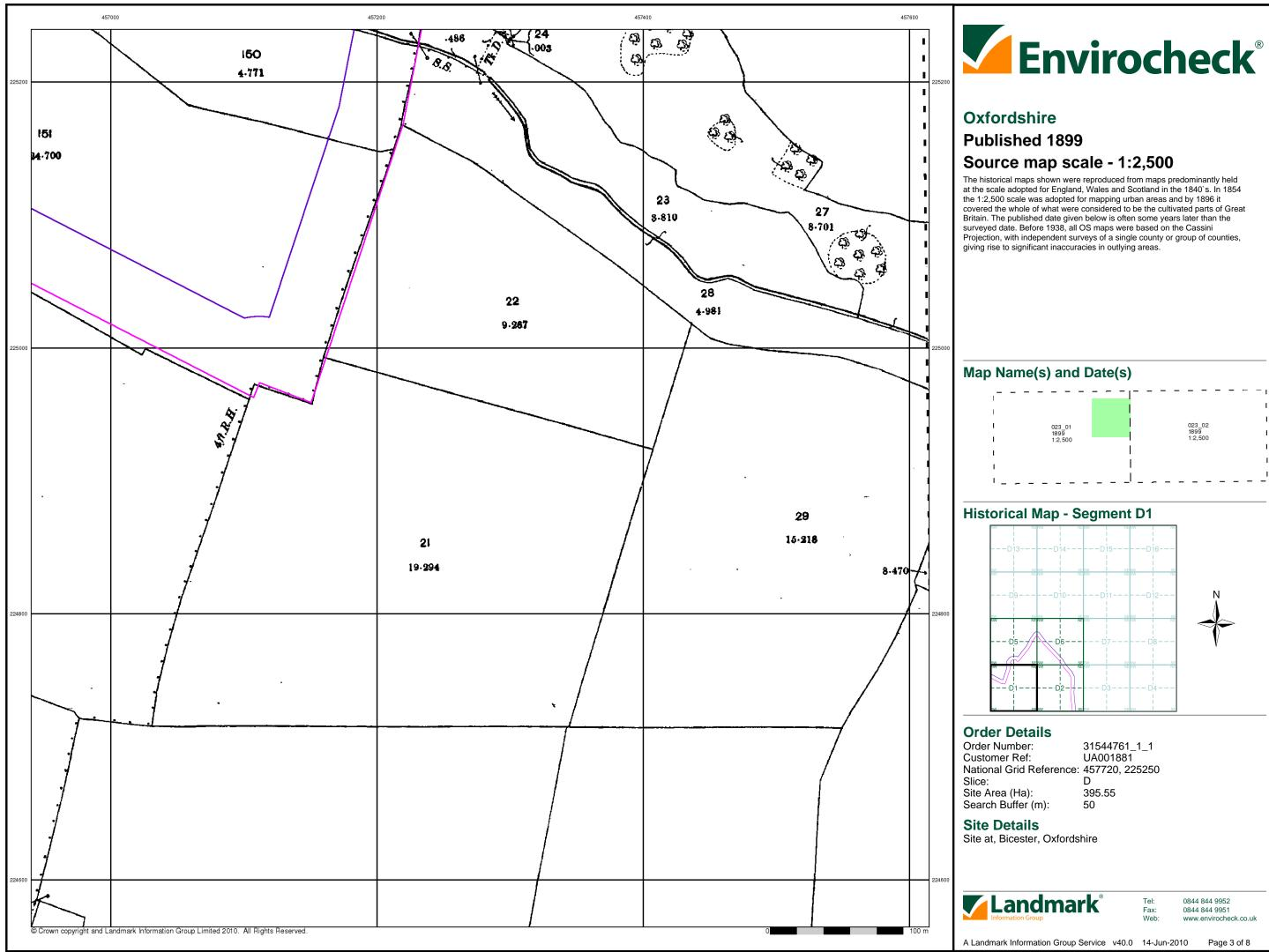
## Oxfordshire

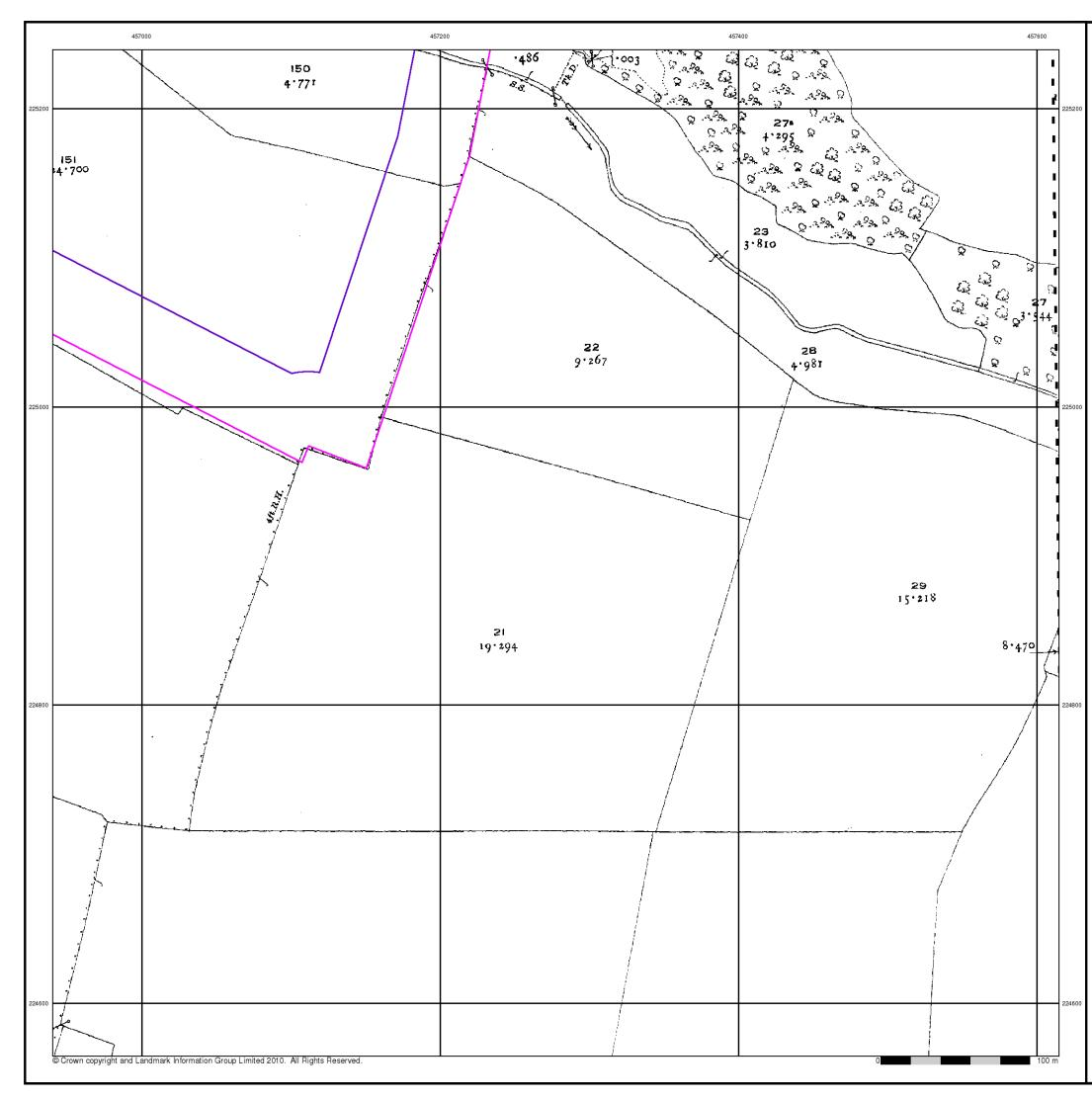
## Published 1881

## Source map scale - 1:2,500

The historical maps shown were reproduced from maps predominantly held at the scale adopted for England, Wales and Scotland in the 1840's. In 1854 the 1:2,500 scale was adopted for mapping urban areas and by 1896 it covered the whole of what were considered to be the cultivated parts of Great Britain. The published date given below is often some years later than the surveyed date. Before 1938, all OS maps were based on the Cassini Projection, with independent surveys of a single county or group of counties, giving rise to significant inaccuracies in outlying areas.





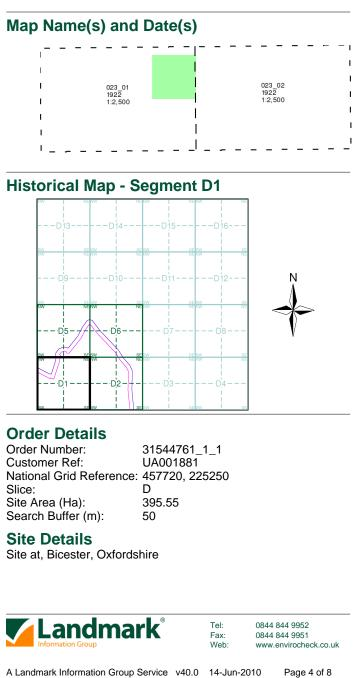


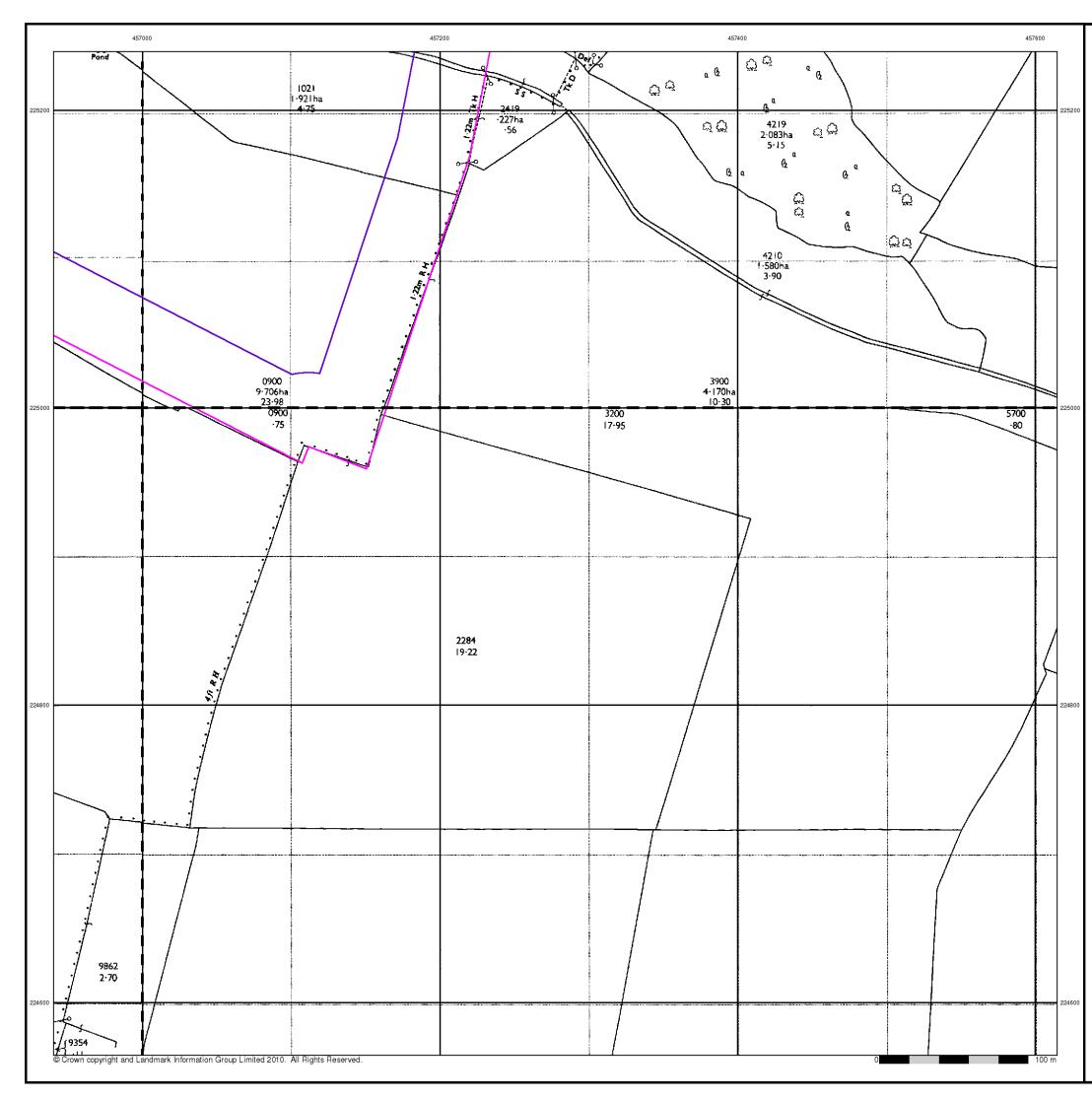
## Oxfordshire

## Published 1922

## Source map scale - 1:2,500

The historical maps shown were reproduced from maps predominantly held at the scale adopted for England, Wales and Scotland in the 1840's. In 1854 the 1:2,500 scale was adopted for mapping urban areas and by 1896 it covered the whole of what were considered to be the cultivated parts of Great Britain. The published date given below is often some years later than the surveyed date. Before 1938, all OS maps were based on the Cassini Projection, with independent surveys of a single county or group of counties, giving rise to significant inaccuracies in outlying areas.

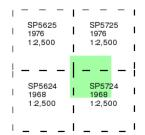




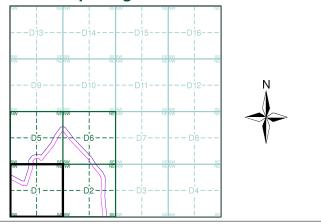
# Ordnance Survey Plan Published 1968 - 1976 Source map scale - 1:2,500

The historical maps shown were reproduced from maps predominantly held at the scale adopted for England, Wales and Scotland in the 1840's. In 1854 the 1:2,500 scale was adopted for mapping urban areas and by 1896 it covered the whole of what were considered to be the cultivated parts of Great Britain. The published date given below is often some years later than the surveyed date. Before 1938, all OS maps were based on the Cassini Projection, with independent surveys of a single county or group of counties, giving rise to significant inaccuracies in outlying areas.

#### Map Name(s) and Date(s)



### Historical Map - Segment D1



#### **Order Details**

 Order Number:
 31544761\_1\_1

 Customer Ref:
 UA001881

 National Grid Reference:
 457720, 225250

 Slice:
 D

 Site Area (Ha):
 395.55

 Search Buffer (m):
 50

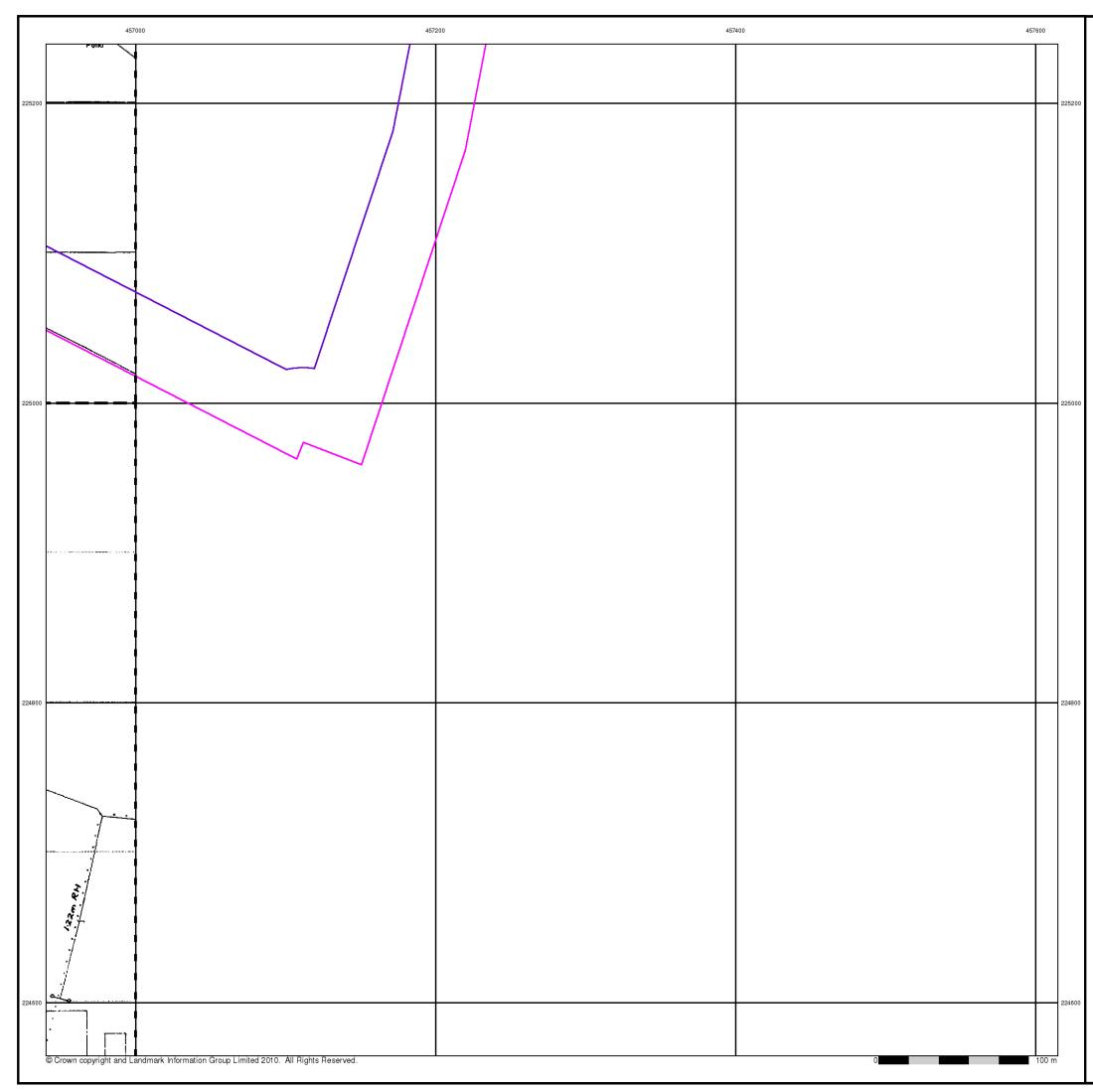
#### Site Details

Site at, Bicester, Oxfordshire



0844 844 9952 0844 844 9951 www.envirocheck.co.uk

Tel: Fax:




# **Additional SIMs**

#### Published 1985 - 1991

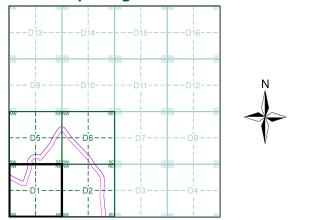
## Source map scale - 1:2,500

The SIM cards (Ordnance Survey's `Survey of Information on Microfilm') are further, minor editions of mapping which were produced and published in between the main editions as an area was updated. They date from 1947 to 1994, and contain detailed information on buildings, roads and land-use. These maps were produced at both 1:2,500 and 1:1,250 scales.

### Map Name(s) and Date(s)



#### Historical Map - Segment D1



#### **Order Details**

 Order Number:
 31544761\_1\_1

 Customer Ref:
 UA001881

 National Grid Reference:
 457720, 225250

 Slice:
 D

 Site Area (Ha):
 395.55

 Search Buffer (m):
 50

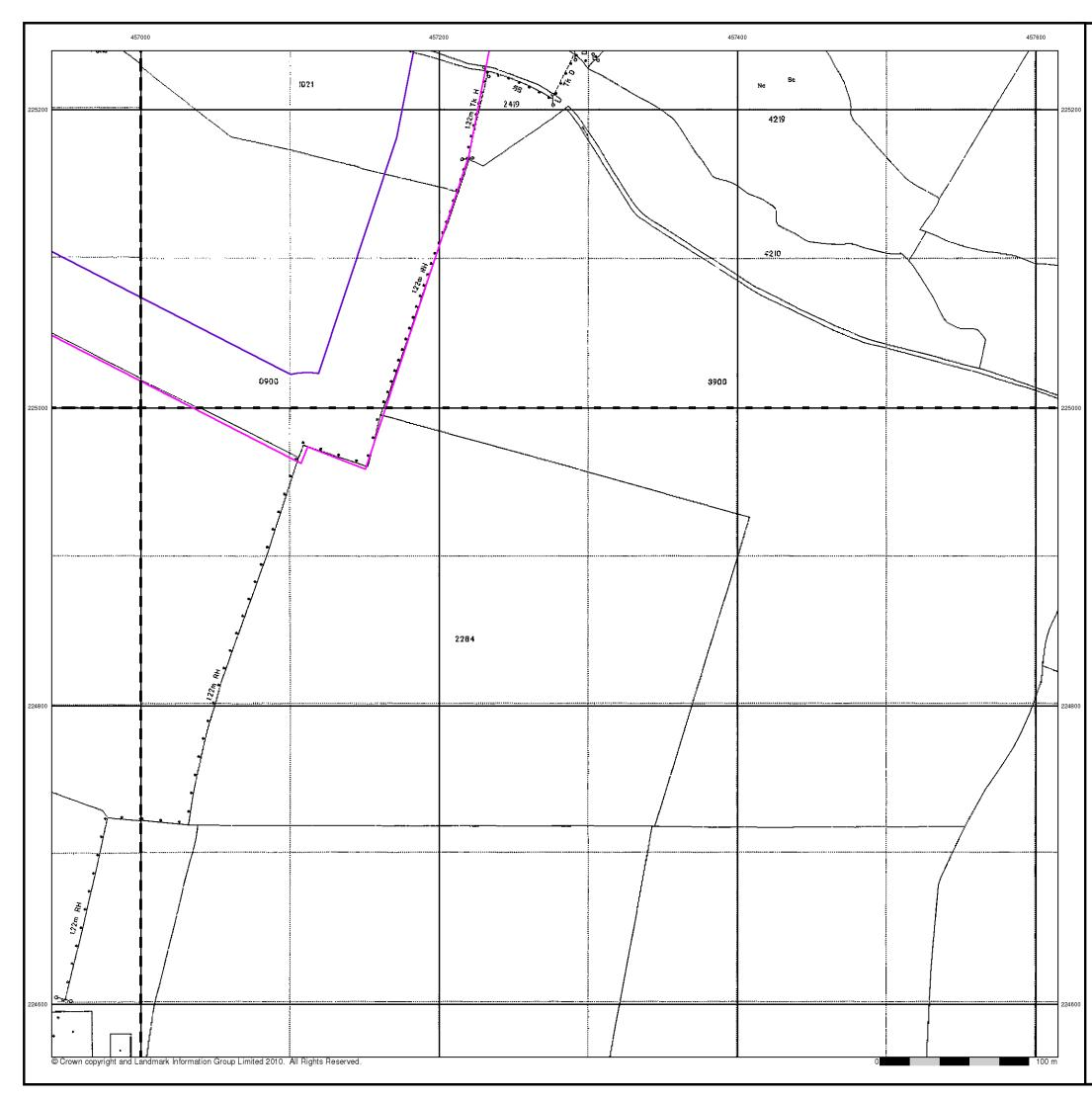
#### Site Details

Site at, Bicester, Oxfordshire



0844 844 9952 0844 844 9951 www.envirocheck.co.uk

Tel: Fax:



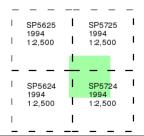
# Large-Scale National Grid Data

# Published 1994

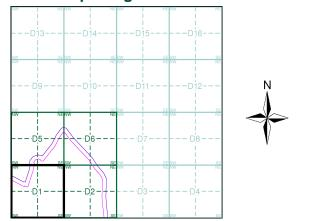
# Source map scale - 1:2,500

'Large Scale National Grid Data' superseded SIM cards (Ordnance Survey's 'Survey of Information on Microfilm') in 1992, and continued to be produced until 1999. These maps were the fore-runners of digital mapping and so provide detailed information on houses and roads, but tend to show less topographic features such as vegetation. These maps were produced at both 1:2,500 and 1:1,250 scales.

### Map Name(s) and Date(s)



#### Historical Map - Segment D1



#### **Order Details**

 Order Number:
 31544761\_1\_1

 Customer Ref:
 UA001881

 National Grid Reference:
 457720, 225250

 Slice:
 D

 Site Area (Ha):
 395.55

 Search Buffer (m):
 50

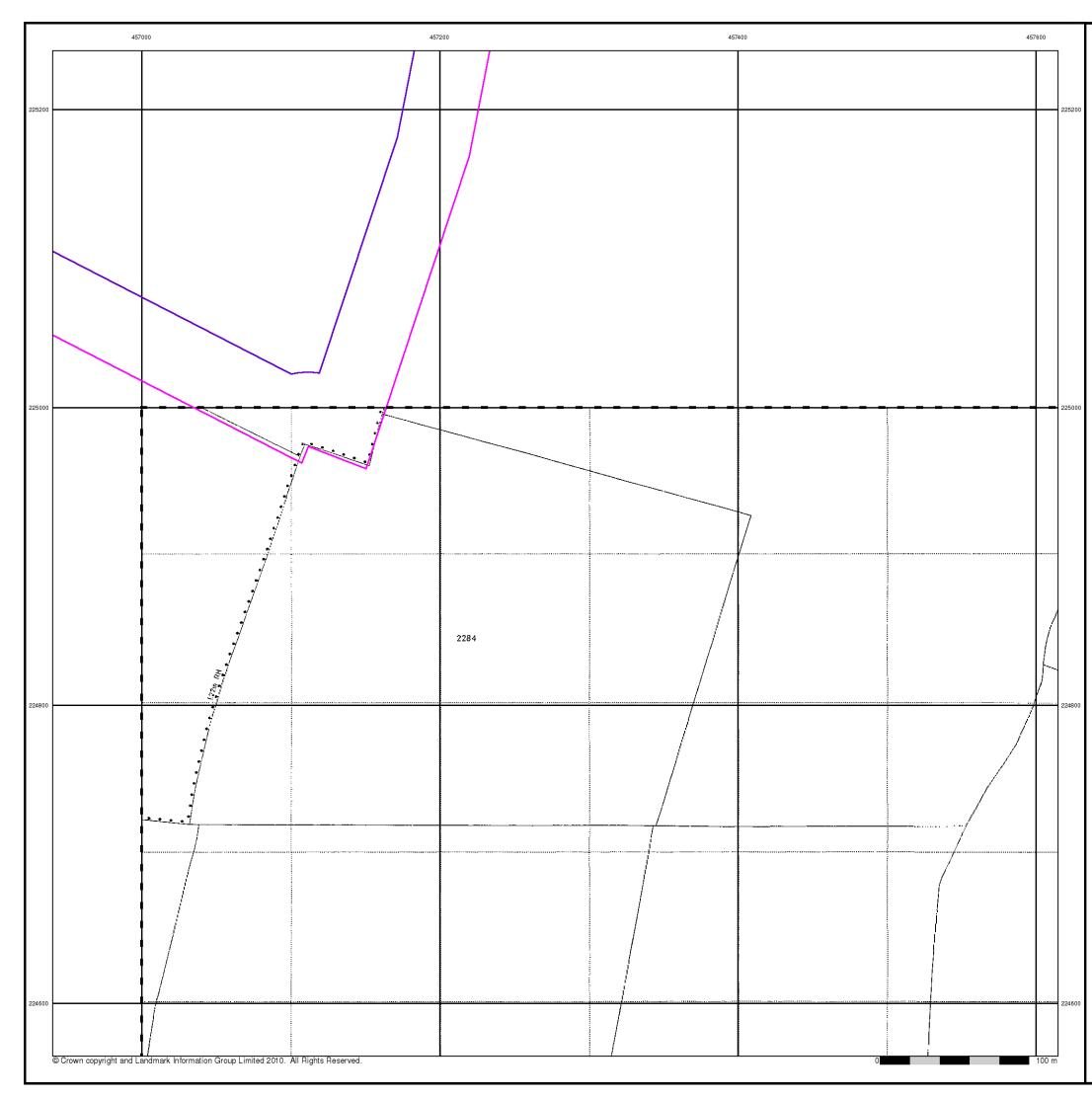
#### Site Details

Site at, Bicester, Oxfordshire



0844 844 9952 0844 844 9951 www.envirocheck.co.uk

Tel: Fax:



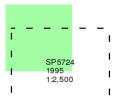
# Large-Scale National Grid Data

## Published 1995

# Source map scale - 1:2,500

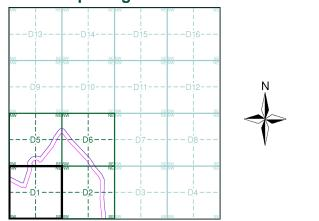
'Large Scale National Grid Data' superseded SIM cards (Ordnance Survey's 'Survey of Information on Microfilm') in 1992, and continued to be produced until 1999. These maps were the fore-runners of digital mapping and so provide detailed information on houses and roads, but tend to show less topographic features such as vegetation. These maps were produced at both 1:2,500 and 1:1,250 scales.

### Map Name(s) and Date(s)



L \_ \_ \_ \_ \_ \_

## Historical Map - Segment D1



#### **Order Details**

 Order Number:
 31544761\_1\_1

 Customer Ref:
 UA001881

 National Grid Reference:
 457720, 225250

 Slice:
 D

 Site Area (Ha):
 395.55

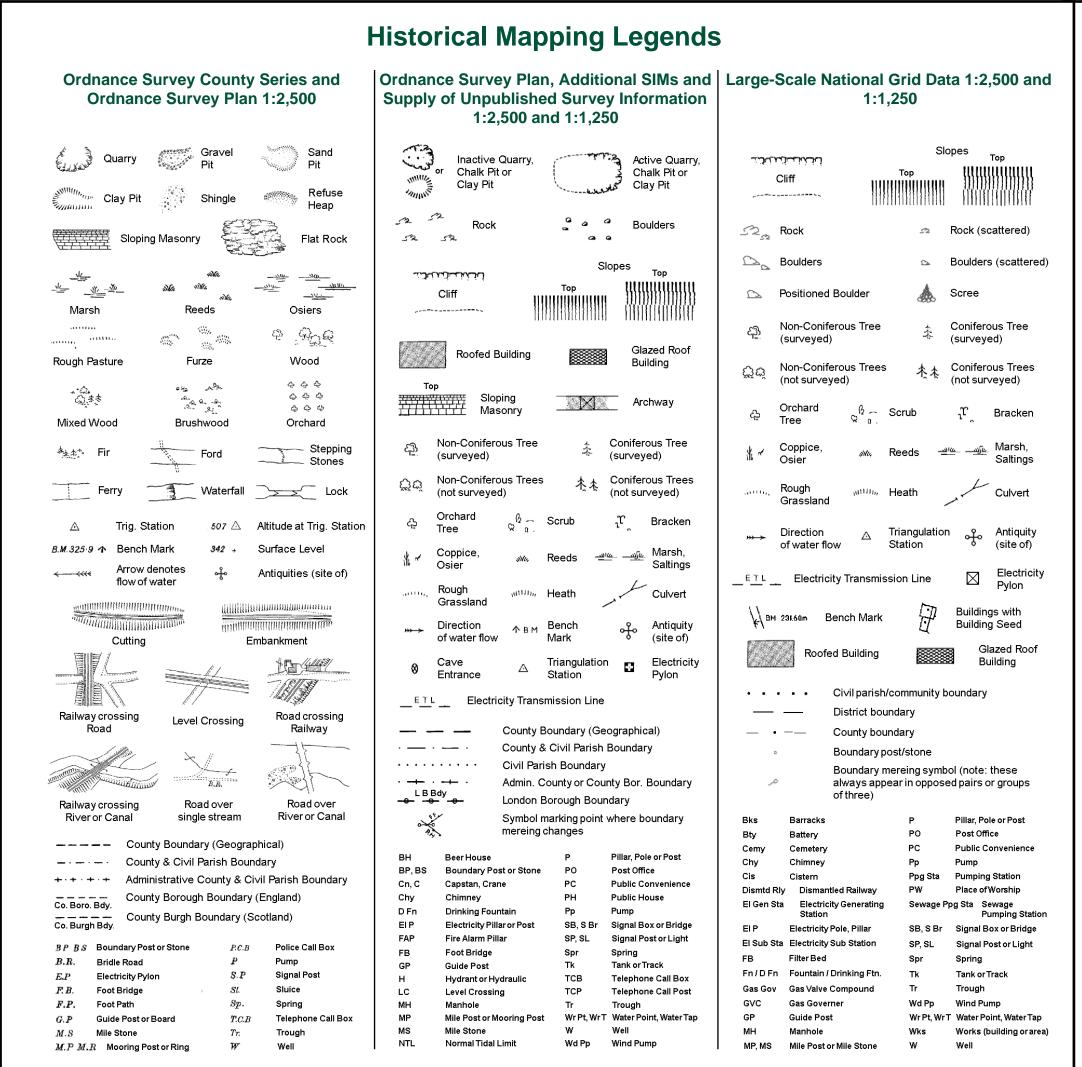
 Search Buffer (m):
 50

#### Site Details

Site at, Bicester, Oxfordshire



Tel: 0 Fax: 0 Web: w

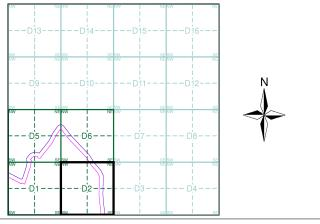


# 

### Historical Mapping & Photography included:

Mapping Type	Scale	Date	Pg
Oxfordshire	1:2,500	1881	2
Oxfordshire	1:2,500	1899	3
Oxfordshire	1:2,500	1922	4
Ordnance Survey Plan	1:2,500	1968 - 1976	5
Additional SIMs	1:2,500	1990 - 1991	6
Additional SIMs	1:2,500	1993	7
Large-Scale National Grid Data	1:2,500	1994	8
Large-Scale National Grid Data	1:2,500	1995 - 1996	9
Large-Scale National Grid Data	1:2,500	1996	10
Large-Scale National Grid Data	1:2,500	1996	11

#### Historical Map - Segment D2



#### **Order Details**

 Order Number:
 31544761\_1\_1

 Customer Ref:
 UA001881

 National Grid Reference:
 457720, 225250

 Slice:
 D

 Site Area (Ha):
 395.55

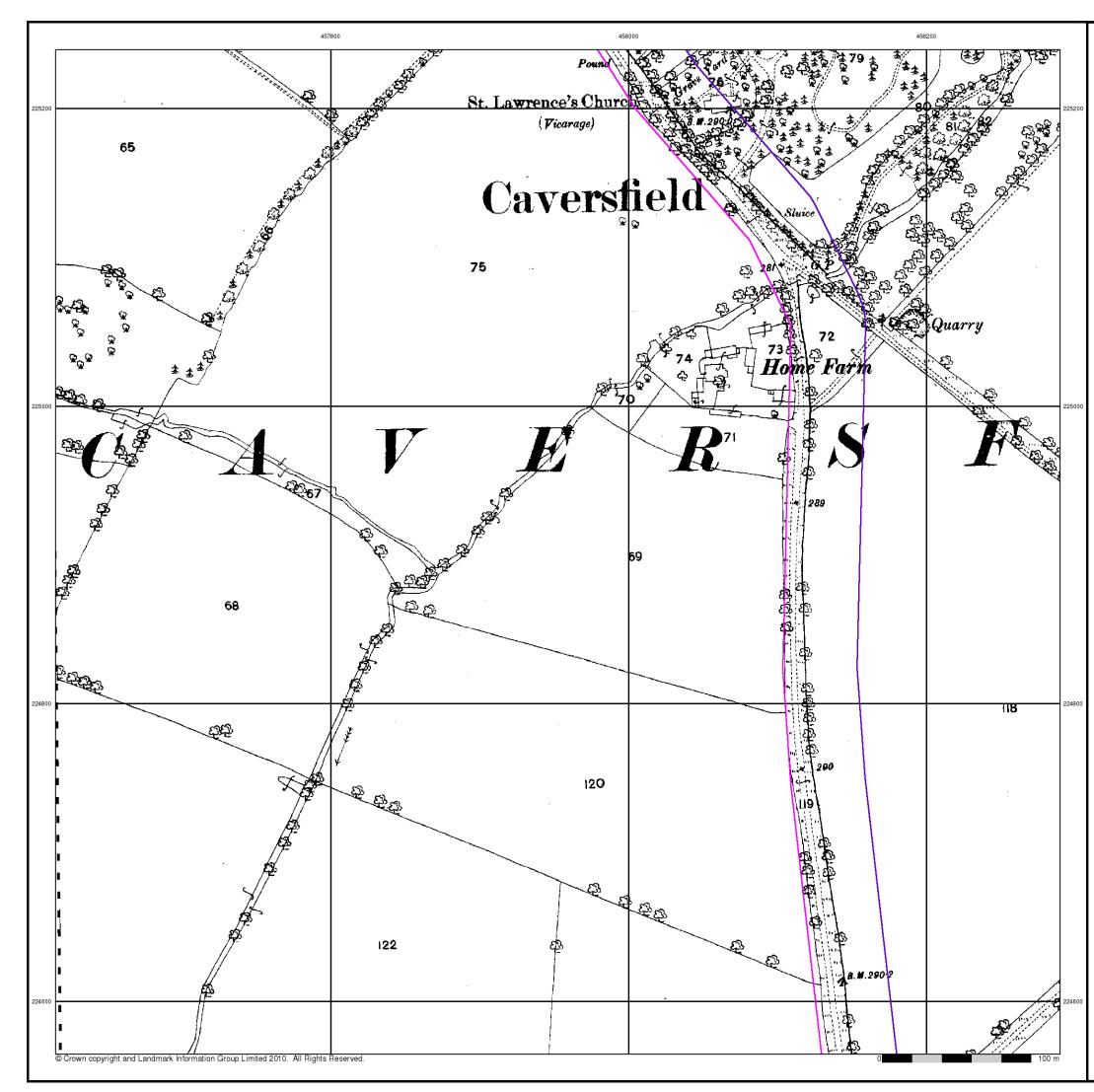
 Search Buffer (m):
 50

#### Site Details

Site at, Bicester, Oxfordshire



Tel: Fax: Web:



### Oxfordshire

# Published 1881

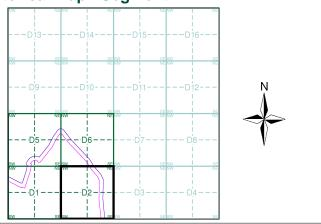
# Source map scale - 1:2,500

The historical maps shown were reproduced from maps predominantly held at the scale adopted for England, Wales and Scotland in the 1840's. In 1854 the 1:2,500 scale was adopted for mapping urban areas and by 1896 it covered the whole of what were considered to be the cultivated parts of Great Britain. The published date given below is often some years later than the surveyed date. Before 1938, all OS maps were based on the Cassini Projection, with independent surveys of a single county or group of counties, giving rise to significant inaccuracies in outlying areas.

### Map Name(s) and Date(s)



### **Historical Map - Segment D2**



#### **Order Details**

31544761\_1\_1 UA001881 Order Number: Customer Ref: National Grid Reference: 457720, 225250 Slice: D Site Area (Ha): Search Buffer (m): 395.55 50

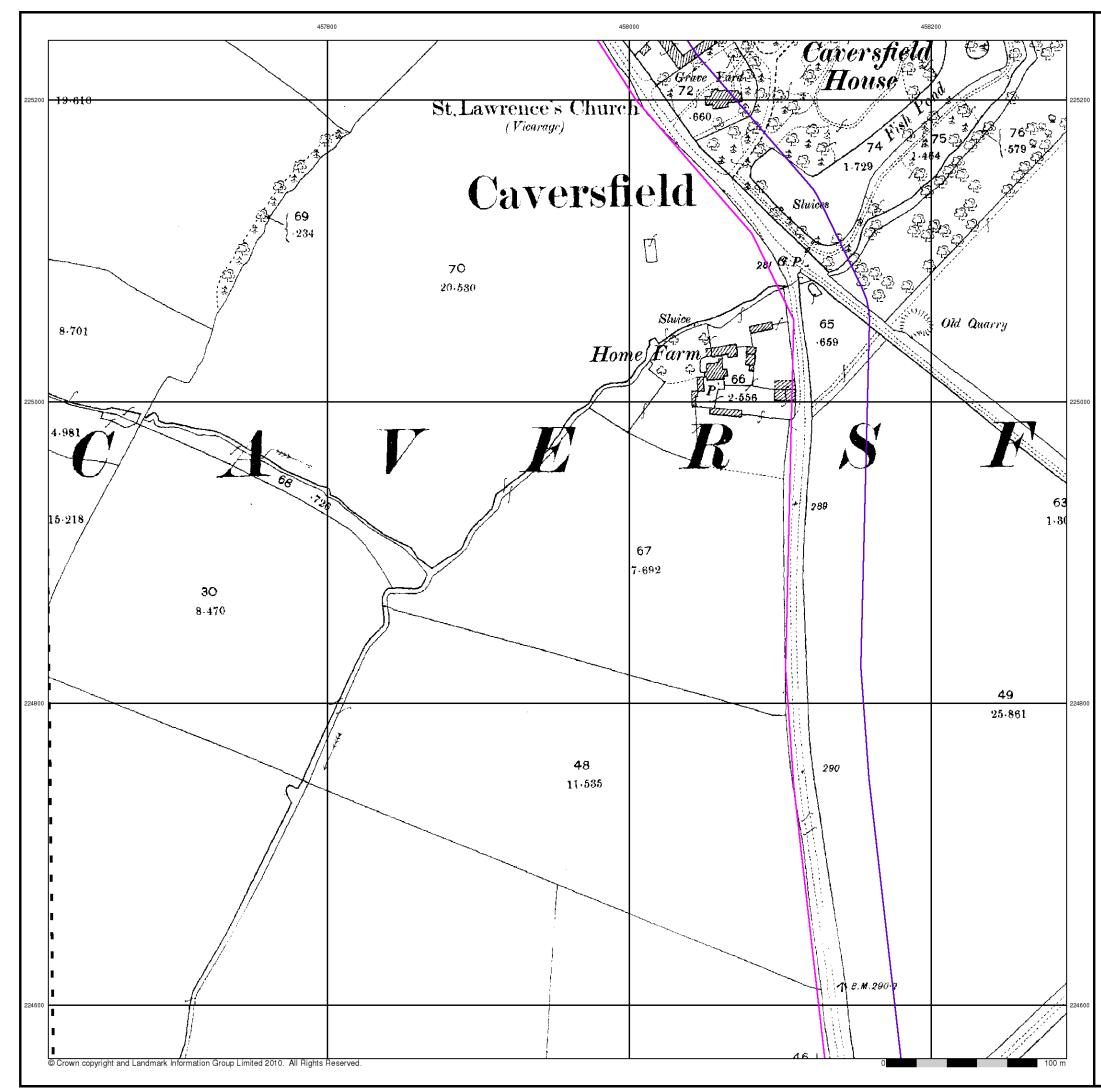
#### Site Details

Site at, Bicester, Oxfordshire



Tel: Fax:

Web



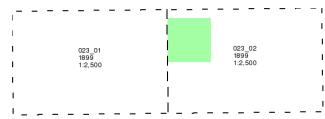
## Oxfordshire

# Published 1899

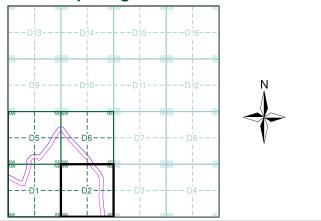
# Source map scale - 1:2,500

The historical maps shown were reproduced from maps predominantly held at the scale adopted for England, Wales and Scotland in the 1840's. In 1854 the 1:2,500 scale was adopted for mapping urban areas and by 1896 it covered the whole of what were considered to be the cultivated parts of Great Britain. The published date given below is often some years later than the surveyed date. Before 1938, all OS maps were based on the Cassini Projection, with independent surveys of a single county or group of counties, giving rise to significant inaccuracies in outlying areas.

### Map Name(s) and Date(s)



#### **Historical Map - Segment D2**



#### **Order Details**

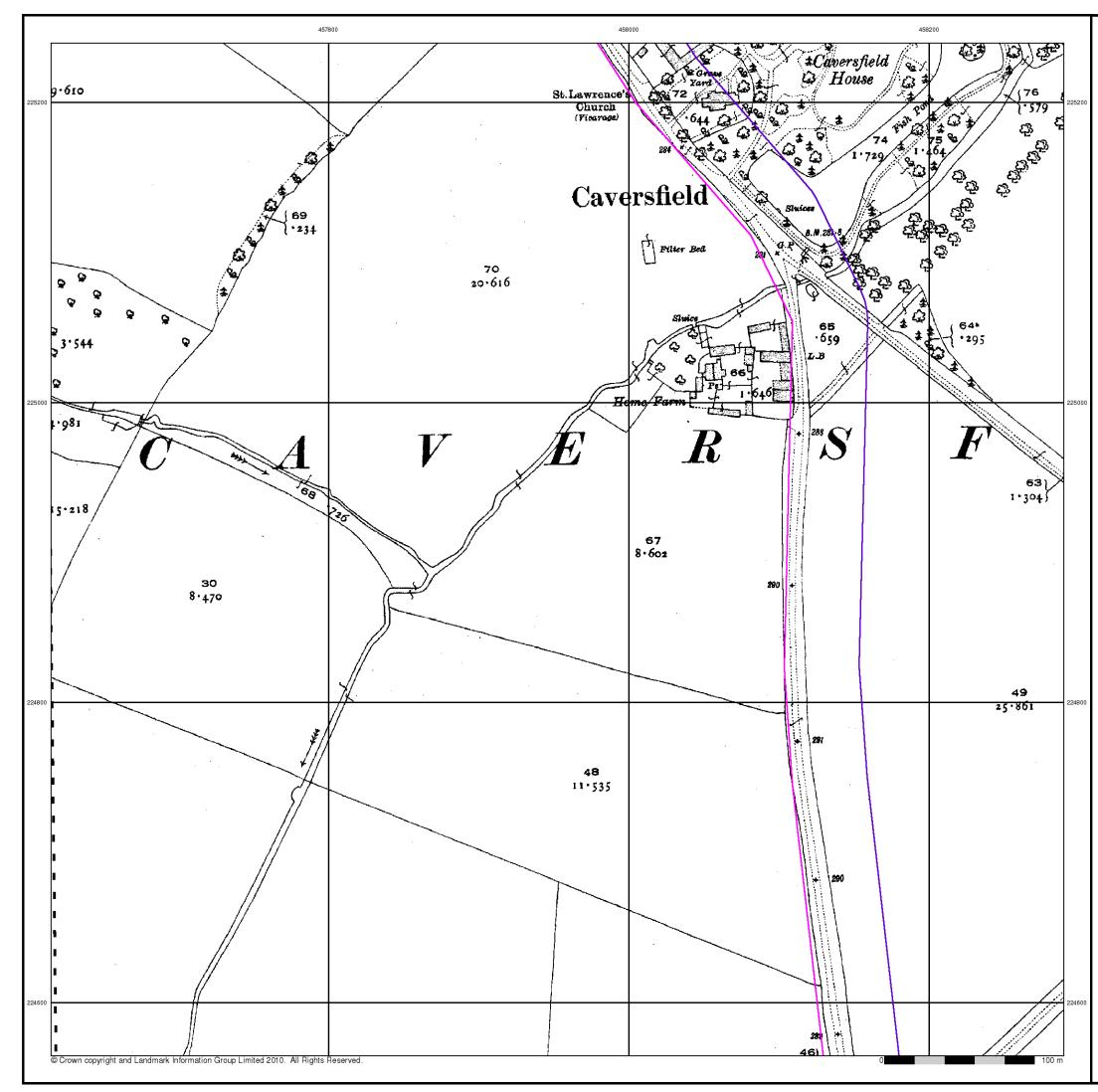
Order Number:31544761\_1\_1Customer Ref:UA001881National Grid Reference:457720, 225250Slice:DSite Area (Ha):395.55Search Buffer (m):50

#### Site Details

Site at, Bicester, Oxfordshire



Tel: Fax: Web:



## Oxfordshire

## Published 1922

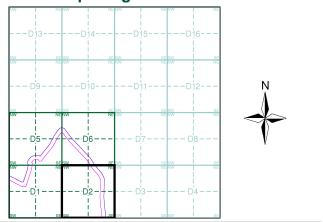
# Source map scale - 1:2,500

The historical maps shown were reproduced from maps predominantly held at the scale adopted for England, Wales and Scotland in the 1840's. In 1854 the 1:2,500 scale was adopted for mapping urban areas and by 1896 it covered the whole of what were considered to be the cultivated parts of Great Britain. The published date given below is often some years later than the surveyed date. Before 1938, all OS maps were based on the Cassini Projection, with independent surveys of a single county or group of counties, giving rise to significant inaccuracies in outlying areas.

#### Map Name(s) and Date(s)



#### **Historical Map - Segment D2**



#### **Order Details**

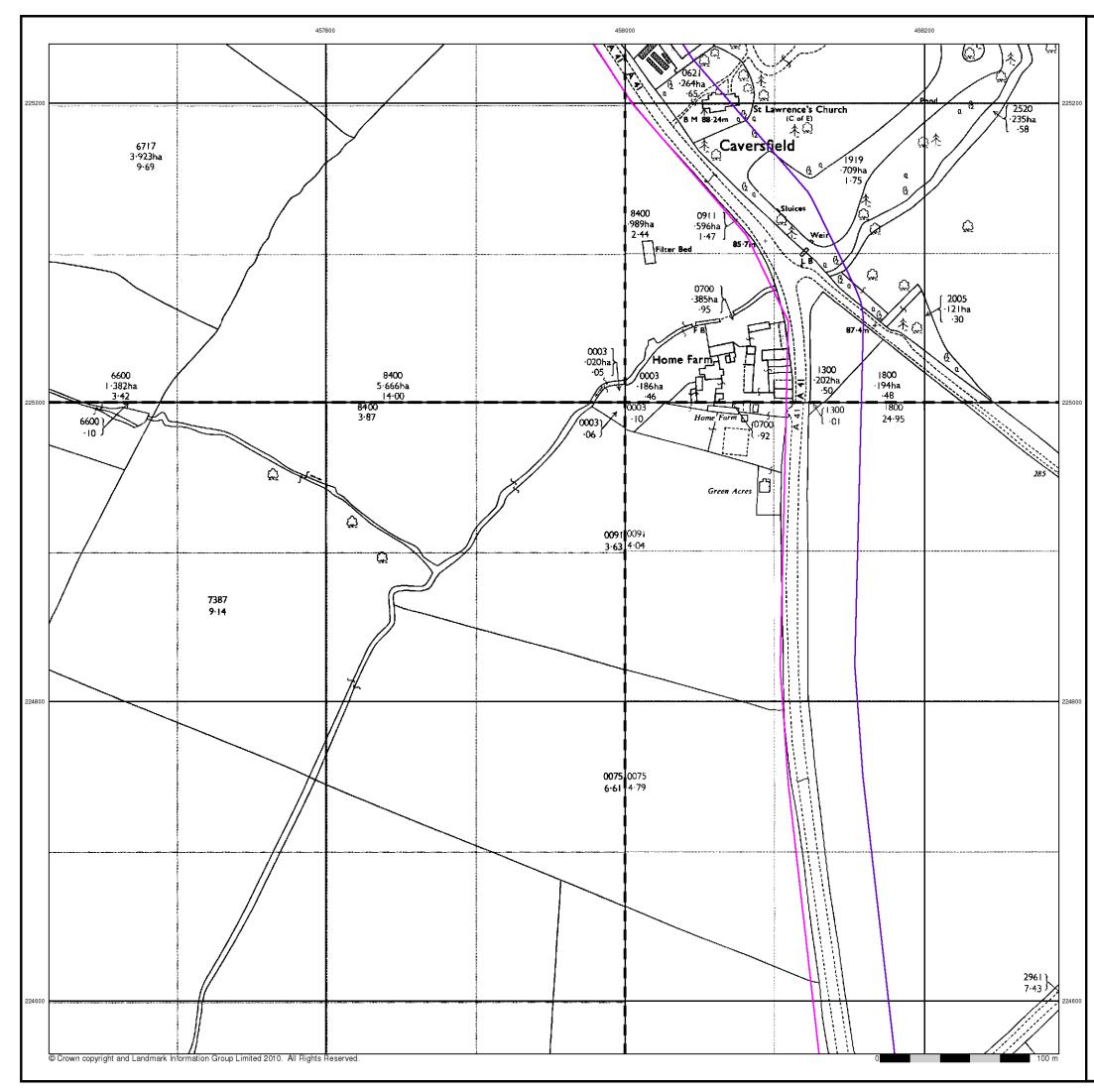
Order Number:31544761\_1\_1Customer Ref:UA001881National Grid Reference:457720, 225250Slice:DSite Area (Ha):395.55Search Buffer (m):50

#### Site Details

Site at, Bicester, Oxfordshire



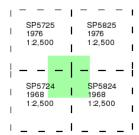
Tel: Fax: Web:



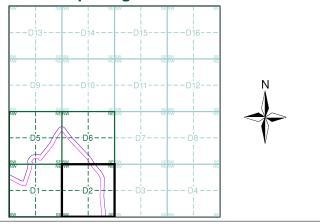
# Ordnance Survey Plan Published 1968 - 1976 Source map scale - 1:2,500

The historical maps shown were reproduced from maps predominantly held at the scale adopted for England, Wales and Scotland in the 1840's. In 1854 the 1:2,500 scale was adopted for mapping urban areas and by 1896 it covered the whole of what were considered to be the cultivated parts of Great Britain. The published date given below is often some years later than the surveyed date. Before 1938, all OS maps were based on the Cassini Projection, with independent surveys of a single county or group of counties, giving rise to significant inaccuracies in outlying areas.

#### Map Name(s) and Date(s)



### Historical Map - Segment D2



#### **Order Details**

 Order Number:
 31544761\_1\_1

 Customer Ref:
 UA001881

 National Grid Reference:
 457720, 225250

 Slice:
 D

 Site Area (Ha):
 395.55

 Search Buffer (m):
 50

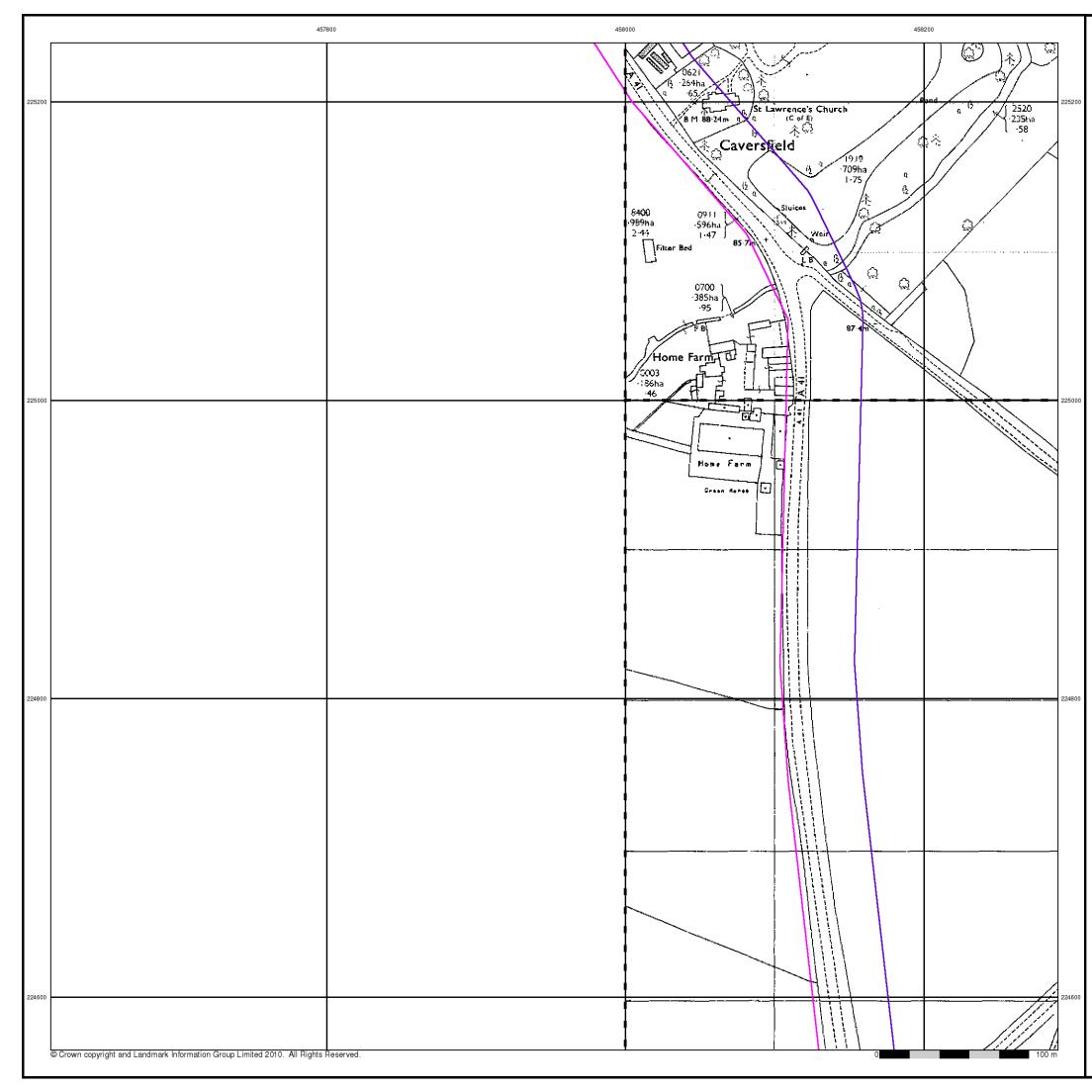
#### Site Details

Site at, Bicester, Oxfordshire



0844 844 9952 0844 844 9951 www.envirocheck.co.uk

Tel: Fax:




# **Additional SIMs**

### Published 1990 - 1991

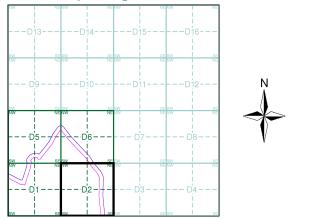
# Source map scale - 1:2,500

The SIM cards (Ordnance Survey's `Survey of Information on Microfilm') are further, minor editions of mapping which were produced and published in between the main editions as an area was updated. They date from 1947 to 1994, and contain detailed information on buildings, roads and land-use. These maps were produced at both 1:2,500 and 1:1,250 scales.

### Map Name(s) and Date(s)



#### Historical Map - Segment D2



#### **Order Details**

 Order Number:
 31544761\_1\_1

 Customer Ref:
 UA001881

 National Grid Reference:
 457720, 225250

 Slice:
 D

 Site Area (Ha):
 395.55

 Search Buffer (m):
 50

#### Site Details

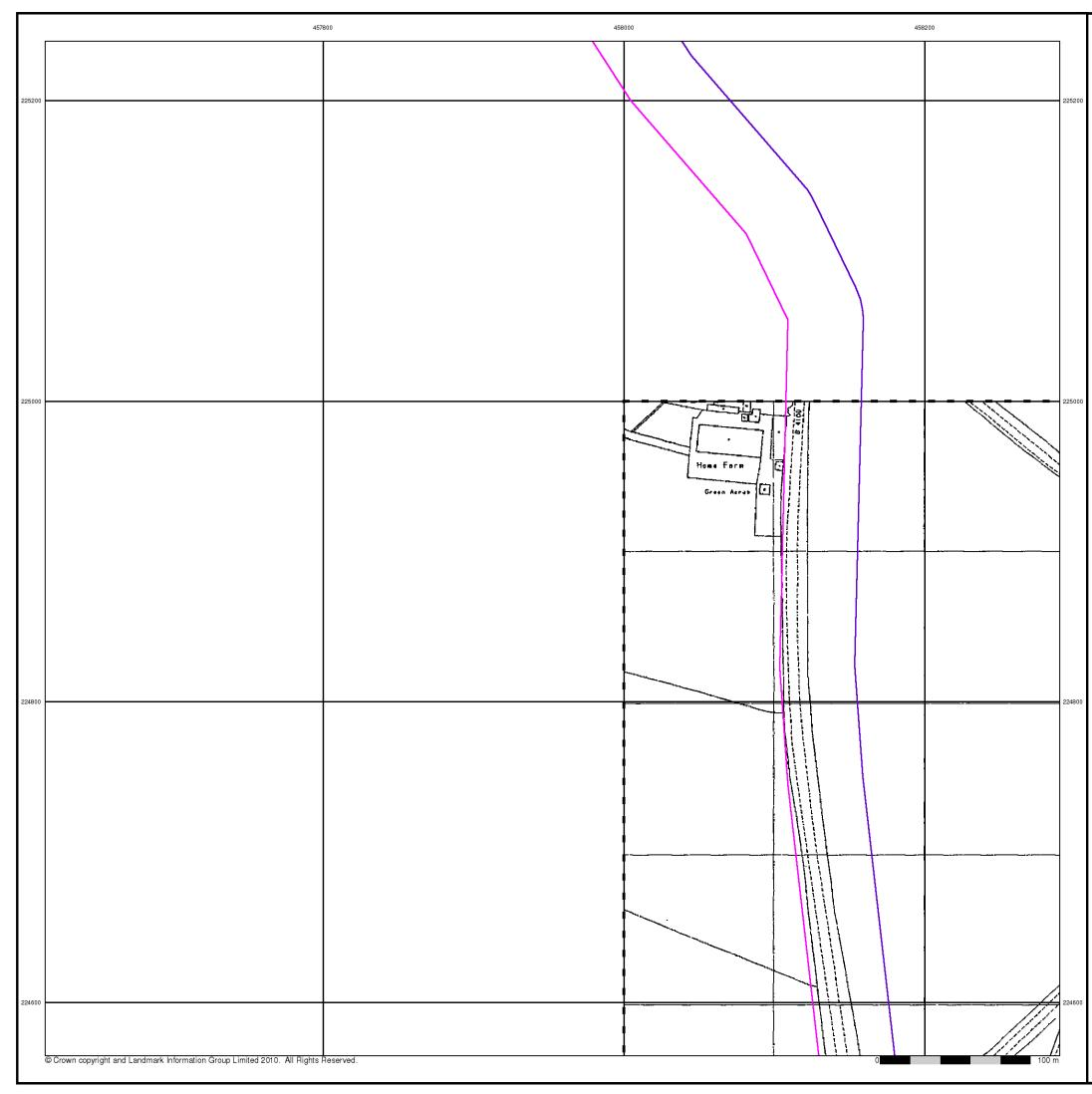
Site at, Bicester, Oxfordshire



0844 844 9952 0844 844 9951 www.envirocheck.co.uk

A Landmark Information Group Service v40.0 14-Jun-2010 Page 6 of 11

Tel: Fax:



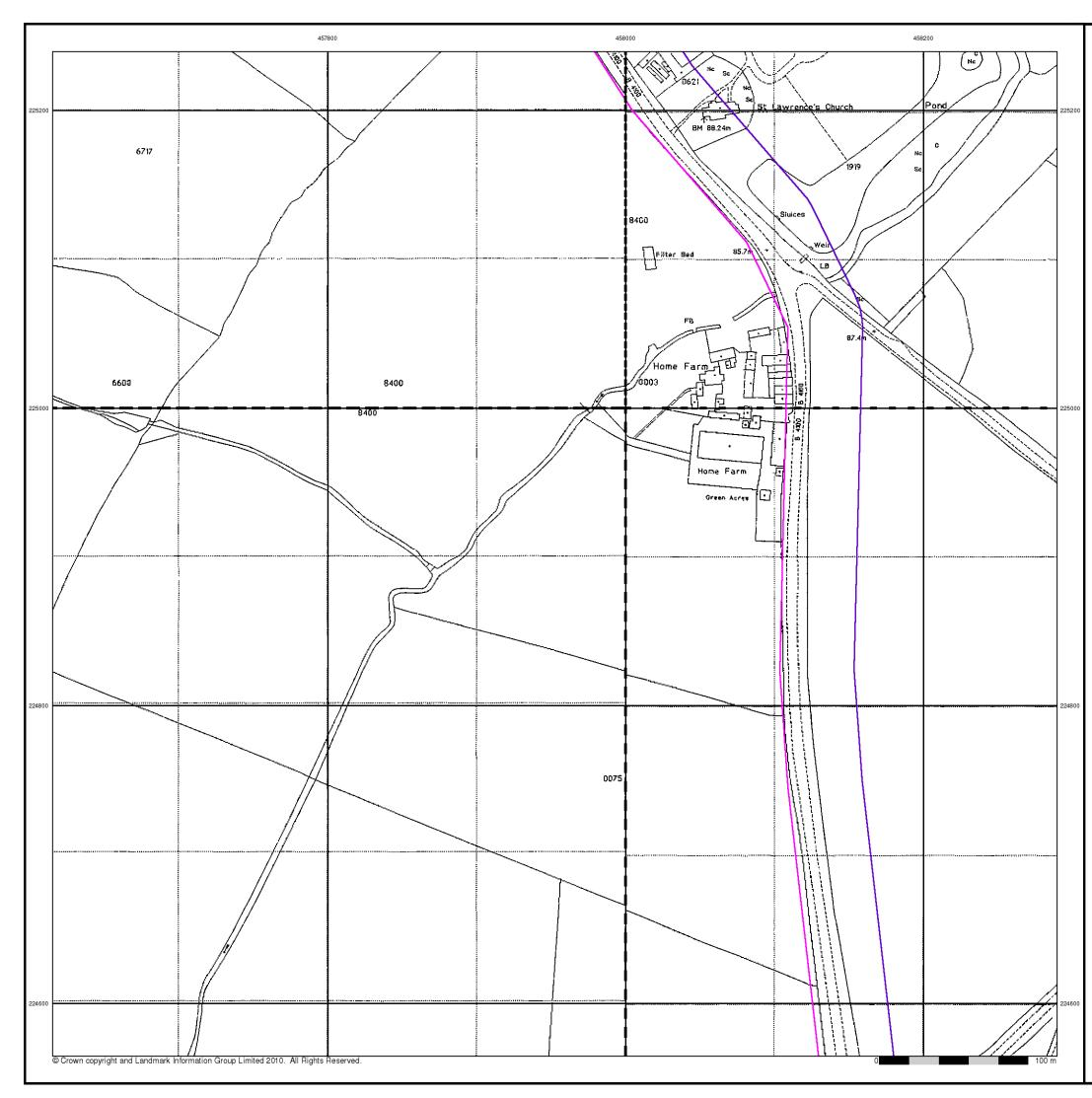
# Additional SIMs

#### Published 1993

## Source map scale - 1:2,500

The SIM cards (Ordnance Survey's `Survey of Information on Microfilm') are further, minor editions of mapping which were produced and published in between the main editions as an area was updated. They date from 1947 to 1994, and contain detailed information on buildings, roads and land-use. These maps were produced at both 1:2,500 and 1:1,250 scales.

# Map Name(s) and Date(s) SP5824 1993 1:2,500 L **Historical Map - Segment D2** ·D6 ·D2 **Order Details** Order Number: 31544761\_1\_1 Customer Ref: UA001881 National Grid Reference: 457720, 225250 Slice: D Site Area (Ha): Search Buffer (m): 395.55 50 Site Details Site at, Bicester, Oxfordshire **Landmark**<sup>®</sup> Tel: Fax: 0844 844 9952 0844 844 9951 Web: www.envirocheck.co.uk A Landmark Information Group Service v40.0 14-Jun-2010 Page 7 of 11



# Large-Scale National Grid Data

# Published 1994

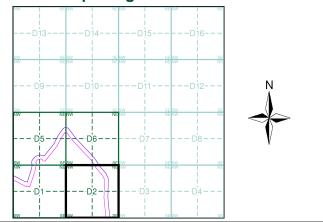
# Source map scale - 1:2,500

'Large Scale National Grid Data' superseded SIM cards (Ordnance Survey's 'Survey of Information on Microfilm') in 1992, and continued to be produced until 1999. These maps were the fore-runners of digital mapping and so provide detailed information on houses and roads, but tend to show less topographic features such as vegetation. These maps were produced at both 1:2,500 and 1:1,250 scales.

### Map Name(s) and Date(s)

_				_
T	SP5725	Т	SP5825	I
Ι	1994 1:2,500	Т	1994 1:2,500	I
Ι		1		I
_				—
T	SP5724	I.	SP5824	I
1	1994 1:2,500	1	1994 1:2,500	I.
	1.2,000	•	1.2,000	
· I	1.2,000	ı.	1.2,500	I

#### Historical Map - Segment D2



#### **Order Details**

 Order Number:
 31544761\_1\_1

 Customer Ref:
 UA001881

 National Grid Reference:
 457720, 225250

 Slice:
 D

 Site Area (Ha):
 395.55

 Search Buffer (m):
 50

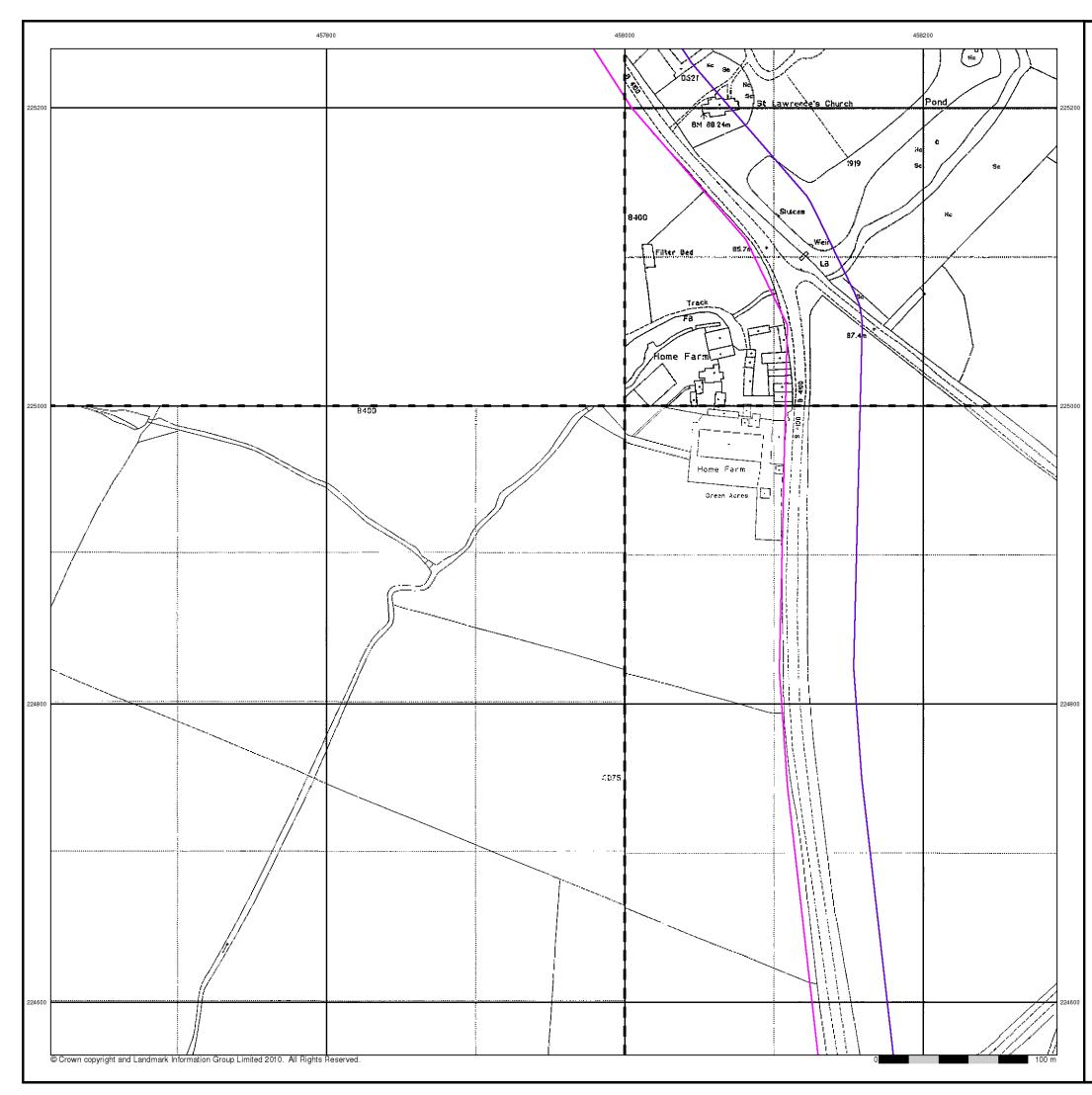
#### Site Details

Site at, Bicester, Oxfordshire



0844 844 9952 0844 844 9951 www.envirocheck.co.uk

Tel: Fax:

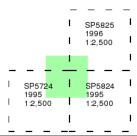


# Large-Scale National Grid Data Published 1995 - 1996

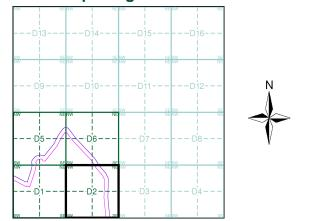
# Source map scale - 1:2,500

'Large Scale National Grid Data' superseded SIM cards (Ordnance Survey's 'Survey of Information on Microfilm') in 1992, and continued to be produced until 1999. These maps were the fore-runners of digital mapping and so provide detailed information on houses and roads, but tend to show less topographic features such as vegetation. These maps were produced at both 1:2,500 and 1:1,250 scales.

### Map Name(s) and Date(s)



#### Historical Map - Segment D2



#### **Order Details**

 Order Number:
 31544761\_1\_1

 Customer Ref:
 UA001881

 National Grid Reference:
 457720, 225250

 Slice:
 D

 Site Area (Ha):
 395.55

 Search Buffer (m):
 50

#### Site Details

Site at, Bicester, Oxfordshire



0844 844 9952 0844 844 9951 www.envirocheck.co.uk

A Landmark Information Group Service v40.0 14-Jun-2010 Page 9 of 11

Tel: Fax:

