

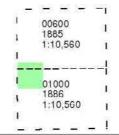


Oxfordshire

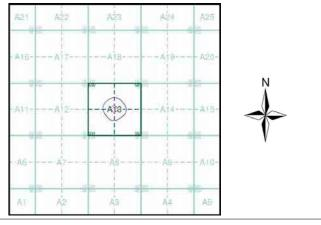
Published 1885 - 1886 Source map scale - 1:10,560

The historical maps shown were reproduced from maps predominantly held at the scale adopted for England, Wales and Scotland in the 1840's. In 1854 the 1:2,500 scale was adopted for mapping urban areas; these maps were used to update the 1:10,560 maps. The published date given therefore is often some years later than the surveyed date. Before 1938, all OS maps were based on the Cassini Projection, with independent surveys of a single county or group of counties, giving rise to significant inaccuracies in outlying areas. In the late 1940's, a Provisional Edition was produced, which updated the 1:10,560 mapping from a number of sources. The maps appear unfinished - with all military camps and other strategic sites removed. These maps were initially overprinted with the National Grid. In 1970, the first 1:10,000 maps were produced using the Transverse Mercator Projection. The revision process continued until recently, with new editions appearing every 10 years or so for urban areas.

Map Name(s) and Date(s)



Historical Map - Slice A



Order Details

Order Number: 183076277_1_1
Customer Ref: JER1600
National Grid Reference: 446820, 237490

: /

Site Area (Ha): 0.53 Search Buffer (m): 1000

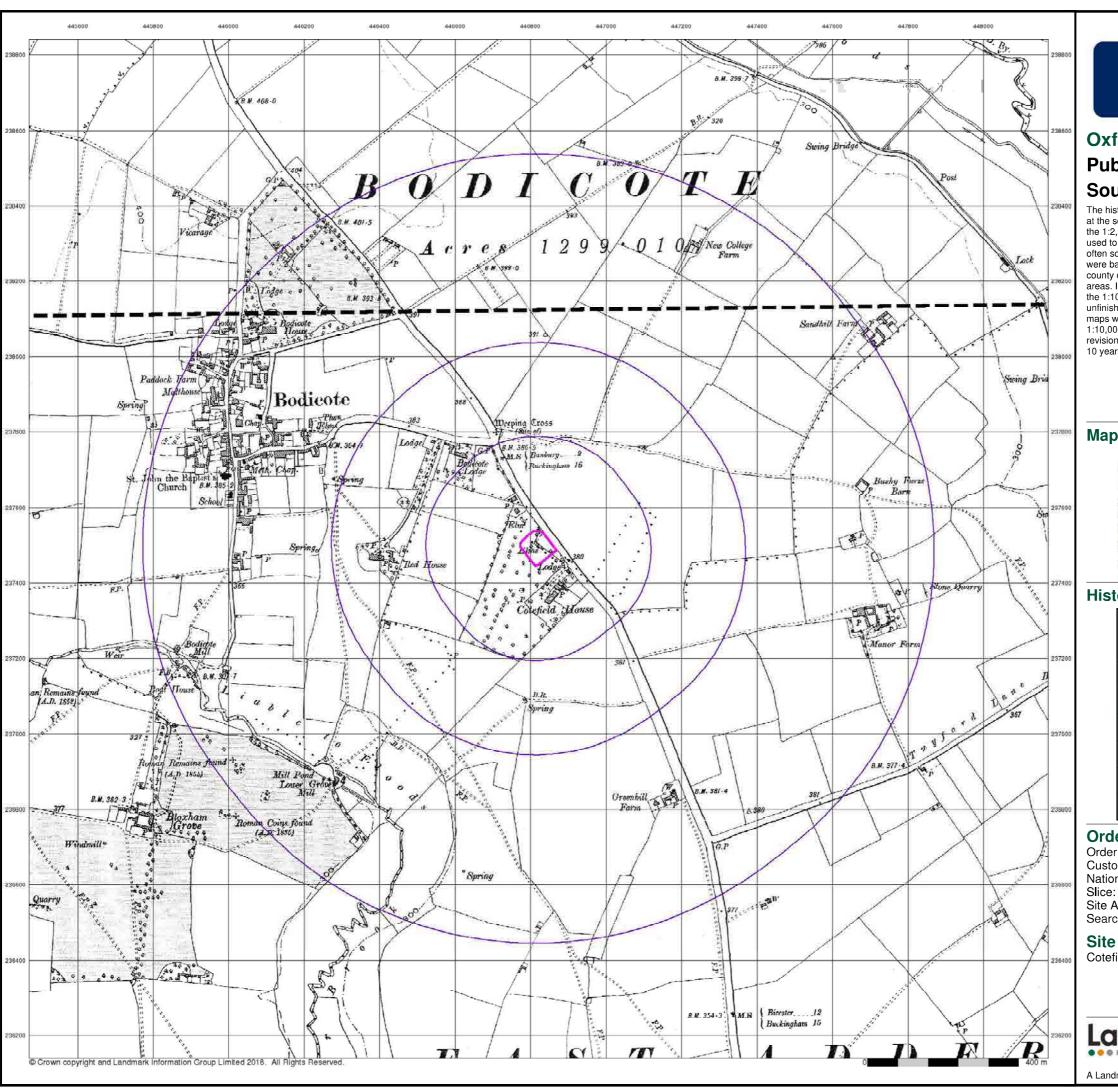
Site Details

Cotefield Farm, Oxford Road, Bodicote, BANBURY



Tel: 0844 844 9952 Fax: 0844 844 9951 Web: www.envirocheck

A Landmark Information Group Service v50.0 16-Oct-2018 Page 3 of 13





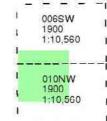
Oxfordshire

Published 1900

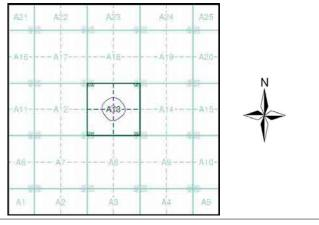
Source map scale - 1:10,560

The historical maps shown were reproduced from maps predominantly held at the scale adopted for England, Wales and Scotland in the 1840's. In 1854 the 1:2,500 scale was adopted for mapping urban areas; these maps were used to update the 1:10,560 maps. The published date given therefore is often some years later than the surveyed date. Before 1938, all OS maps were based on the Cassini Projection, with independent surveys of a single county or group of counties, giving rise to significant inaccuracies in outlying areas. In the late 1940's, a Provisional Edition was produced, which updated the 1:10,560 mapping from a number of sources. The maps appear unfinished - with all military camps and other strategic sites removed. These maps were initially overprinted with the National Grid. In 1970, the first 1:10,000 maps were produced using the Transverse Mercator Projection. The revision process continued until recently, with new editions appearing every 10 years or so for urban areas.

Map Name(s) and Date(s)



Historical Map - Slice A



Order Details

Order Number: 183076277_1_1 Customer Ref: JER1600 National Grid Reference: 446820, 237490 Α

Site Area (Ha): 0.53 Search Buffer (m): 1000

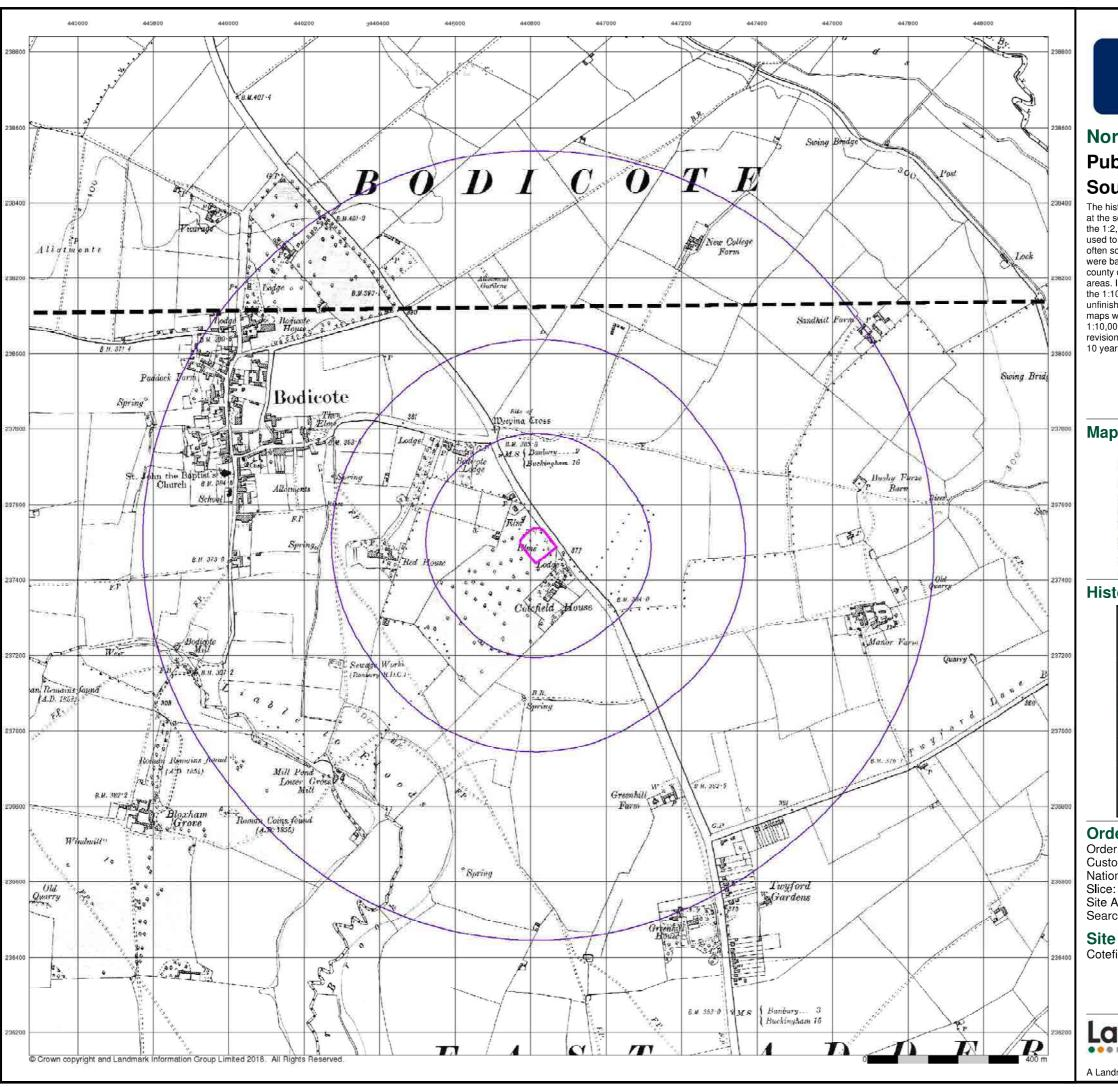
Site Details

Cotefield Farm, Oxford Road, Bodicote, BANBURY



0844 844 9952 0844 844 9951 Fax:

A Landmark Information Group Service v50.0 16-Oct-2018 Page 4 of 13





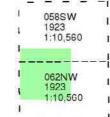
Northamptonshire

Published 1923

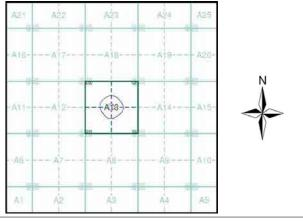
Source map scale - 1:10,560

The historical maps shown were reproduced from maps predominantly held at the scale adopted for England, Wales and Scotland in the 1840's. In 1854 the 1:2,500 scale was adopted for mapping urban areas; these maps were used to update the 1:10,560 maps. The published date given therefore is often some years later than the surveyed date. Before 1938, all OS maps were based on the Cassini Projection, with independent surveys of a single county or group of counties, giving rise to significant inaccuracies in outlying areas. In the late 1940's, a Provisional Edition was produced, which updated the 1:10,560 mapping from a number of sources. The maps appear unfinished - with all military camps and other strategic sites removed. These maps were initially overprinted with the National Grid. In 1970, the first 1:10,000 maps were produced using the Transverse Mercator Projection. The revision process continued until recently, with new editions appearing every 10 years or so for urban areas.

Map Name(s) and Date(s)



Historical Map - Slice A



Order Details

Order Number: 183076277_1_1 Customer Ref: JER1600 National Grid Reference: 446820, 237490 Α

Site Area (Ha): 0.53 Search Buffer (m): 1000

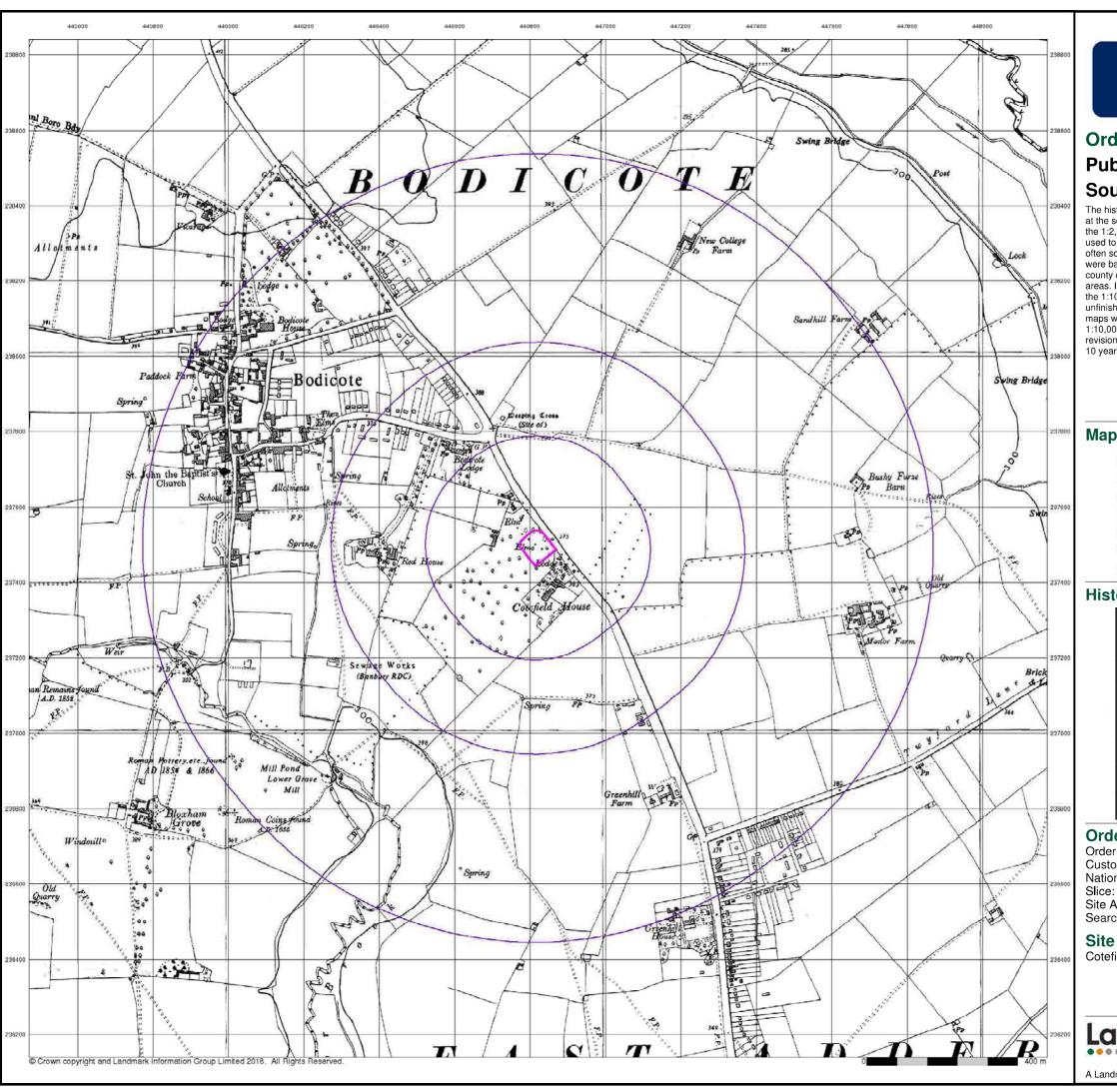
Site Details

Cotefield Farm, Oxford Road, Bodicote, BANBURY



0844 844 9952 0844 844 9951 Fax:

A Landmark Information Group Service v50.0 16-Oct-2018 Page 5 of 13






Ordnance Survey Plan Published 1955

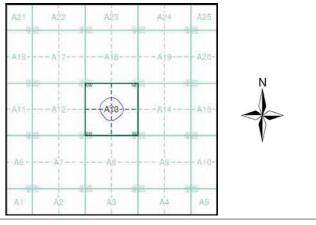
Source map scale - 1:10,000

The historical maps shown were reproduced from maps predominantly held at the scale adopted for England, Wales and Scotland in the 1840's. In 1854 the 1:2,500 scale was adopted for mapping urban areas; these maps were used to update the 1:10,560 maps. The published date given therefore is often some years later than the surveyed date. Before 1938, all OS maps were based on the Cassini Projection, with independent surveys of a single county or group of counties, giving rise to significant inaccuracies in outlying areas. In the late 1940's, a Provisional Edition was produced, which updated the 1:10,560 mapping from a number of sources. The maps appear unfinished - with all military camps and other strategic sites removed. These maps were initially overprinted with the National Grid. In 1970, the first 1:10,000 maps were produced using the Transverse Mercator Projection. The revision process continued until recently, with new editions appearing every 10 years or so for urban areas.

Map Name(s) and Date(s)



Historical Map - Slice A



Order Details

Order Number: 183076277_1_1
Customer Ref: JER1600
National Grid Reference: 446820, 237490

**** (I I a) :

Site Area (Ha): 0.53 Search Buffer (m): 1000

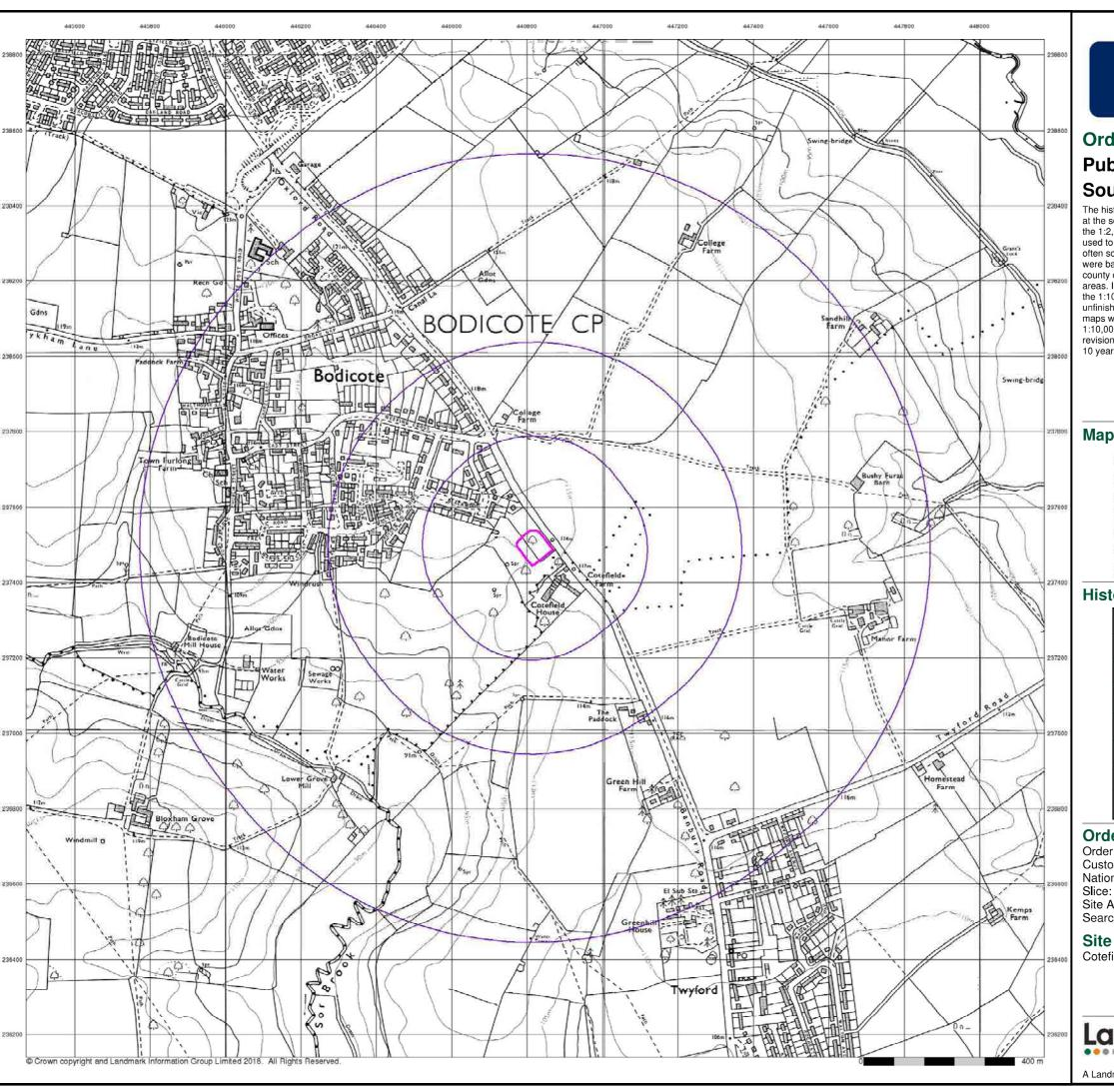
Site Details

Cotefield Farm, Oxford Road, Bodicote, BANBURY



Tel: 0844 844 9952 Fax: 0844 844 9951 Web: www.envirocheck

A Landmark Information Group Service v50.0 16-Oct-2018 Page 8 of 13



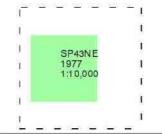


Ordnance Survey Plan Published 1977

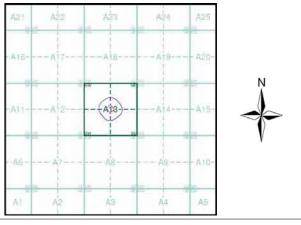
Source map scale - 1:10,000

The historical maps shown were reproduced from maps predominantly held at the scale adopted for England, Wales and Scotland in the 1840's. In 1854 the 1:2,500 scale was adopted for mapping urban areas; these maps were used to update the 1:10,560 maps. The published date given therefore is often some years later than the surveyed date. Before 1938, all OS maps were based on the Cassini Projection, with independent surveys of a single county or group of counties, giving rise to significant inaccuracies in outlying areas. In the late 1940's, a Provisional Edition was produced, which updated the 1:10,560 mapping from a number of sources. The maps appear unfinished - with all military camps and other strategic sites removed. These maps were initially overprinted with the National Grid. In 1970, the first 1:10,000 maps were produced using the Transverse Mercator Projection. The revision process continued until recently, with new editions appearing every 10 years or so for urban areas.

Map Name(s) and Date(s)



Historical Map - Slice A



Order Details

Order Number: 183076277_1_1
Customer Ref: JER1600
National Grid Reference: 446820, 237490

(11-)

Site Area (Ha): 0.53 Search Buffer (m): 1000

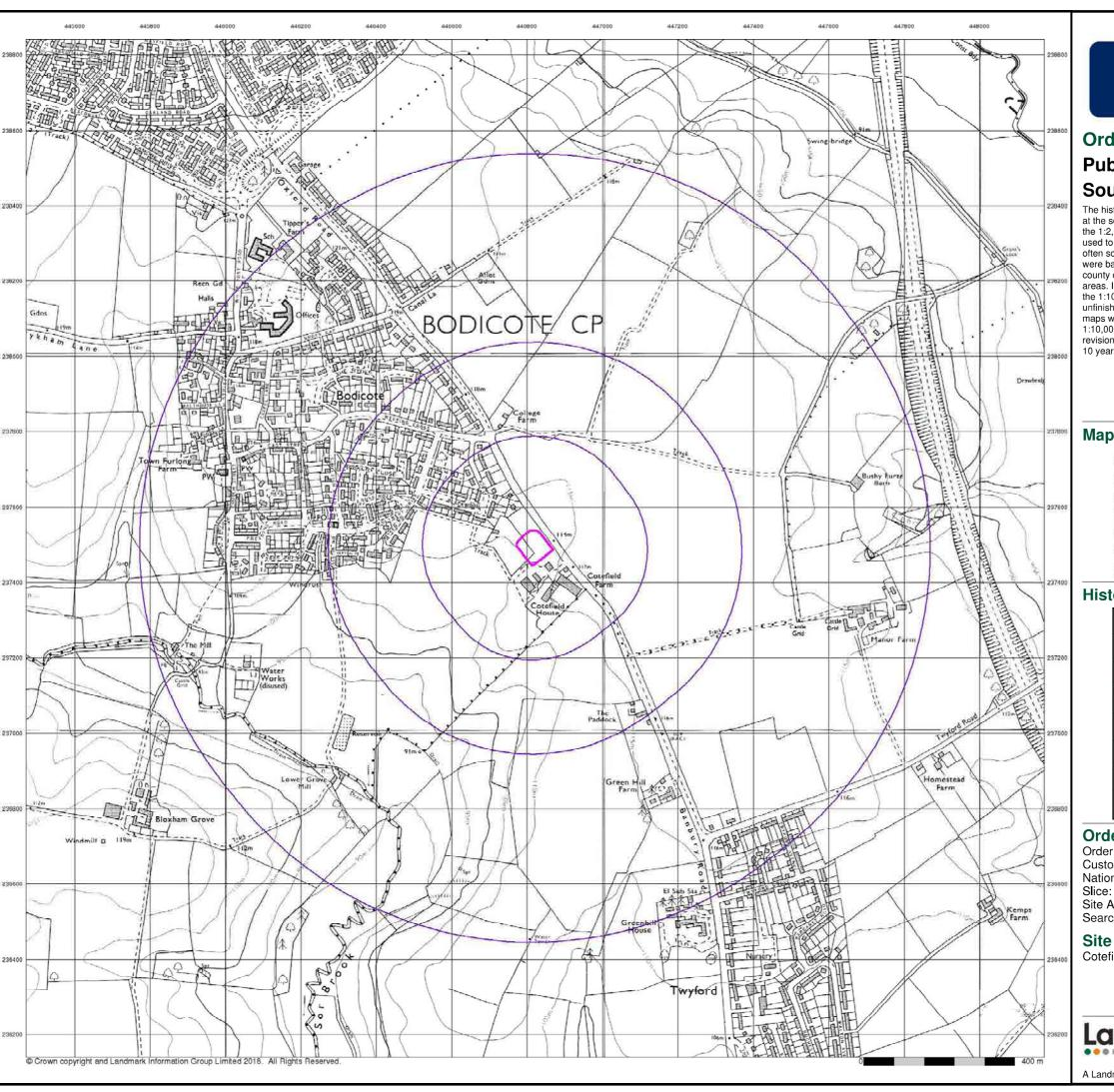
Site Details

Cotefield Farm, Oxford Road, Bodicote, BANBURY



Tel: 0844 844 9952 Fax: 0844 844 9951 Web: www.envirochec

A Landmark Information Group Service v50.0 16-Oct-2018 Page 9 of 13





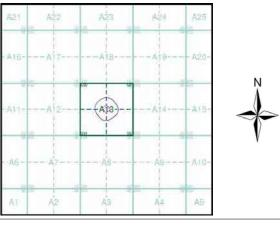
Ordnance Survey Plan Published 1993 Source map scale - 1:10,000

The historical maps shown were reproduced from maps predominantly held at the scale adopted for England, Wales and Scotland in the 1840's. In 1854 the 1:2,500 scale was adopted for mapping urban areas; these maps were used to update the 1:10,560 maps. The published date given therefore is often some years later than the surveyed date. Before 1938, all OS maps were based on the Cassini Projection, with independent surveys of a single county or group of counties, giving rise to significant inaccuracies in outlying areas. In the late 1940's, a Provisional Edition was produced, which updated the 1:10,560 mapping from a number of sources. The maps appear unfinished - with all military camps and other strategic sites removed. These maps were initially overprinted with the National Grid. In 1970, the first 1:10,000 maps were produced using the Transverse Mercator Projection. The revision process continued until recently, with new editions appearing every 10 years or so for urban areas.

Map Name(s) and Date(s)



Historical Map - Slice A



Order Details

Order Number: 183076277_1_1 Customer Ref: JER1600 National Grid Reference: 446820, 237490 Α

Site Area (Ha): 0.53 Search Buffer (m): 1000

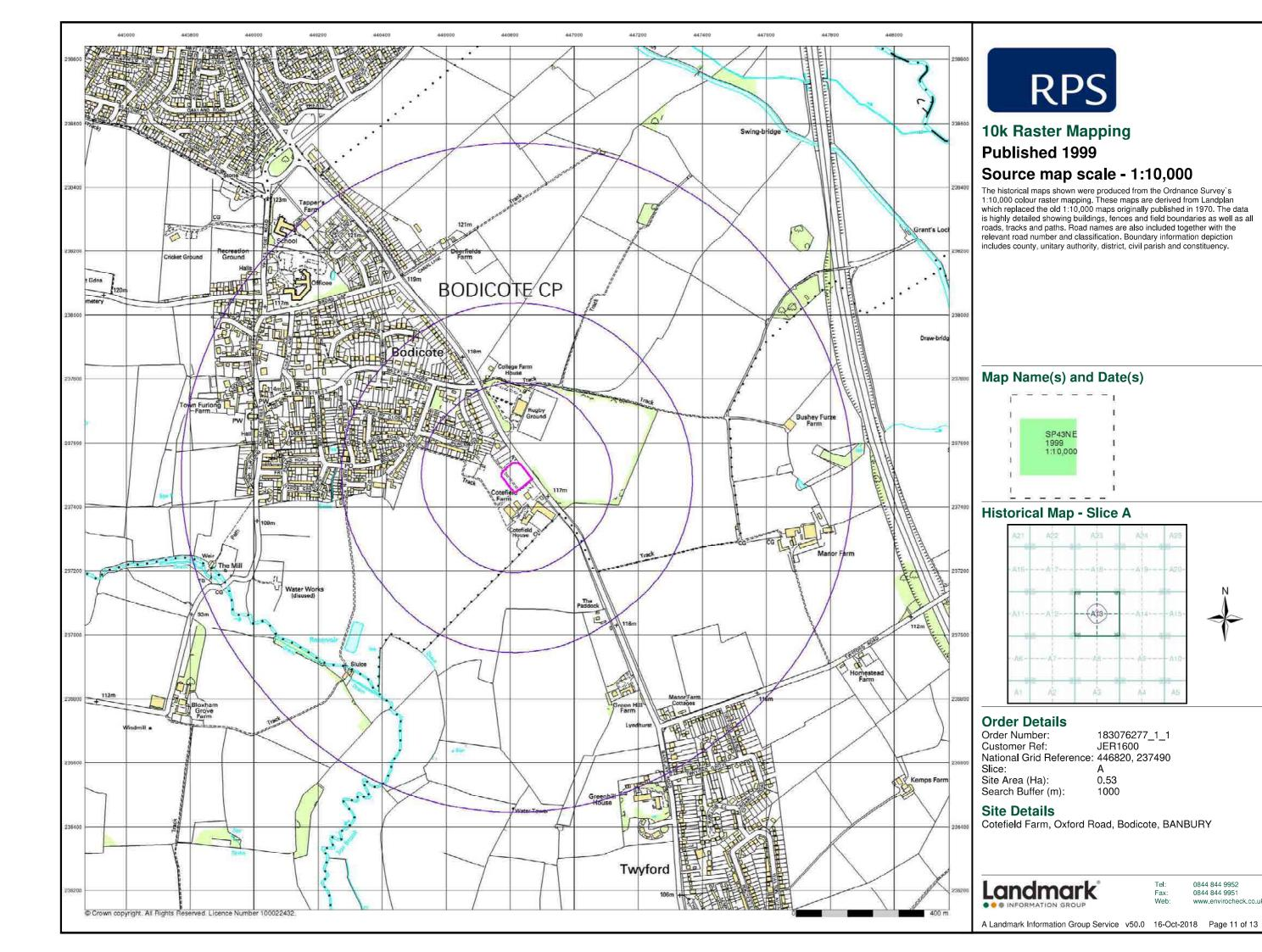
Site Details

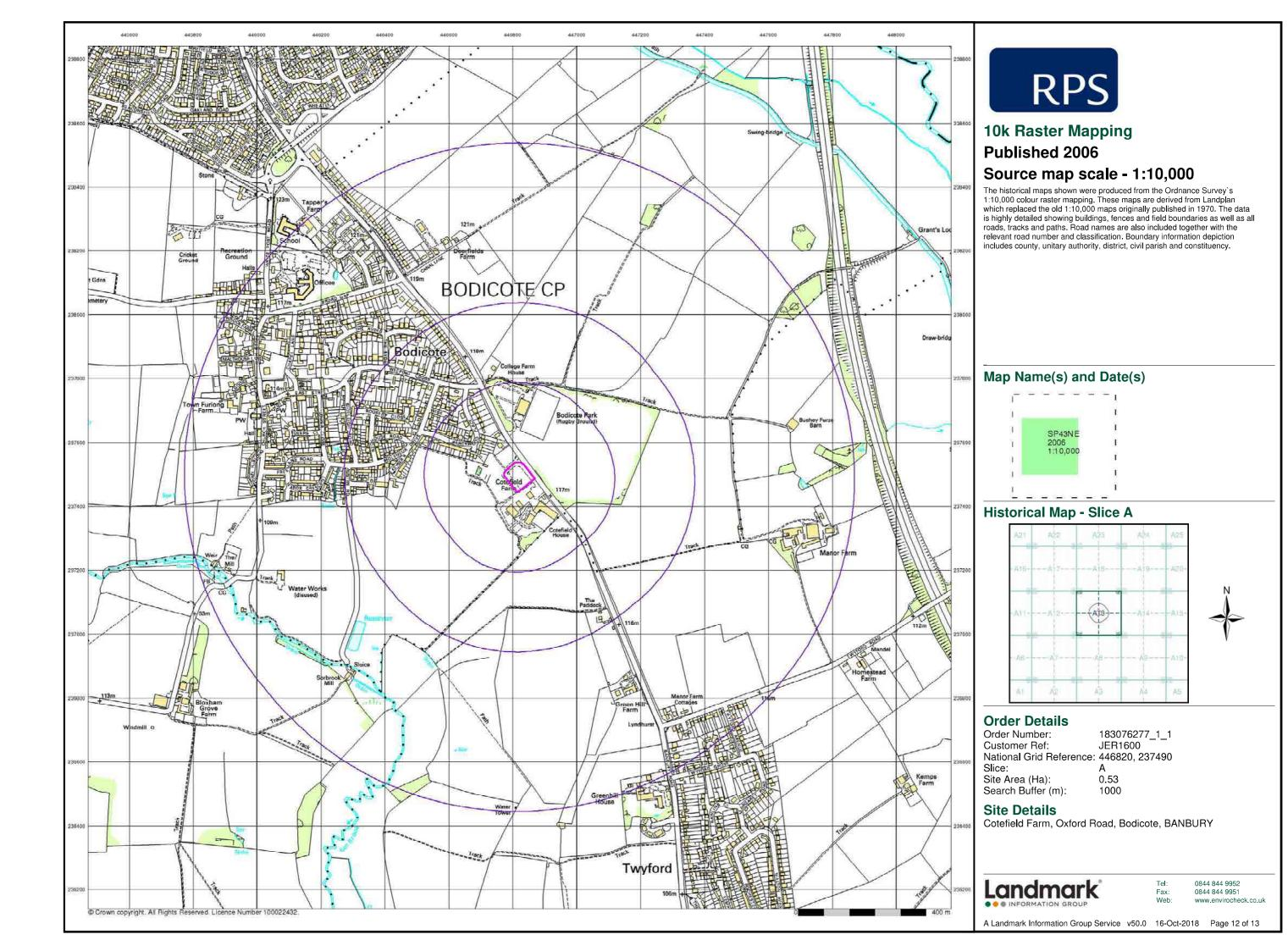
Cotefield Farm, Oxford Road, Bodicote, BANBURY

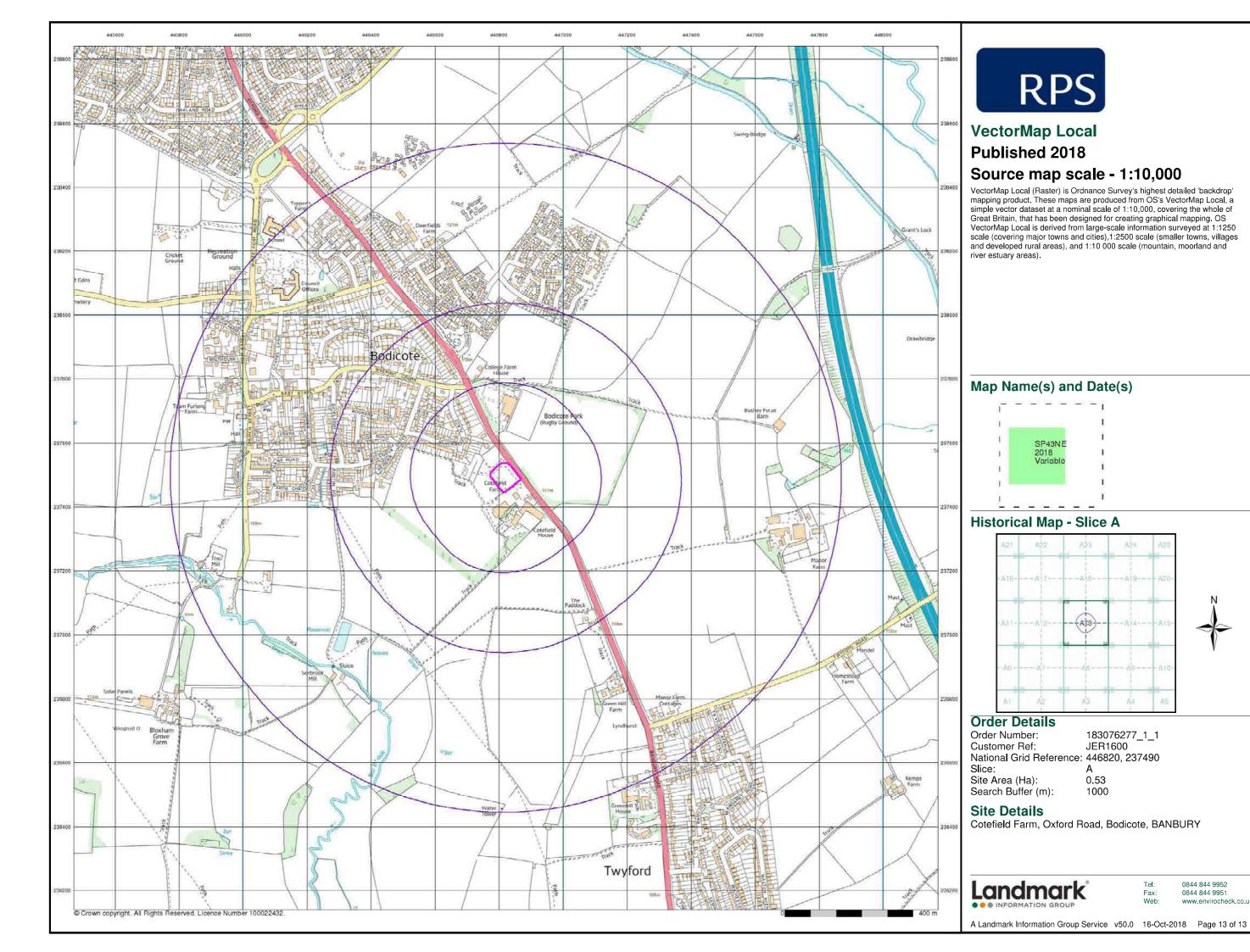


0844 844 9952 0844 844 9951 Fax:

A Landmark Information Group Service v50.0 16-Oct-2018 Page 10 of 13







Appendix 3

BGS Borehole Record



BGS ID: 331337 : BGS Reference: SP43NE254 British National Grid (27700) : 446800,237500

Report an issue with this borehole

· · D

 Next > >

>	>>	

بامعلومی طمالیت	of Sugges			Bullioh Goodonia	.LC	SP 43/56	80435	E :-
Owner Cotefield Fm.				Licence No.		Nat. Grid Ref. SP 468	375	2.0
Occupier		-		IGS Ref. No.		Status		
Ground Lev	el	112	m OD	fr. OD		Aguifer		
Level of We	Н Тор	112	m QD		ft. OD	Adulter		
Rest Water	Level	13	m bwt		ft. bwt	Summary of Geological Section	Thickness	Depth
(Date Au	1990)	onical Survey	m·OD		ft. OD	n Ital Survey	- Dritish C	Alpaiest Sup
Constructio	n			TP/03/ 0	=/CN .			
Depth bwt	Dia.	Linings (beld	below well top)					
	Dia.	From	To	Dia.	Type			
35m	Komm	0	2 m	150mm	Plastic .			
		0	35m	100mm	Slotted			
oman veologii	ar oursey			uman veologici	Dulvey	untshioe	ological Survey	
Abstraction	Rates		Type of Pu	mp				
	gph	1.6	Chem./Bad	t. Anal. Y	ES NO			
gpd Well Drill		Well Drille	or WCD Sleeman.		1			

British Overlogical Survey

Site Plan

British Overlogical Survey

Depth to pump suction - 25m.
Water strike - 18m.
Pumping Teat 1347/91 for 120 hrs
Yield = 4.55 m³/hr.
British Overlogical Survey

British Overlogical Survey

Dritish Geological Survey

Dritish Geological Survey

Dritish Geological Survey

British Overlogical Survey

REPORT		