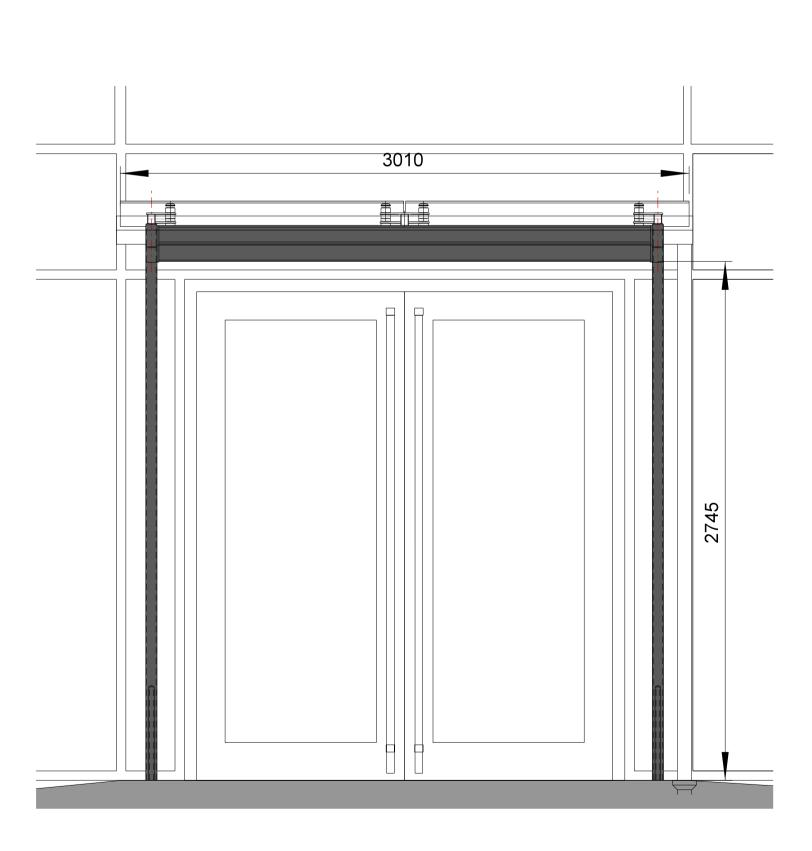
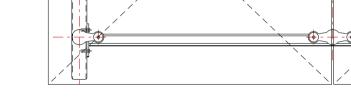
01 ENTRANCE CANOPY 010 front elevation

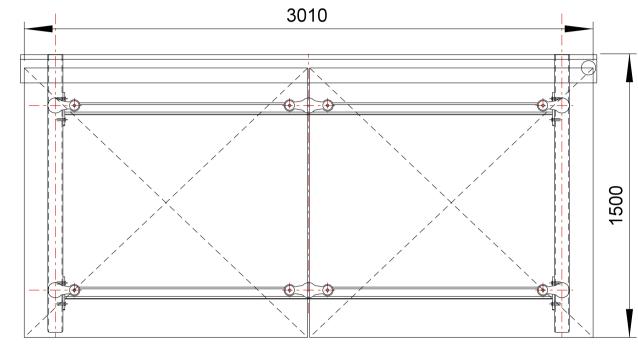


I.

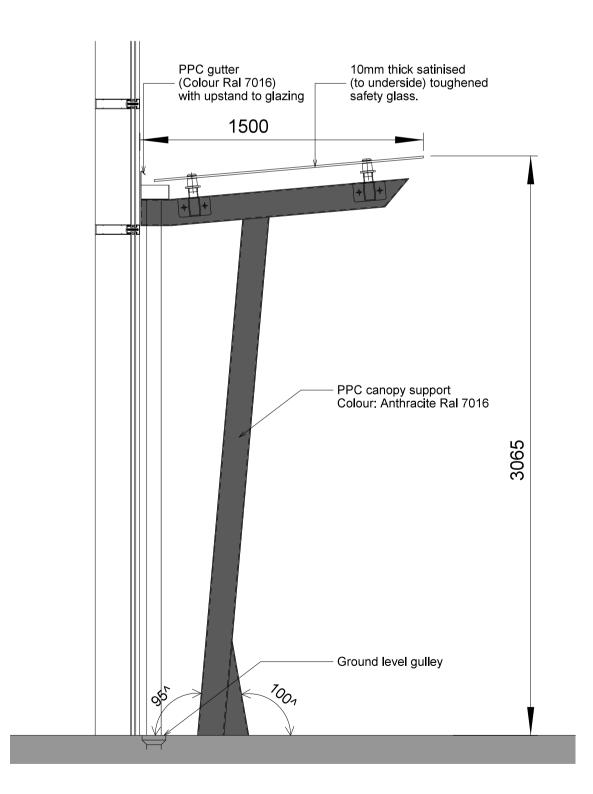




-



I



02 ENTRANCE CANOPY 010 section / side elevation

T

I

NOTES

Reproduced from the Ordnance Survey map with the permission of the Controller of Her Majesty's Stationery Office, © Crown Copyright.

C A Cornish & Associates Ltd Licence no LIG0908.

Subject to Statutory Approvals.

I.

I.

Rev Description Chk Date Peer House 8 -14 Verulam Street London WC1X 8LZ tel +44(0)20 7400 2120 enquiries@cornisharchitects.com S RIBA 🙀 🔓 Chartered Practice Project Title. CATALYST BICESTER Drawing Title. ENTRANCE CANOPY DETAILS Drawing Status. TOWN PLANNING Scale. 0 200 1600 millimetres
 Drawn By.
 Scale.
 Date.
 Chk'd By.

 S M
 1:20 @ A1
 23/07/2020
 C S
ALBION LAND

Drawing No. 18022 - TP - 010

Rev. - -