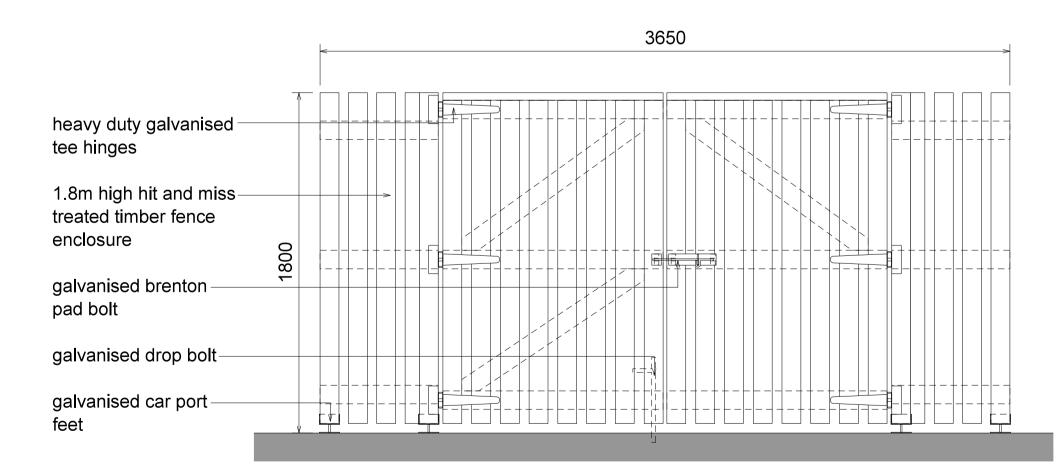


I.

3650

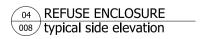


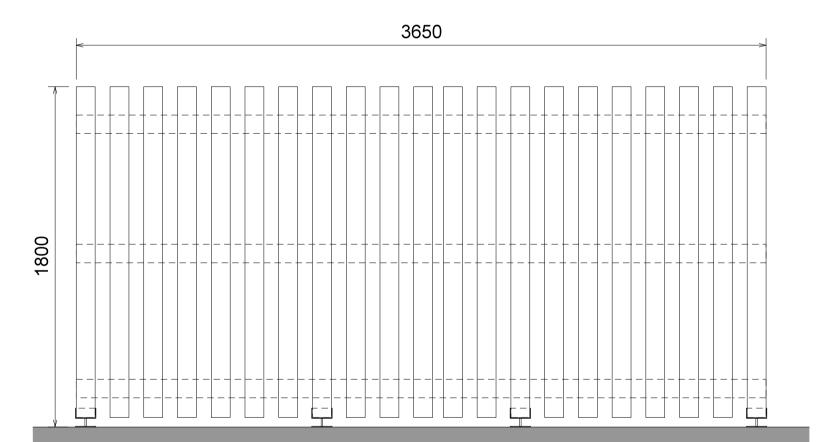
I.

02 REFUSE ENCLOSURE 008 typical front elevation

-

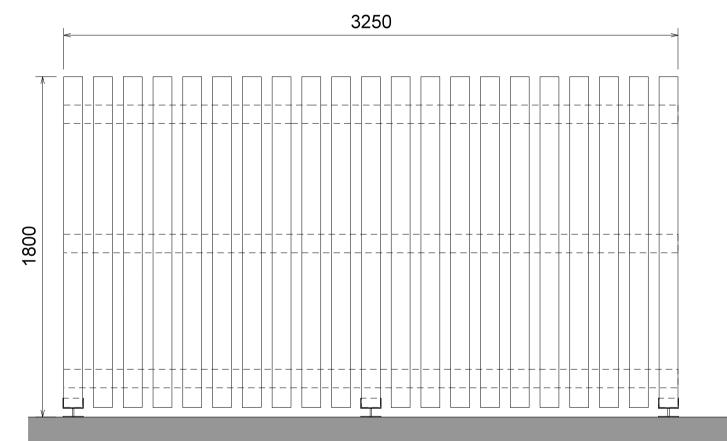
## 03 REFUSE ENCLOSURE 008 typical rear elevation





I

I.



I.

I.

## NOTES

Reproduced from the Ordnance Survey map with the permission of the Controller of Her Majesty's Stationery Office, © Crown Copyright.

C A Cornish & Associates Ltd Licence no LIG0908.

Subject to Statutory Approvals.

Scale. 0 200		millin	netres		1600
	OW	NP	LANN	ING	 
Drawing Statu	JS.				
	REF		NCLOSUI AILS	ΚΕ	
Drawing Title					
Project Title.			LYST STER		
			Chartered	d Practice	÷ O
			RIB	A₩	ornis
	end		cornisharchi cornisharchi		
		lei	+44(0)20 7	400 212	

ALBION LAND

Rev Description

Rev. \_

Chk Date

**(**) Ē

Peer House 8 -14 Verulam Street London WC1X 8LZ

-