


Existing Photomontage Viewpoint 8: Looking south from Plumdon Lane, adjacent to Tomwell Farm.



Proposed Photomontage Viewpoint 8 at 0 Years Post Construction: Looking south from Plumdon Lane, adjacent to Tomwell Farm.

Viewpoint 8	GPS Readings (alt): 125m AOD GPS Coordinates: 445197, 230776 Distance From Field: 0.75 km	PROJECT NAME: DUNS TEW ENERGY PARK	DRAWING TITLE: DRAWN: CHECK PHOTOMONTAGE PROPOSED VIEWPOINT SHEET 5 (JAN 2019)		CHECKED:
				TATUS: PLANNING	scale: N.T.S
			PROJECT NO: D	RAWING NO:	REVISION:
			848/19 A	LD848/LD10	29 P02
	Date: 17.01.2019 Weather: Sunny cloud and light winds, snow on the ground Camera: Nikon D3200 Lense: 33mm Fixed Lense, Auto Focus Cylindrical perspective 90 degrees HFOV and 27 degrees VFOV Should be printed at a height of 24cm for a viewing distance of 50cm		Chesterton, Bicester Oxfordshire, OX26 1TD Tel: 01869 249776	The Threshing Barn, Bignell Park Barns Chesterton, Bicester Oxfordshire, OX26 1TD	






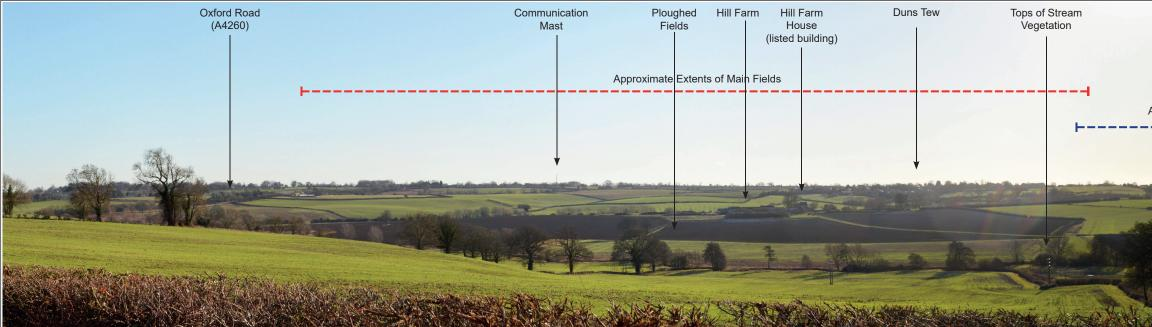
Proposed Photomontage Viewpoint 8 at 15 Years Post Construction: Looking south from Plumdon Lane, adjacent to Tomwell Farm.



Proposed Photomontage Viewpoint 8 at 15 Years Post Construction - Field Greened With Crops: Looking south from Plumdon Lane, adjacent to Tomwell Farm.

Viewpoint 8	GPS Readings (alt): 125m AOD GPS Coordinates: 445197, 230776 Distance From Field: 0.75 km	PROJECT NAME:	DRAWING TITLE: PHOTOMONTAGE PROPOSED VIEWPOINT SHEET 6 (JAN 201		
			DATE: STATUS 25.11.2019 PLAN	s: scale NNING N.T.	
		DUNS TEW ENERGY PARK	PROJECT NO: DRAWIN 848/19 ALD8	IG NO: REVISI 348/LD1030 P02	
	Date: 17.01.2019 Weather: Sunny cloud and light winds, snow on the ground Camera: Nikon D3200 Lense: 33mm Fixed Lense, Auto Focus Cylindrical perspective 90 degrees HFOV and 27 degrees VFOV Should be printed at a height of 24cm for a viewing distance of 50cm		LANDSCAPE ARCHITECT: The Threshing Barn, Bignell Park Barns Chesterton, Bicester Oxfordshire, OX26 1TD Tel: 01869 249776 Email:mail@appliedlandscape.co.uk	applied landscape d	





Existing Photomontage Viewpoint 11: Looking south from Plumdon Lane, directly north of Duns Tew.



Proposed Photomontage Viewpoint 11 at 0 Years Post Construction: Looking south from Plumdon Lane, directly north of Duns Tew.

Viewpoint 11	Pf		DRAWING TITLE: PHOTOMONTAGE PROPOSED VIEWPOINT SHEET 7 (JAN 2019)		
	GPS Readings (alt): 115m AOD GPS Coordinates: 445672, 230648 Distance From Field: 0.5km Date: 17.01.2019 Weather: Sunny cloud and light winds, snow on the ground Camera: Nikon D3200 Lense: 33mm Fixed Lense, Auto Focus Cylindrical perspective 90 degrees HFOV and 27 degrees VFOV Should be printed at a height of 24cm for a viewing distance of 50cm		DATE: 25.11.2019	status: PLANNING	SCALE: N.T.S
		DUNS TEW ENERGY PARK	PROJECT NO: 848/19	DRAWING NO: ALD848/LD103	REVISION: 1 P02
			LANDSCAPE ARCHITECT: The Threshing Barn, Bignell Park Barns Chesterton, Bicester Oxfordshire, OX26 1TD Tel: 01869 249776 Email:mail@appliedlandscape.co.uk		

