

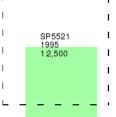
LANDMARK INFORMATION GROUP®

Large-Scale National Grid Data

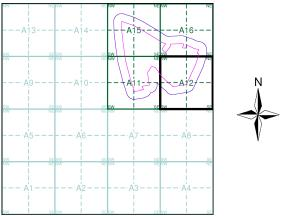
Source map scale - 1:2,500

'Large Scale National Grid Data' superseded SIM cards (Ordnance Survey's 'Survey of Information on Microfilm') in 1992, and continued to be produced until 1999. These maps were the fore-runners of digital mapping and so provide detailed information on houses and roads, but tend to show less topographic features such as vegetation. These maps were produced at both 1:2,500 and 1:1,250 scales.

Map Name(s) and Date(s)



Historical Map - Segment A12



154470925_1_1 70042711 National Grid Reference: 454880, 221230

49.74 100

Bicester Hotel Golf & Spa, Chesterton, BICESTER, OX26 1TE



0844 844 9951 www.envirocheck.co.uk

A Landmark Information Group Service v50.0 26-Jan-2018 Page 10 of 11



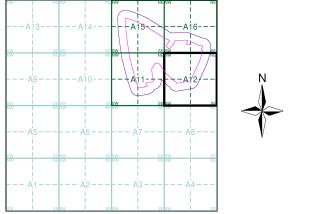
LANDMARK INFORMATION GROUP®

Historical Aerial Photography

Published 1999

This aerial photography was produced by Getmapping, these vertical aerial photographs provide a seamless, full colour survey of the whole of Great Britain

Historical Aerial Photography - Segment A12



Order Details

Order Number: 154470925_1_1
Customer Ref: 70042711
National Grid Reference: 454880, 221230

Slice: A
Site Area (Ha): 49.74
Search Buffer (m): 100

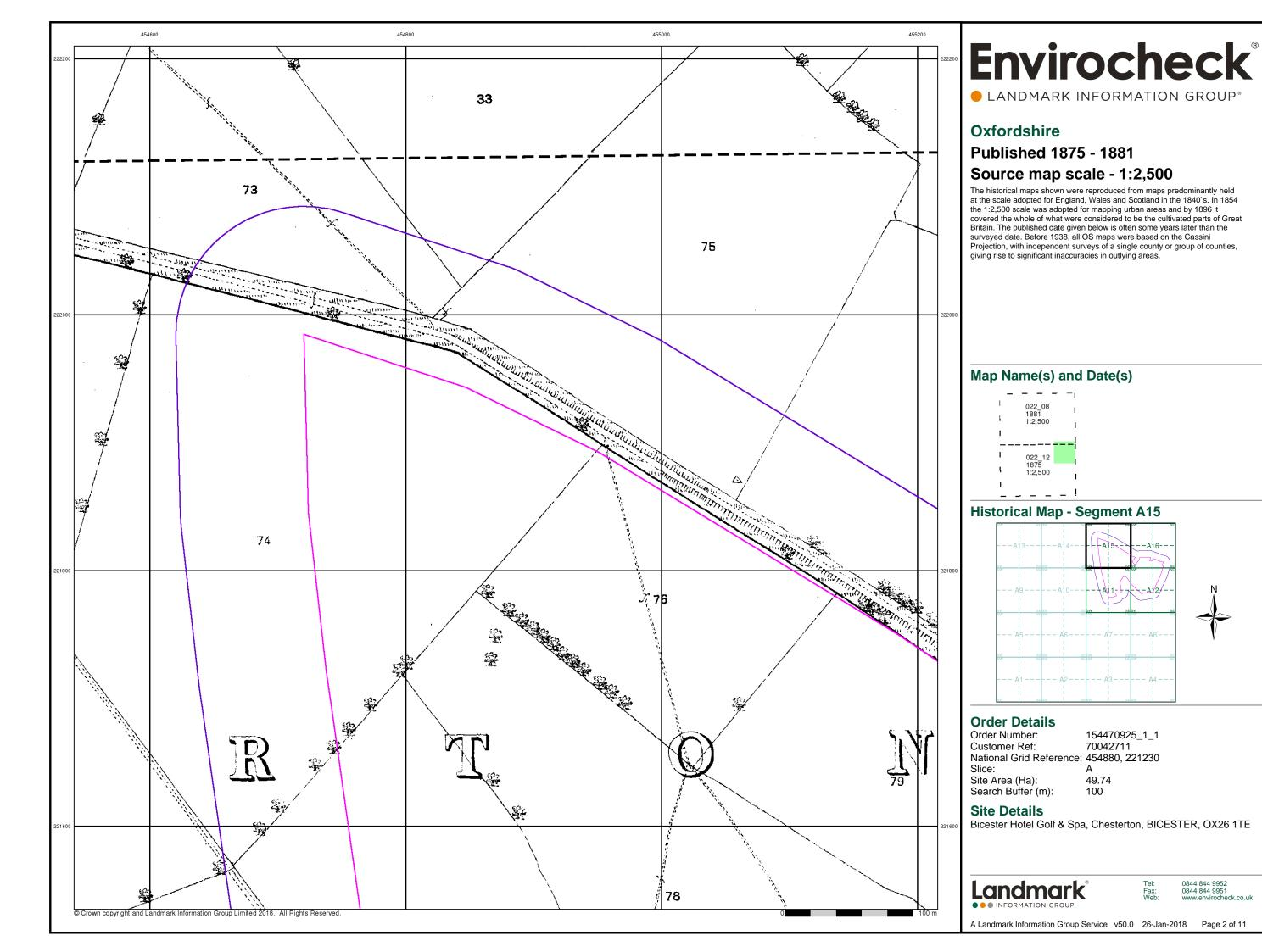
Site Details

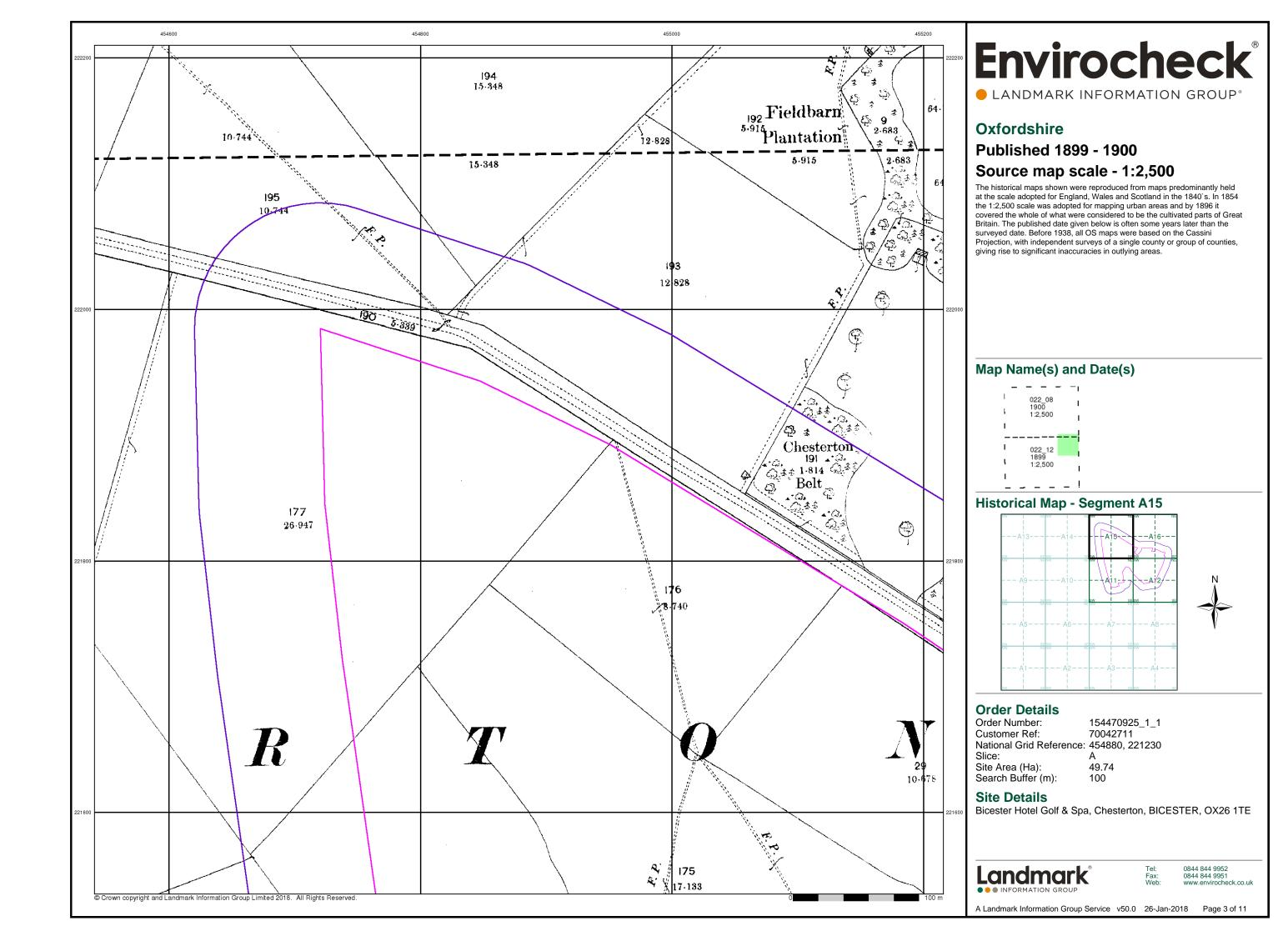
Bicester Hotel Golf & Spa, Chesterton, BICESTER, OX26 1TE

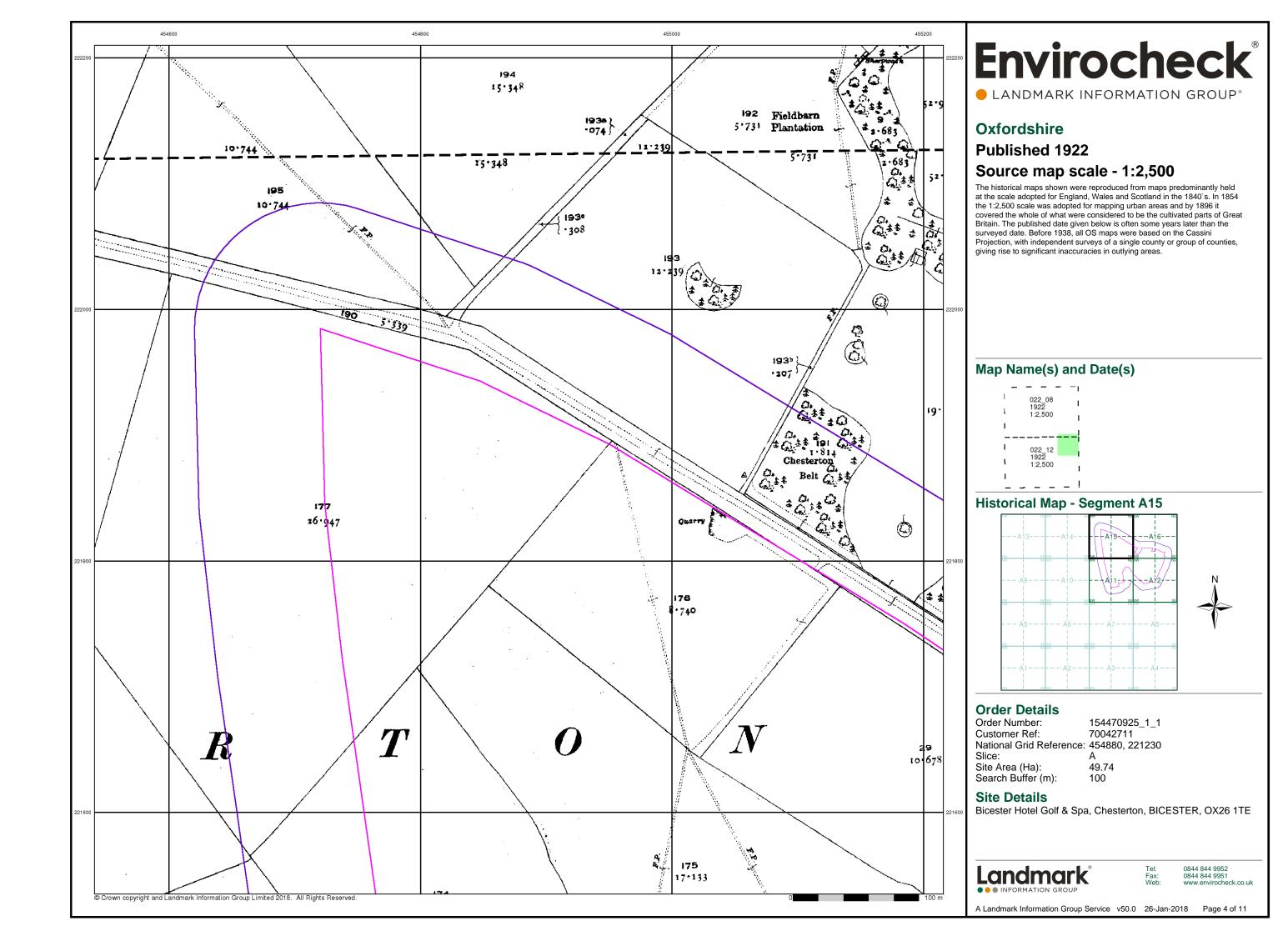
Landmark INFORMATION GROUP

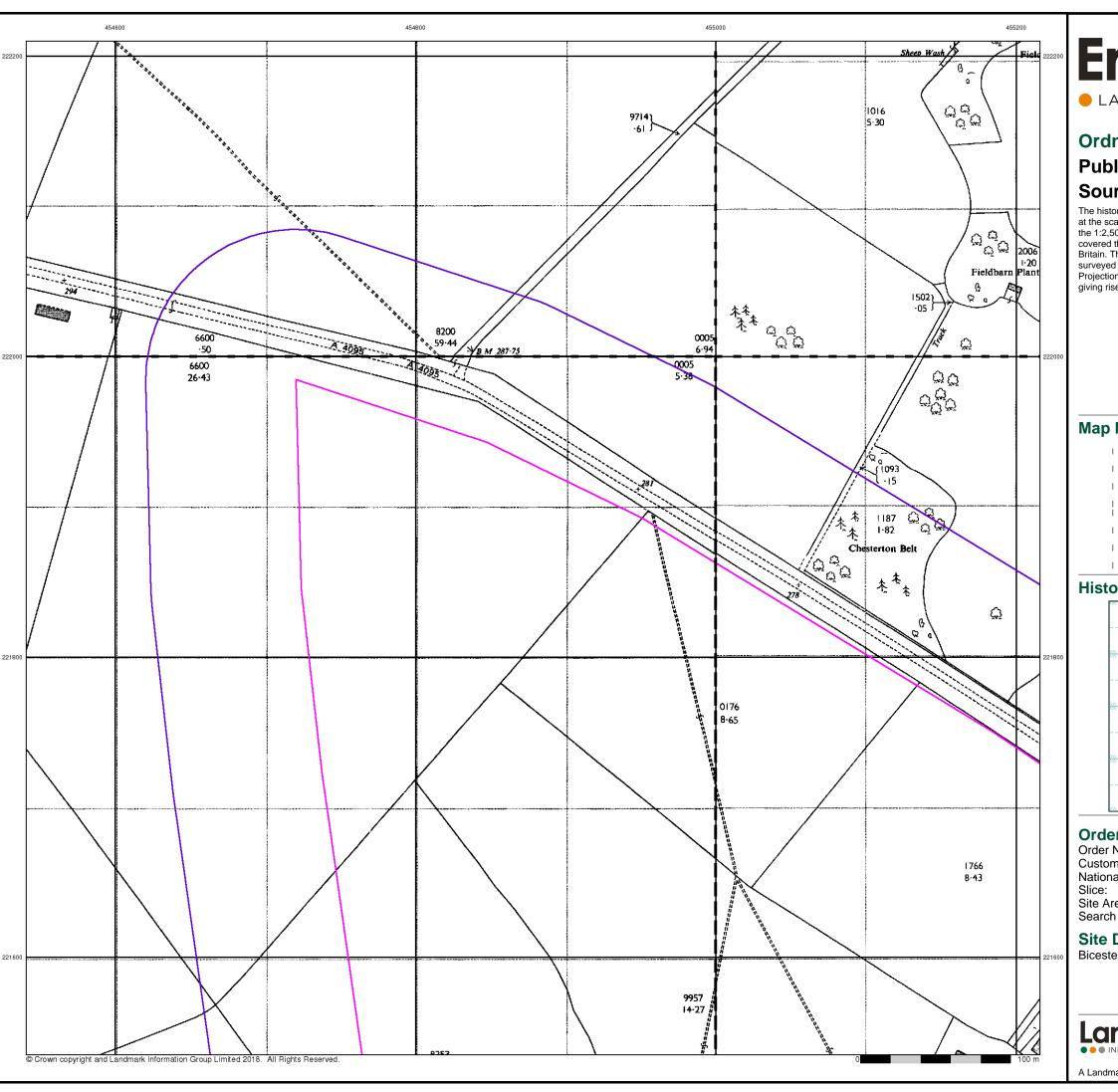
el: 0844 844 9952 ax: 0844 844 9951 eb: www.envirocheck.co.uk

A Landmark Information Group Service v50.0 26-Jan-2018 Page 11 of 11









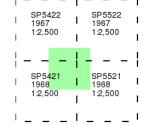
LANDMARK INFORMATION GROUP®

Ordnance Survey Plan

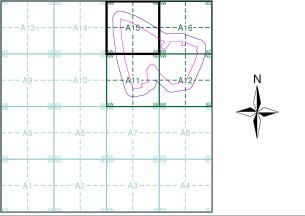
Published 1967 - 1968 Source map scale - 1:2,500

The historical maps shown were reproduced from maps predominantly held at the scale adopted for England, Wales and Scotland in the 1840's. In 1854 the 1:2,500 scale was adopted for mapping urban areas and by 1896 it covered the whole of what were considered to be the cultivated parts of Great Britain. The published date given below is often some years later than the surveyed date. Before 1938, all OS maps were based on the Cassini Projection, with independent surveys of a single county or group of counties, giving rise to significant inaccuracies in outlying areas.

Map Name(s) and Date(s)



Historical Map - Segment A15



Order Details

Order Number: 154470925_1_1 Customer Ref: 70042711 National Grid Reference: 454880, 221230

49.74 Site Area (Ha): Search Buffer (m):


Site Details

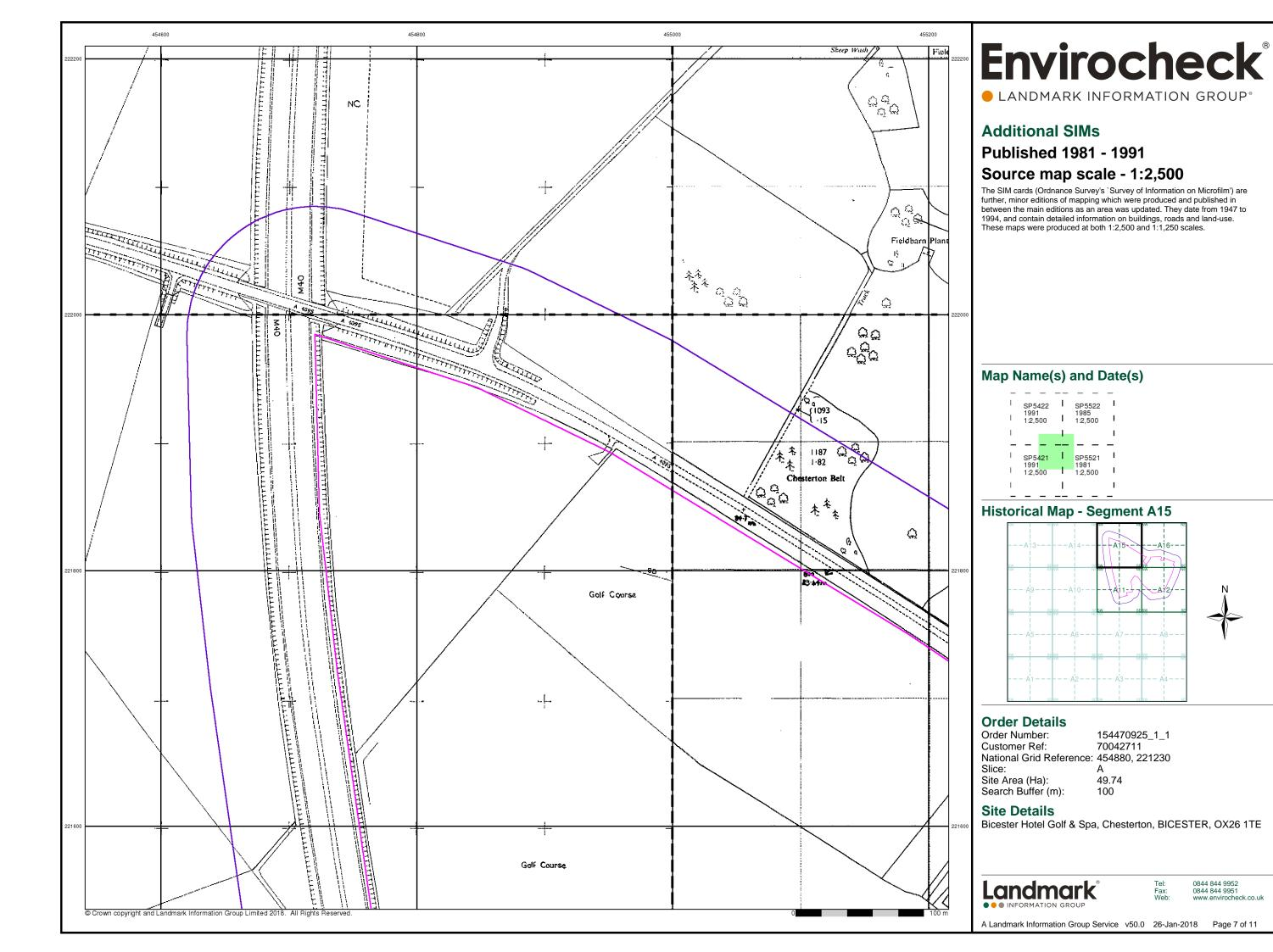
Bicester Hotel Golf & Spa, Chesterton, BICESTER, OX26 1TE




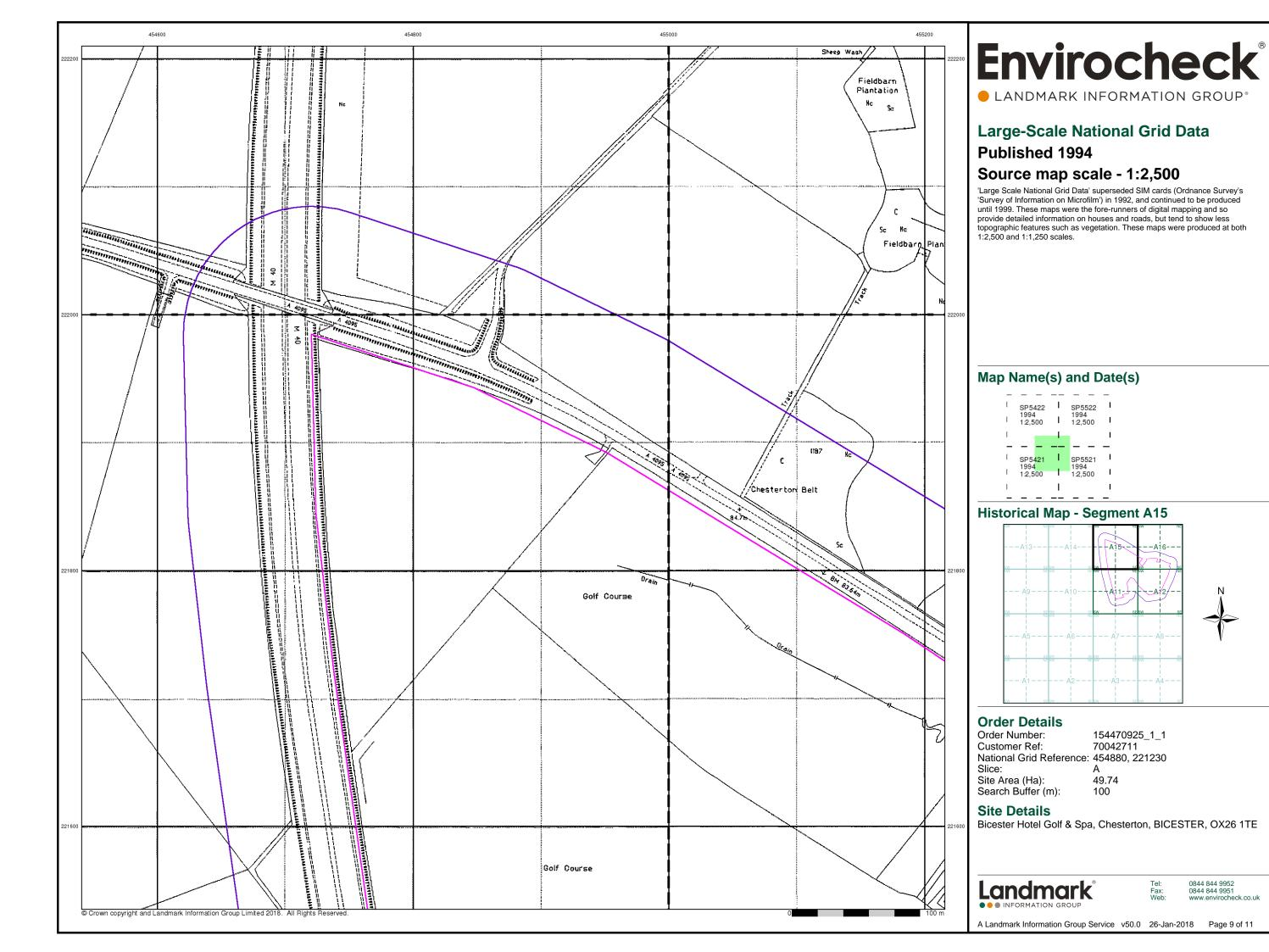
0844 844 9951 www.envirocheck.co.uk

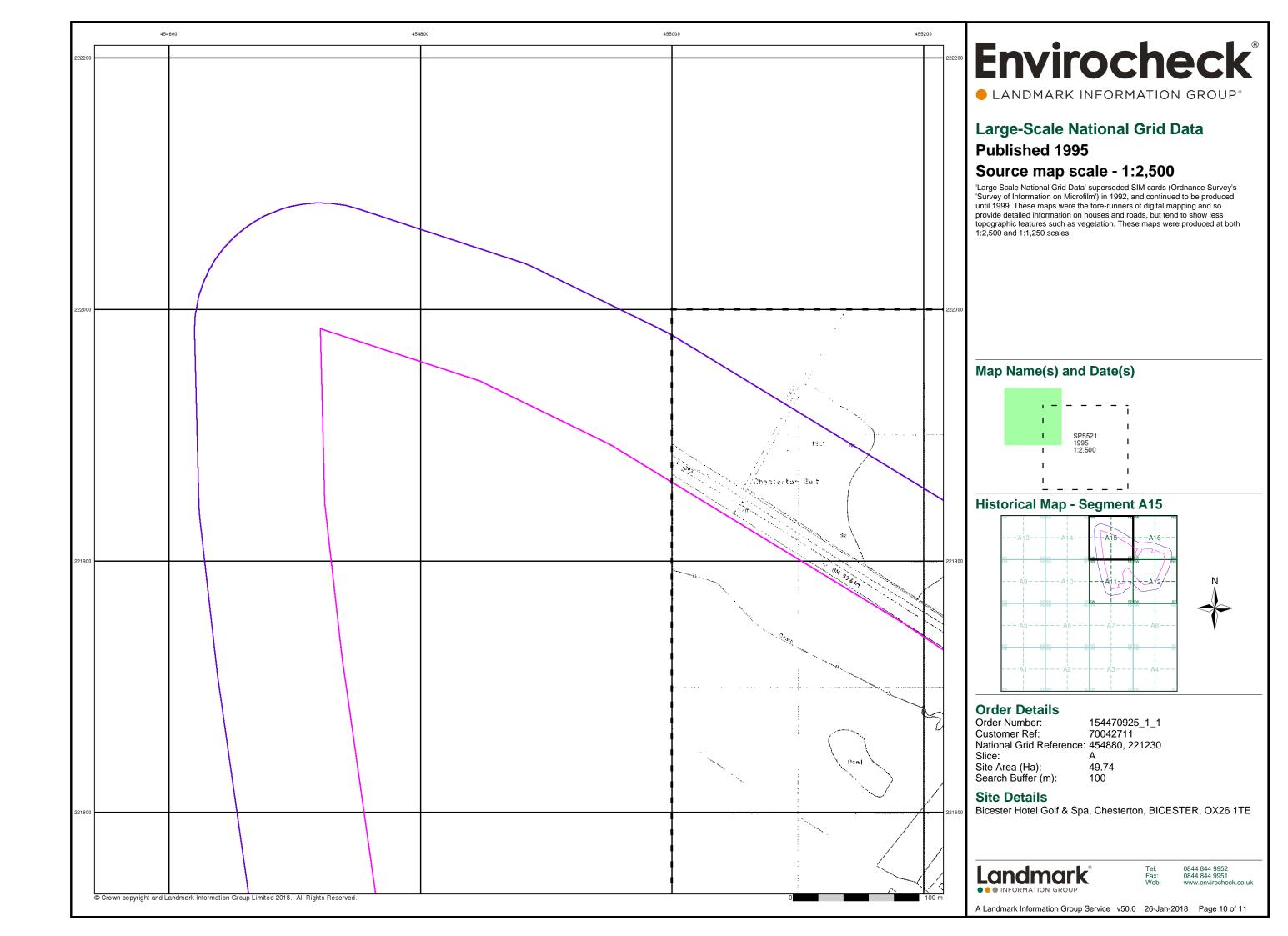
A Landmark Information Group Service v50.0 26-Jan-2018 Page 5 of 11











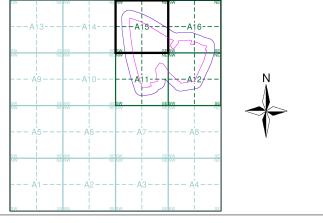


LANDMARK INFORMATION GROUP®

Historical Aerial Photography Published 1999

This aerial photography was produced by Getmapping, these vertical aerial photographs provide a seamless, full colour survey of the whole of Great Britain

Historical Aerial Photography - Segment A15



Order Details

Order Number: 154470925_1_1
Customer Ref: 70042711
National Grid Reference: 454880, 221230

Slice:

Site Area (Ha): Search Buffer (m): 49.74

Site Details

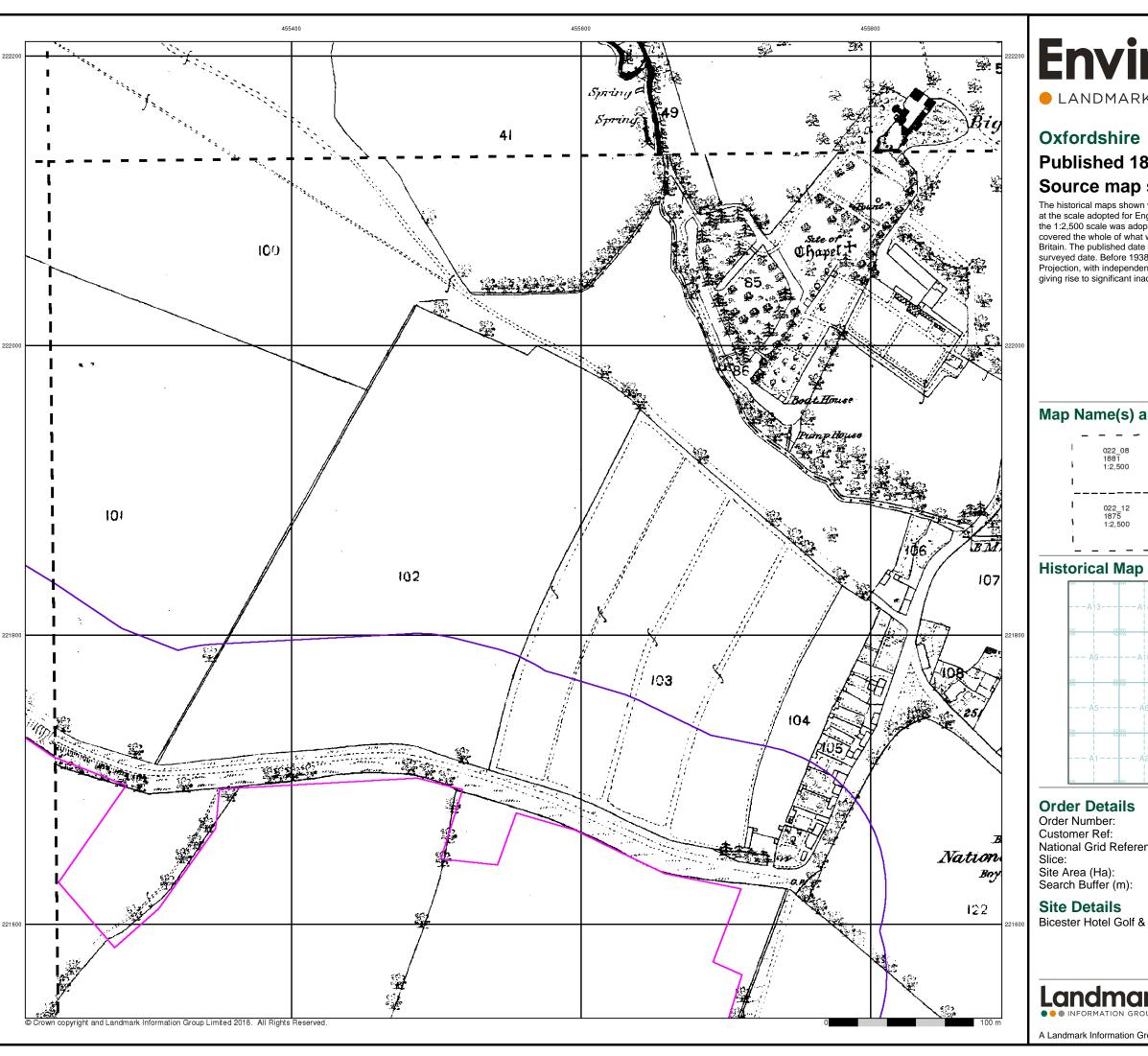
Bicester Hotel Golf & Spa, Chesterton, BICESTER, OX26 1TE

Landmark

INFORMATION GROUP

0844 844 9952 0844 844 9951 www.envirocheck.co.uk

A Landmark Information Group Service v50.0 26-Jan-2018 Page 11 of 11




LANDMARK INFORMATION GROUP®

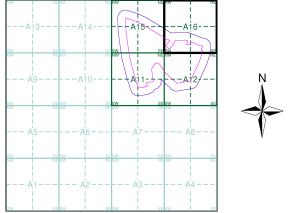
Published 1875 - 1881 Source map scale - 1:2,500

The historical maps shown were reproduced from maps predominantly held at the scale adopted for England, Wales and Scotland in the 1840's. In 1854 the 1:2,500 scale was adopted for mapping urban areas and by 1896 it covered the whole of what were considered to be the cultivated parts of Great Britain. The published date given below is often some years later than the surveyed date. Before 1938, all OS maps were based on the Cassini Projection, with independent surveys of a single county or group of counties, giving rise to significant inaccuracies in outlying areas.

Map Name(s) and Date(s)



Historical Map - Segment A16



154470925_1_1 70042711 National Grid Reference: 454880, 221230

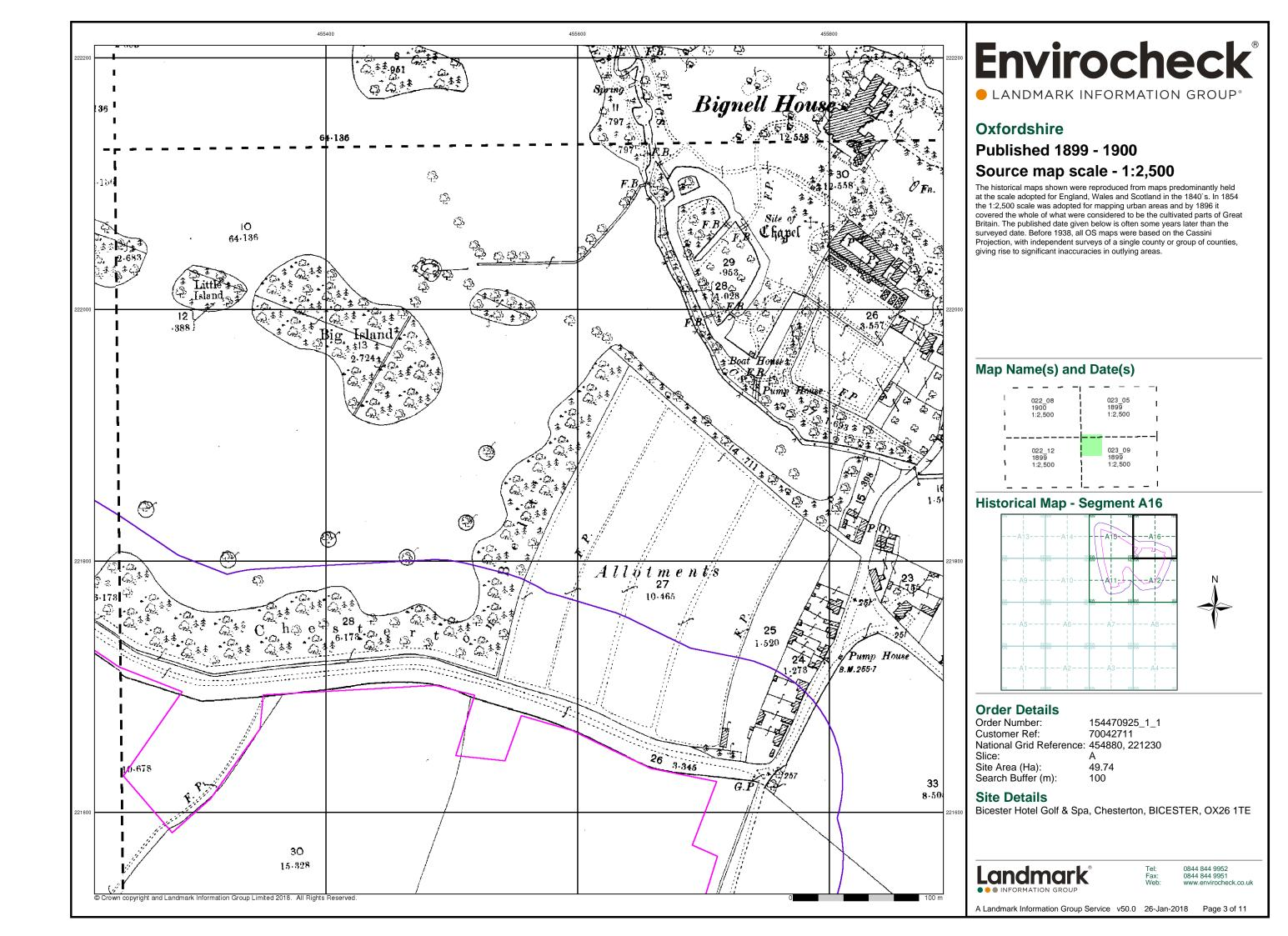
49.74

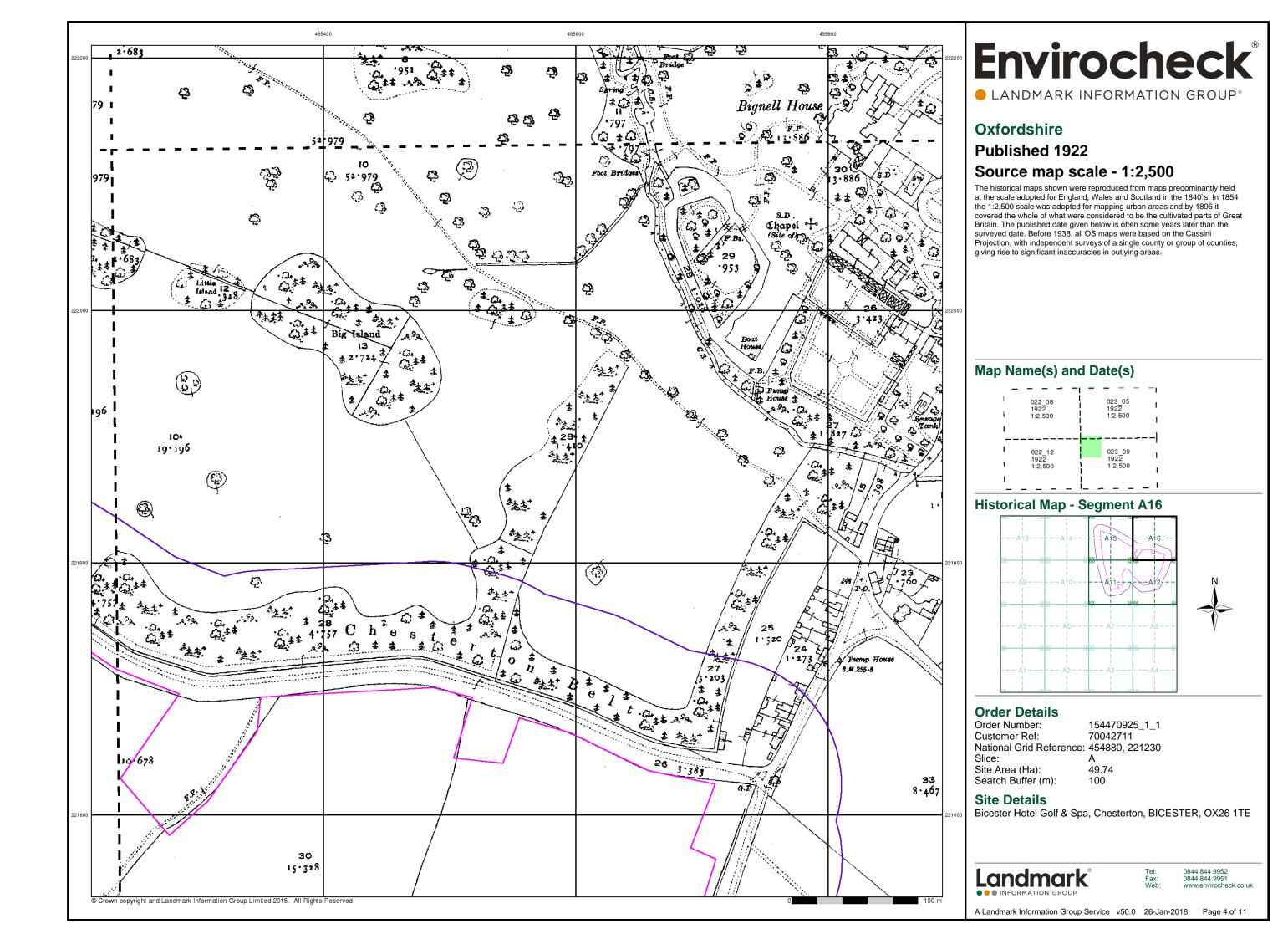
Bicester Hotel Golf & Spa, Chesterton, BICESTER, OX26 1TE

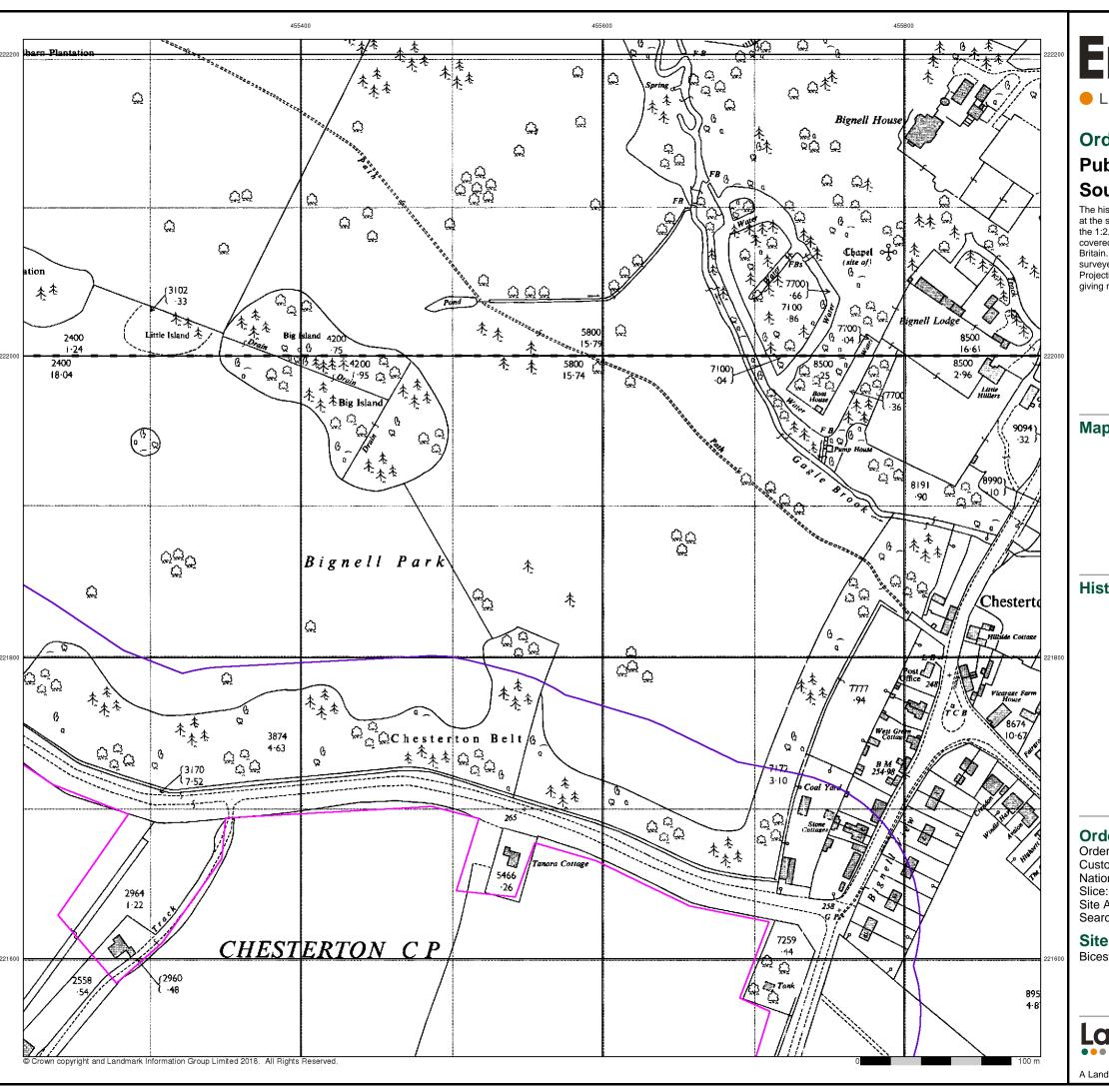
Landmark

0844 844 9951 www.envirocheck.co.uk

A Landmark Information Group Service v50.0 26-Jan-2018 Page 2 of 11







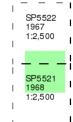
LANDMARK INFORMATION GROUP®

Ordnance Survey Plan

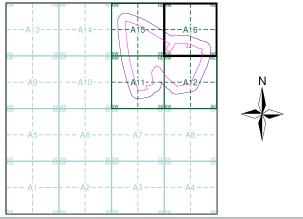
Published 1967 - 1968 Source map scale - 1:2,500

The historical maps shown were reproduced from maps predominantly held at the scale adopted for England, Wales and Scotland in the 1840's. In 1854 the 1:2,500 scale was adopted for mapping urban areas and by 1896 it covered the whole of what were considered to be the cultivated parts of Great Britain. The published date given below is often some years later than the surveyed date. Before 1938, all OS maps were based on the Cassini Projection, with independent surveys of a single county or group of counties, giving rise to significant inaccuracies in outlying areas.

Map Name(s) and Date(s)



Historical Map - Segment A16



Order Details

Order Number: 154470925_1_1 Customer Ref: 70042711 National Grid Reference: 454880, 221230

Site Area (Ha): Search Buffer (m): 49.74 100

Site Details

Bicester Hotel Golf & Spa, Chesterton, BICESTER, OX26 1TE

Landmark

0844 844 9951 www.envirocheck.co.uk

A Landmark Information Group Service v50.0 26-Jan-2018 Page 5 of 11

