


Oxfordshire

Published 1899

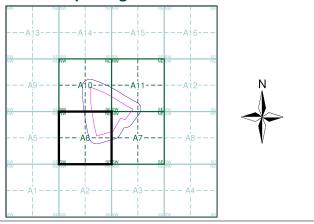
Source map scale - 1:2,500

The historical maps shown were reproduced from maps predominantly held at the scale adopted for England, Wales and Scotland in the 1840's. In 1854 the 1:2,500 scale was adopted for mapping urban areas and by 1896 it covered the whole of what were considered to be the cultivated parts of Great Britain. The published date given below is often some years later than the surveyed date. Before 1938, all OS maps were based on the Cassini Projection, with independent surveys of a single county or group of counties, giving rise to significant inaccuracies in outlying areas.

Map Name(s) and Date(s)



Historical Map - Segment A6



Order Details

 Order Number:
 195713619_1_1

 Customer Ref:
 B071596.001

 National Grid Reference:
 454930, 221680

 Slice:
 A

 Site Area (Ha):
 19.39

 Search Buffer (m):
 100

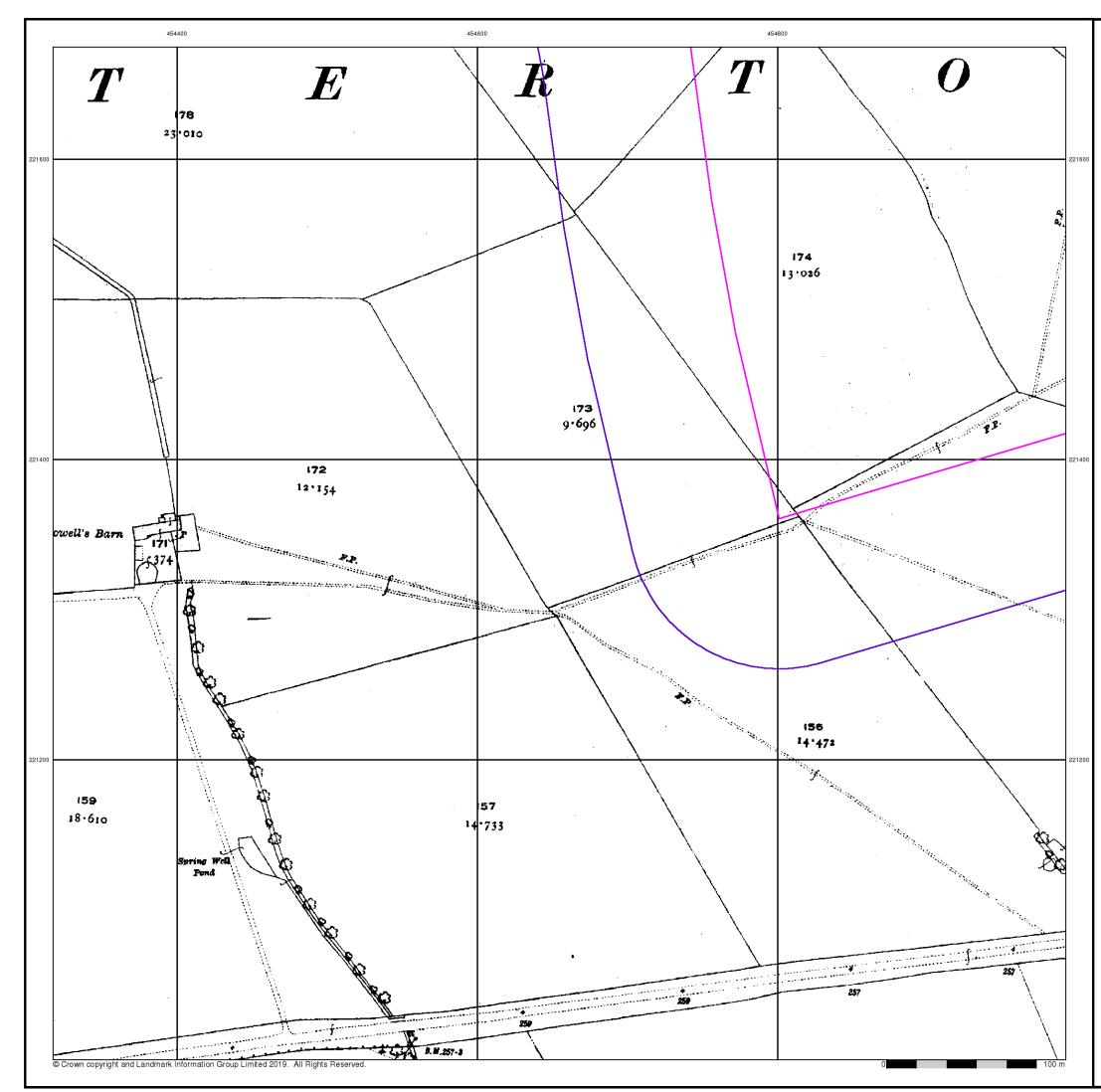
Site Details

Great Wolf Lodge, Chesterton, Bicester, Bicester, Oxfordshire, OX26 1TE



Tel: Fax: Web: 0844 844 9952 0844 844 9951 www.envirocheck.co.uk

Page 3 of 8



C-curtins


Oxfordshire

Published 1922

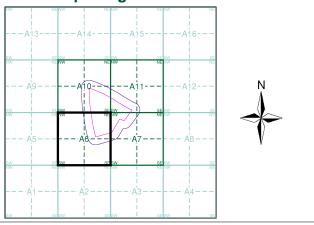
Source map scale - 1:2,500

The historical maps shown were reproduced from maps predominantly held at the scale adopted for England, Wales and Scotland in the 1840's. In 1854 the 1:2,500 scale was adopted for mapping urban areas and by 1896 it covered the whole of what were considered to be the cultivated parts of Great Britain. The published date given below is often some years later than the surveyed date. Before 1938, all OS maps were based on the Cassini Projection, with independent surveys of a single county or group of counties, giving rise to significant inaccuracies in outlying areas.

Map Name(s) and Date(s)



Historical Map - Segment A6



Order Details

 Order Number:
 195713619_1_1

 Customer Ref:
 B071596.001

 National Grid Reference:
 454930, 221680

 Slice:
 A

 Site Area (Ha):
 19.39

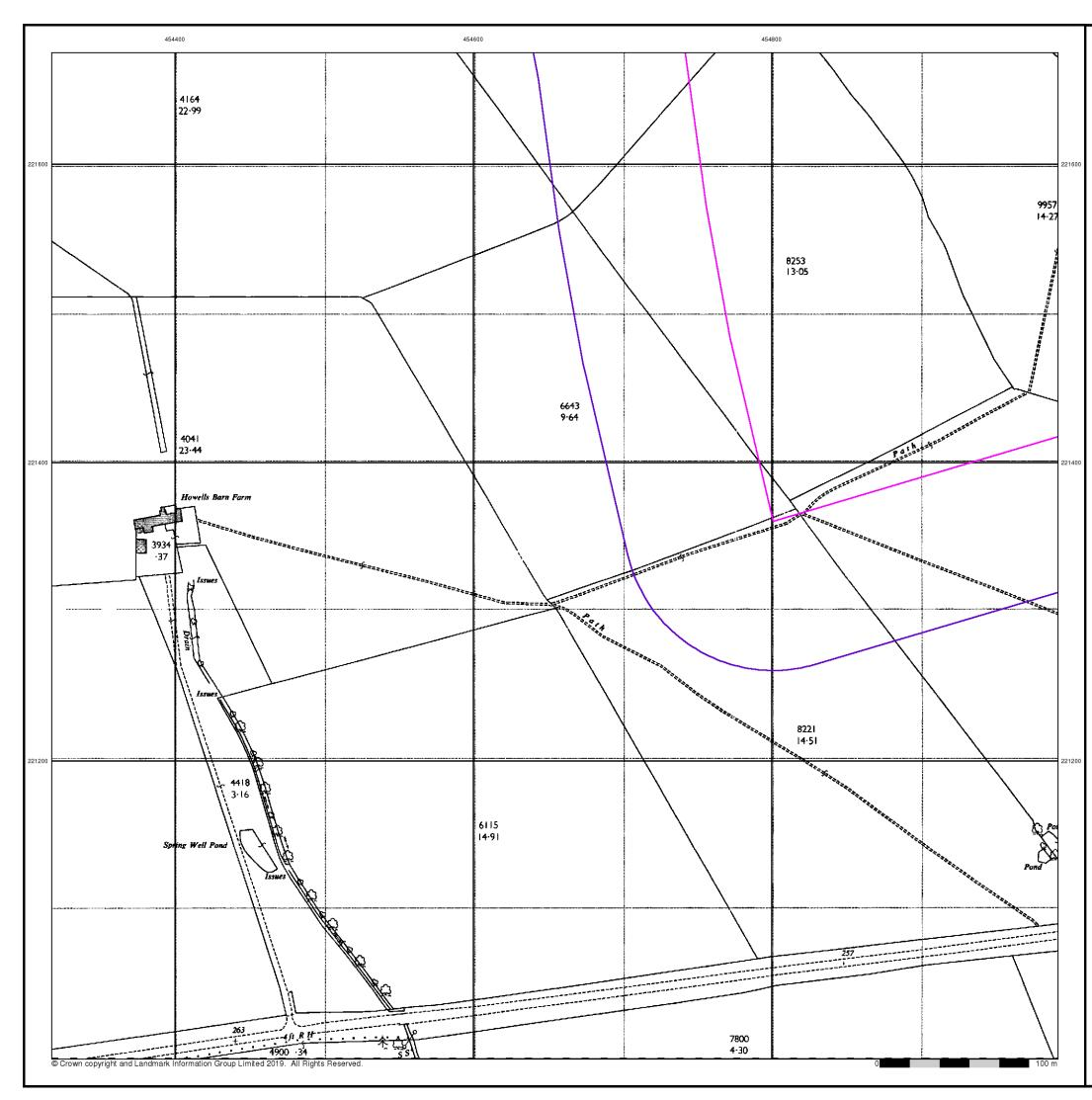
 Search Buffer (m):
 100

Site Details

Great Wolf Lodge, Chesterton, Bicester, Bicester, Oxfordshire, OX26 1TE



Tel: Fax: Web:

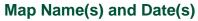



Ordnance Survey Plan

Published 1968

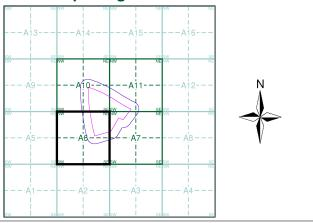
Source map scale - 1:2,500

The historical maps shown were reproduced from maps predominantly held at the scale adopted for England, Wales and Scotland in the 1840's. In 1854 the 1:2,500 scale was adopted for mapping urban areas and by 1896 it covered the whole of what were considered to be the cultivated parts of Great Britain. The published date given below is often some years later than the surveyed date. Before 1938, all OS maps were based on the Cassini Projection, with independent surveys of a single county or group of counties, giving rise to significant inaccuracies in outlying areas.





Historical Map - Segment A6



Order Details

 Order Number:
 195713619_1_1

 Customer Ref:
 B071596.001

 National Grid Reference:
 454930, 221680

 Slice:
 A

 Site Area (Ha):
 19.39

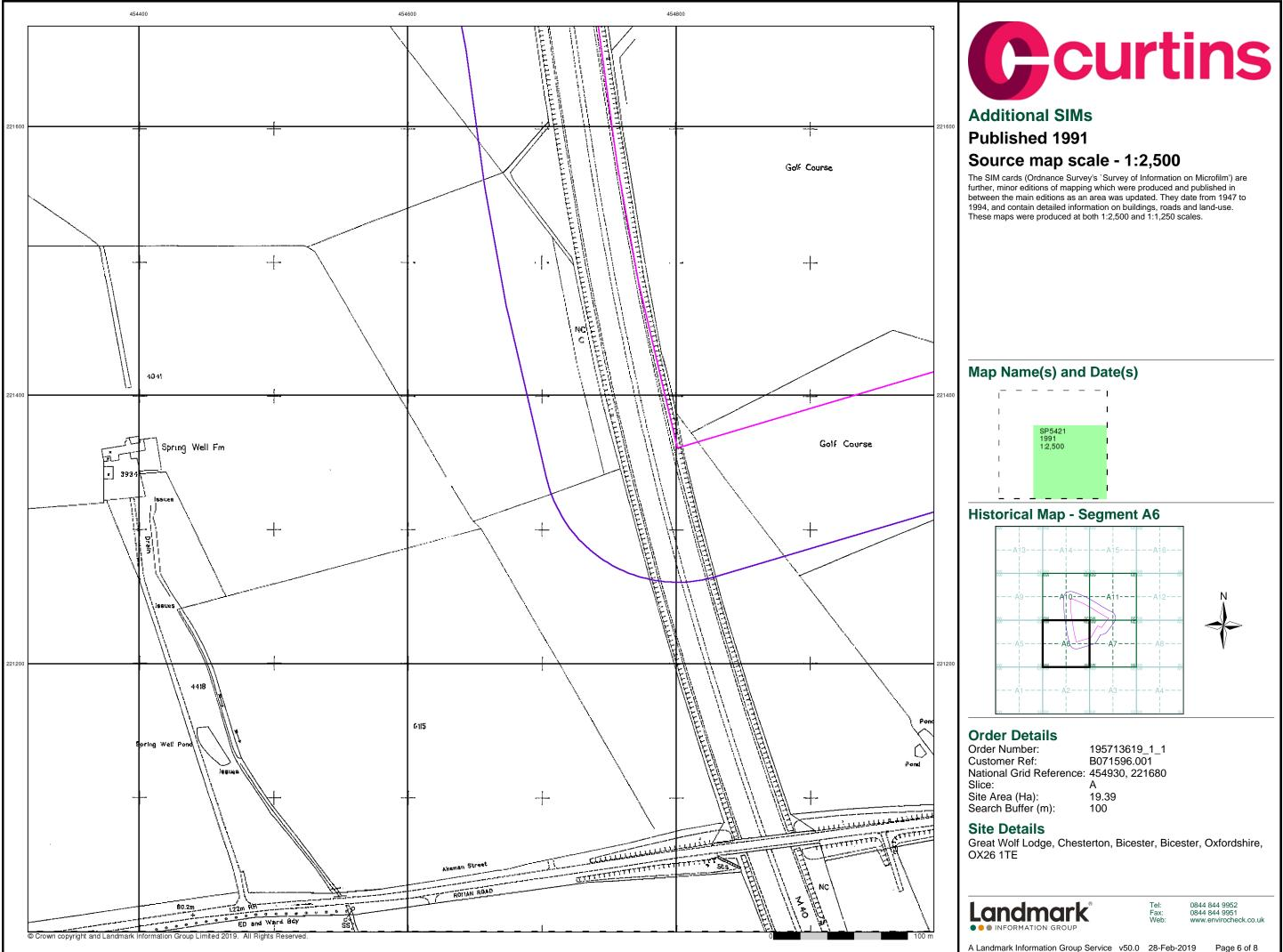
 Search Buffer (m):
 100

Site Details

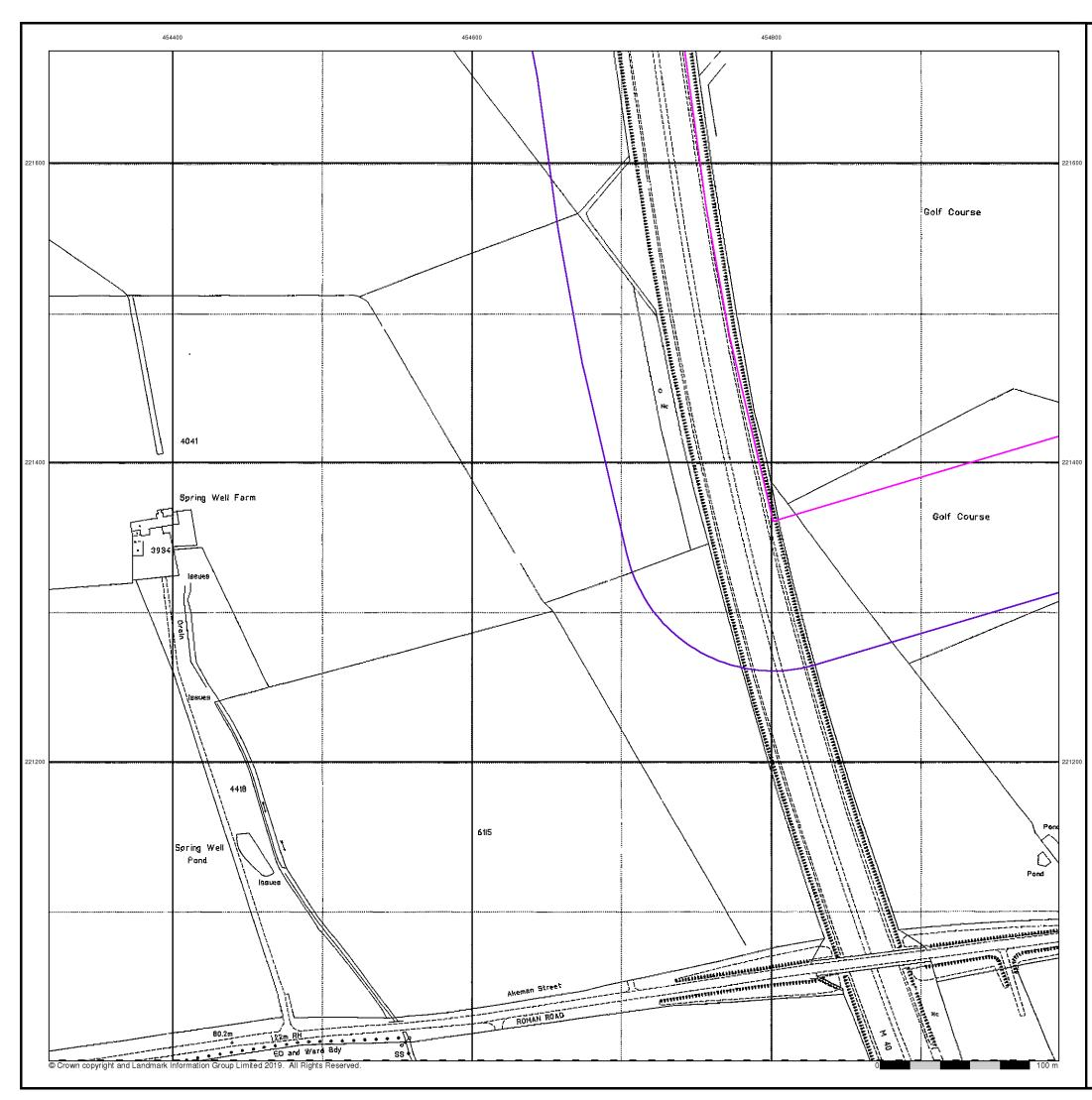
Great Wolf Lodge, Chesterton, Bicester, Bicester, Oxfordshire, OX26 1TE







Page 6 of 8

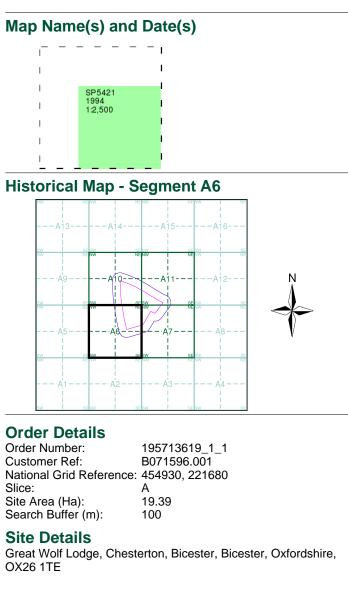


Large-Scale National Grid Data

Published 1994

Source map scale - 1:2,500

'Large Scale National Grid Data' superseded SIM cards (Ordnance Survey's 'Survey of Information on Microfilm') in 1992, and continued to be produced until 1999. These maps were the fore-runners of digital mapping and so provide detailed information on houses and roads, but tend to show less topographic features such as vegetation. These maps were produced at both 1:2,500 and 1:1,250 scales.









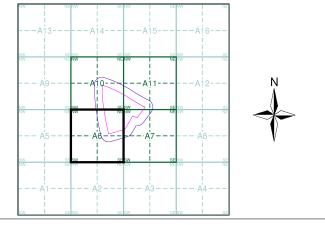


Historical Aerial Photography

Published 1999

This aerial photography was produced by Getmapping, these vertical aerial photographs provide a seamless, full colour survey of the whole of Great Britain

Historical Aerial Photography - Segment A6



Order Details

 Order Number:
 195713619_1_1

 Customer Ref:
 B071596.001

 National Grid Reference:
 454930, 221680

 Slice:
 A

 Site Area (Ha):
 19.39

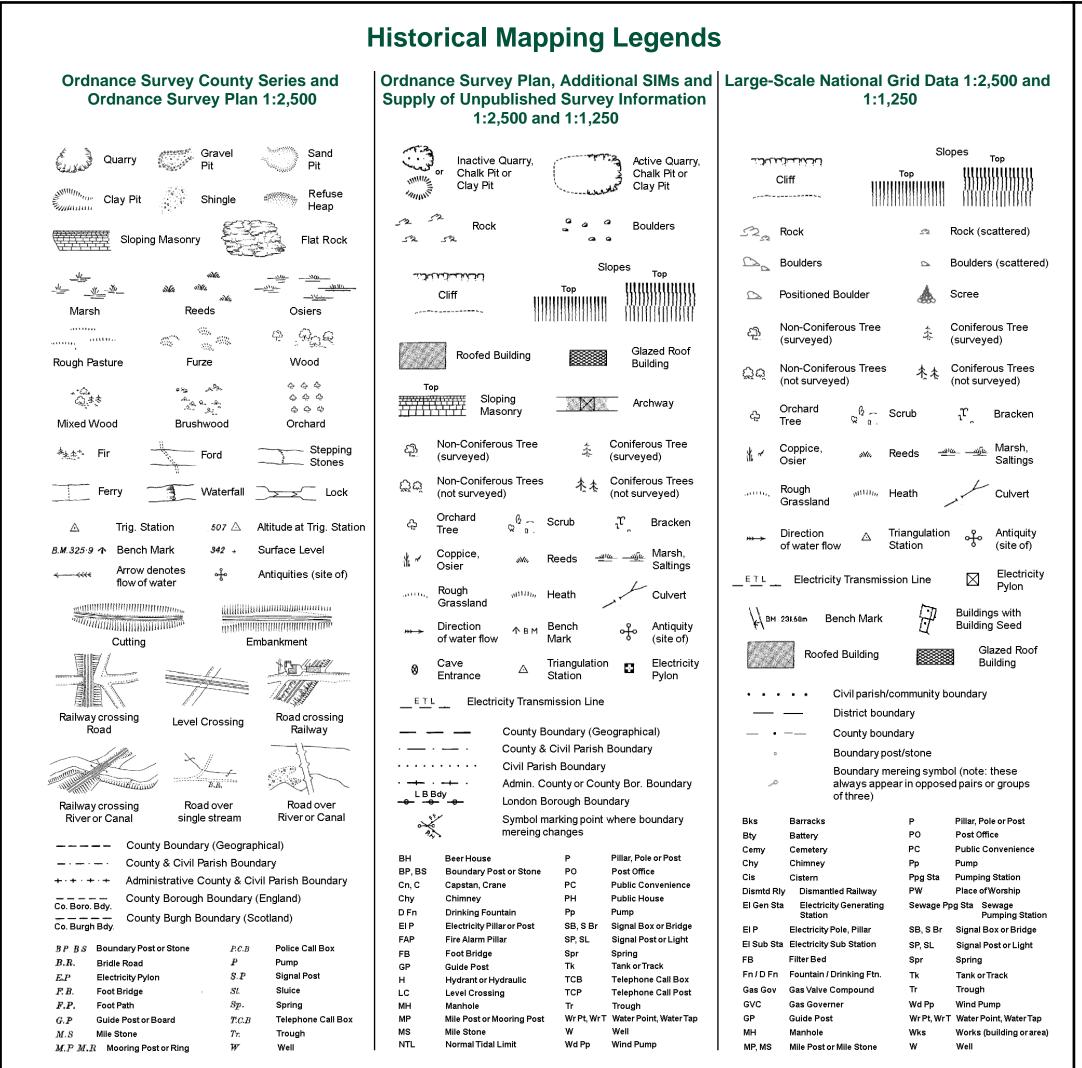
 Search Buffer (m):
 100

Site Details

Great Wolf Lodge, Chesterton, Bicester, Bicester, Oxfordshire, OX26 1TE





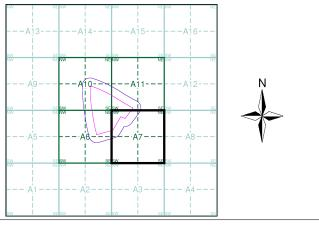


Ccurtins

Historical Mapping & Photography included:

Mapping Type	Scale	Date	Pg
Oxfordshire	1:2,500	1875	2
Oxfordshire	1:2,500	1899	3
Oxfordshire	1:2,500	1922	4
Ordnance Survey Plan	1:2,500	1968	5
Supply of Unpublished Survey Information	1:2,500	1974	6
Additional SIMs	1:2,500	1981 - 1991	7
Additional SIMs	1:2,500	1985	8
Large-Scale National Grid Data	1:2,500	1994	9
Large-Scale National Grid Data	1:2,500	1995	10
Historical Aerial Photography	1:2,500	1999	11

Historical Map - Segment A7



Order Details

Order Number: Customer Ref: National Grid Reference: 454930, 221680 Slice: Α Site Area (Ha): Search Buffer (m): 100

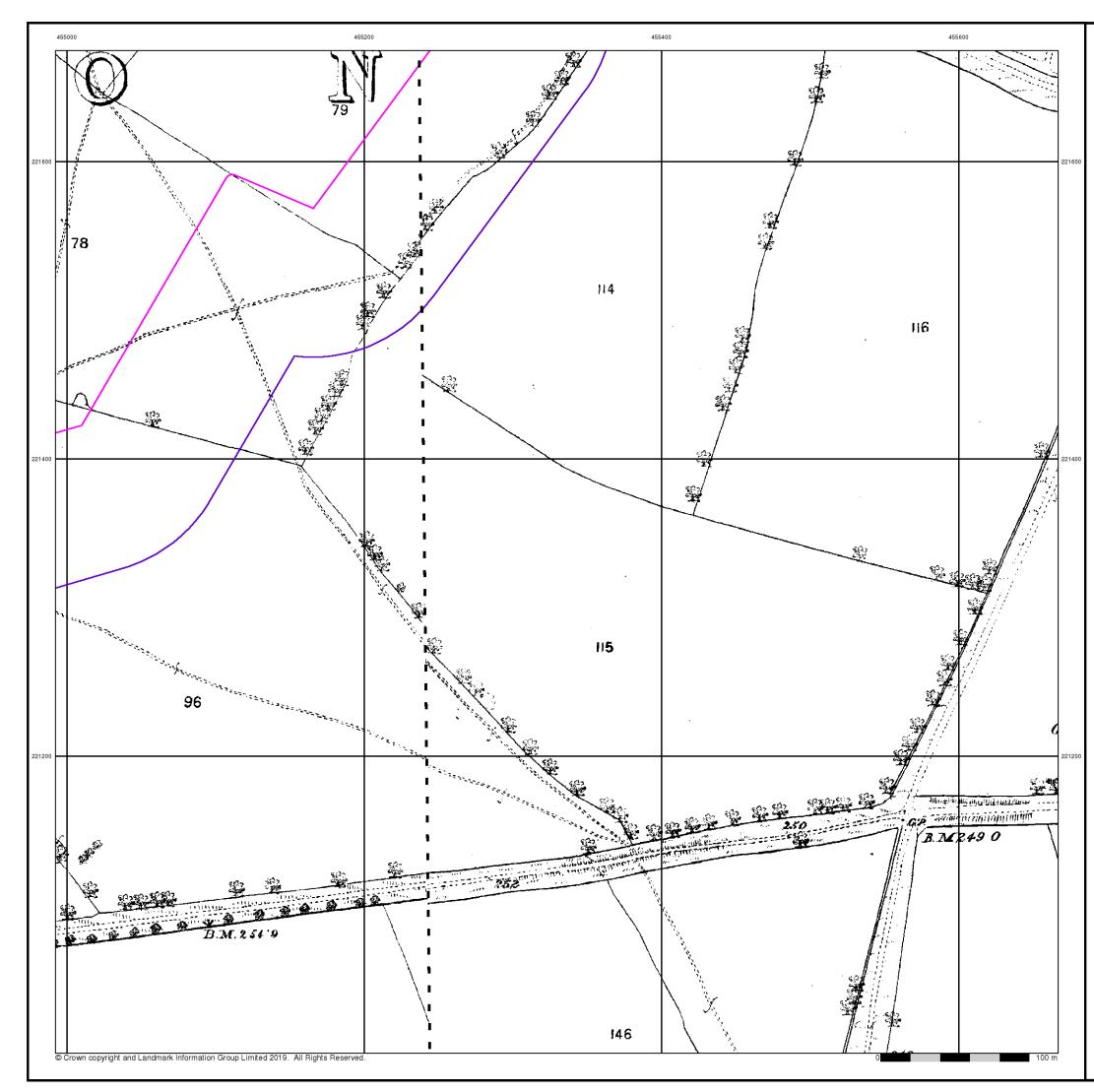
195713619_1_1 B071596.001 19.39

Site Details

Great Wolf Lodge, Chesterton, Bicester, Bicester, Oxfordshire, OX26 1TE







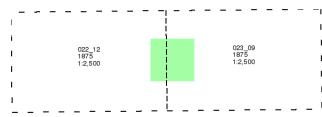
Oxfordshire

Published 1875

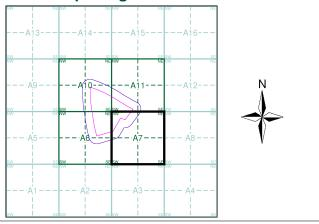
Source map scale - 1:2,500

The historical maps shown were reproduced from maps predominantly held at the scale adopted for England, Wales and Scotland in the 1840's. In 1854 the 1:2,500 scale was adopted for mapping urban areas and by 1896 it covered the whole of what were considered to be the cultivated parts of Great Britain. The published date given below is often some years later than the surveyed date. Before 1938, all OS maps were based on the Cassini Projection, with independent surveys of a single county or group of counties, giving rise to significant inaccuracies in outlying areas.

Map Name(s) and Date(s)



Historical Map - Segment A7



Order Details

 Order Number:
 195713619_1_1

 Customer Ref:
 B071596.001

 National Grid Reference:
 454930, 221680

 Slice:
 A

 Site Area (Ha):
 19.39

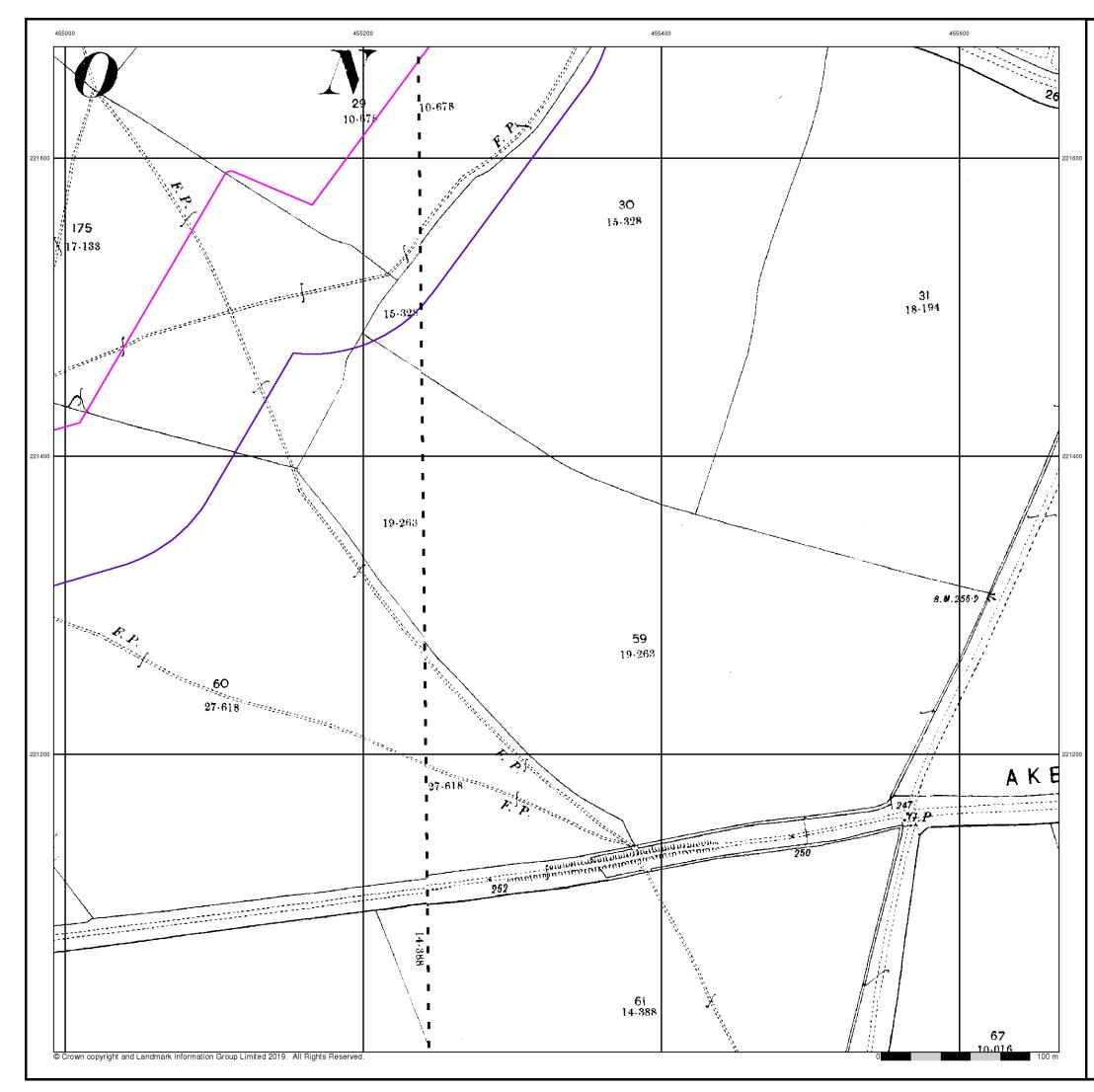
 Search Buffer (m):
 100

Site Details

Great Wolf Lodge, Chesterton, Bicester, Bicester, Oxfordshire, OX26 1TE



Tel: Fax: Web:



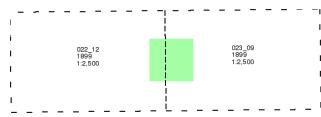
Oxfordshire

Published 1899

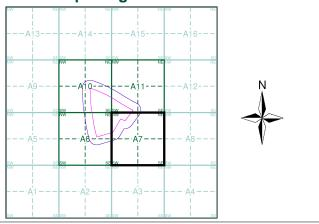
Source map scale - 1:2,500

The historical maps shown were reproduced from maps predominantly held at the scale adopted for England, Wales and Scotland in the 1840's. In 1854 the 1:2,500 scale was adopted for mapping urban areas and by 1896 it covered the whole of what were considered to be the cultivated parts of Great Britain. The published date given below is often some years later than the surveyed date. Before 1938, all OS maps were based on the Cassini Projection, with independent surveys of a single county or group of counties, giving rise to significant inaccuracies in outlying areas.

Map Name(s) and Date(s)



Historical Map - Segment A7



Order Details

 Order Number:
 195713619_1_1

 Customer Ref:
 B071596.001

 National Grid Reference:
 454930, 221680

 Slice:
 A

 Site Area (Ha):
 19.39

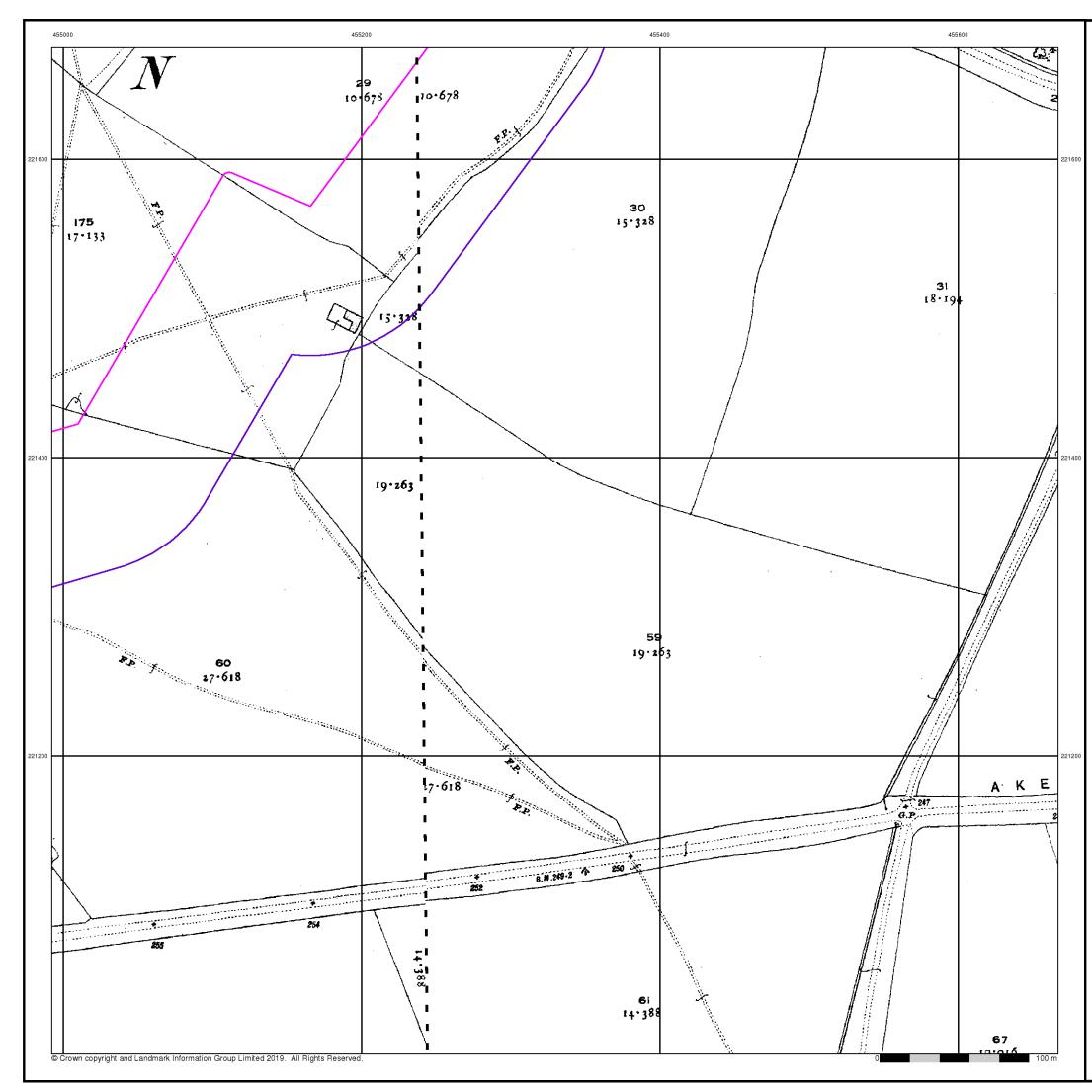
 Search Buffer (m):
 100

Site Details

Great Wolf Lodge, Chesterton, Bicester, Bicester, Oxfordshire, OX26 1TE



Tel: Fax: Web:



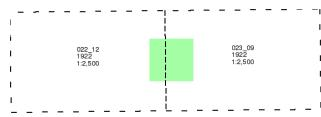
Oxfordshire

Published 1922


Source map scale - 1:2,500

The historical maps shown were reproduced from maps predominantly held at the scale adopted for England, Wales and Scotland in the 1840's. In 1854 the 1:2,500 scale was adopted for mapping urban areas and by 1896 it covered the whole of what were considered to be the cultivated parts of Great Britain. The published date given below is often some years later than the surveyed date. Before 1938, all OS maps were based on the Cassini Projection, with independent surveys of a single county or group of counties, giving rise to significant inaccuracies in outlying areas.

Map Name(s) and Date(s)



Historical Map - Segment A7



Order Details

 Order Number:
 195713619_1_1

 Customer Ref:
 B071596.001

 National Grid Reference:
 454930, 221680

 Slice:
 A

 Site Area (Ha):
 19.39

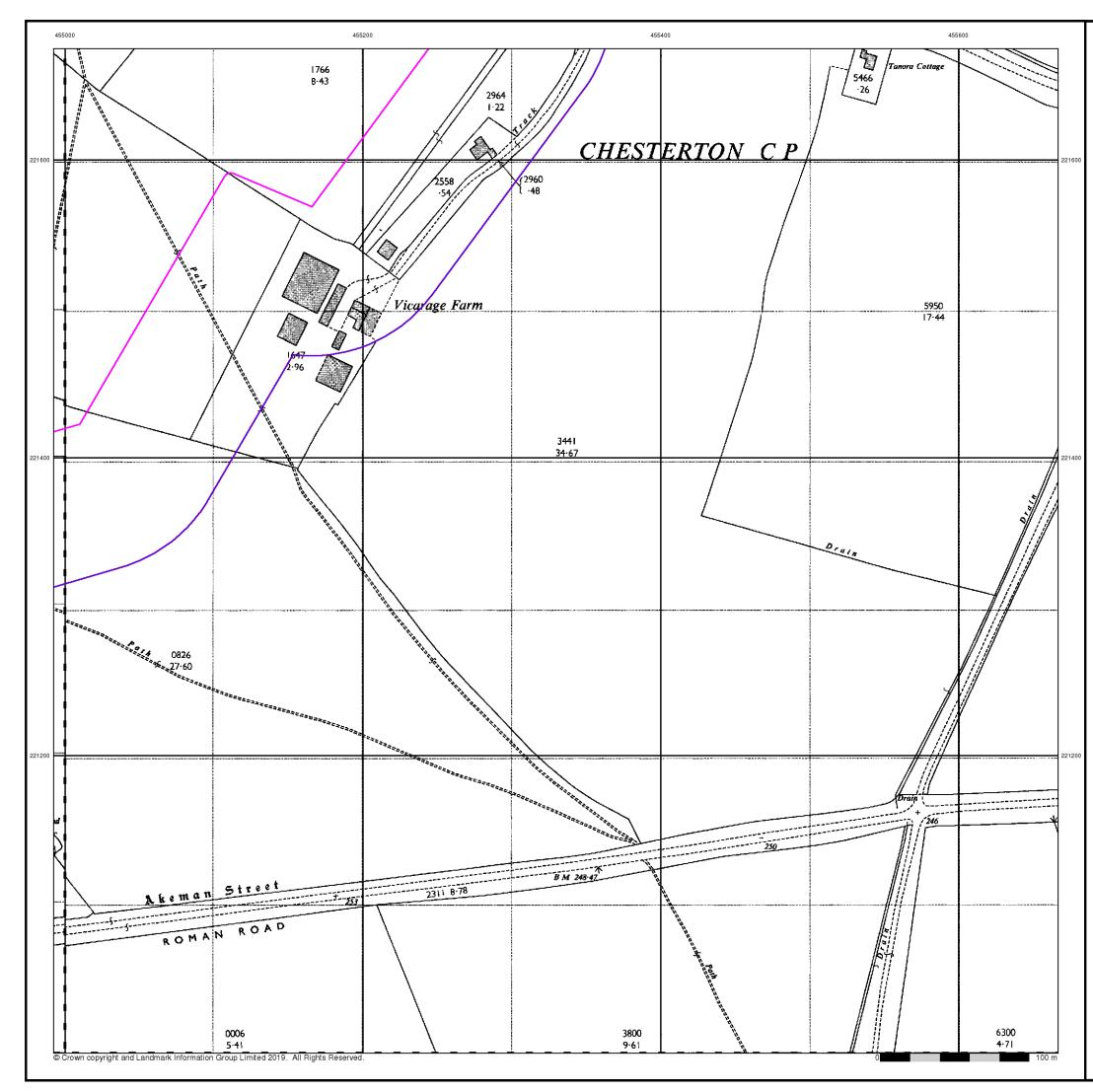
 Search Buffer (m):
 100

Site Details

Great Wolf Lodge, Chesterton, Bicester, Bicester, Oxfordshire, OX26 1TE



Tel: Fax: Web:




Ordnance Survey Plan

Published 1968

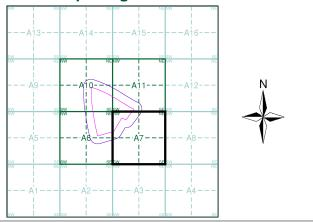
Source map scale - 1:2,500

The historical maps shown were reproduced from maps predominantly held at the scale adopted for England, Wales and Scotland in the 1840's. In 1854 the 1:2,500 scale was adopted for mapping urban areas and by 1896 it covered the whole of what were considered to be the cultivated parts of Great Britain. The published date given below is often some years later than the surveyed date. Before 1938, all OS maps were based on the Cassini Projection, with independent surveys of a single county or group of counties, giving rise to significant inaccuracies in outlying areas.

Map Name(s) and Date(s)



Historical Map - Segment A7



Order Details

 Order Number:
 195713619_1_1

 Customer Ref:
 B071596.001

 National Grid Reference:
 454930, 221680

 Slice:
 A

 Site Area (Ha):
 19.39

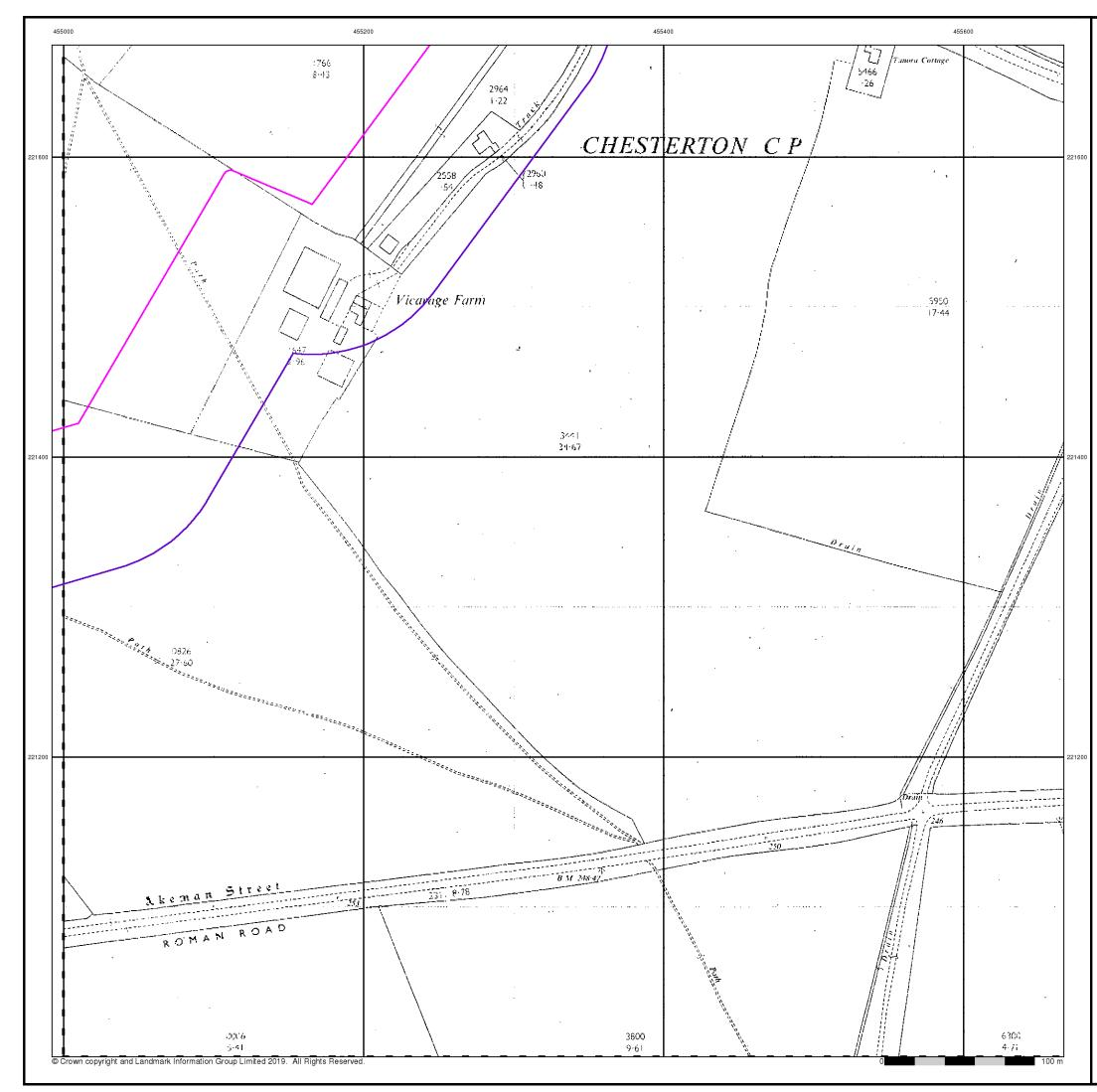
 Search Buffer (m):
 100

Site Details

Great Wolf Lodge, Chesterton, Bicester, Bicester, Oxfordshire, OX26 1TE



Tel: Fax: Web:

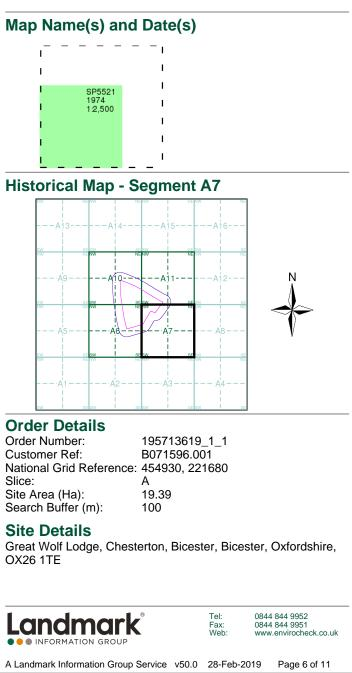


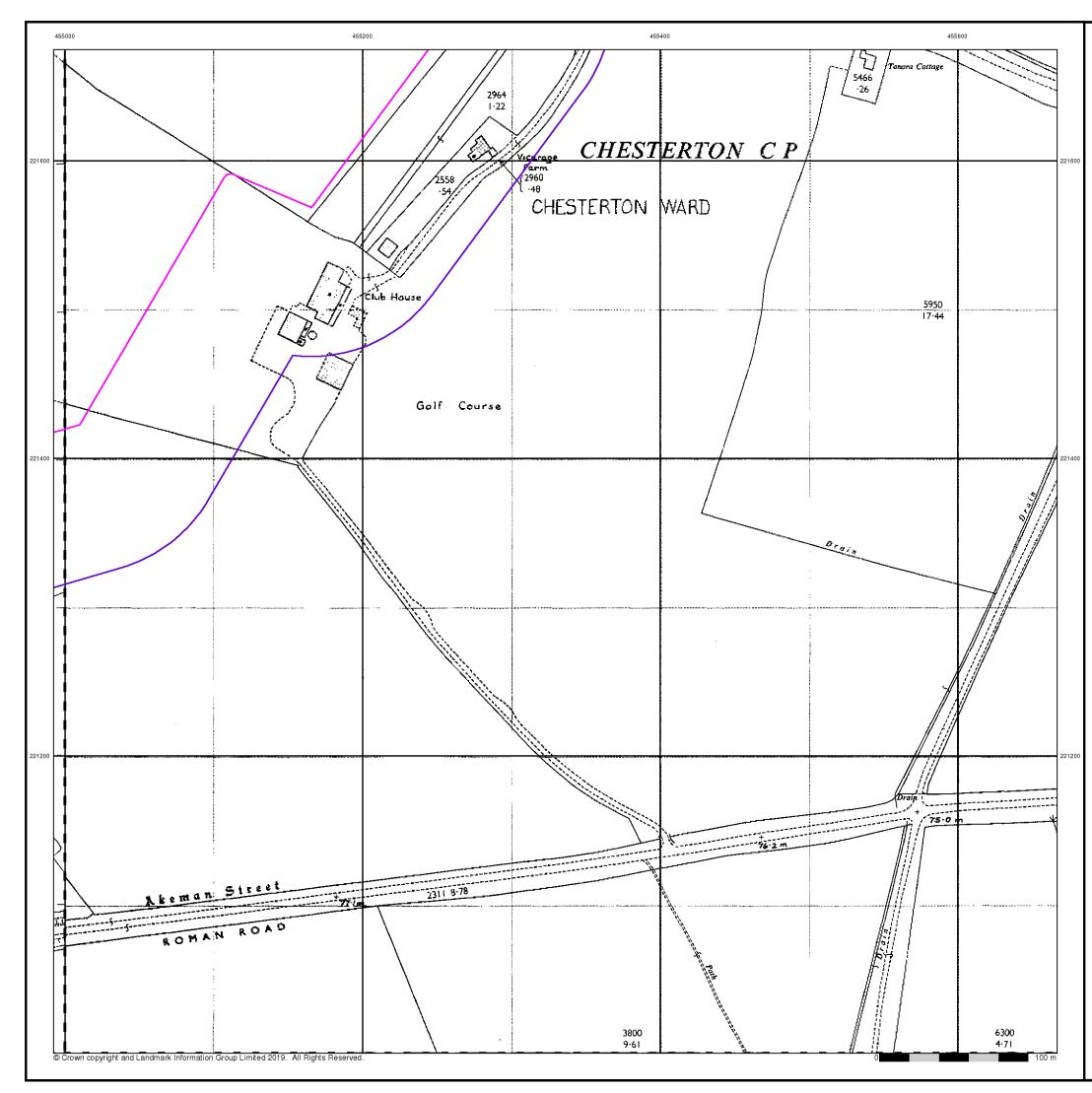
Supply of Unpublished Survey Information

Published 1974

Source map scale - 1:2,500

SUSI maps (Supply of Unpublished Survey Information) were produced between 1972 and 1977, mainly for internal use at Ordnance Survey. These were more of a `work-in-progress' plan as they showed updates of individual areas on a map. These maps were unpublished, and they do not represent a single moment in time. They were produced at both 1:2,500 and 1:1,250 scales.






Additional SIMs

Published 1981 - 1991

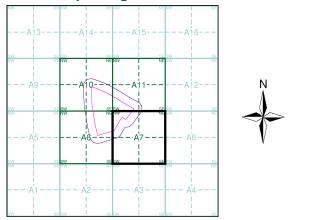
Source map scale - 1:2,500

The SIM cards (Ordnance Survey's `Survey of Information on Microfilm') are further, minor editions of mapping which were produced and published in between the main editions as an area was updated. They date from 1947 to 1994, and contain detailed information on buildings, roads and land-use. These maps were produced at both 1:2,500 and 1:1,250 scales.

Map Name(s) and Date(s)



Historical Map - Segment A7



Order Details

 Order Number:
 195713619_1_1

 Customer Ref:
 B071596.001

 National Grid Reference:
 454930, 221680

 Slice:
 A

 Site Area (Ha):
 19.39

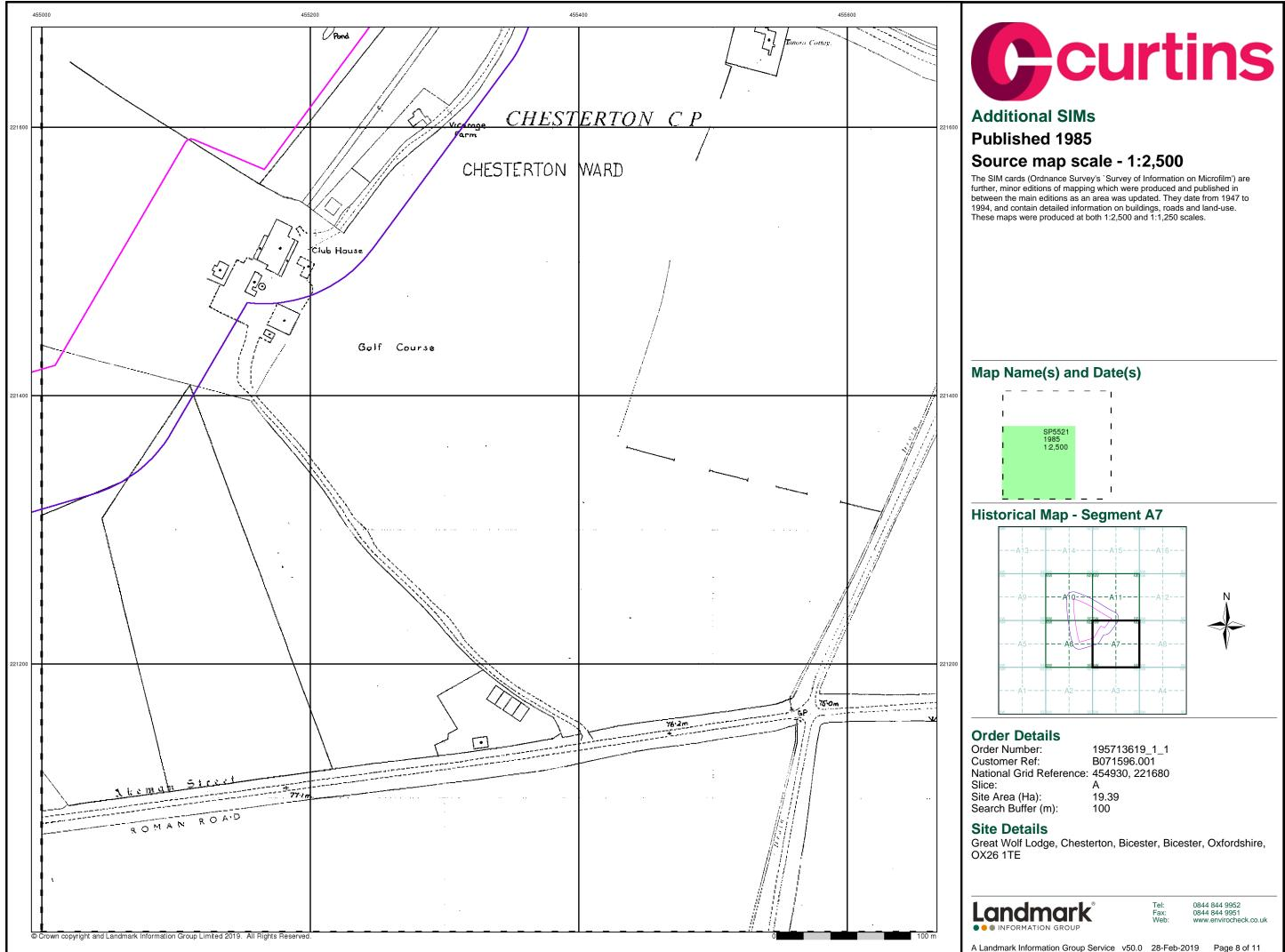
 Search Buffer (m):
 100

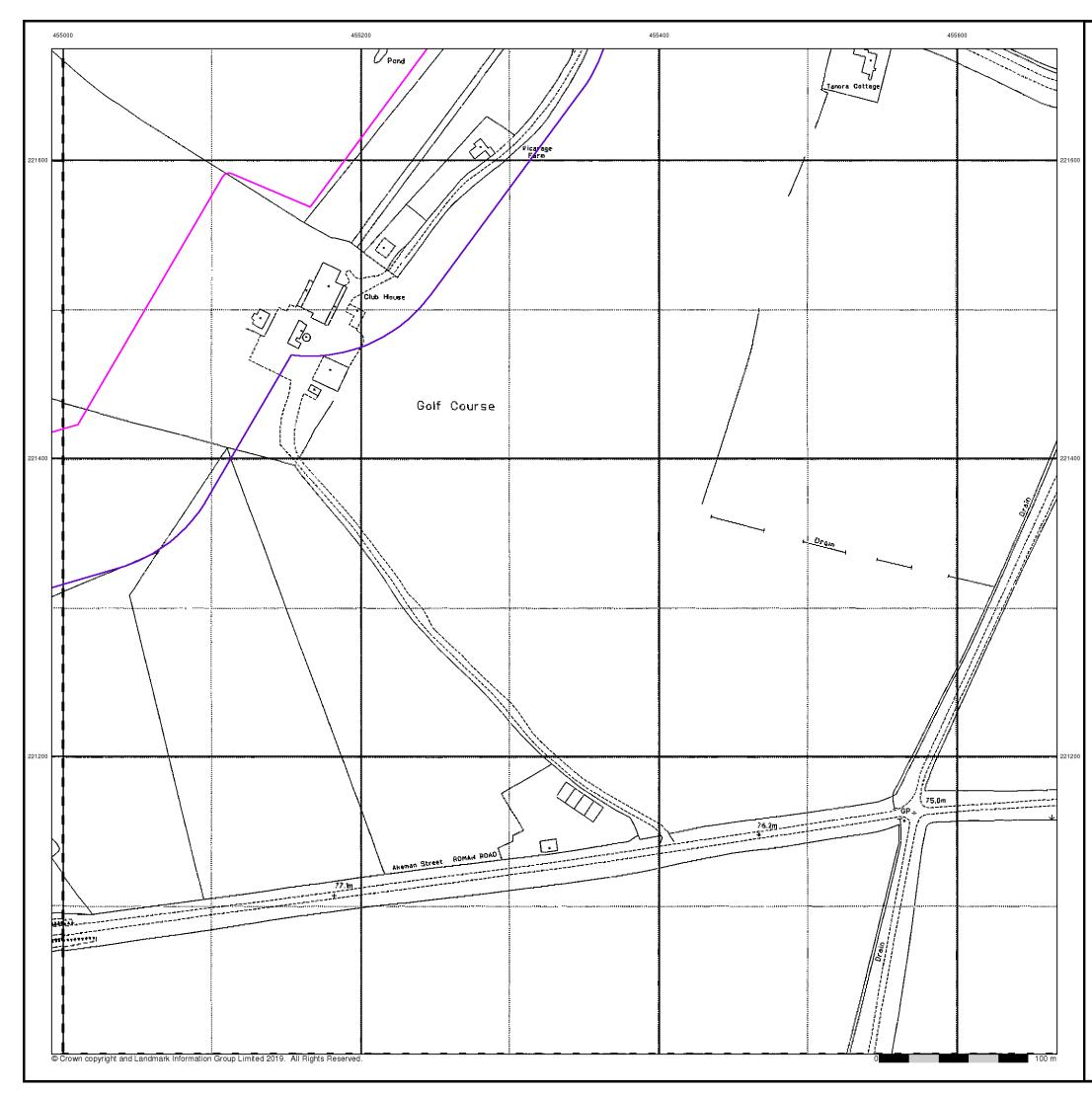
Site Details

Great Wolf Lodge, Chesterton, Bicester, Bicester, Oxfordshire, OX26 1TE









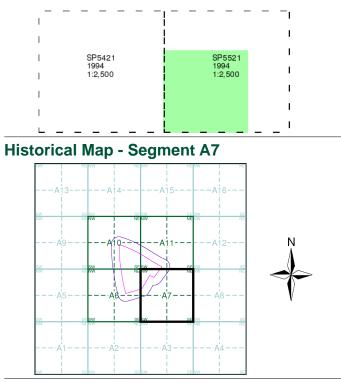
Large-Scale National Grid Data

Published 1994

Source map scale - 1:2,500

'Large Scale National Grid Data' superseded SIM cards (Ordnance Survey's 'Survey of Information on Microfilm') in 1992, and continued to be produced until 1999. These maps were the fore-runners of digital mapping and so provide detailed information on houses and roads, but tend to show less topographic features such as vegetation. These maps were produced at both 1:2,500 and 1:1,250 scales.

Map Name(s) and Date(s)



Order Details

 Order Number:
 195713619_1_1

 Customer Ref:
 B071596.001

 National Grid Reference:
 454930, 221680

 Slice:
 A

 Site Area (Ha):
 19.39

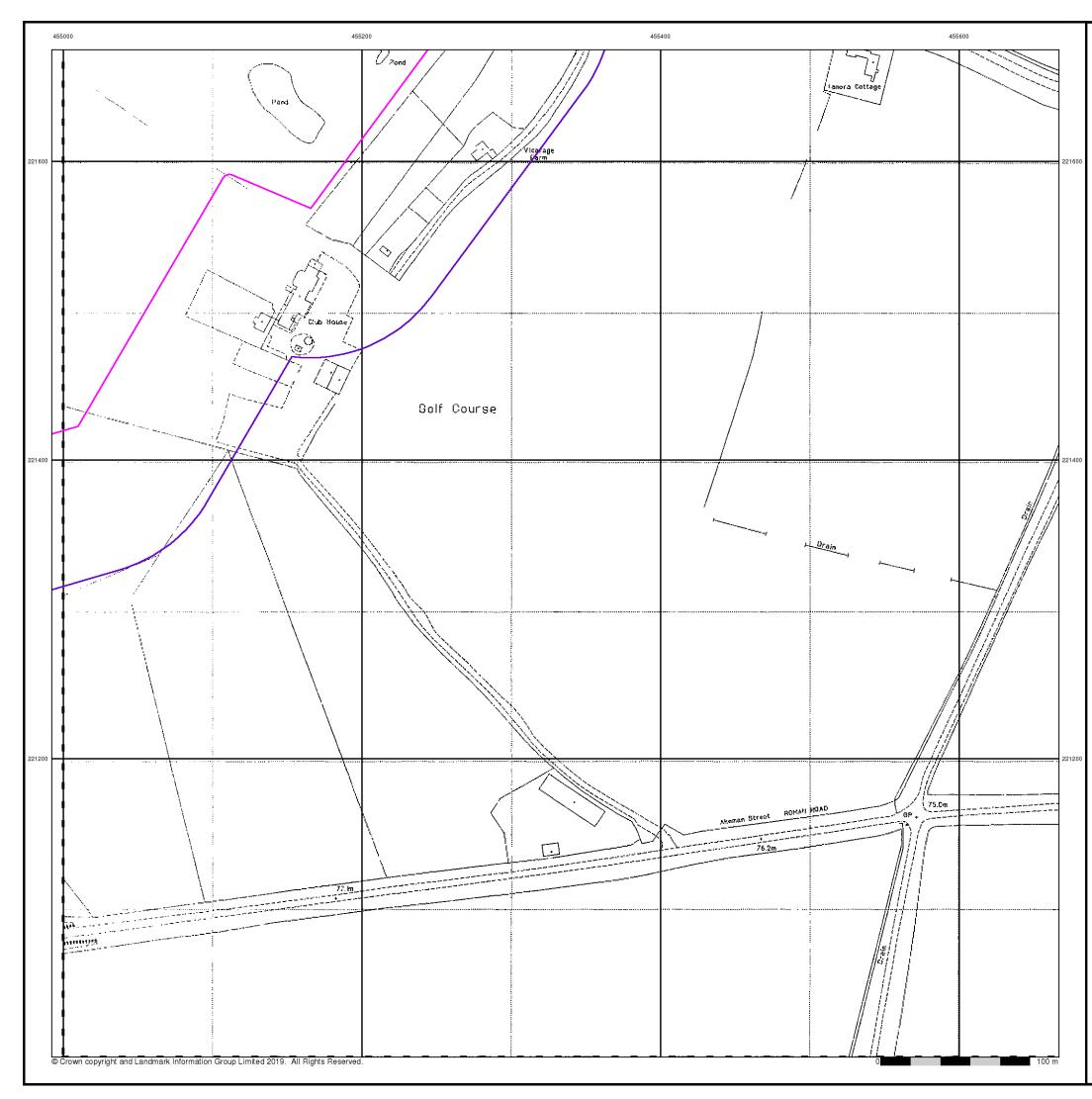
 Search Buffer (m):
 100

Site Details

Great Wolf Lodge, Chesterton, Bicester, Bicester, Oxfordshire, OX26 $\ensuremath{\mathsf{1TE}}$





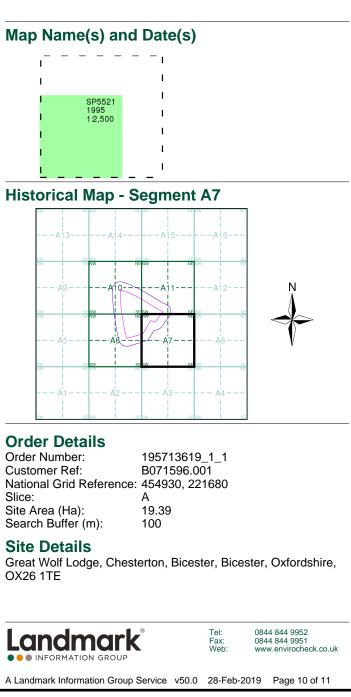


Large-Scale National Grid Data

Published 1995

Source map scale - 1:2,500

'Large Scale National Grid Data' superseded SIM cards (Ordnance Survey's 'Survey of Information on Microfilm') in 1992, and continued to be produced until 1999. These maps were the fore-runners of digital mapping and so provide detailed information on houses and roads, but tend to show less topographic features such as vegetation. These maps were produced at both 1:2,500 and 1:1,250 scales.







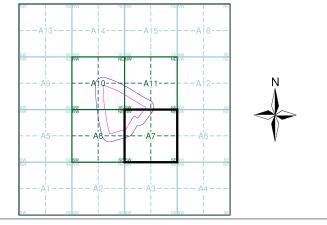


Historical Aerial Photography

Published 1999

This aerial photography was produced by Getmapping, these vertical aerial photographs provide a seamless, full colour survey of the whole of Great Britain

Historical Aerial Photography - Segment A7



Order Details

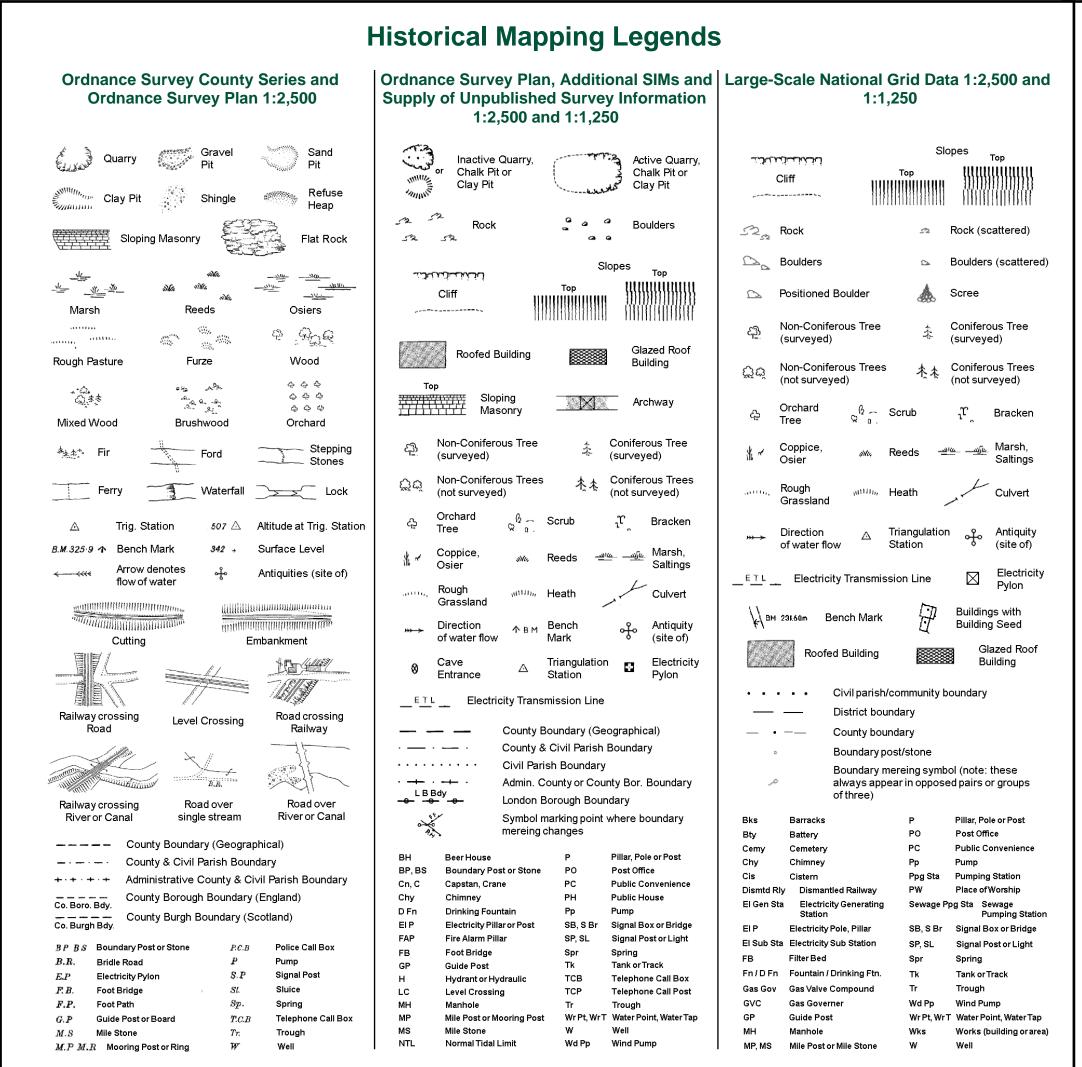
Order Number:195713619_1_1Customer Ref:B071596.001National Grid Reference:454930, 221680Slice:ASite Area (Ha):19.39Search Buffer (m):100

Site Details

Great Wolf Lodge, Chesterton, Bicester, Bicester, Oxfordshire, OX26 1TE





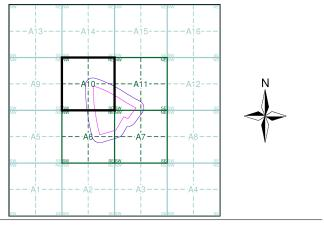


Ccurtins

Historical Mapping & Photography included:

Mapping Type	Scale	Date	Pg
Oxfordshire	1:2,500	1875 - 1881	2
Oxfordshire	1:2,500	1899 - 1900	3
Oxfordshire	1:2,500	1922	4
Ordnance Survey Plan	1:2,500	1967 - 1968	5
Additional SIMs	1:2,500	1991	6
Large-Scale National Grid Data	1:2,500	1994	7
Historical Aerial Photography	1:2,500	1999	8

Historical Map - Segment A10



Order Details

Order Number: Customer Ref: National Grid Reference: 454930, 221680 Slice: Α Site Area (Ha): Search Buffer (m): 100

195713619_1_1 B071596.001 19.39

Site Details

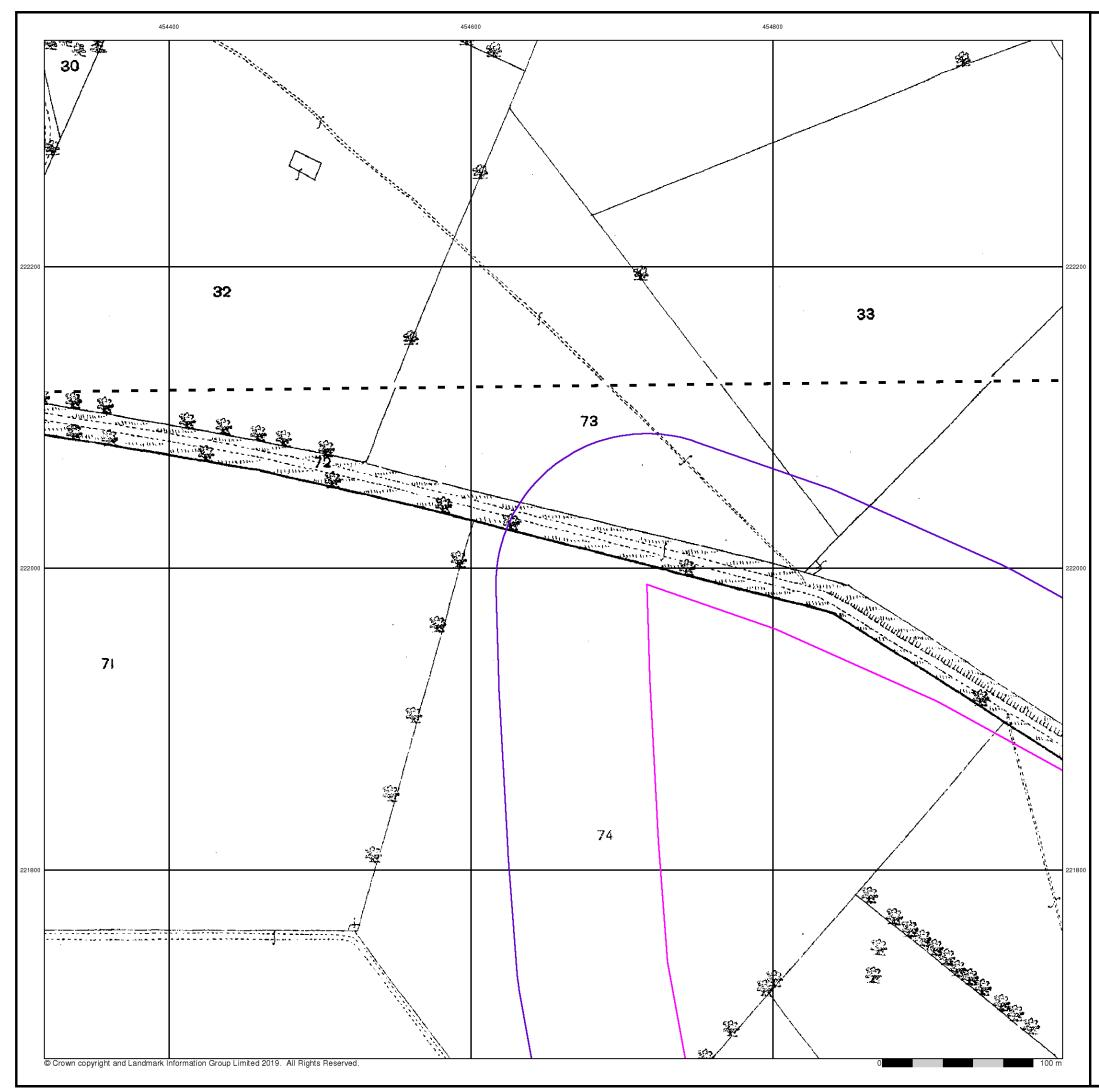
Great Wolf Lodge, Chesterton, Bicester, Bicester, Oxfordshire, OX26 1TE





0844 844 9952 0844 844 9951 www.envirocheck.co.uk

Page 1 of 8



C-curtins


Oxfordshire

Published 1875 - 1881

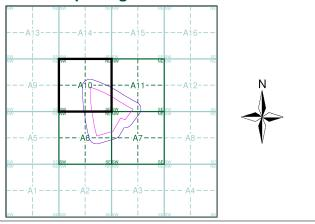
Source map scale - 1:2,500

The historical maps shown were reproduced from maps predominantly held at the scale adopted for England, Wales and Scotland in the 1840's. In 1854 the 1:2,500 scale was adopted for mapping urban areas and by 1896 it covered the whole of what were considered to be the cultivated parts of Great Britain. The published date given below is often some years later than the surveyed date. Before 1938, all OS maps were based on the Cassini Projection, with independent surveys of a single county or group of counties, giving rise to significant inaccuracies in outlying areas.

Map Name(s) and Date(s)



Historical Map - Segment A10



Order Details

 Order Number:
 195713619_1_1

 Customer Ref:
 B071596.001

 National Grid Reference:
 454930, 221680

 Slice:
 A

 Site Area (Ha):
 19.39

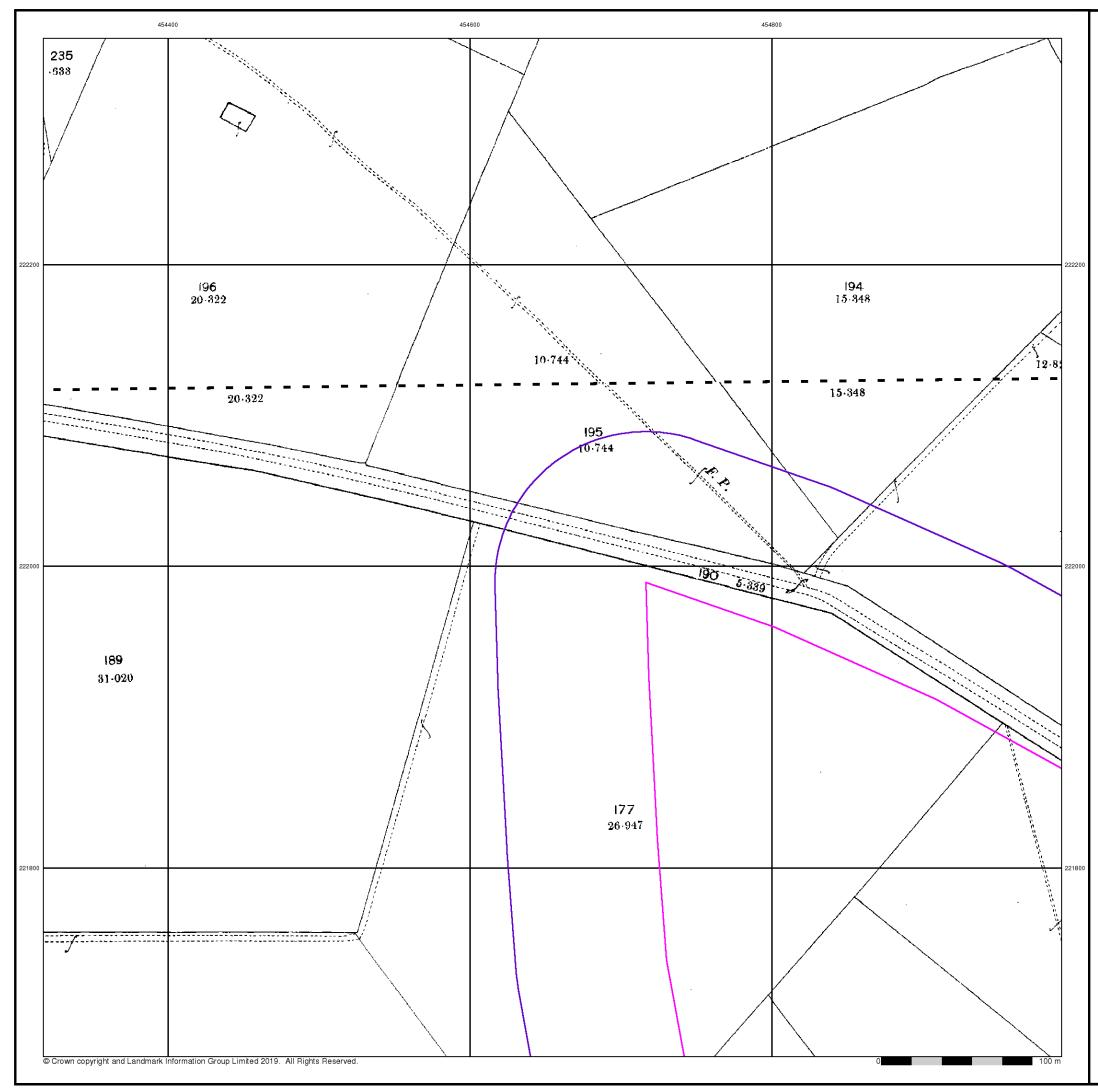
 Search Buffer (m):
 100

Site Details

Great Wolf Lodge, Chesterton, Bicester, Bicester, Oxfordshire, OX26 $\ensuremath{\mathsf{1TE}}$








Oxfordshire

Published 1899 - 1900

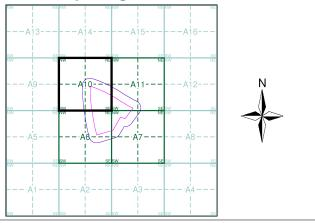
Source map scale - 1:2,500

The historical maps shown were reproduced from maps predominantly held at the scale adopted for England, Wales and Scotland in the 1840's. In 1854 the 1:2,500 scale was adopted for mapping urban areas and by 1896 it covered the whole of what were considered to be the cultivated parts of Great Britain. The published date given below is often some years later than the surveyed date. Before 1938, all OS maps were based on the Cassini Projection, with independent surveys of a single county or group of counties, giving rise to significant inaccuracies in outlying areas.

Map Name(s) and Date(s)



Historical Map - Segment A10



Order Details

 Order Number:
 195713619_1_1

 Customer Ref:
 B071596.001

 National Grid Reference:
 454930, 221680

 Slice:
 A

 Site Area (Ha):
 19.39

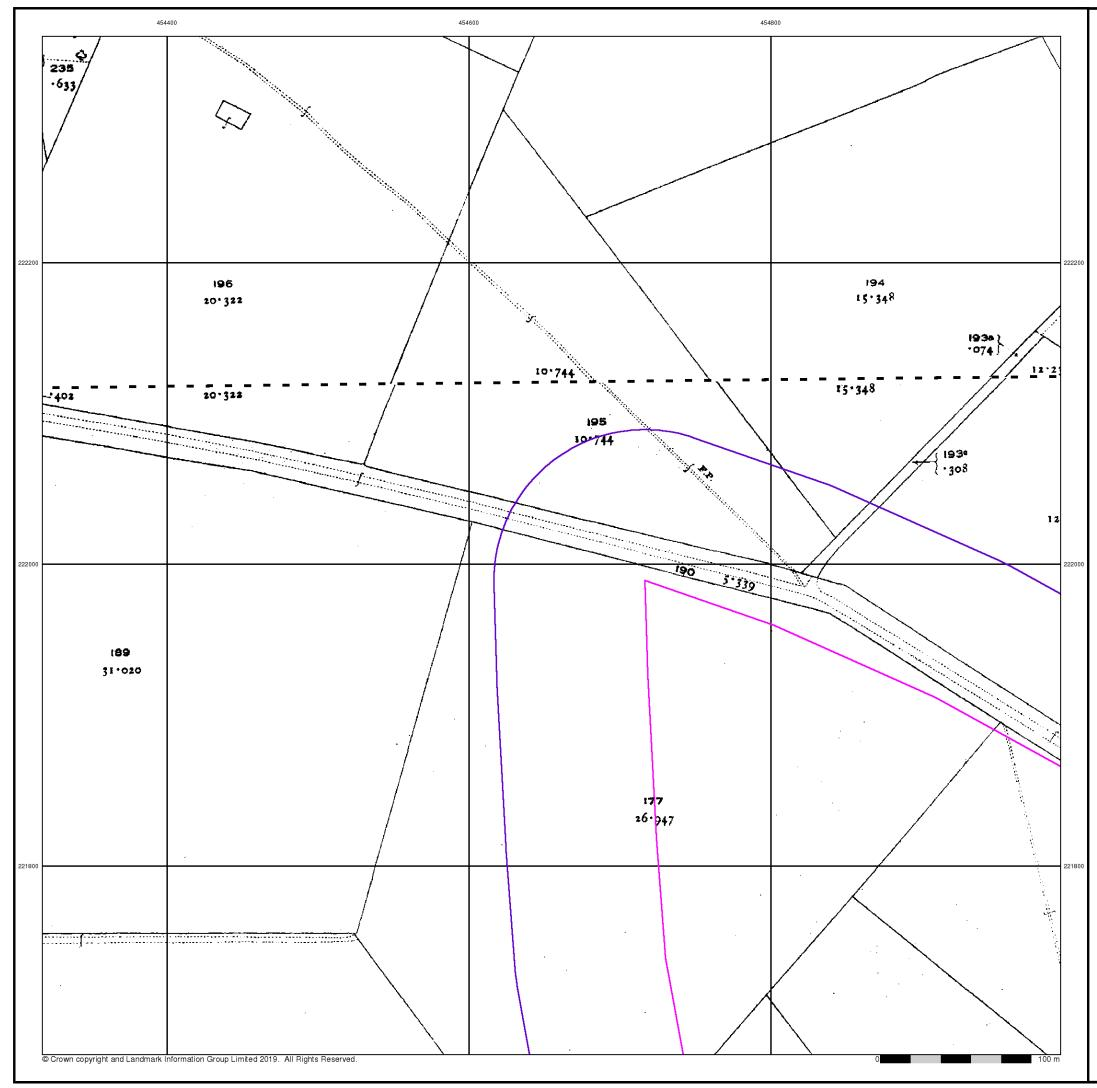
 Search Buffer (m):
 100

Site Details

Great Wolf Lodge, Chesterton, Bicester, Bicester, Oxfordshire, OX26 $\ensuremath{\mathsf{1TE}}$








Oxfordshire

Published 1922

Source map scale - 1:2,500

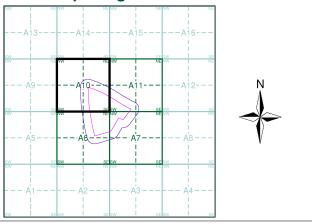
The historical maps shown were reproduced from maps predominantly held at the scale adopted for England, Wales and Scotland in the 1840's. In 1854 the 1:2,500 scale was adopted for mapping urban areas and by 1896 it covered the whole of what were considered to be the cultivated parts of Great Britain. The published date given below is often some years later than the surveyed date. Before 1938, all OS maps were based on the Cassini Projection, with independent surveys of a single county or group of counties, giving rise to significant inaccuracies in outlying areas.

Map Name(s) and Date(s)



_ _

Historical Map - Segment A10



Order Details

 Order Number:
 195713619_1_1

 Customer Ref:
 B071596.001

 National Grid Reference:
 454930, 221680

 Slice:
 A

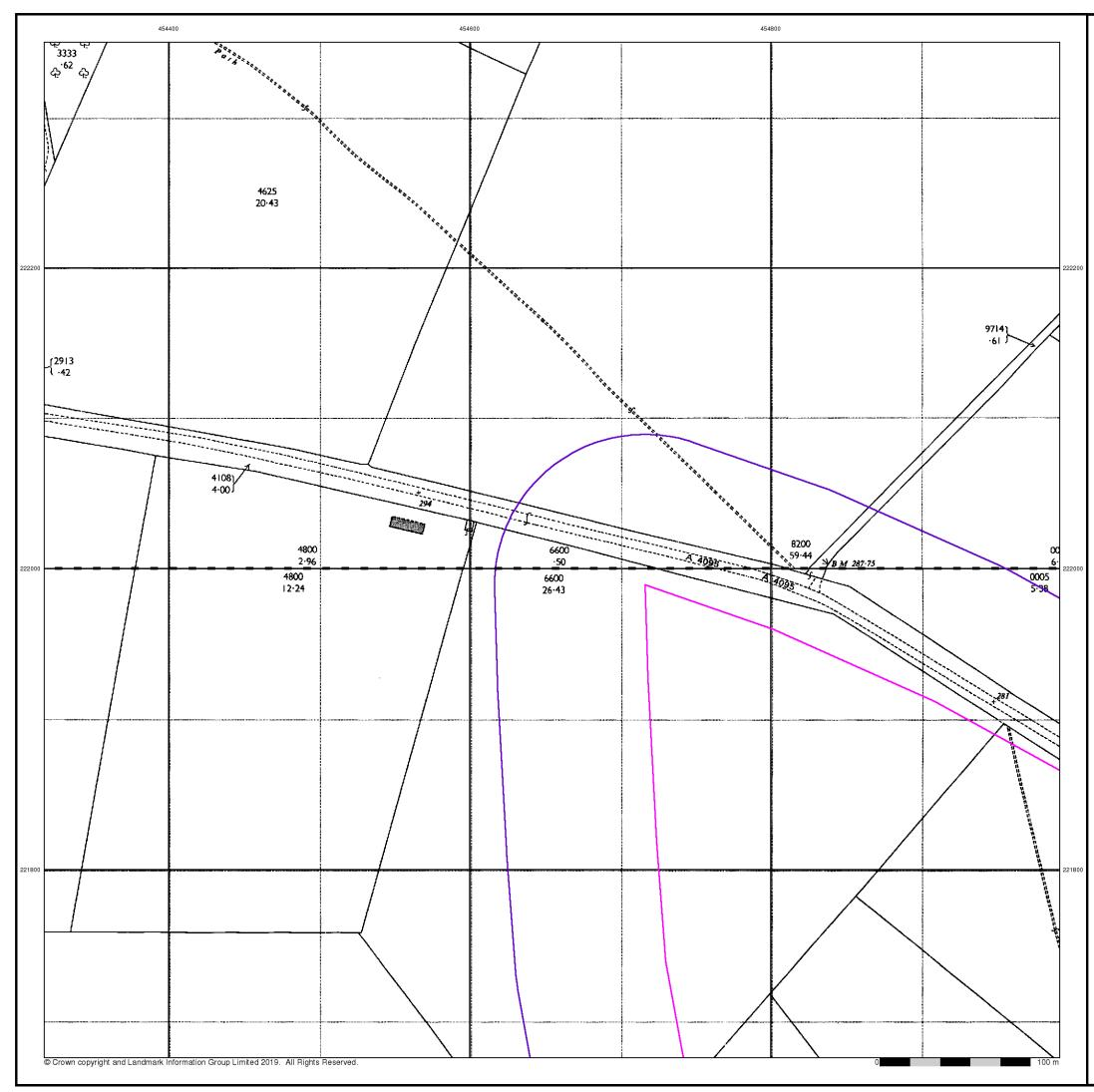
 Site Area (Ha):
 19.39

 Search Buffer (m):
 100

Site Details

Great Wolf Lodge, Chesterton, Bicester, Bicester, Oxfordshire, OX26 1TE






Ordnance Survey Plan Published 1967 - 1968 Source map scale - 1:2,500

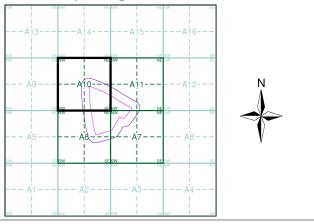
The historical maps shown were reproduced from maps predominantly held at the scale adopted for England, Wales and Scotland in the 1840's. In 1854 the 1:2,500 scale was adopted for mapping urban areas and by 1896 it covered the whole of what were considered to be the cultivated parts of Great Britain. The published date given below is often some years later than the surveyed date. Before 1938, all OS maps were based on the Cassini Projection, with independent surveys of a single county or group of counties, giving rise to significant inaccuracies in outlying areas.

Map Name(s) and Date(s)



ι___**Ι**

Historical Map - Segment A10



Order Details

 Order Number:
 195713619_1_1

 Customer Ref:
 B071596.001

 National Grid Reference:
 454930, 221680

 Slice:
 A

 Site Area (Ha):
 19.39

 Search Buffer (m):
 100

Site Details

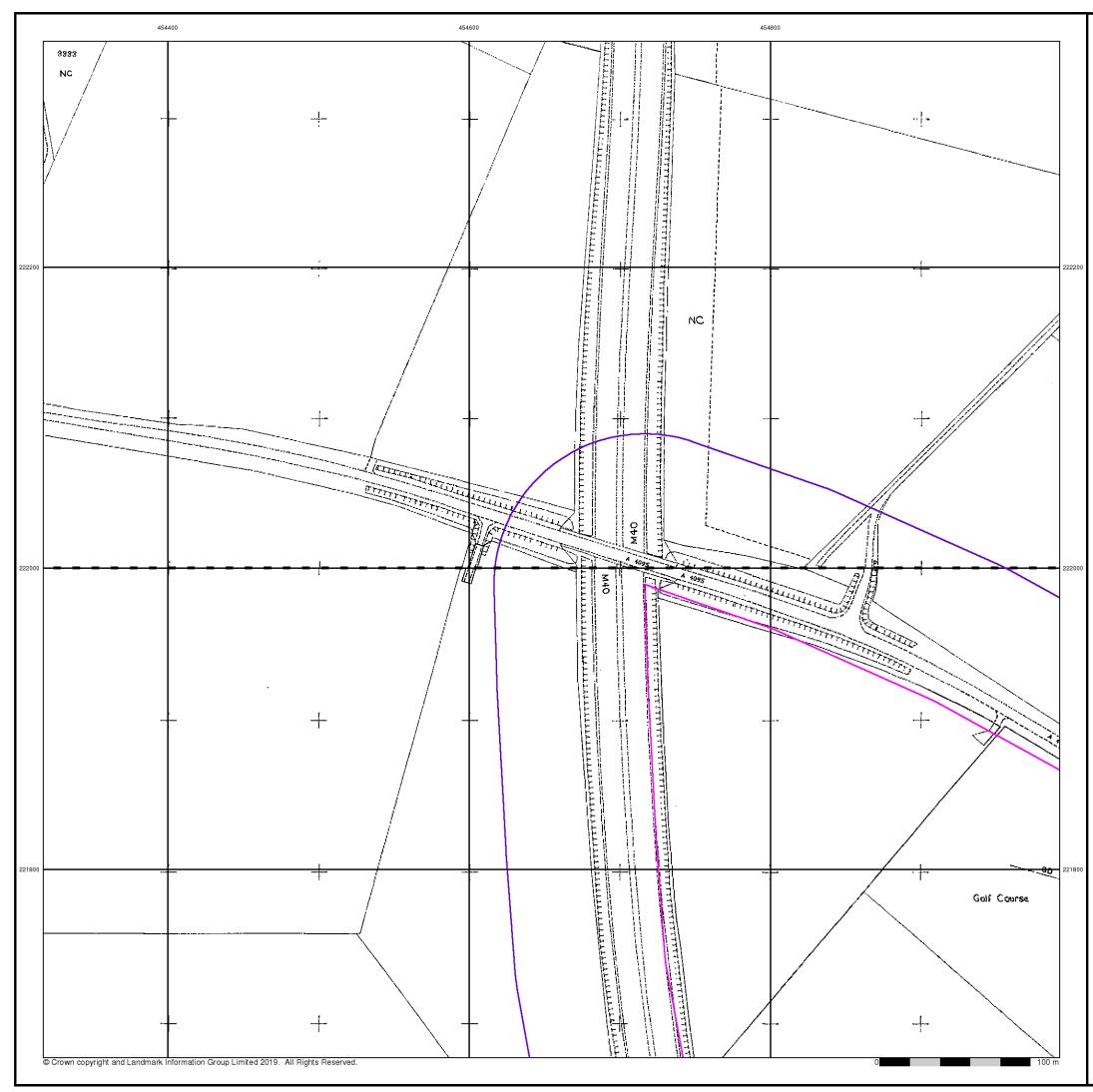
Great Wolf Lodge, Chesterton, Bicester, Bicester, Oxfordshire, OX26 1TE



Tel: Fax: Web:

0844 844 9952 0844 844 9951 www.envirocheck.co.uk

Page 5 of 8




Additional SIMs

Published 1991

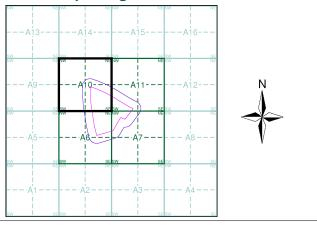
Source map scale - 1:2,500

The SIM cards (Ordnance Survey's `Survey of Information on Microfilm') are further, minor editions of mapping which were produced and published in between the main editions as an area was updated. They date from 1947 to 1994, and contain detailed information on buildings, roads and land-use. These maps were produced at both 1:2,500 and 1:1,250 scales.

Map Name(s) and Date(s)



Historical Map - Segment A10



Order Details

 Order Number:
 195713619_1_1

 Customer Ref:
 B071596.001

 National Grid Reference:
 454930, 221680

 Slice:
 A

 Site Area (Ha):
 19.39

 Search Buffer (m):
 100

Site Details

Great Wolf Lodge, Chesterton, Bicester, Bicester, Oxfordshire, OX26 $\ensuremath{\mathsf{1TE}}$

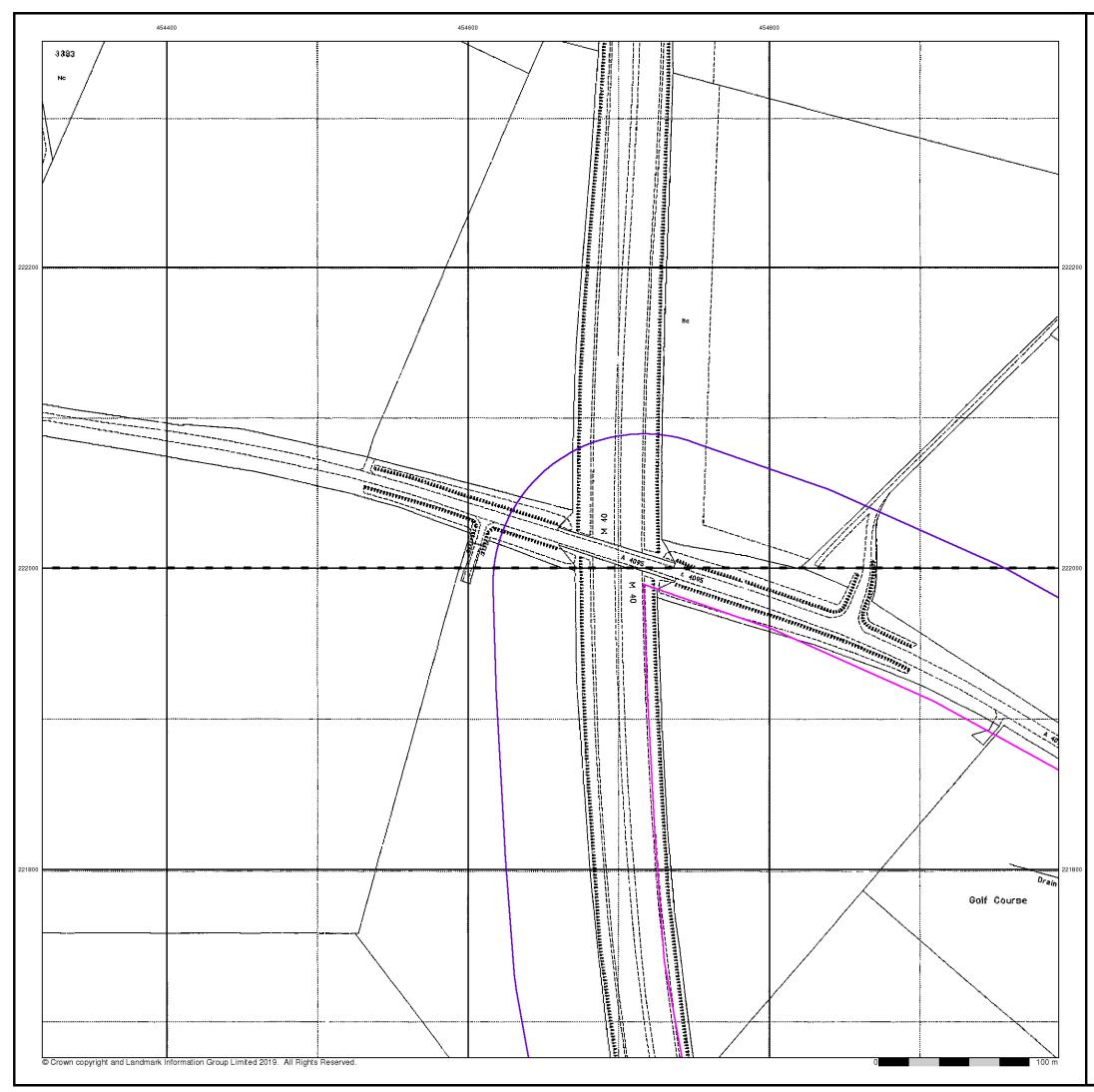




0844 844 9952 0844 844 9951 www.envirocheck.co.uk

A Landmark Information Group Service v50.0 28-Feb-2019

Page 6 of 8




Large-Scale National Grid Data

Published 1994

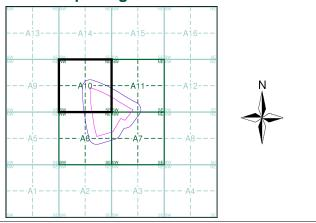
Source map scale - 1:2,500

'Large Scale National Grid Data' superseded SIM cards (Ordnance Survey's 'Survey of Information on Microfilm') in 1992, and continued to be produced until 1999. These maps were the fore-runners of digital mapping and so provide detailed information on houses and roads, but tend to show less topographic features such as vegetation. These maps were produced at both 1:2,500 and 1:1,250 scales.

Map Name(s) and Date(s)



Historical Map - Segment A10



Order Details

 Order Number:
 195713619_1_1

 Customer Ref:
 B071596.001

 National Grid Reference:
 454930, 221680

 Slice:
 A

 Site Area (Ha):
 19.39

 Search Buffer (m):
 100

Site Details

Great Wolf Lodge, Chesterton, Bicester, Bicester, Oxfordshire, OX26 $\ensuremath{\mathsf{1TE}}$



Tel: Fax: Web: