


change

PRECEDENT STUDIES




















cornisharchitects 18022 CATALYST BICESTER MASTERPLAN SCENARIO 02





FOR DISCUSSION



Schedule of approx	kimate areas GIA					
UNIT	Ground Floor	First	Total sm	Total sf	Unit parking	Total parking
1	1085	362	1447	15572	43	
2	637	212	849	9142	26	95
3	630	210	840	9042	26	
4	1230	410	1640	17653	46	102
5	1460	487	1947	20954	56	102
6	1581	527	2108	22691	65	
7	1666	555	2221	23910	79	
8	2156	719	2875	30943	80	- 160
9	2156	719	2875	30943	80	
Totals			16801	180850	501	
Total Development area: 17.4 acres		Parking @ approximately 1:35				

NOTES

Reproduced from the Ordnance Survey map with the permission of the Controller of Her Majesty's Stationery Office, C Crown Copyright. C A Cornish Architects Licence No. AR161859

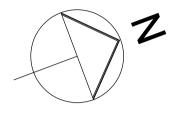
Do not scale. Work only to figured dimensions.

Subject to Statutory Approvals.

Subject to survey

Subject to design development

Where applicable this drawing is to be read in conjunction with other consultants drawings and with the specification.



----- Planning Boundary

D	DL site revised, unit 6 relocated 500mm sout accordingly	nRC	23.05.19			
С	Roundabout layout amended. DL updated	RC	21.05.19			
В	Landscaping added.	HS	13.03.19			
A	General tidying	RC	27.02.19			
Rev	Description	Chk	Date			
Peer House 8 -14 Verulam Street						

8 -14 Verulam Street London WC1X 8LZ

tel +44(0)20 7400 2120

enquiries@cornisharchitects.com www.cornisharchitects.cor

> RIBA 👾 Chartered Practice

CATALYST BICESTER

Project Title

Drawing Title.

