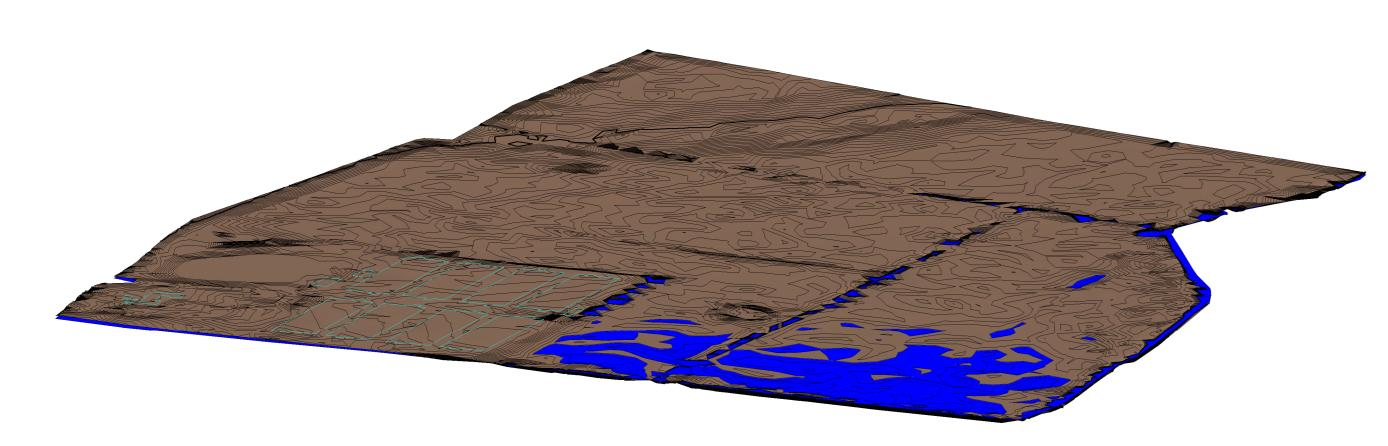
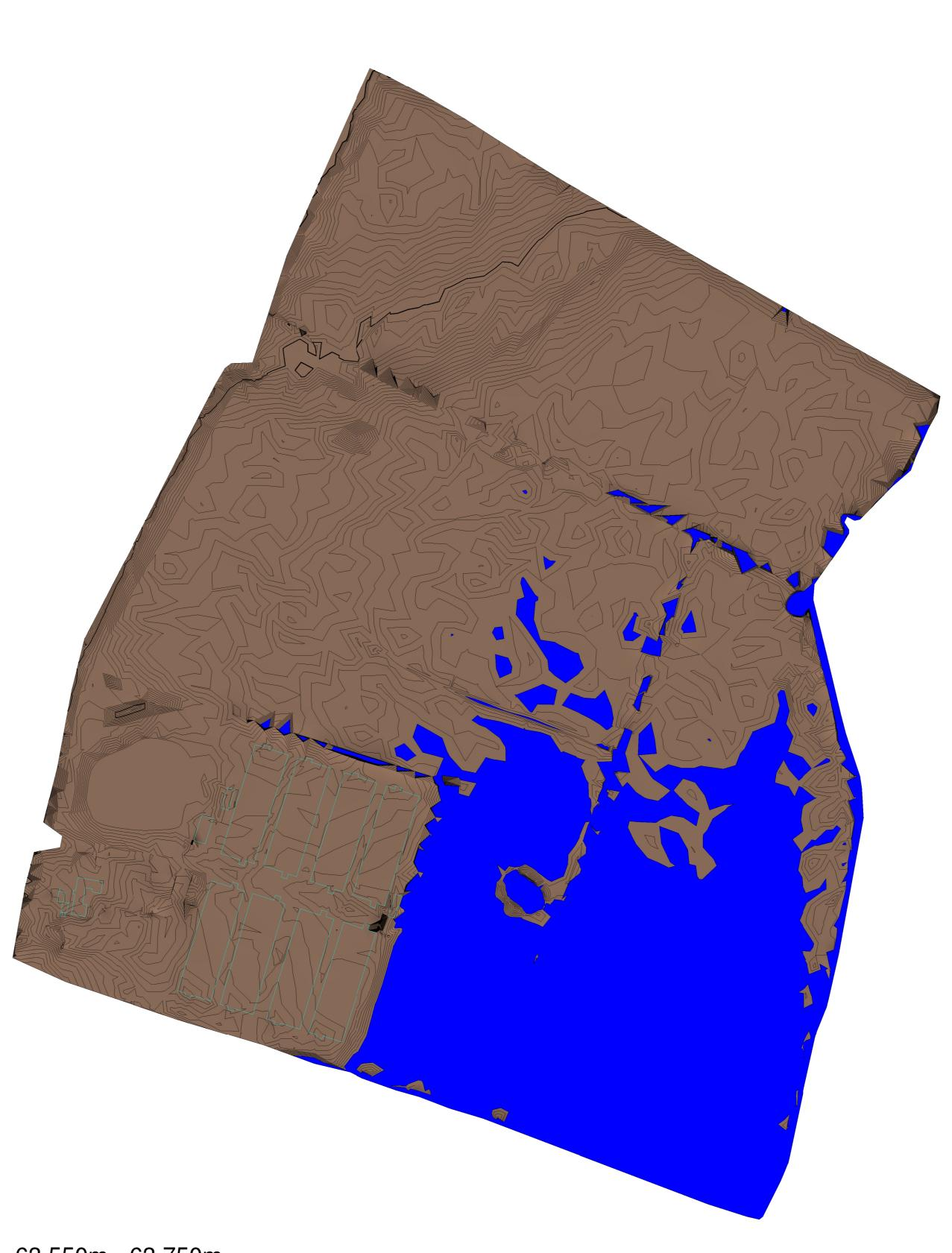


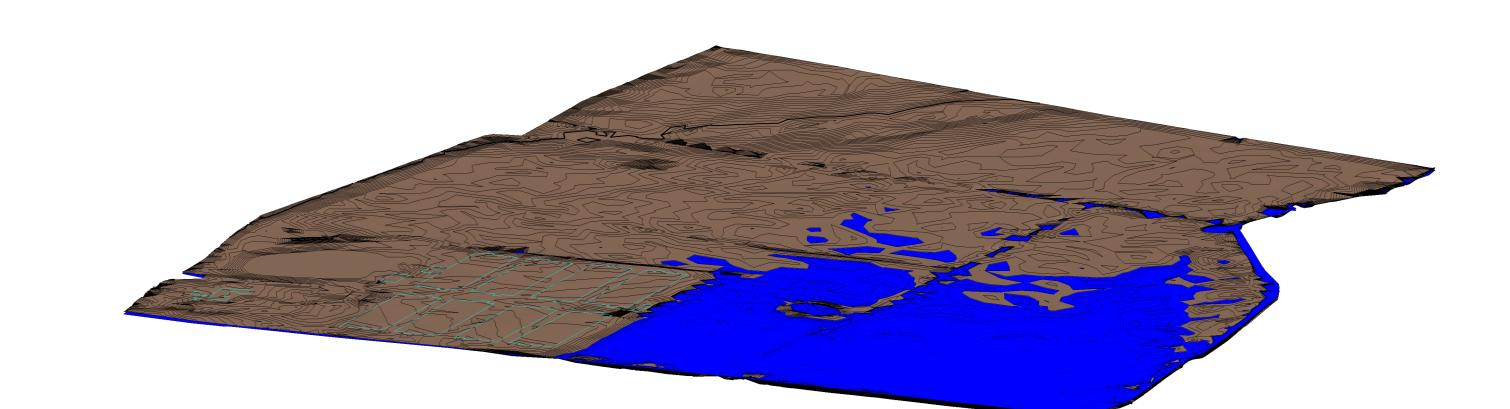
1 63.350m - 63.550m



10 3D 63.350m - 63.550m







9 3D 63.550m - 63.750m

Flood Level	Expected Flood Level (m)
1 in 5 year (20% AEP)	63.650
1 in 20 year (5% AEP)	63.940
1 in 100 year (1% AEP)	64.050
1 in 100 year + 35% CC (1% AEP + 35% CC)	64.150
1 in 1000 Year (0.1% AEP)	64.200

Δ	10.00.10	Concerci Lindoto			
A	13.06.19	General Update			
Rev	Date	Revision Description			
	Revision Schedule				
PRELIMINARY					
Promised Land Farm Bicester					
Client:- Albion Land PLC					
Modelled Floodplain Flood Levels 1 of 2 (Existing)					
BAILEY JOHNSON HAYES Consulting Engineers MANCHESTER : Grange House, John Dalton Street Tel 0161 279 7777 Fax 0161 236 3552 ST ALBANS : Phoenix House, 63 Campfield Road. Tel 01727 841172 Fax 01727 841085					
Date	As indicated (11/01/18 BJH Chkd B	S1358	Drawing No. Ext-11	Rev.	