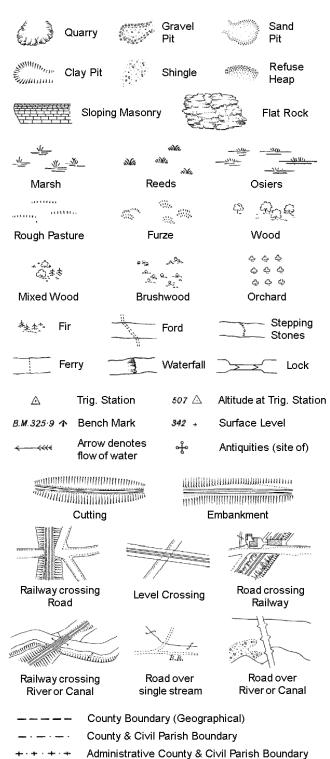
# **Historical Mapping Legends**

## **Ordnance Survey County Series and** Ordnance Survey Plan 1:2,500




County Borough Boundary (England) Co. Boro, Bdv County Burgh Boundary (Scotland) Co. Burgh Bdy. Police Call Box B.R.Bridle Road Pump S.PSignal Post Electricity Pylor E.PFoot Bridge Sl. Sluice F.B.Spring Telephone Call Box Mile Stone Tr: Trough

Well

M.P.M.R. Mooring Post or Ring

#### Ordnance Survey Plan, Additional SIMs and **Supply of Unpublished Survey Information** 1:2,500 and 1:1,250



ETL Electric	city Transmission Line
	County Boundary (Geographical)
. — . — .	County & Civil Parish Boundary
	Civil Parish Boundary
· <del></del> · ·	Admin. County or County Bor. Boundary
- <del>0</del> - <del>0</del> - <del>0</del>	London Borough Boundary

mereing changes

вн	Beer House	Р	Pillar, Pole or Post
BP, BS	Boundary Post or Stone	PO	Post Office
Cn, C	Capstan, Crane	PC	Public Convenience
Chy	Chimney	PH	Public House
D Fn	Drinking Fountain	Pp	Pump
EIP	Electricity Pillar or Post	SB, S Br	Signal Box or Bridge
FAP	Fire Alarm Pillar	SP, SL	Signal Post or Light
FB	Foot Bridge	Spr	Spring
GP	Guide Post	Tk	Tank or Track
Н	Hydrant or Hydraulic	TCB	Telephone Call Box
LC	Level Crossing	TCP	Telephone Call Post
MH	Manhole	Tr	Trough
MP	Mile Post or Mooring Post	WrPt,WrT	Water Point, Water Tap
MS	Mile Stone	W	Well
NTI	Normal Tidal Limit	Wd Pn	Wind Pump

Symbol marking point where boundary

## Large-Scale National Grid Data 1:2,500 and 1:1,250

Slopes

<del>لىنىنىنىنىن</del>				Тор
Cliff	******	Тор	,,,,,,,,	<u> </u>
,,,,,,,,,,,,,,,,,,,,,,,,,,,,,,,,,,,,,,	111111		- 2407	(())(())
	1111111	шинин	[[[[]]]]	(11111)111
Som Rock		52	Rock (sc	attered)
△ Boulders		Δ	Boulders	(scattered)
○ Positioned	l Boulder		Scree	
ਨੂੰ Non-Conit (surveyed	erous Tree	\$	Conifero (surveye	
රාූ ව Non-Conit (not surve	erous Trees yed)	**	Conifero (not surv	ous Trees reyed)
ු Orchard Tree	დ <sup>8</sup> ი̂. So	crub	ı,	Bracken
Coppice, Osier	.w., Re	eeds 🛥	<u> </u>	Marsh, Saltings
Rough Grassland	umm, He	eath	1	Culvert
Direction of water fl	2-3	iangulation ation	्र जि	Antiquity (site of)
ETL Electric	city Transmissio	on Line	$\boxtimes$	Electricity Pylon
 	Bench Mark		Building Building	
Roof	ed Building		8	azed Roof ilding
	Civil parish/co		oundary	
<del>_</del> _	District bound	ary		
_ •	County bound	ary		
٥	Boundary pos	t/stone		
	Boundary mer	eing symb	ol (note: t	these
٥	always appea of three)			
Bks Barracks		Р	Pillar, Pol	e or Post
Bty Battery		PO	Post Offic	ce
Cemy Cemetery		PC		onvenience
Chy Chimney		Pp	Pump	
Cis Cistern		Ppg Sta	Pumping	
•	itled Railway	PW Sewage P	Place of V	
El Gen Sta Electric Station	ity Generating	Sewage P		wage mping Station
EIP Electricity	Pole, Pillar	SB, S Br		ox or Bridge
El Sub Sta Electricity	Sub Station	SP, SL	Signal Po	st or Light
FB Filter Bed		Spr	Spring	
Fn / D Fn Fountain	Drinking Ftn.	Tk	Tank or T	rack

Gas Valve Compound

Mile Post or Mile Stone

Gas Governer

**Guide Post** 

Manhole

Tr

Wd Pp

Trough

Wind Pump

Wr Pt. Wr T Water Point, Water Tap

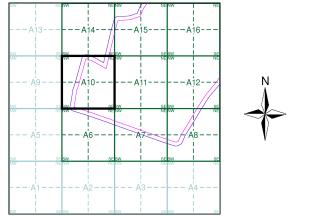
Works (building or area)



#### **Historical Mapping & Photography included:**

Mapping Type	Scale	Date	Pg
Oxfordshire	1:2,500	1881	2
Oxfordshire	1:2,500	1899 - 1900	3
Oxfordshire	1:2,500	1922	4
Ordnance Survey Plan	1:2,500	1967	5
Additional SIMs	1:2,500	1985 - 1991	6
Large-Scale National Grid Data	1:2,500	1994	7

## **Historical Map - Segment A10**



#### **Order Details**

Order Number: 31544761\_1\_1 UA001881 Customer Ref: National Grid Reference: 455870, 223500

Slice:

Site Area (Ha): 395.55 Search Buffer (m):

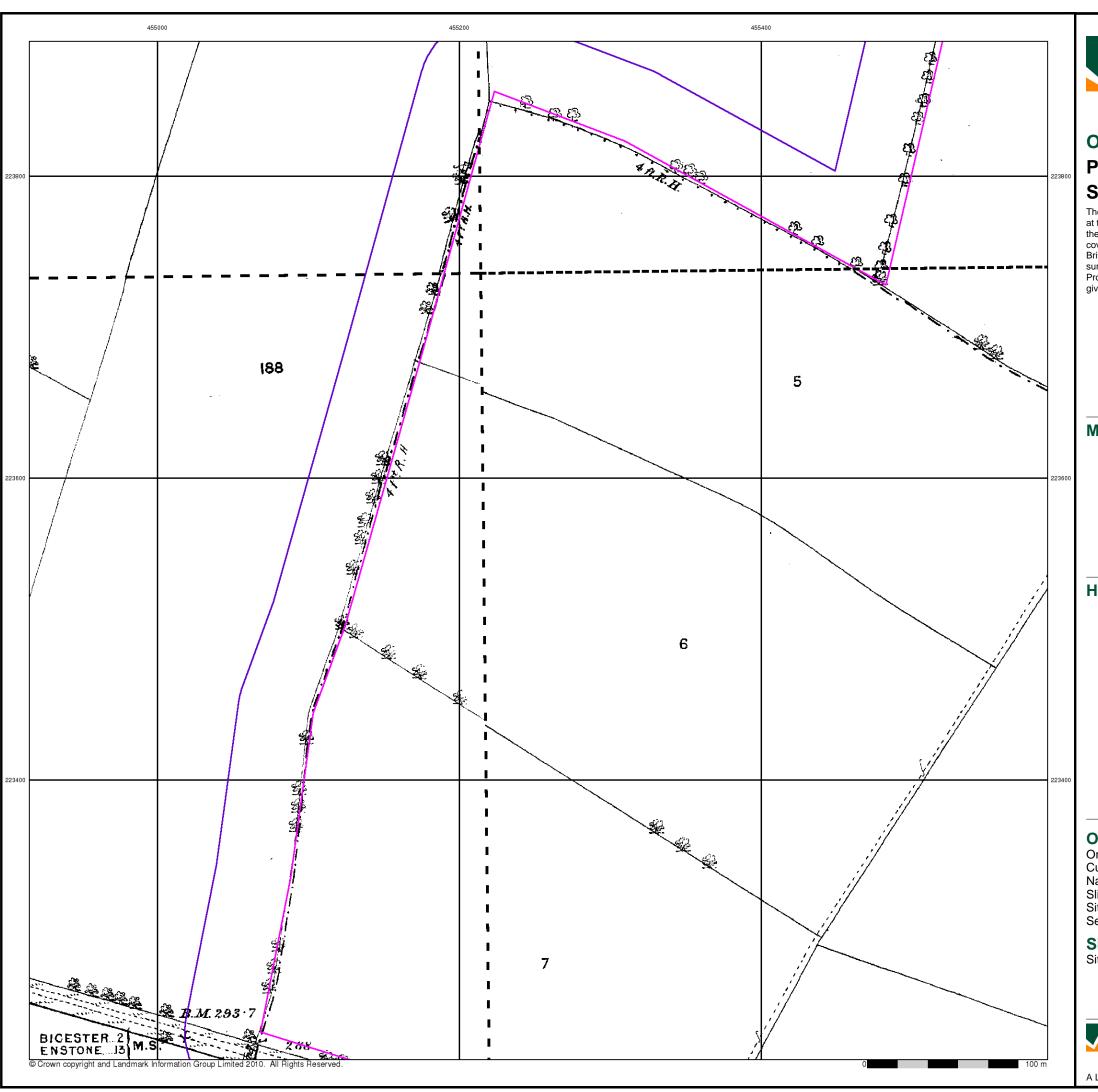
#### **Site Details**

Site at, Bicester, Oxfordshire



0844 844 9952 Fax: 0844 844 9951

A Landmark Information Group Service v40.0 14-Jun-2010 Page 1 of 7






## **Published 1881**

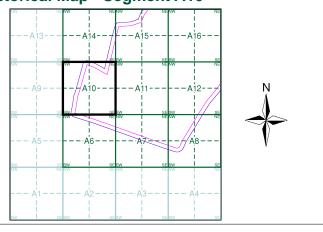
# Source map scale - 1:2,500

The historical maps shown were reproduced from maps predominantly held at the scale adopted for England, Wales and Scotland in the 1840's. In 1854 the 1:2,500 scale was adopted for mapping urban areas and by 1896 it covered the whole of what were considered to be the cultivated parts of Great Britain. The published date given below is often some years later than the surveyed date. Before 1938, all OS maps were based on the Cassini Projection, with independent surveys of a single county or group of counties, giving rise to significant inaccuracies in outlying areas.

#### Map Name(s) and Date(s)



## **Historical Map - Segment A10**



### **Order Details**

Order Number: 31544761\_1\_1
Customer Ref: UA001881
National Grid Reference: 455870, 223500

Slice:

Site Area (Ha): 395.55 Search Buffer (m): 50

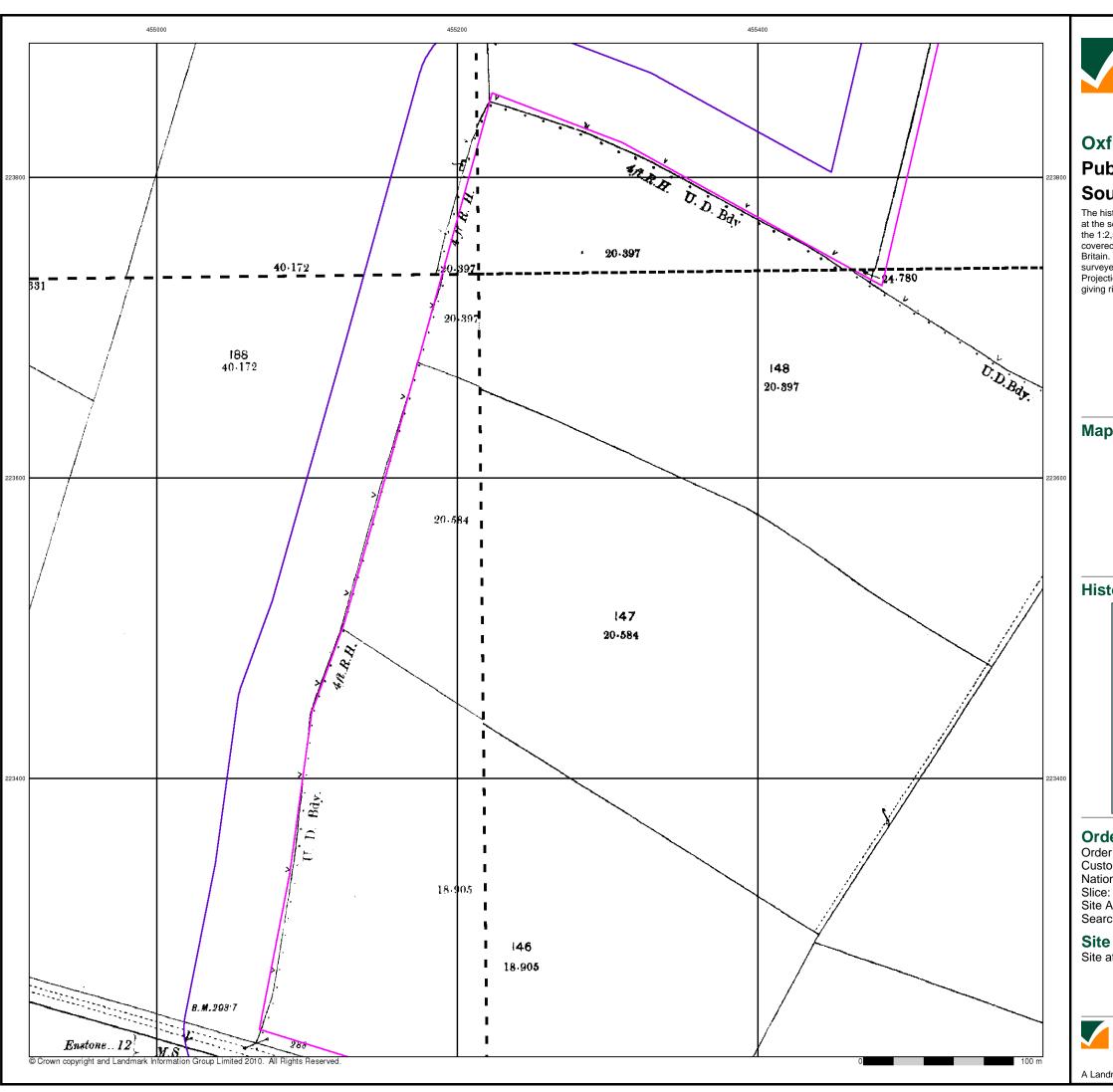
#### **Site Details**

Site at, Bicester, Oxfordshire



Tel: 0844 844 9952
Fax: 0844 844 9951
Web: www.envirochecks

A Landmark Information Group Service v40.0 14-Jun-2010 Pa






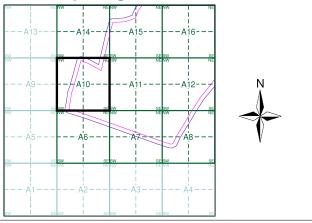
# Published 1899 - 1900 Source map scale - 1:2,500

The historical maps shown were reproduced from maps predominantly held at the scale adopted for England, Wales and Scotland in the 1840's. In 1854 the 1:2,500 scale was adopted for mapping urban areas and by 1896 it covered the whole of what were considered to be the cultivated parts of Great Britain. The published date given below is often some years later than the surveyed date. Before 1938, all OS maps were based on the Cassini Projection, with independent surveys of a single county or group of counties, giving rise to significant inaccuracies in outlying areas.

### Map Name(s) and Date(s)



#### **Historical Map - Segment A10**



#### **Order Details**

Order Number: 31544761\_1\_1 Customer Ref: UA001881 National Grid Reference: 455870, 223500

Site Area (Ha): 395.55 Search Buffer (m):

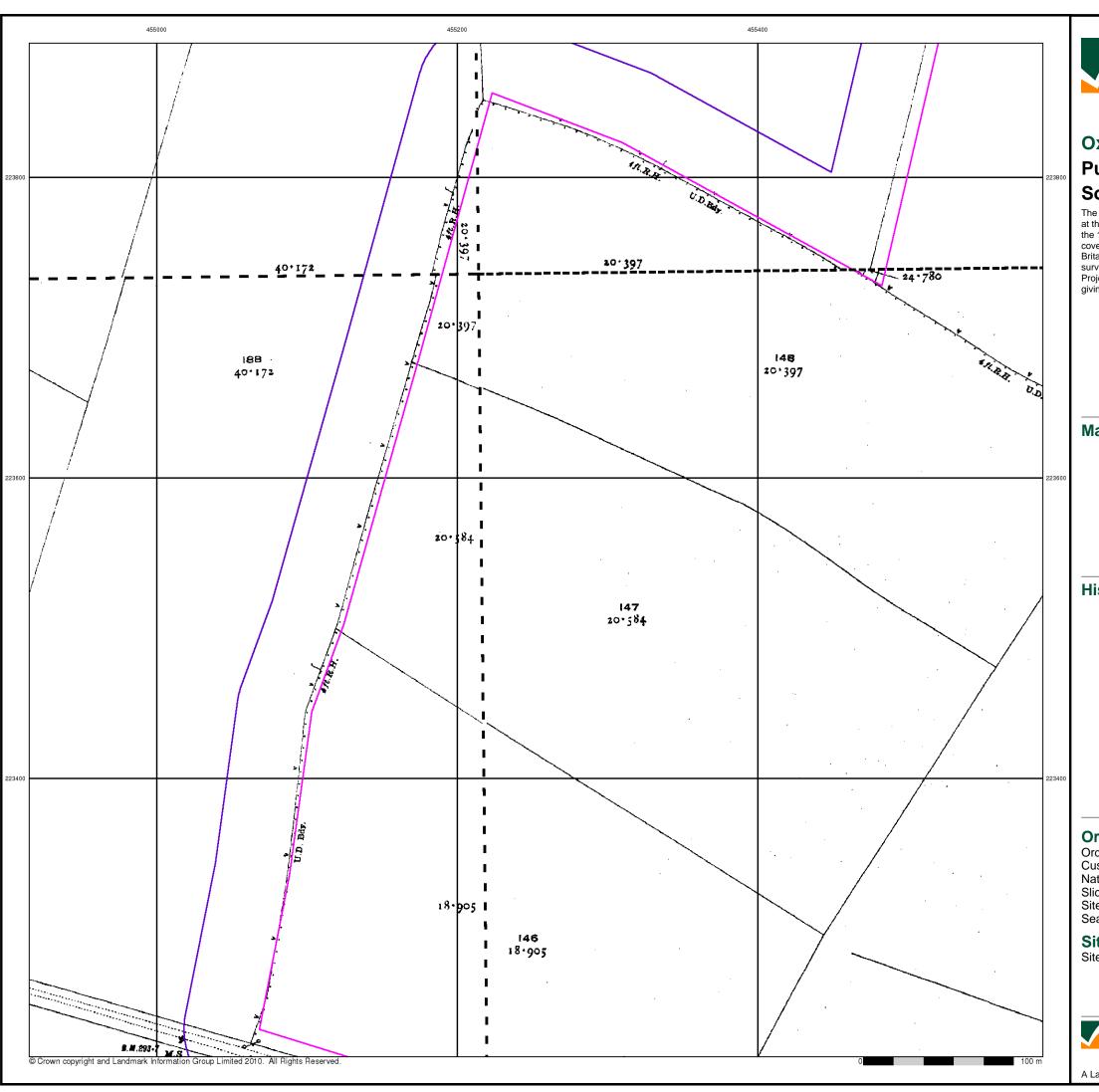
#### **Site Details**

Site at, Bicester, Oxfordshire



Tel: Fax: 0844 844 9952 0844 844 9951

A Landmark Information Group Service v40.0 14-Jun-2010 Page 3 of 7






## **Published 1922**

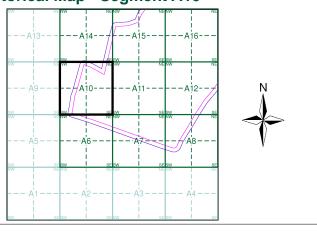
# Source map scale - 1:2,500

The historical maps shown were reproduced from maps predominantly held at the scale adopted for England, Wales and Scotland in the 1840's. In 1854 the 1:2,500 scale was adopted for mapping urban areas and by 1896 it covered the whole of what were considered to be the cultivated parts of Great Britain. The published date given below is often some years later than the surveyed date. Before 1938, all OS maps were based on the Cassini Projection, with independent surveys of a single county or group of counties, giving rise to significant inaccuracies in outlying areas.

#### Map Name(s) and Date(s)



## **Historical Map - Segment A10**



#### **Order Details**

Order Number: 31544761\_1\_1 Customer Ref: UA001881 National Grid Reference: 455870, 223500

Slice:

Site Area (Ha): 395.55 Search Buffer (m): 50

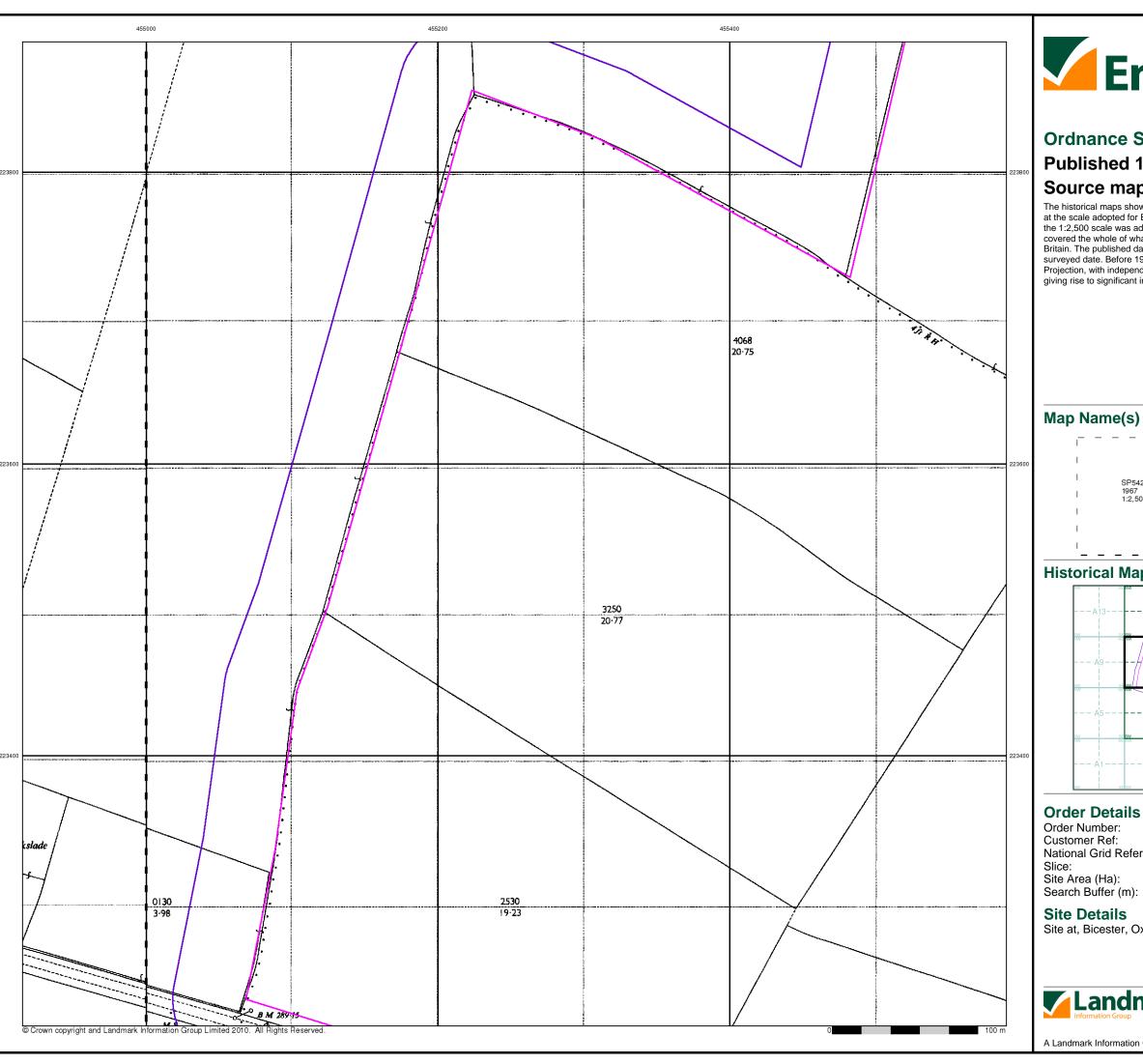
#### **Site Details**

Site at, Bicester, Oxfordshire



Tel: 0844 844 9952 Fax: 0844 844 9951 Web: www.envirocheck

A Landmark Information Group Service v40.0 14-Jun-2010 Page





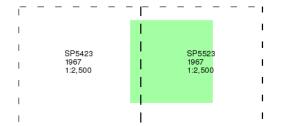
# **Ordnance Survey Plan**

## **Published 1967**

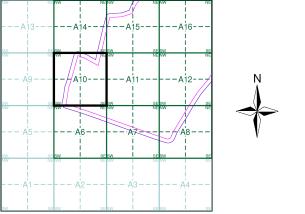
# Source map scale - 1:2,500

The historical maps shown were reproduced from maps predominantly held at the scale adopted for England, Wales and Scotland in the 1840's. In 1854 the 1:2,500 scale was adopted for mapping urban areas and by 1896 it covered the whole of what were considered to be the cultivated parts of Great Britain. The published date given below is often some years later than the surveyed date. Before 1938, all OS maps were based on the Cassini Projection, with independent surveys of a single county or group of counties, giving rise to significant inaccuracies in outlying areas.

### Map Name(s) and Date(s)



## **Historical Map - Segment A10**



31544761\_1\_1 UA001881 Customer Ref: National Grid Reference: 455870, 223500

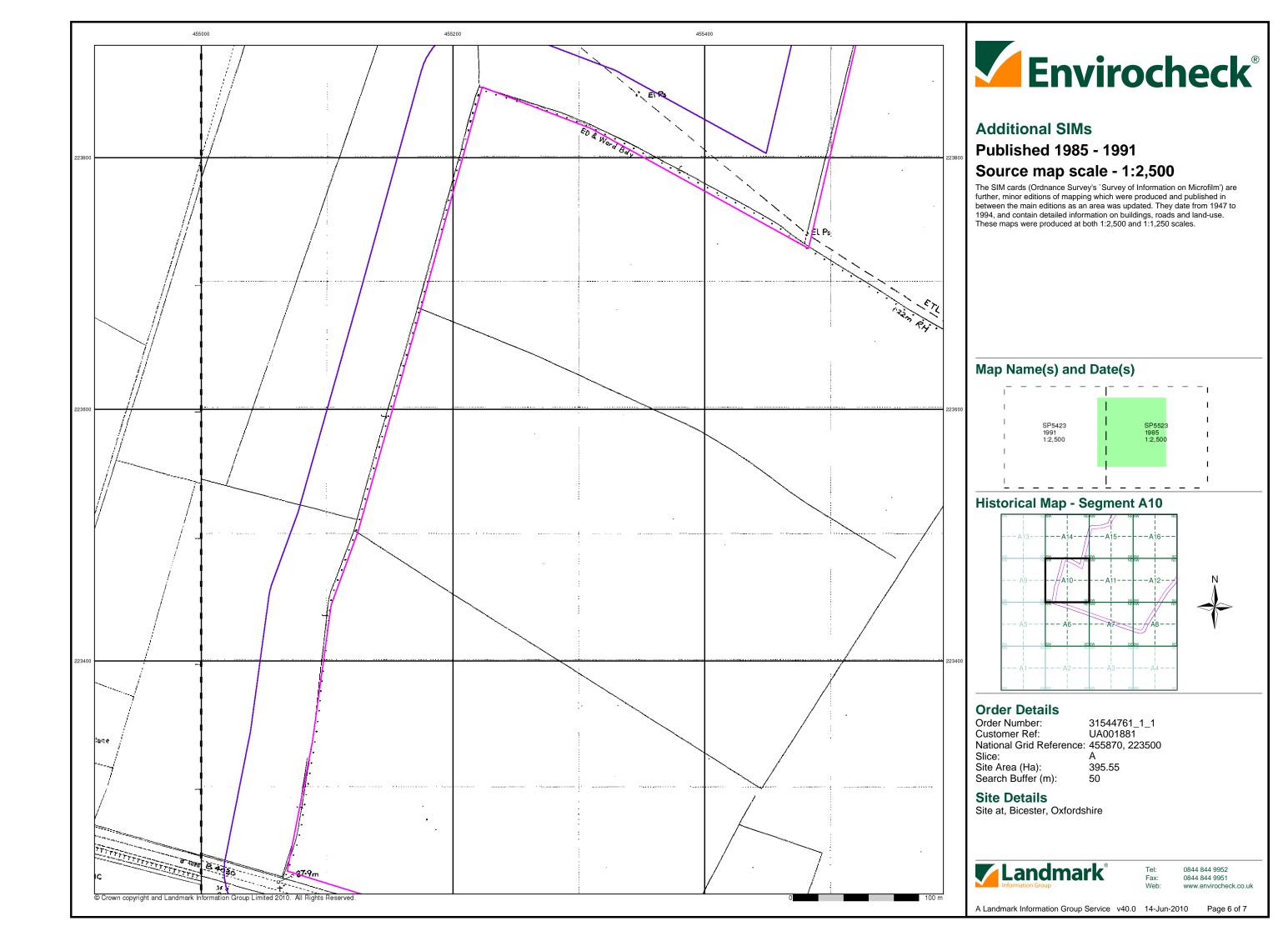
Site Area (Ha): Search Buffer (m): 395.55

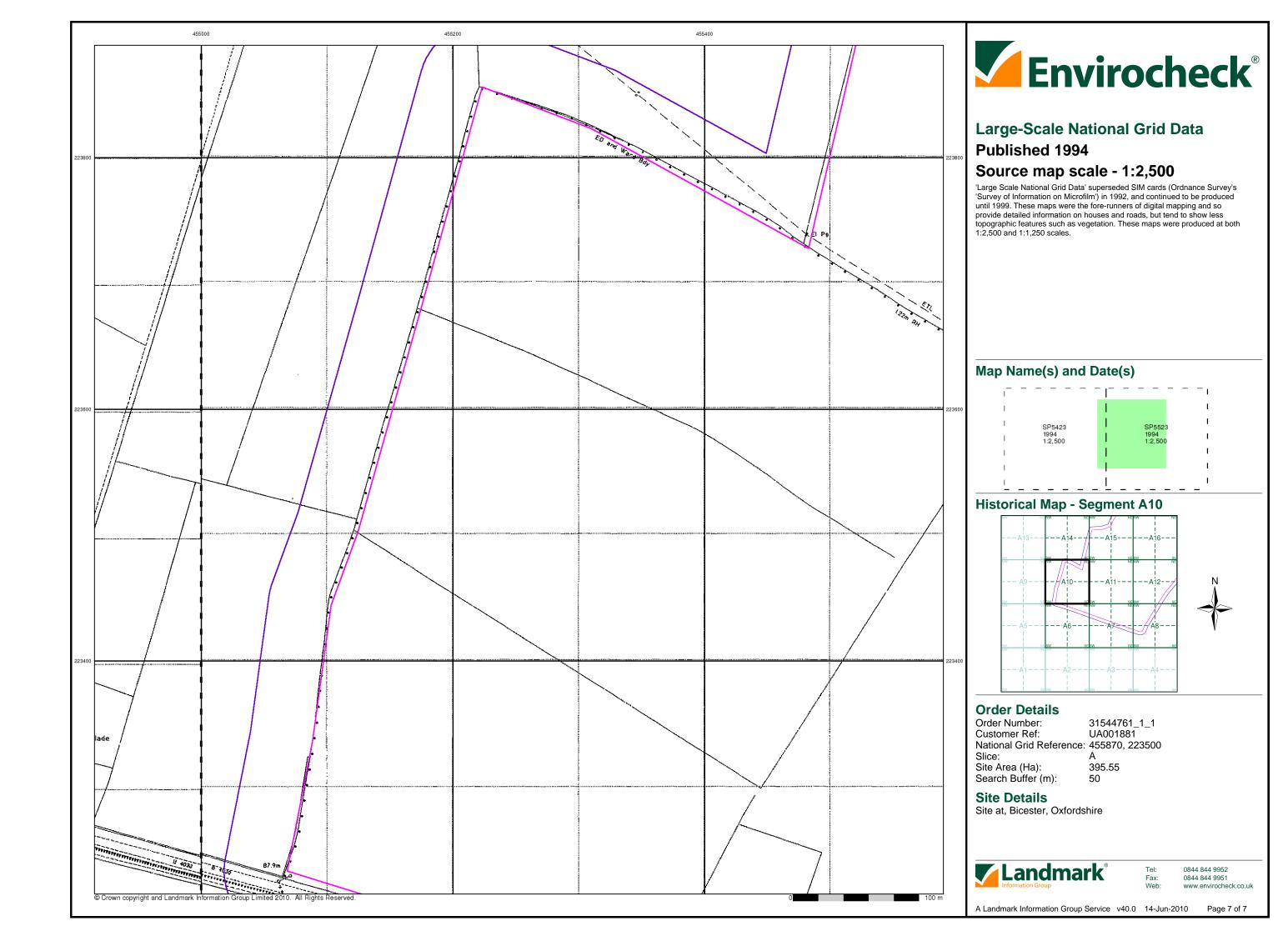
Site at, Bicester, Oxfordshire



0844 844 9952 0844 844 9951

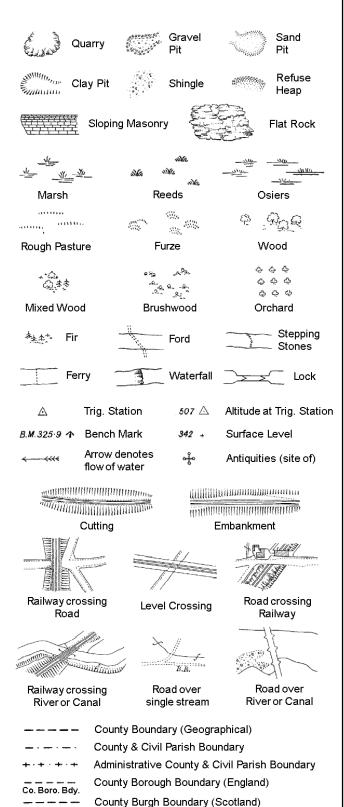
A Landmark Information Group Service v40.0 14-Jun-2010





# **Historical Mapping Legends**

## **Ordnance Survey County Series and** Ordnance Survey Plan 1:2,500



Co. Burgh Bdy.

Bridle Road

Foot Bridge

Mile Stone

M.P.M.R. Mooring Post or Ring

Electricity Pylor


B.R.

E.P

F.B.

M.S

#### Ordnance Survey Plan, Additional SIMs and **Supply of Unpublished Survey Information** 1:2,500 and 1:1,250



# **Electricity Transmission Line**

County Boundary (Geographical) County & Civil Parish Boundary Civil Parish Boundary

Admin. County or County Bor. Boundary L B Bdy

Police Call Box

Telephone Call Box

Signal Post

Pump

Sluice

Spring

Trough Well

S.P

Sl.

 $T_{T}$ 

London Borough Boundary Symbol marking point where boundary mereing changes

вн	Beer House	Р	Pillar, Pole or Post
BP, BS	Boundary Post or Stone	PO	Post Office
Cn, C	Capstan, Crane	PC	Public Convenience
Chy	Chimney	PH	Public House
D Fn	Drinking Fountain	Pp	Pump
EIP	Electricity Pillar or Post	SB, S Br	Signal Box or Bridge
FAP	Fire Alarm Pillar	SP, SL	Signal Post or Light
FB	Foot Bridge	Spr	Spring
GP	Guide Post	Tk	Tank or Track
Н	Hydrant or Hydraulic	TCB	Telephone Call Box
LC	Level Crossing	TCP	Telephone Call Post
MH	Manhole	Tr	Trough
MP	Mile Post or Mooring Post	WrPt,WrT	Water Point, Water Tap
MS	Mile Stone	W	Well
NTL	Normal Tidal Limit	Wd Pp	Wind Pump

## Large-Scale National Grid Data 1:2,500 and 1:1,250

Slopes

770-C00070070			Slopes <sub>Top</sub>		
فالتفاضان بالمتادد			Тор	1111111	HILIMITH
I	Cliff	1111		1111111	11111111111
,		111			(((((((((((((((((((((((((((((((((((((((
523	Rock		2,3	Rock (so	attered)
$\Box$	Boulders		<i>△</i>	Boulders	(scattered)
$\triangle$	Positioned	Boulder		Scree	
<u>දකු</u>	Non-Conif	erous Tree )	\$	Conifero	
ජීජ	Non-Conife (not surve	erous Trees yed)	* **	Conifero	ous Trees reyed)
දා	Orchard Tree	© a.	Scrub	'n,	Bracken
* ~	Coppice, Osier	siVe,	Reeds 🛥	160 <u></u>	Marsh, Saltings
arttir,	Rough Grassland	111111 <sub>11</sub> ,	Heath	1	Culvert
<b>››→</b>	Direction of water flo	Δ	Triangulation Station	, of	Antiquity (site of)
_ETL_	_ Electric	ity Transmis	ssion Line	$\boxtimes$	Electricity Pylon
\ <del>-</del> \	231.60m E	Bench Mark		Building Building	gs with g Seed
	Roofe	ed Building		881	azed Roof ilding
		Civil parioh	Jaannen mitss h	oundary	
• •			/community b	ouriuai y	
		District bo	undary		
_ •		County box	undary		
٥		Boundary	ost/stone		
,c	,	Boundary i	mereing symb pear in oppose		
Dir-	D - v 1-		_	Dall D :	D4
Bks Bh/	Barracks		P PO	Pillar, Pol Post Offic	
Bty Cemy	Battery Cemetery		PC		onvenience
Chy	Chimney		Pp	Pump	5.1.1 CT HOTIEC
Cis	Cistern		Ppg Sta	Pumping	Station
Dismtd R		tled Railway	PW	Place of\	
El Gen S	-	ity Generating			wage
	Station				imping Station
EIP	Electricity	Pole, Pillar	SB, S Br	Signal B	ox or Bridge
El Sub S	ta Electricity	Sub Station	SP, SL	Signal Po	ost or Light
FB	Filter Bed		Spr	Spring	
F / D. F		Data Line of Etc.			

Fn / D Fn Fountain / Drinking Ftn.

Gas Governer

**Guide Post** 

Manhole

Gas Valve Compound

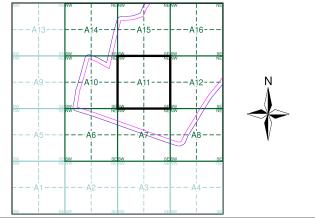
Mile Post or Mile Stone



#### **Historical Mapping & Photography included:**

Mapping Type	Scale	Date	Pg
Oxfordshire	1:2,500	1881	2
Oxfordshire	1:2,500	1899	3
Oxfordshire	1:2,500	1922	4
Ordnance Survey Plan	1:2,500	1967	5
Ordnance Survey Plan	1:2,500	1971	6
Additional SIMs	1:2,500	1980 - 1985	7
Additional SIMs	1:2,500	1985	8
Additional SIMs	1:2,500	1988	9
Additional SIMs	1:2,500	1990	10
Large-Scale National Grid Data	1:2,500	1994	11
Large-Scale National Grid Data	1:2,500	1995	12
Large-Scale National Grid Data	1:2,500	1996	13

### **Historical Map - Segment A11**



#### **Order Details**

Order Number: 31544761\_1\_1 UA001881 Customer Ref: National Grid Reference: 455870, 223500 Slice:

Tank or Track

Trough

Wind Pump

Wr Pt. Wr T Water Point, Water Tap

Works (building or area)

Tr

Wd Pp

Wks

Site Area (Ha): 395.55 Search Buffer (m): 50

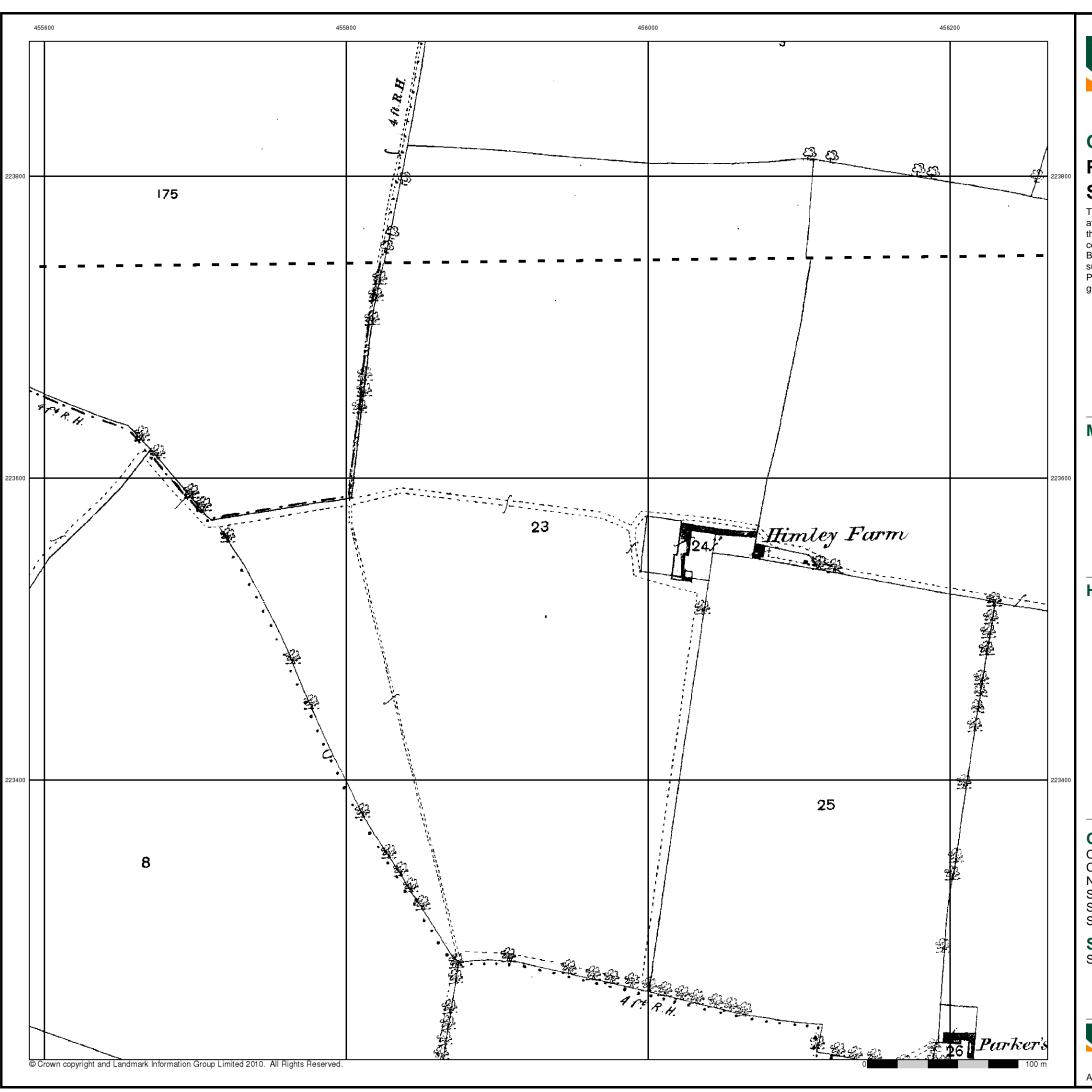
#### **Site Details**

Site at, Bicester, Oxfordshire



0844 844 9952 Fax: 0844 844 9951

A Landmark Information Group Service v40.0 14-Jun-2010 Page 1 of 13






# **Published 1881**

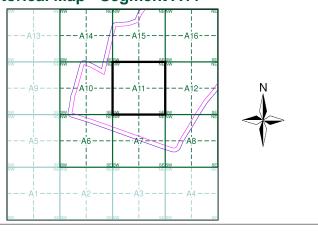
# Source map scale - 1:2,500

The historical maps shown were reproduced from maps predominantly held at the scale adopted for England, Wales and Scotland in the 1840's. In 1854 the 1:2,500 scale was adopted for mapping urban areas and by 1896 it covered the whole of what were considered to be the cultivated parts of Great Britain. The published date given below is often some years later than the surveyed date. Before 1938, all OS maps were based on the Cassini Projection, with independent surveys of a single county or group of counties, giving rise to significant inaccuracies in outlying areas.

#### Map Name(s) and Date(s)



## **Historical Map - Segment A11**



#### **Order Details**

Order Number: 31544761\_1\_1 Customer Ref: UA001881 National Grid Reference: 455870, 223500

Slice:

Site Area (Ha): Search Buffer (m): 395.55

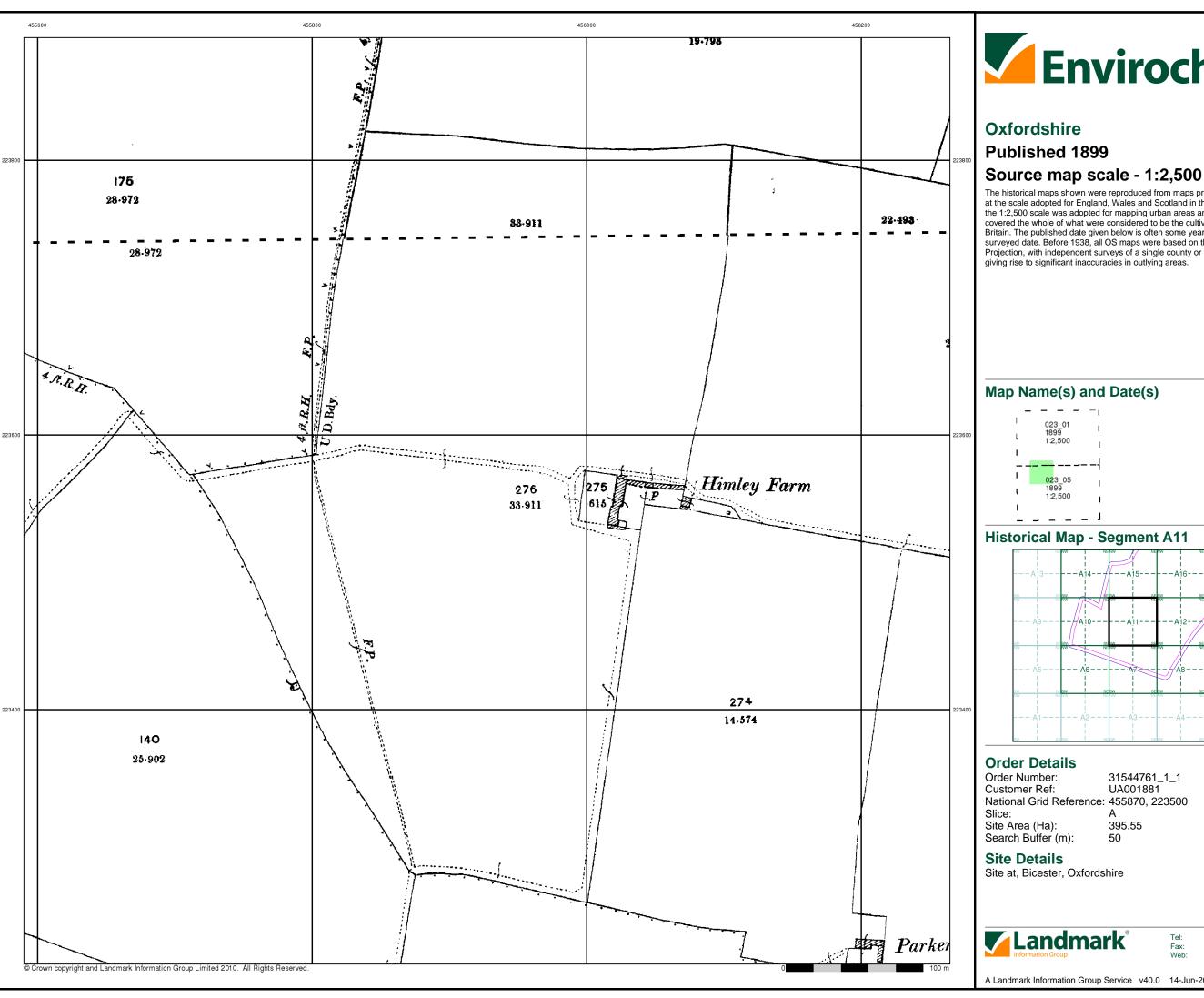
#### **Site Details**

Site at, Bicester, Oxfordshire



0844 844 9952 0844 844 9951

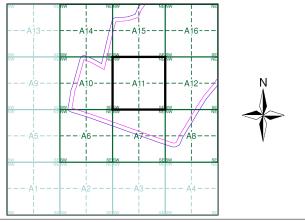
A Landmark Information Group Service v40.0 14-Jun-2010 Page 2 of 13





The historical maps shown were reproduced from maps predominantly held at the scale adopted for England, Wales and Scotland in the 1840's. In 1854 the 1:2,500 scale was adopted for mapping urban areas and by 1896 it covered the whole of what were considered to be the cultivated parts of Great Britain. The published date given below is often some years later than the surveyed date. Before 1938, all OS maps were based on the Cassini Projection, with independent surveys of a single county or group of counties, giving rise to significant inaccuracies in outlying areas.

### Map Name(s) and Date(s)



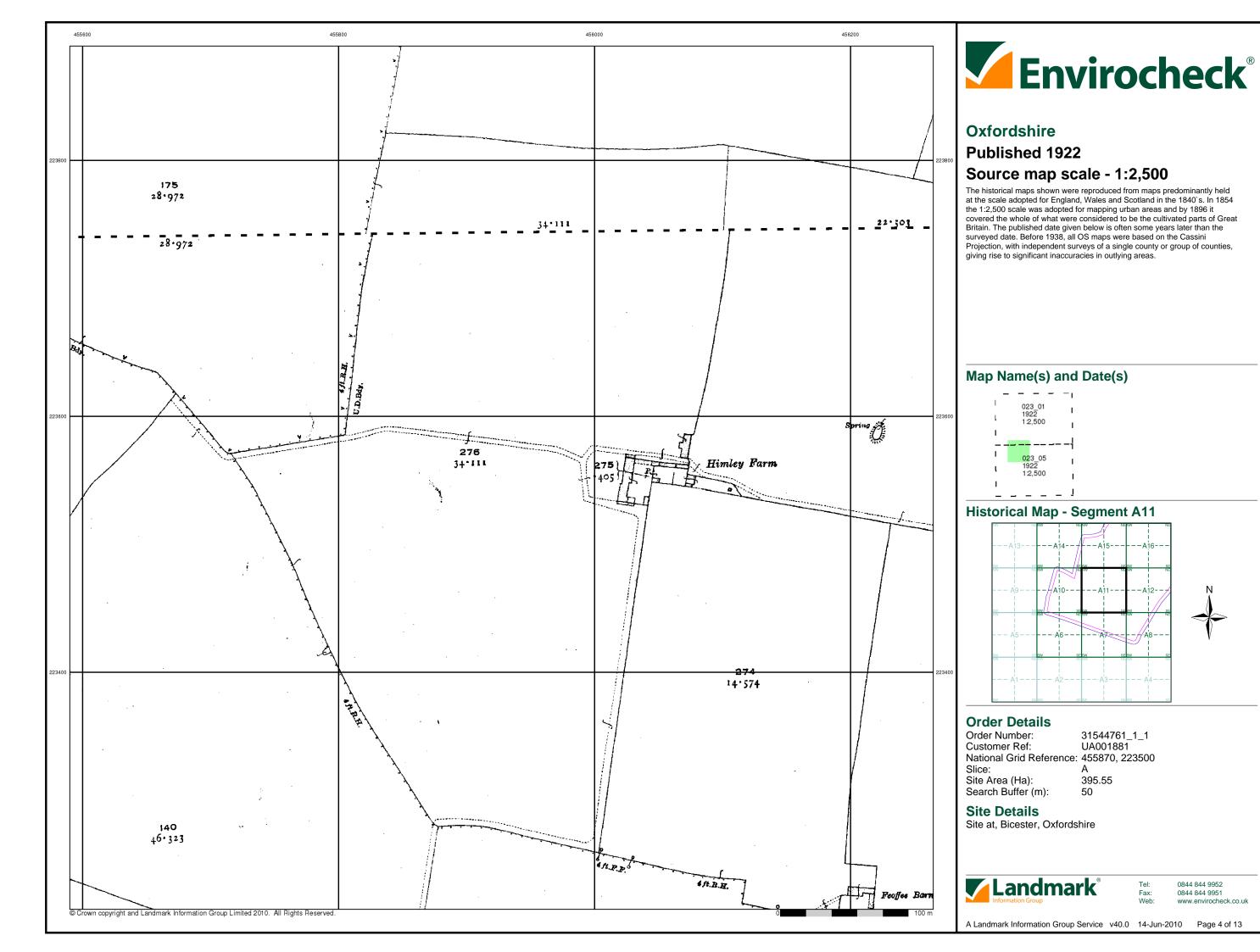
31544761\_1\_1 UA001881 National Grid Reference: 455870, 223500

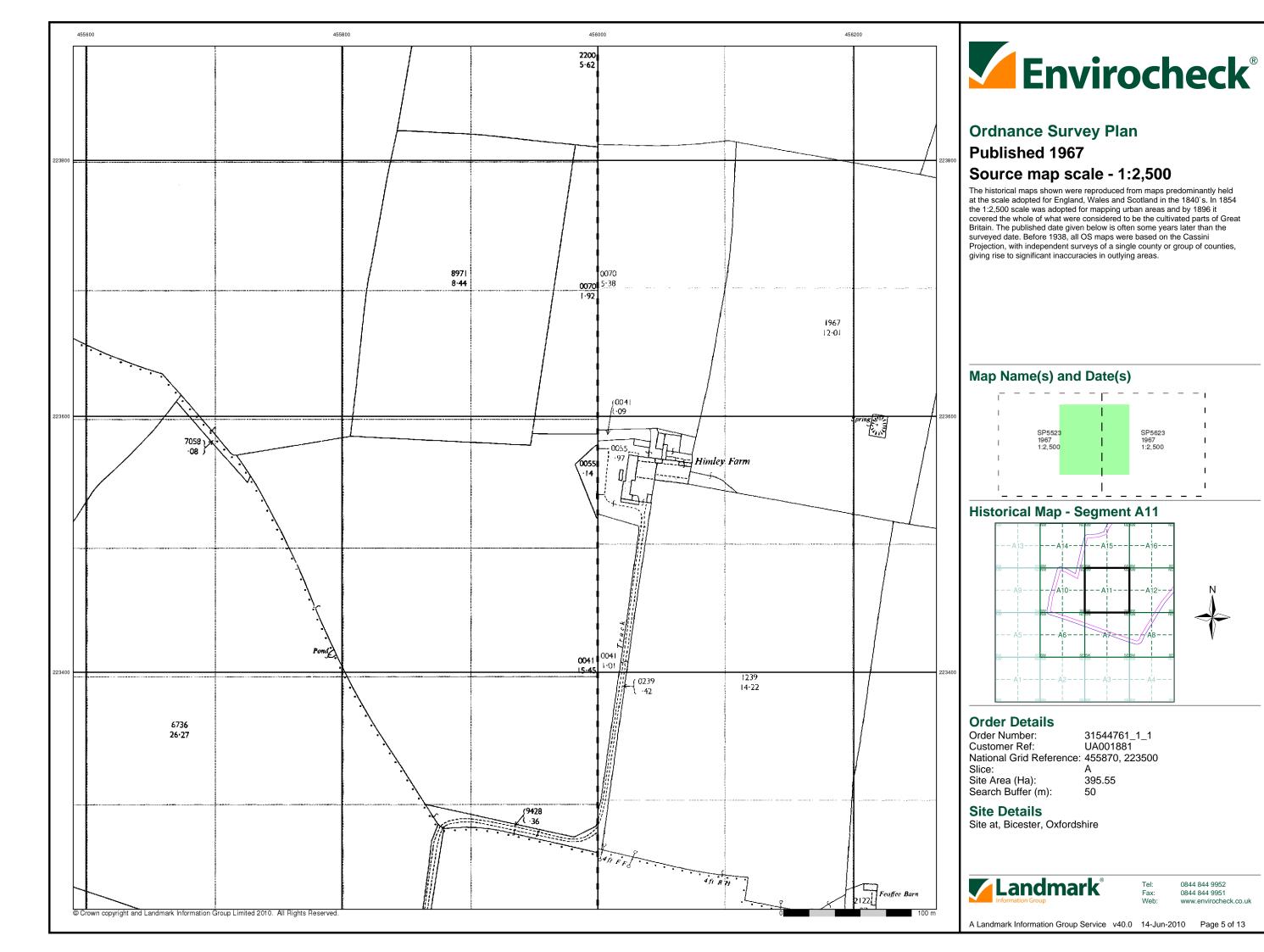
395.55



0844 844 9952 0844 844 9951

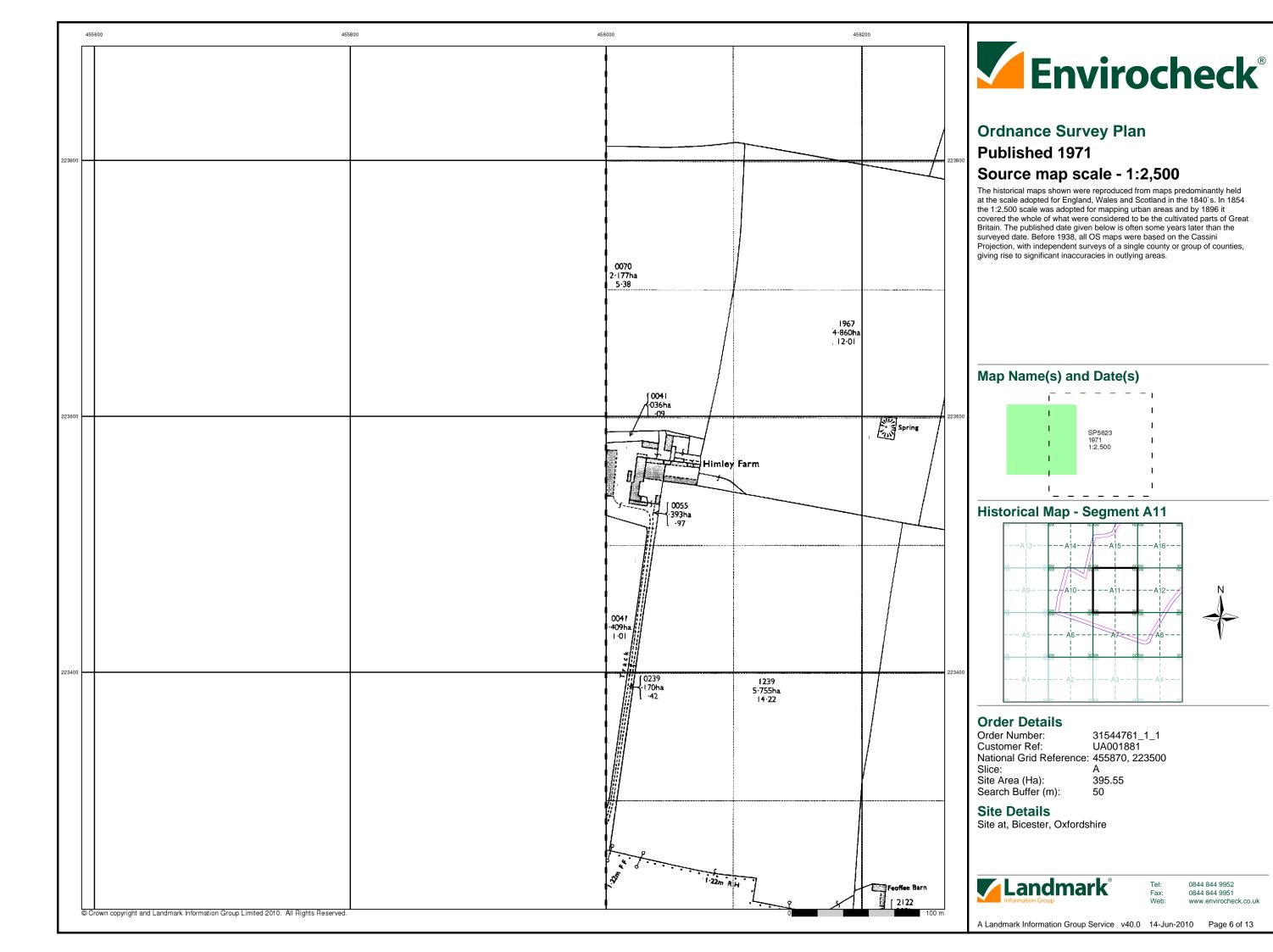
A Landmark Information Group Service v40.0 14-Jun-2010 Page 3 of 13

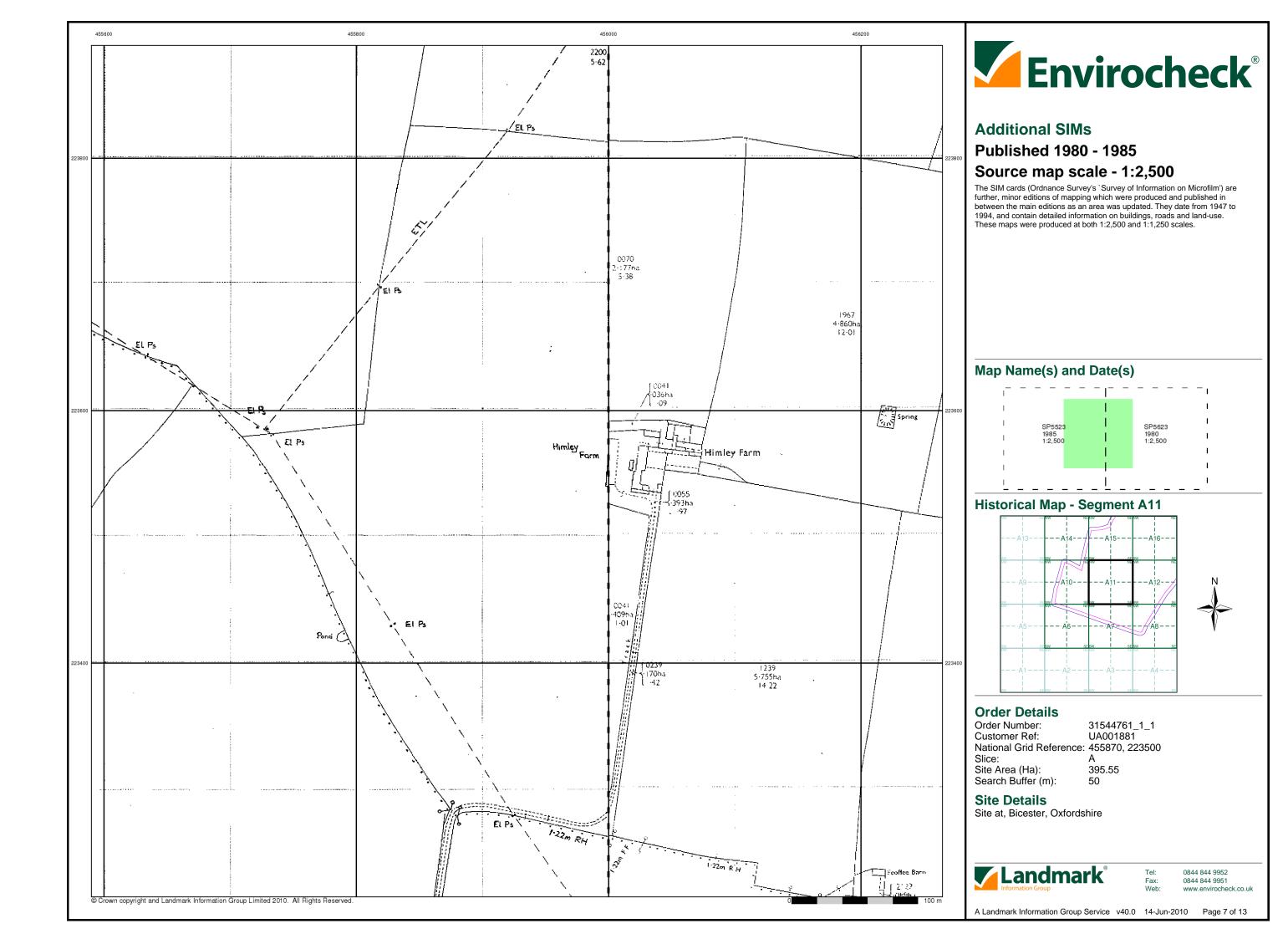


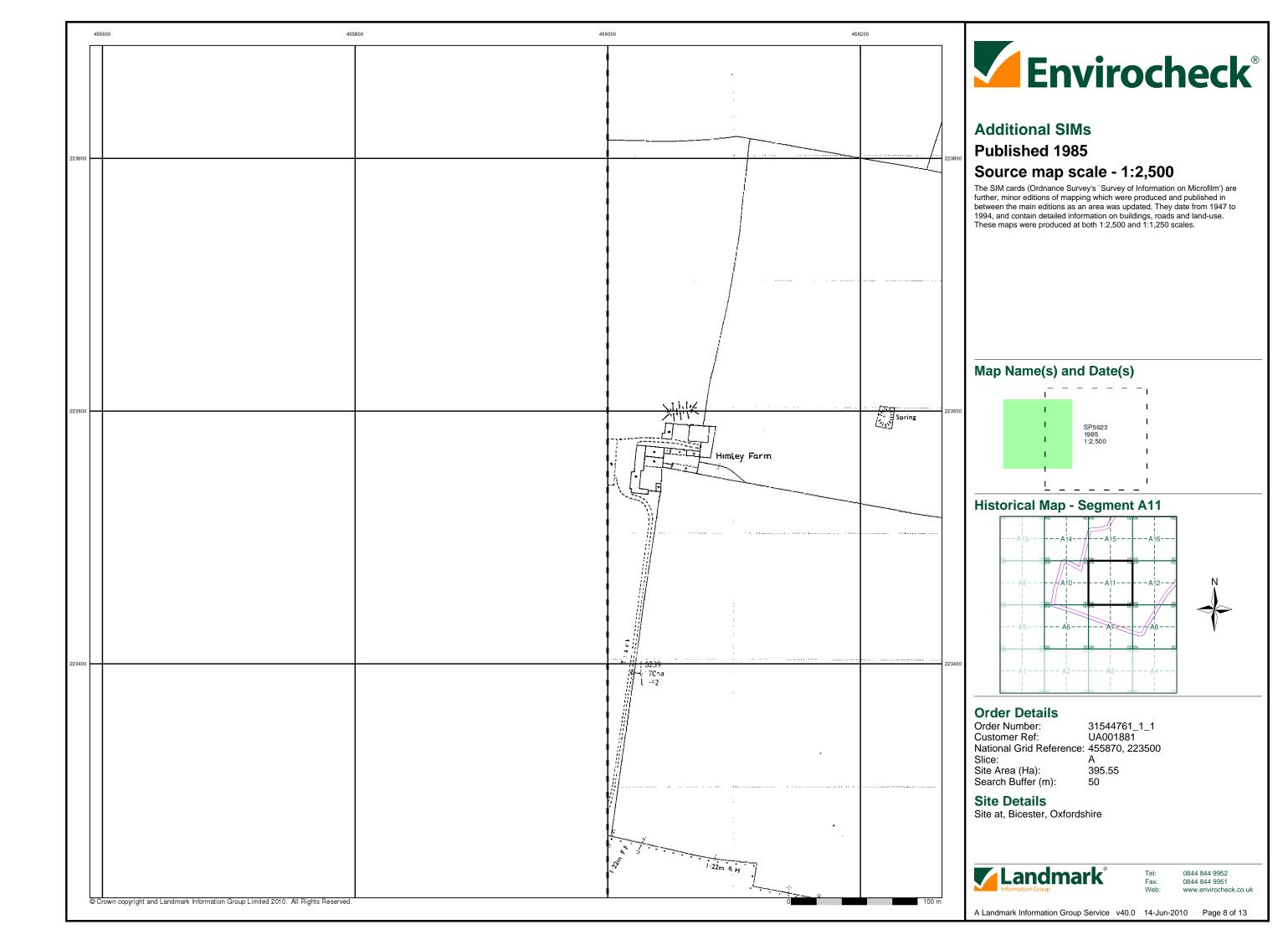


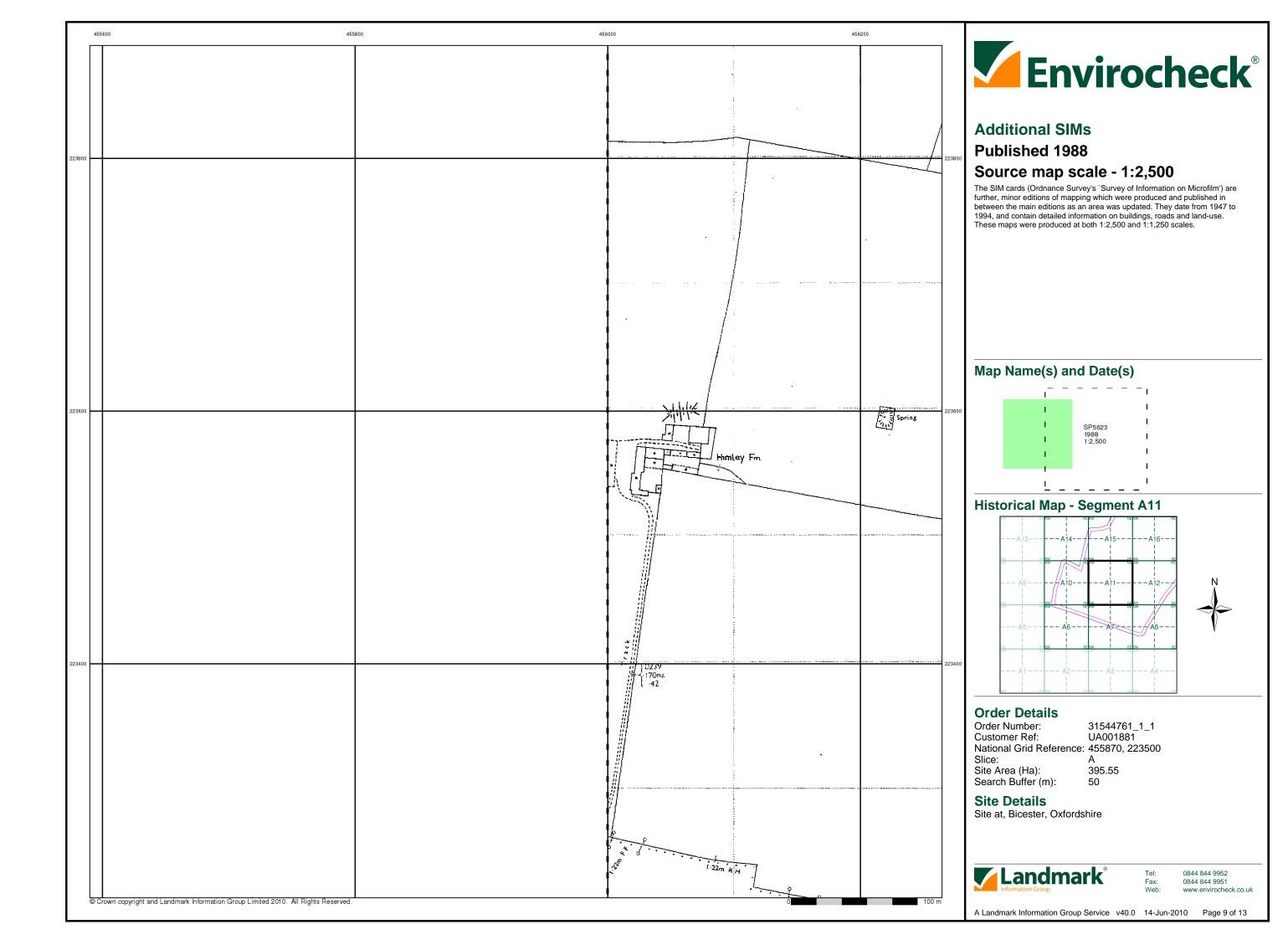
0844 844 9952

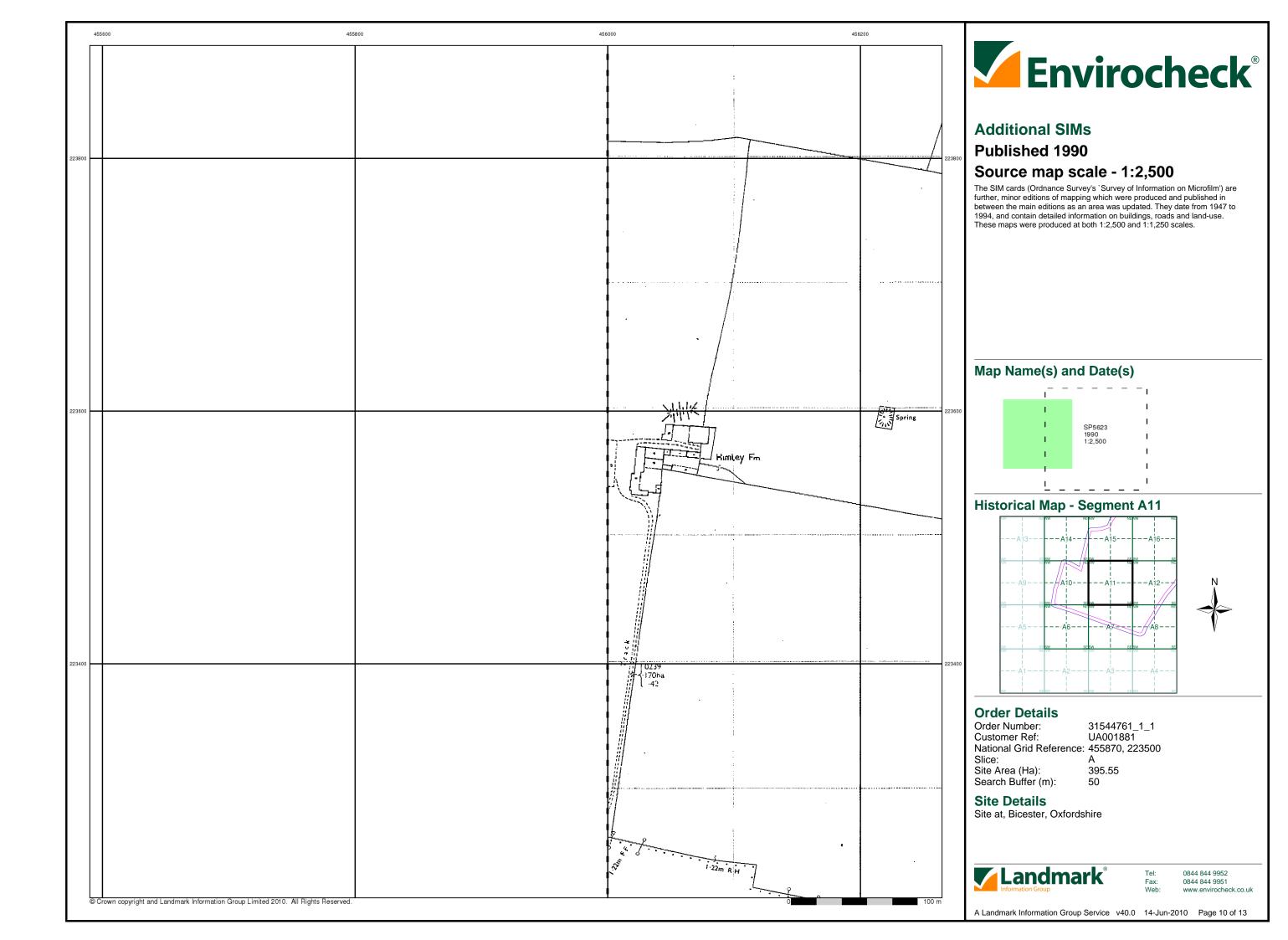
0844 844 9951

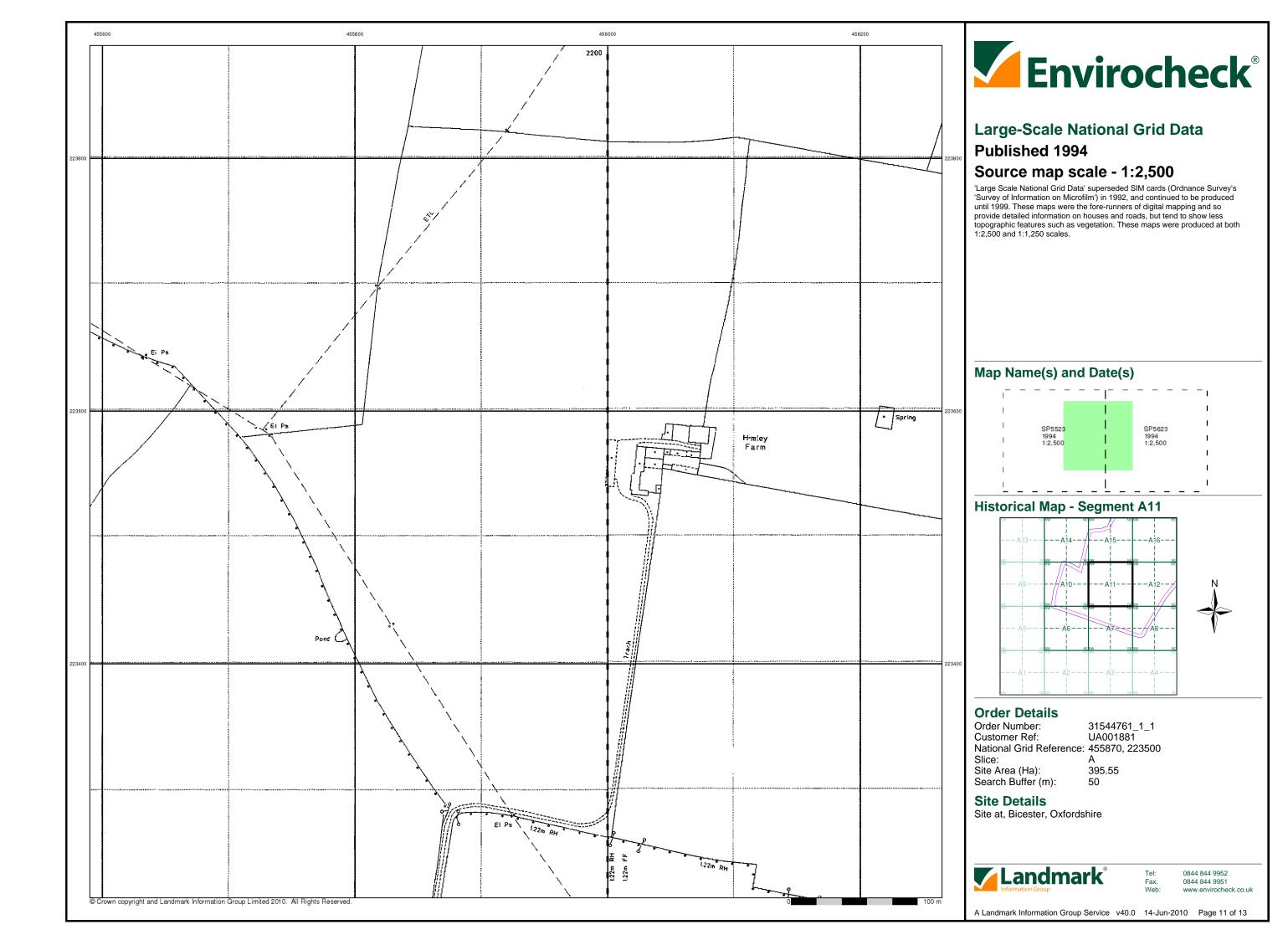


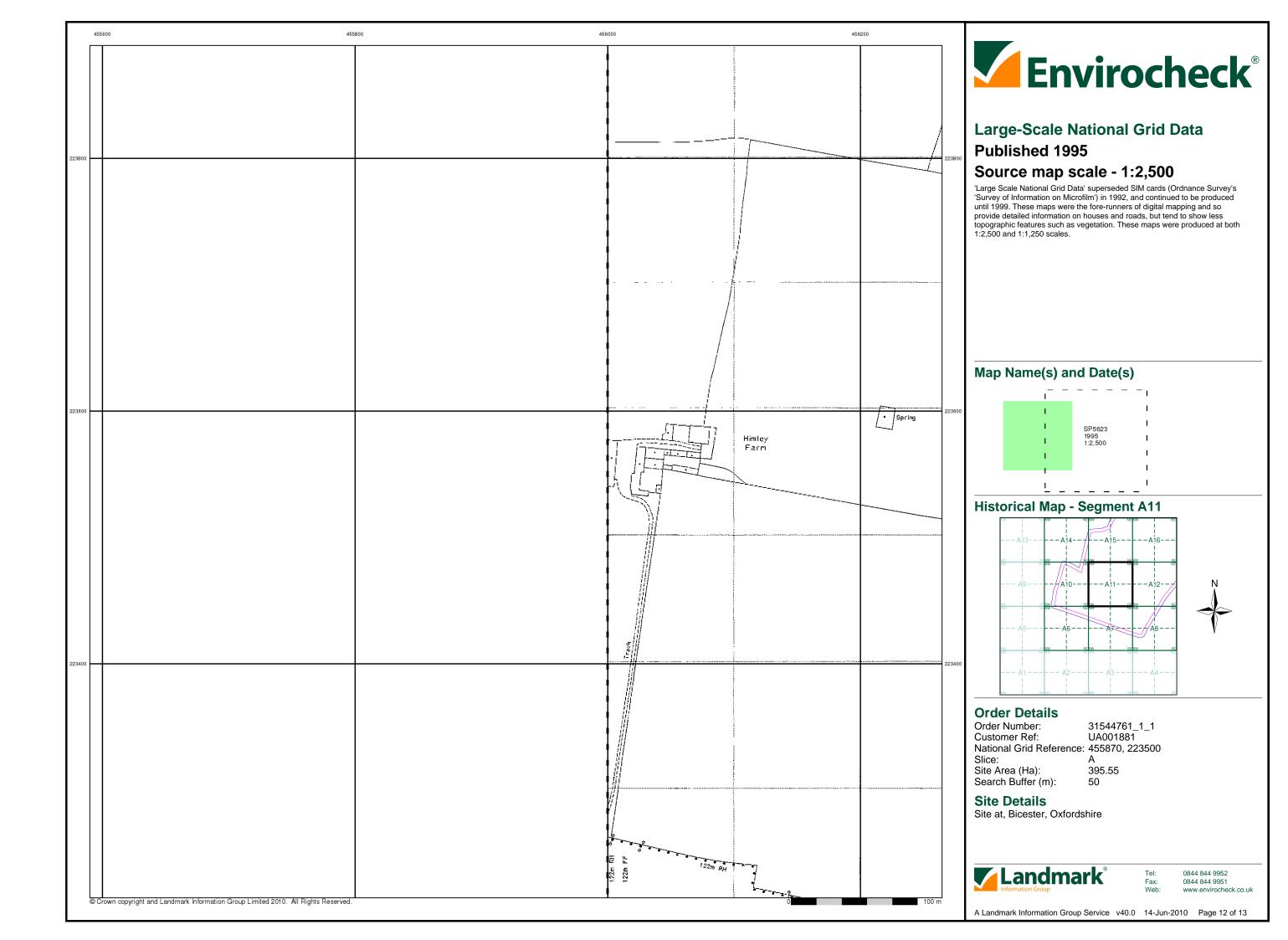


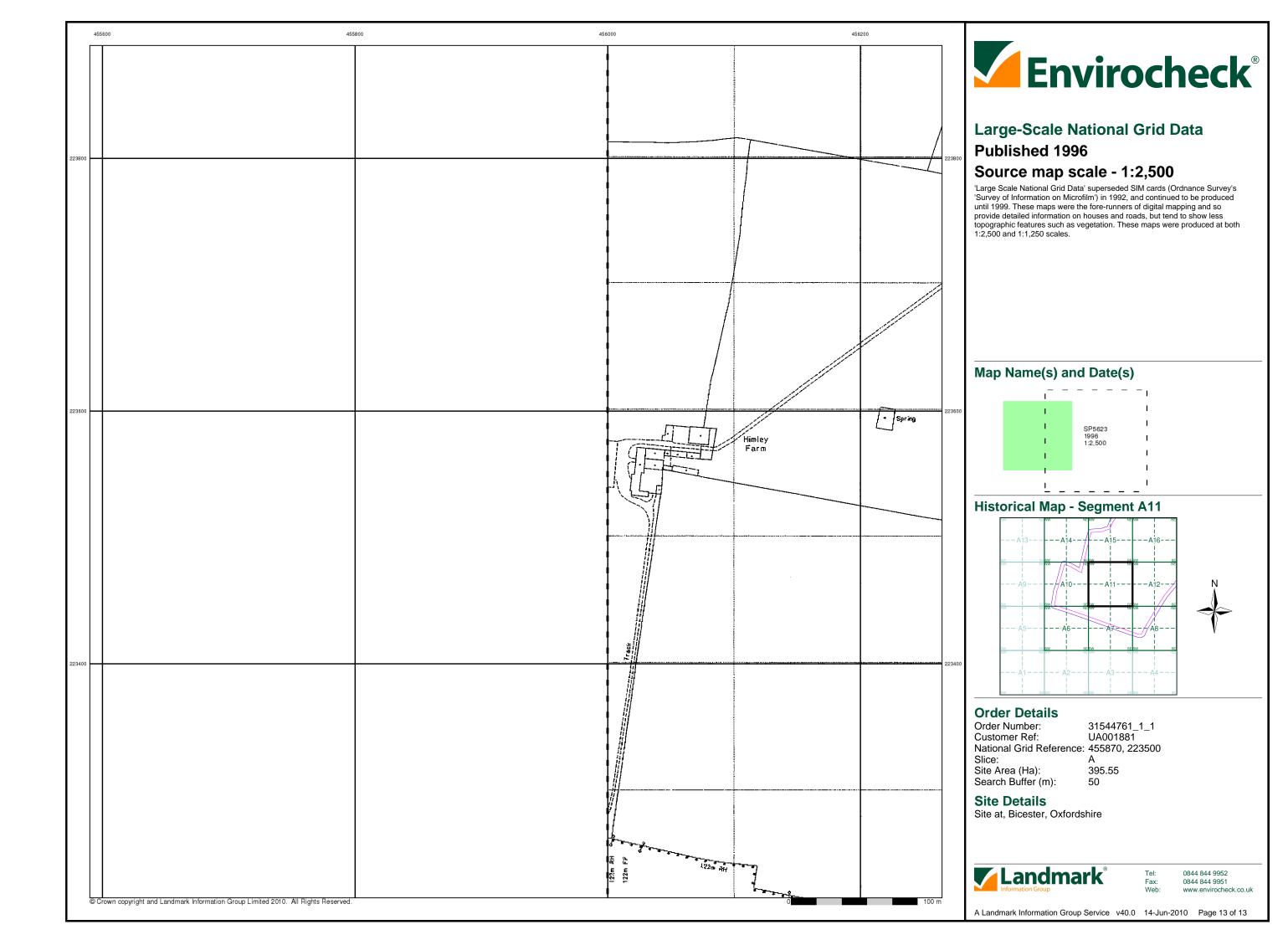






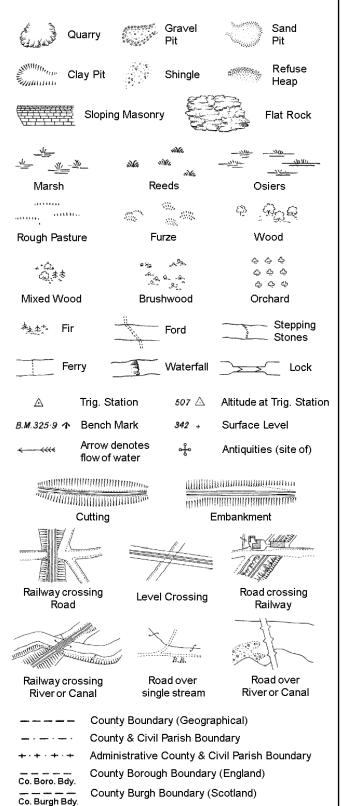






# **Historical Mapping Legends**

## **Ordnance Survey County Series and** Ordnance Survey Plan 1:2,500



B.R.

E.P

F.B.

M.S

Bridle Road

Foot Bridge

Mile Stone

M.P.M.R. Mooring Post or Ring

Electricity Pylor

Police Call Box

Telephone Call Box

Signal Post

Pump

Sluice

Spring

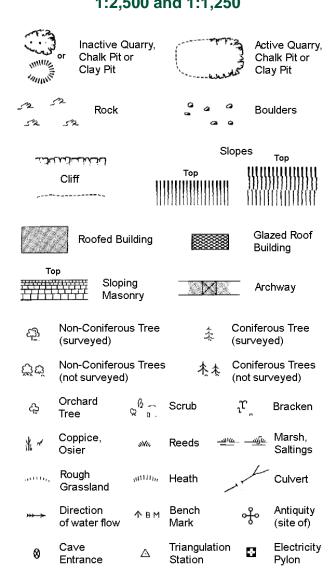
Trough Well

S.P

Sl.

 $T_{T}$ 

#### Ordnance Survey Plan, Additional SIMs and **Supply of Unpublished Survey Information** 1:2,500 and 1:1,250



**Electricity Transmission Line** 

County Boundary (Geographical) County & Civil Parish Boundary Civil Parish Boundary Admin. County or County Bor. Boundary L B Bdy London Borough Boundary Symbol marking point where boundary mereing changes

.,.	_	•	
вн	Beer House	Р	Pillar, Pole or Post
BP, BS	Boundary Post or Stone	PO	Post Office
Cn, C	Capstan, Crane	PC	Public Convenience
Chy	Chimney	PH	Public House
D Fn	Drinking Fountain	Pp	Pump
EIP	Electricity Pillar or Post	SB, S Br	Signal Box or Bridge
FAP	Fire Alarm Pillar	SP, SL	Signal Post or Light
FB	Foot Bridge	Spr	Spring
GP	Guide Post	Tk	Tank or Track
Н	Hydrant or Hydraulic	TCB	Telephone Call Box
LC	Level Crossing	TCP	Telephone Call Post
MH	Manhole	Tr	Trough
MP	Mile Post or Mooring Post	WrPt,WrT	Water Point, Water Tap
MS	Mile Stone	W	Well
NTL	Normal Tidal Limit	Wd Pp	Wind Pump

## Large-Scale National Grid Data 1:2,500 and 1:1,250

		Slo	ppes Top
רוב אינה היותר הבאובה היה היותר	Т	ор	uunuumnii
Cliff			<u> </u>
	[[[[]]]]]	11(1(1)(1)1111	111111111111111111111111111111111111111
Stage Rock		23	Rock (scattered)
△ Boulders		<i>△</i>	Boulders (scattered)
○ Positione	d Boulder		Scree
Non-Coni (surveyed	ferous Tree d)	-1-	Coniferous Tree (surveyed)
ದ್ದಿದ್ದ Non-Coni (not surve	ferous Trees eyed)	春春	Coniferous Trees (not surveyed)
රු Orchard Tree	Q Ω Scr	ub	<sub>າ</sub> ຕຸ Bracken
Coppice, Osier	ww. Ree	eds 🗝	<u>س عهان</u> Marsh, Saltings
Rough Grasslan	տուստ, Head	ath	Culvert
Direction of water f		angulation tion	Antiquity (site of)
E_TL Electri	city Transmissio	n Line	Electricity Pylon
 	Bench Mark		Buildings with Building Seed
Roof	fed Building		Glazed Roof Building
	Civil parish/cor	nmunity b	oundary
<u> </u>	District bounda	=	odildai y
	County bounda	-	
٥	Boundary post/		
,0	Boundary mere	ing symbo	ol (note: these d pairs or groups
Bks Barracks		Р	Pillar, Pole or Post
Bty Battery		PO	Post Office
Cerny Cernetery		PC	Public Convenience
Chy Chimney		Pp Do a Sto	Pump Bumping Station
Cis Cistern Dismtd Rly Disma	ntled Railway	Ppg Sta PW	Pumping Station Place of Worship
•	city Generating	Sewage P	og Sta Sewage
	ı y Pole, Pillar	SB, S Br	Pumping Station Signal Box or Bridge
El Sub Sta Electricit		SP, SL	Signal Post or Light
FB Filter Bed		Spr	Spring

Fn / D Fn Fountain / Drinking Ftn.

Gas Governer

**Guide Post** 

Manhole

Gas Valve Compound

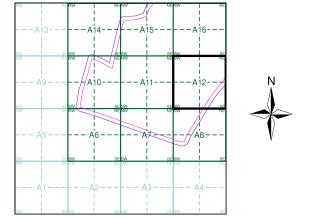
Mile Post or Mile Stone



#### **Historical Mapping & Photography included:**

Mapping Type	Scale	Date	Pg
Oxfordshire	1:2,500	1881	2
Oxfordshire	1:2,500	1899	3
Oxfordshire	1:2,500	1922	4
Ordnance Survey Plan	1:2,500	1967	5
Ordnance Survey Plan	1:2,500	1971	6
Additional SIMs	1:2,500	1980	7
Additional SIMs	1:2,500	1985	8
Additional SIMs	1:2,500	1988	9
Additional SIMs	1:2,500	1990	10
Large-Scale National Grid Data	1:2,500	1994	11
Large-Scale National Grid Data	1:2,500	1995	12
Large-Scale National Grid Data	1:2,500	1996	13

## **Historical Map - Segment A12**



#### **Order Details**

Order Number: 31544761\_1\_1 UA001881 Customer Ref: National Grid Reference: 455870, 223500 Slice:

Tank or Track

Trough

Wind Pump

Wr Pt. Wr T Water Point, Water Tap

Works (building or area)

Tr

Wd Pp

Wks

Site Area (Ha): 395.55 Search Buffer (m): 50

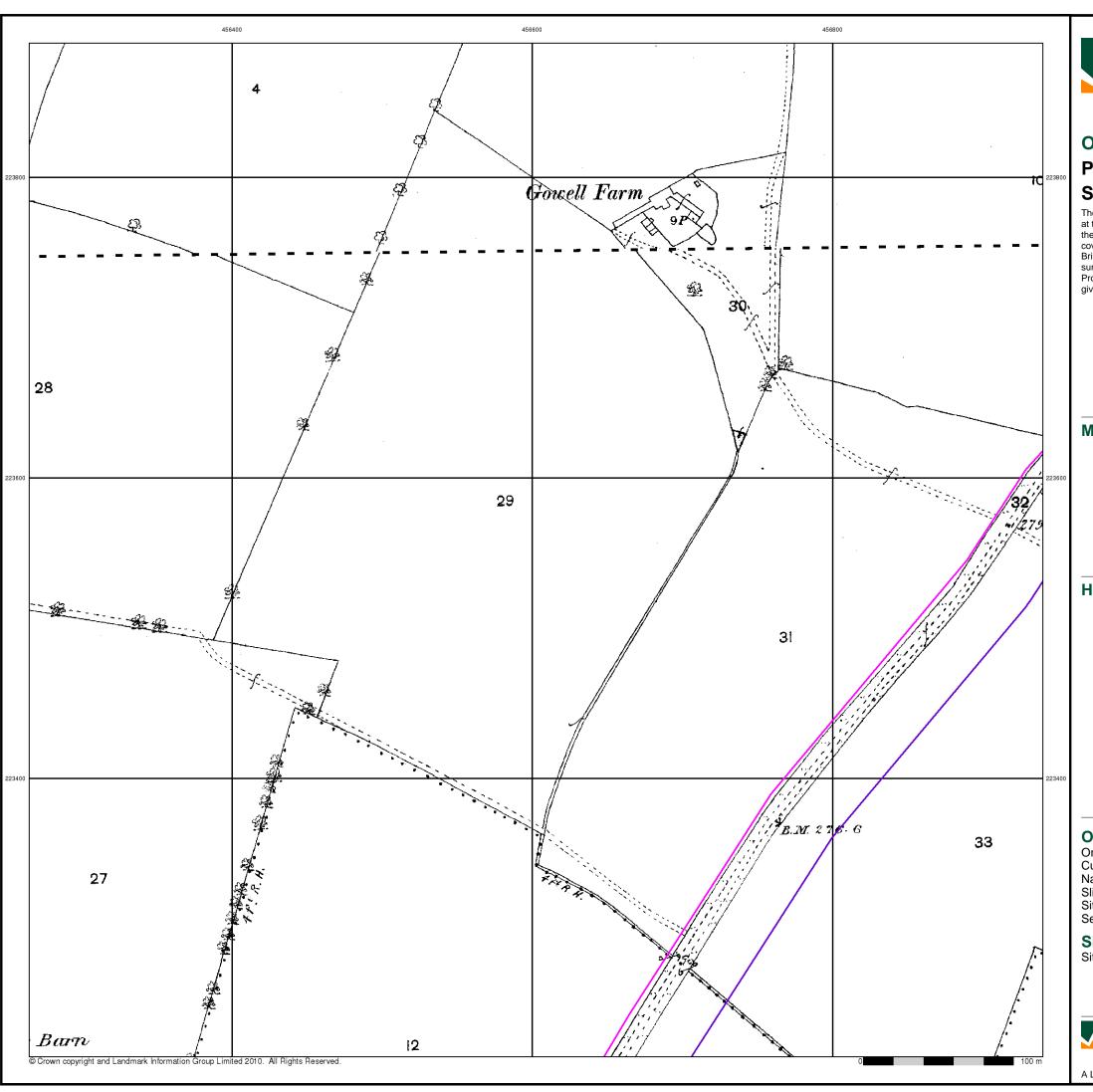
**Site Details** 

Site at, Bicester, Oxfordshire



0844 844 9952 Fax: 0844 844 9951

A Landmark Information Group Service v40.0 14-Jun-2010 Page 1 of 13






## **Published 1881**

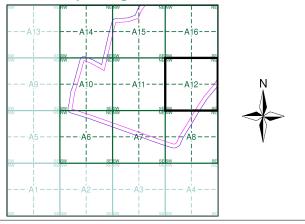
# Source map scale - 1:2,500

The historical maps shown were reproduced from maps predominantly held at the scale adopted for England, Wales and Scotland in the 1840's. In 1854 the 1:2,500 scale was adopted for mapping urban areas and by 1896 it covered the whole of what were considered to be the cultivated parts of Great Britain. The published date given below is often some years later than the surveyed date. Before 1938, all OS maps were based on the Cassini Projection, with independent surveys of a single county or group of counties, giving rise to significant inaccuracies in outlying areas.

#### Map Name(s) and Date(s)



## **Historical Map - Segment A12**



#### **Order Details**

Order Number: 31544761\_1\_1 Customer Ref: UA001881 National Grid Reference: 455870, 223500

Slice:

Site Area (Ha): Search Buffer (m): 395.55

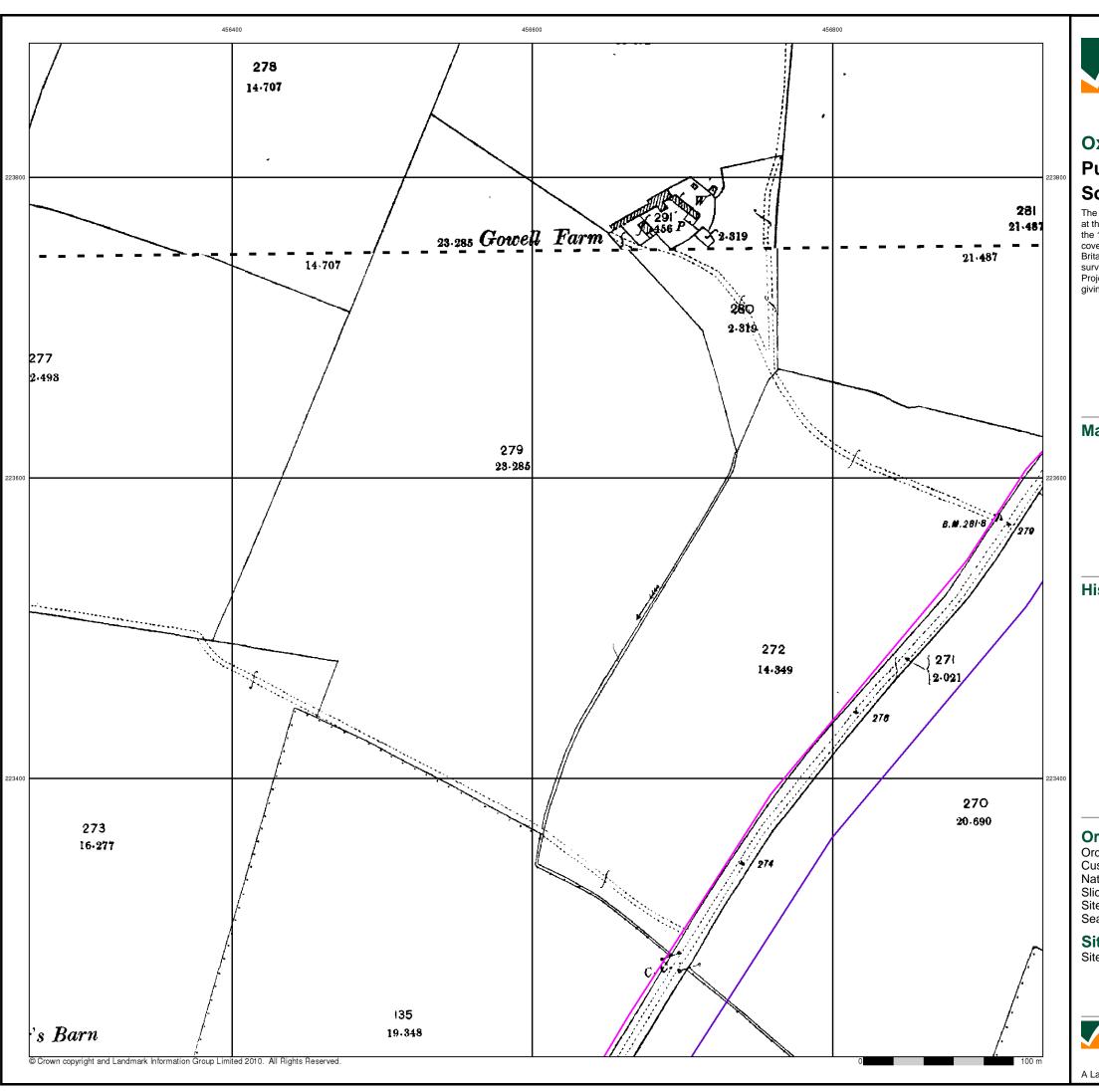
#### **Site Details**

Site at, Bicester, Oxfordshire



0844 844 9952 0844 844 9951

A Landmark Information Group Service v40.0 14-Jun-2010 Page 2 of 13






# Published 1899

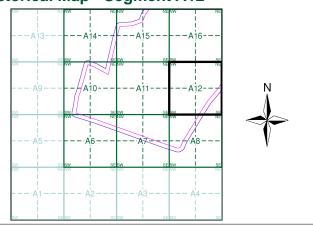
# Source map scale - 1:2,500

The historical maps shown were reproduced from maps predominantly held at the scale adopted for England, Wales and Scotland in the 1840's. In 1854 the 1:2,500 scale was adopted for mapping urban areas and by 1896 it covered the whole of what were considered to be the cultivated parts of Great Britain. The published date given below is often some years later than the surveyed date. Before 1938, all OS maps were based on the Cassini Projection, with independent surveys of a single county or group of counties, giving rise to significant inaccuracies in outlying areas.

#### Map Name(s) and Date(s)



#### **Historical Map - Segment A12**



#### **Order Details**

Order Number: 31544761\_1\_1 Customer Ref: UA001881 National Grid Reference: 455870, 223500 Slice:

Site Area (Ha): Search Buffer (m): 395.55

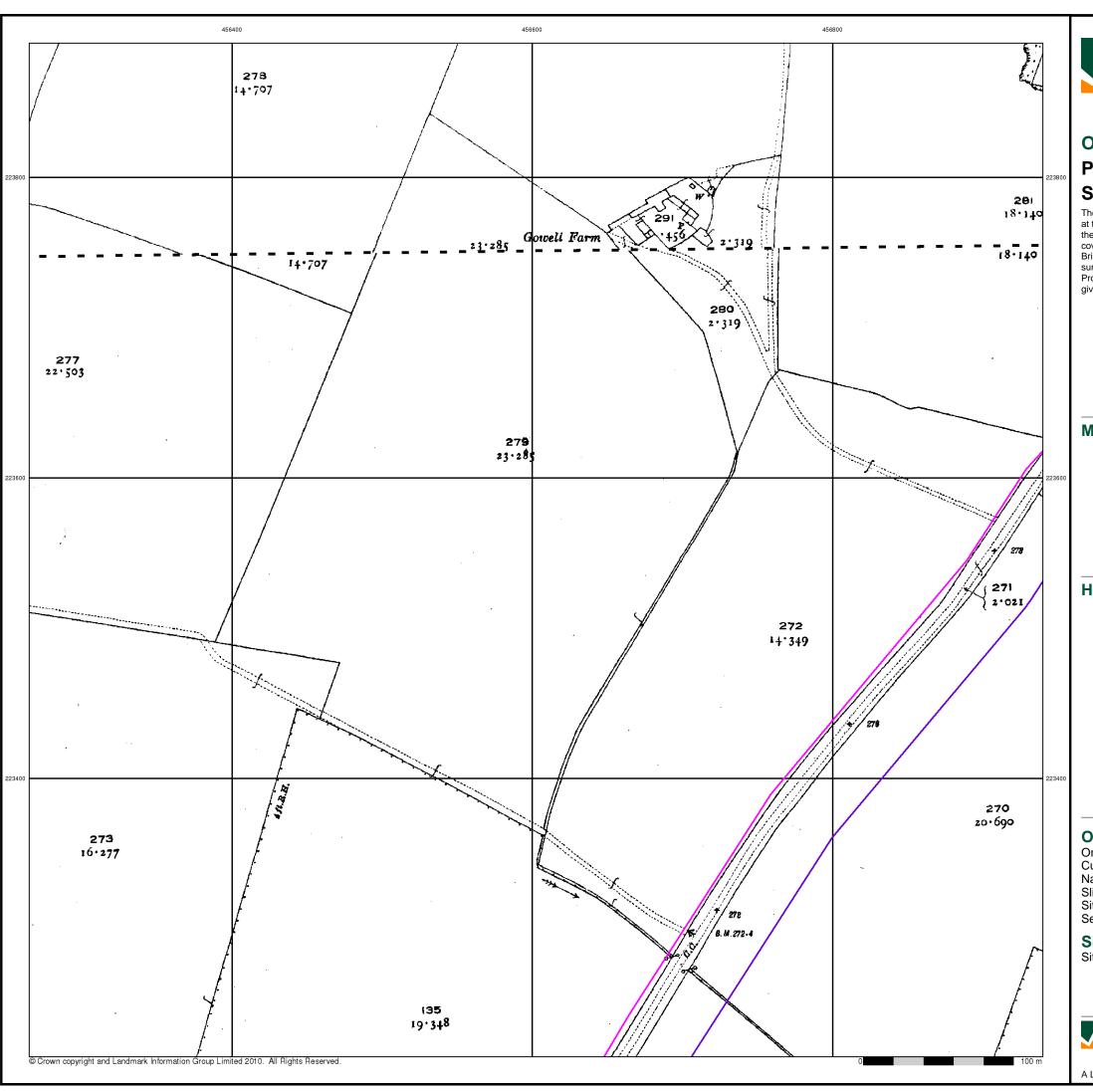
#### **Site Details**

Site at, Bicester, Oxfordshire



0844 844 9952 0844 844 9951

A Landmark Information Group Service v40.0 14-Jun-2010 Page 3 of 13






# **Published 1922**

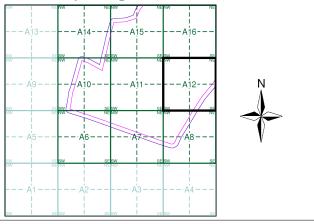
# Source map scale - 1:2,500

The historical maps shown were reproduced from maps predominantly held at the scale adopted for England, Wales and Scotland in the 1840's. In 1854 the 1:2,500 scale was adopted for mapping urban areas and by 1896 it covered the whole of what were considered to be the cultivated parts of Great Britain. The published date given below is often some years later than the surveyed date. Before 1938, all OS maps were based on the Cassini Projection, with independent surveys of a single county or group of counties, giving rise to significant inaccuracies in outlying areas.

#### Map Name(s) and Date(s)



## **Historical Map - Segment A12**



### **Order Details**

Order Number: 31544761\_1\_1 Customer Ref: UA001881 National Grid Reference: 455870, 223500 Slice:

Site Area (Ha): Search Buffer (m): 395.55

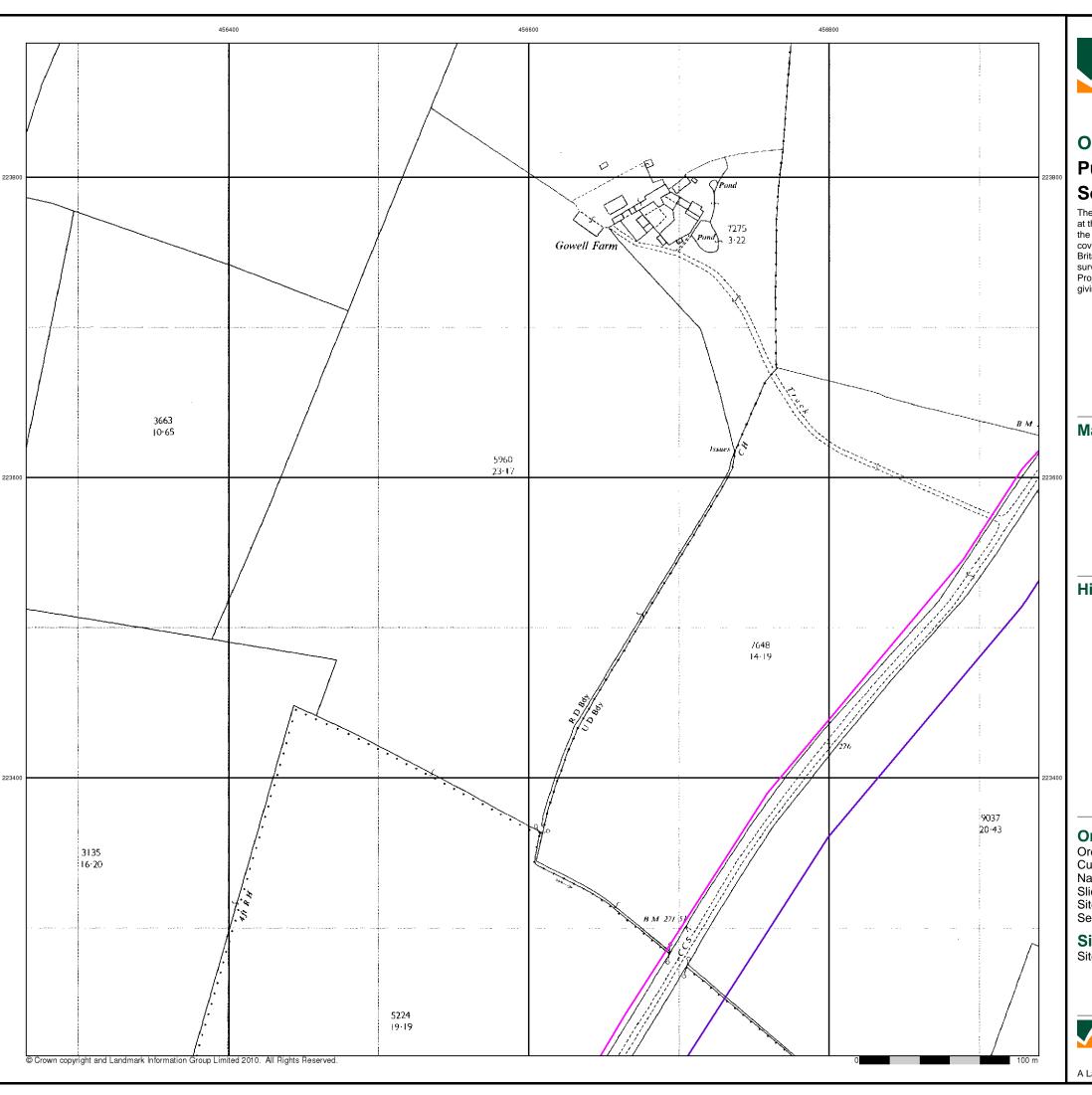
#### **Site Details**

Site at, Bicester, Oxfordshire



0844 844 9952 Tel: Fax: 0844 844 9951

A Landmark Information Group Service v40.0 14-Jun-2010 Page 4 of 13





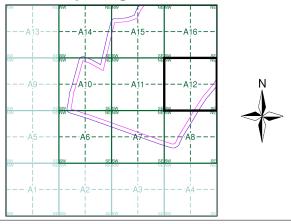
# **Ordnance Survey Plan Published 1967** Source map scale - 1:2,500

The historical maps shown were reproduced from maps predominantly held at the scale adopted for England, Wales and Scotland in the 1840's. In 1854 the 1:2,500 scale was adopted for mapping urban areas and by 1896 it covered the whole of what were considered to be the cultivated parts of Great Britain. The published date given below is often some years later than the surveyed date. Before 1938, all OS maps were based on the Cassini Projection, with independent surveys of a single county or group of counties, giving rise to significant inaccuracies in outlying areas.

### Map Name(s) and Date(s)



#### **Historical Map - Segment A12**



#### **Order Details**

Order Number: 31544761\_1\_1 Customer Ref: UA001881 National Grid Reference: 455870, 223500 Slice:

Site Area (Ha): Search Buffer (m): 395.55

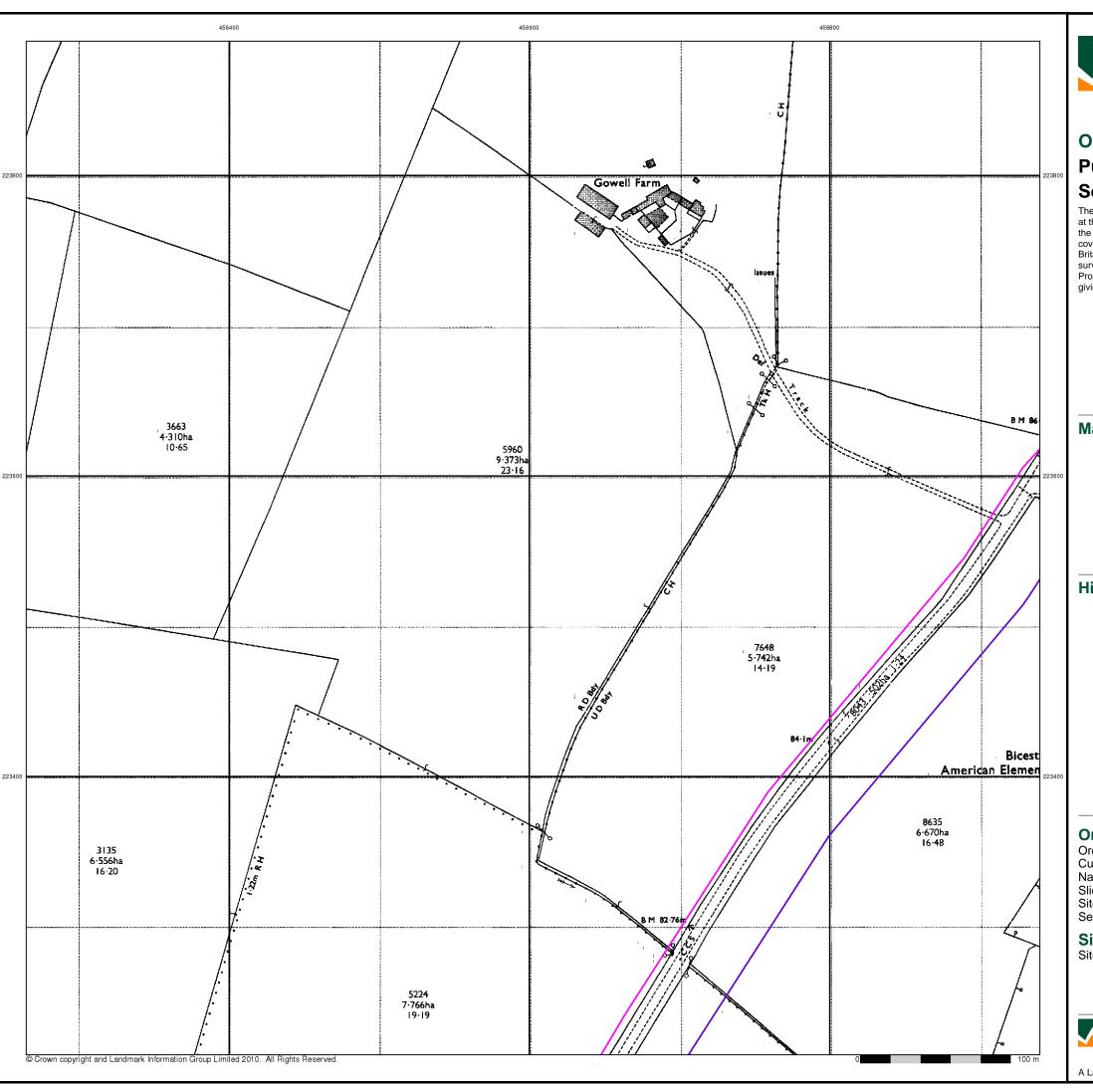
#### **Site Details**

Site at, Bicester, Oxfordshire



0844 844 9952 Tel: Fax: 0844 844 9951

A Landmark Information Group Service v40.0 14-Jun-2010 Page 5 of 13





# **Ordnance Survey Plan Published 1971**

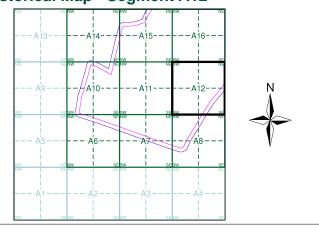
# Source map scale - 1:2,500

The historical maps shown were reproduced from maps predominantly held at the scale adopted for England, Wales and Scotland in the 1840's. In 1854 the 1:2,500 scale was adopted for mapping urban areas and by 1896 it covered the whole of what were considered to be the cultivated parts of Great Britain. The published date given below is often some years later than the surveyed date. Before 1938, all OS maps were based on the Cassini Projection, with independent surveys of a single county or group of counties, giving rise to significant inaccuracies in outlying areas.

### Map Name(s) and Date(s)



#### **Historical Map - Segment A12**



## **Order Details**

31544761\_1\_1 UA001881 Order Number: Customer Ref: National Grid Reference: 455870, 223500

Slice:

Site Area (Ha): Search Buffer (m): 395.55

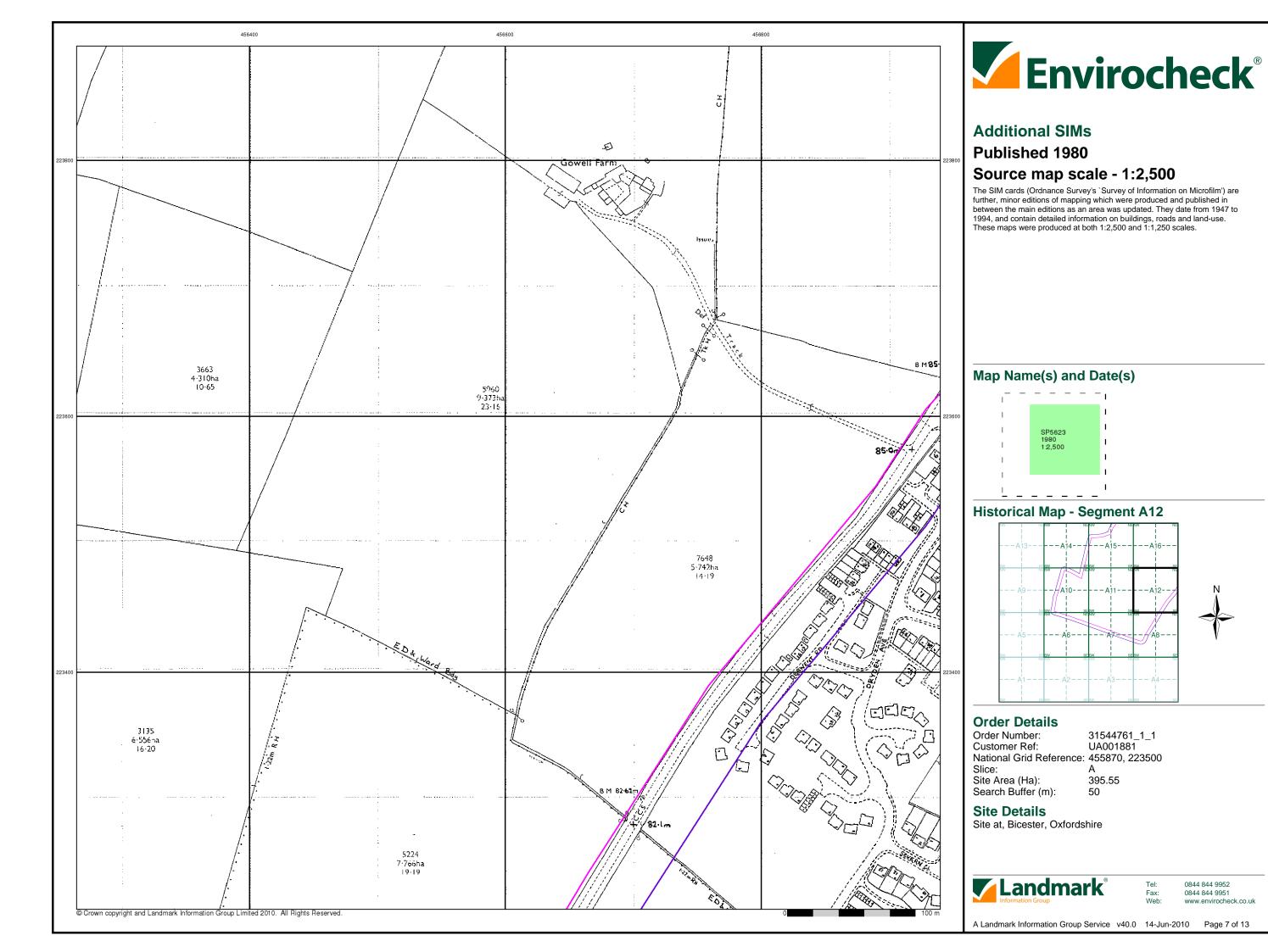
#### **Site Details**

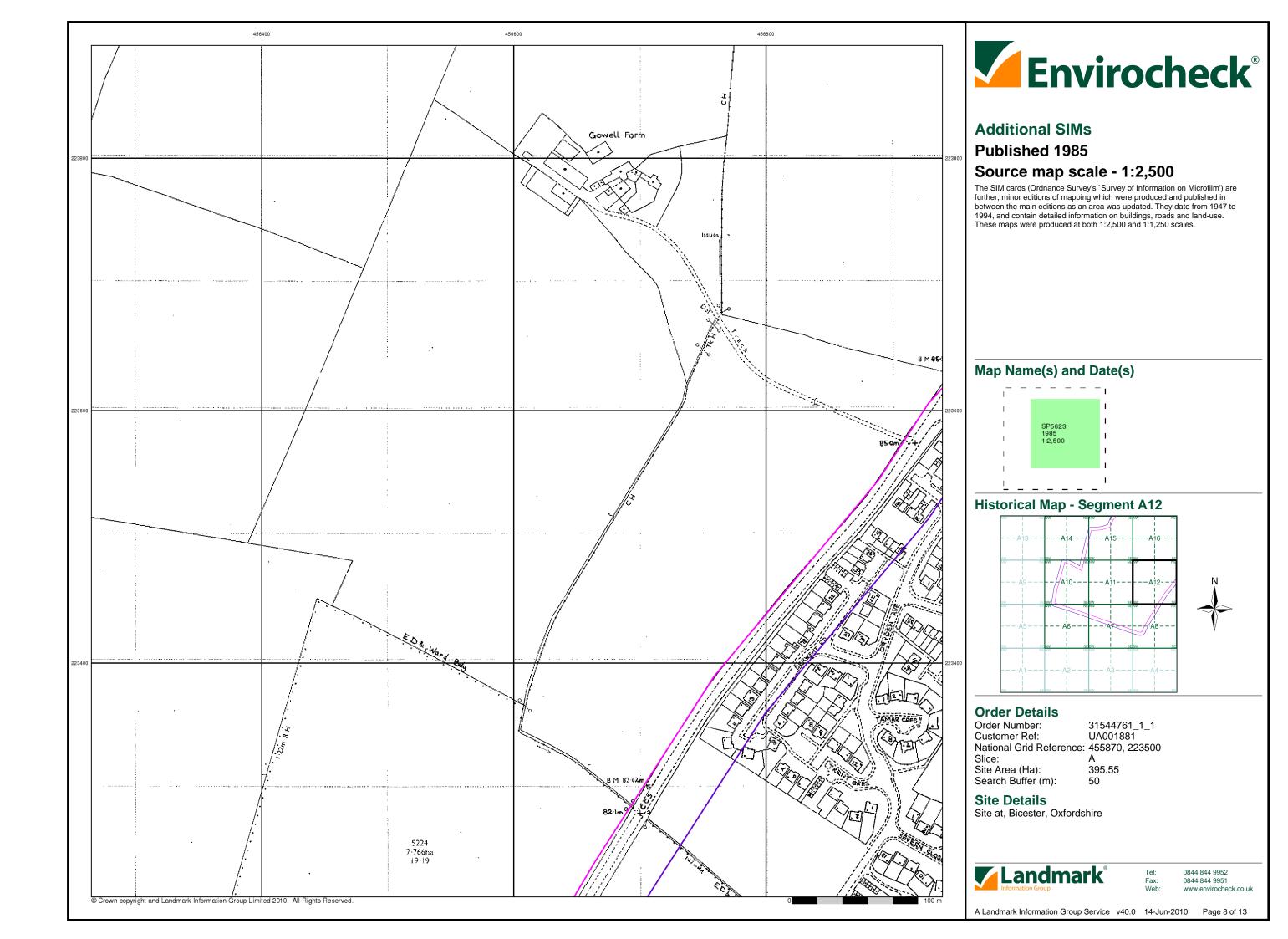
Site at, Bicester, Oxfordshire

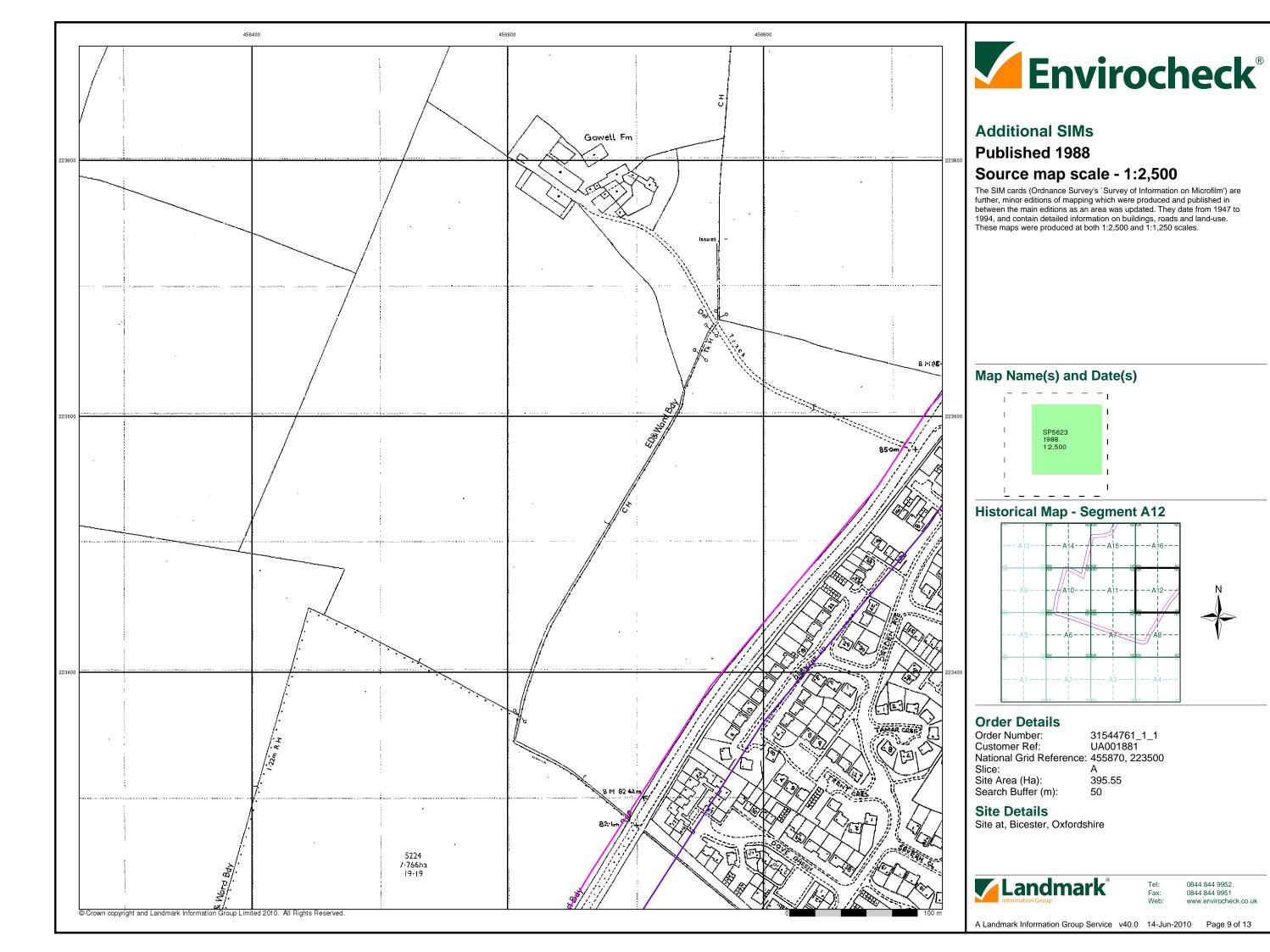


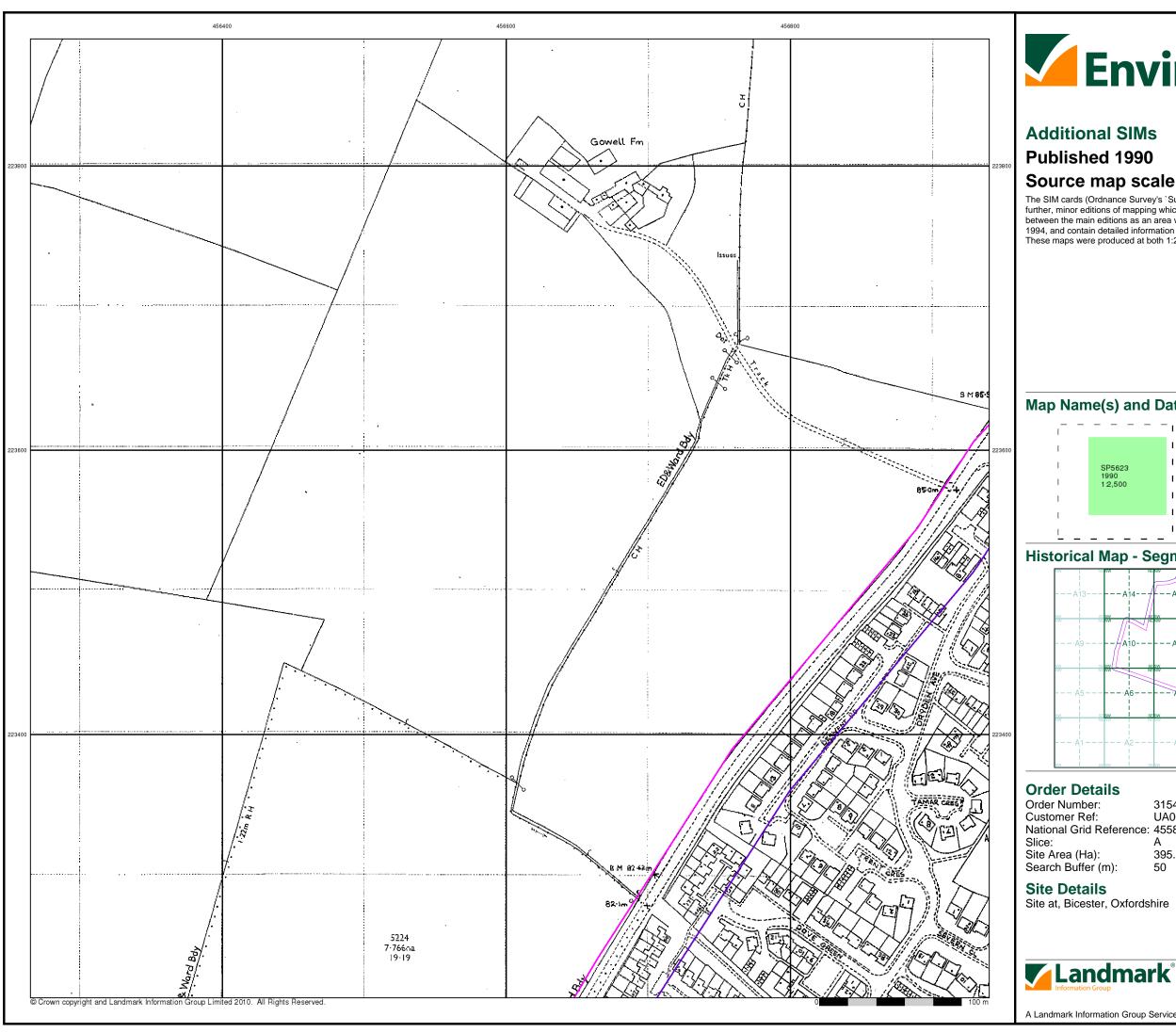
0844 844 9952 Tel: Fax: 0844 844 9951

A Landmark Information Group Service v40.0 14-Jun-2010 Page 6 of 13











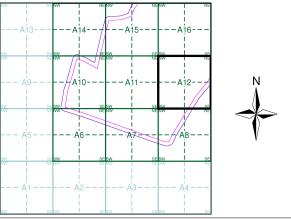
# Source map scale - 1:2,500

The SIM cards (Ordnance Survey's `Survey of Information on Microfilm') are further, minor editions of mapping which were produced and published in between the main editions as an area was updated. They date from 1947 to 1994, and contain detailed information on buildings, roads and land-use. These maps were produced at both 1:2,500 and 1:1,250 scales.

## Map Name(s) and Date(s)



#### **Historical Map - Segment A12**



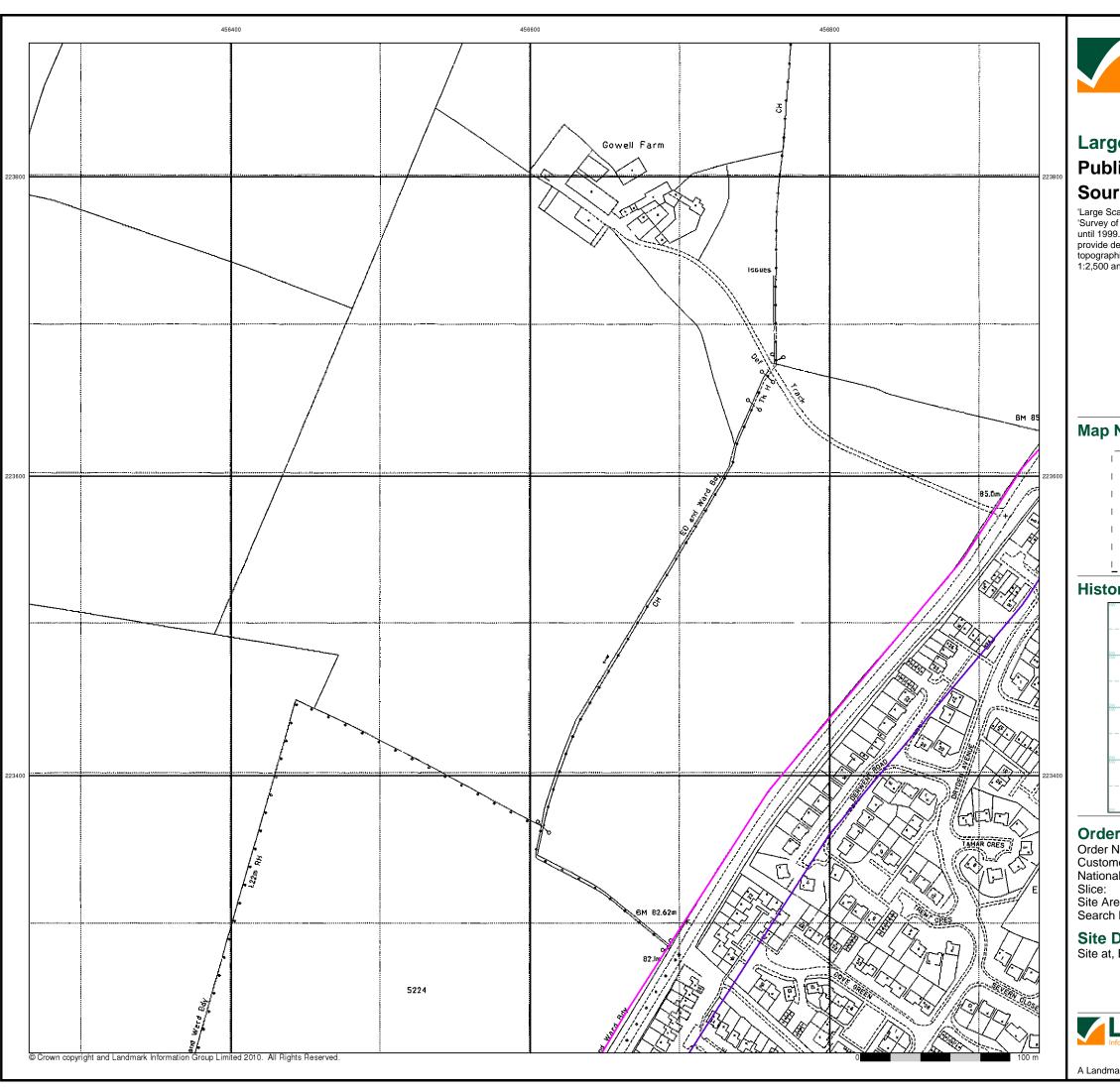
31544761\_1\_1 UA001881 National Grid Reference: 455870, 223500

395.55



0844 844 9952 0844 844 9951

A Landmark Information Group Service v40.0 14-Jun-2010 Page 10 of 13





# **Large-Scale National Grid Data**

## **Published 1994**

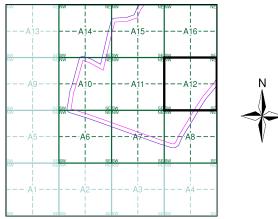
# Source map scale - 1:2,500

'Large Scale National Grid Data' superseded SIM cards (Ordnance Survey's 'Survey of Information on Microfilm') in 1992, and continued to be produced until 1999. These maps were the fore-runners of digital mapping and so provide detailed information on houses and roads, but tend to show less topographic features such as vegetation. These maps were produced at both 1:2,500 and 1:1,250 scales.

## Map Name(s) and Date(s)



#### **Historical Map - Segment A12**



#### **Order Details**

Order Number: 31544761\_1\_1 UA001881 Customer Ref: National Grid Reference: 455870, 223500

Site Area (Ha): Search Buffer (m): 395.55

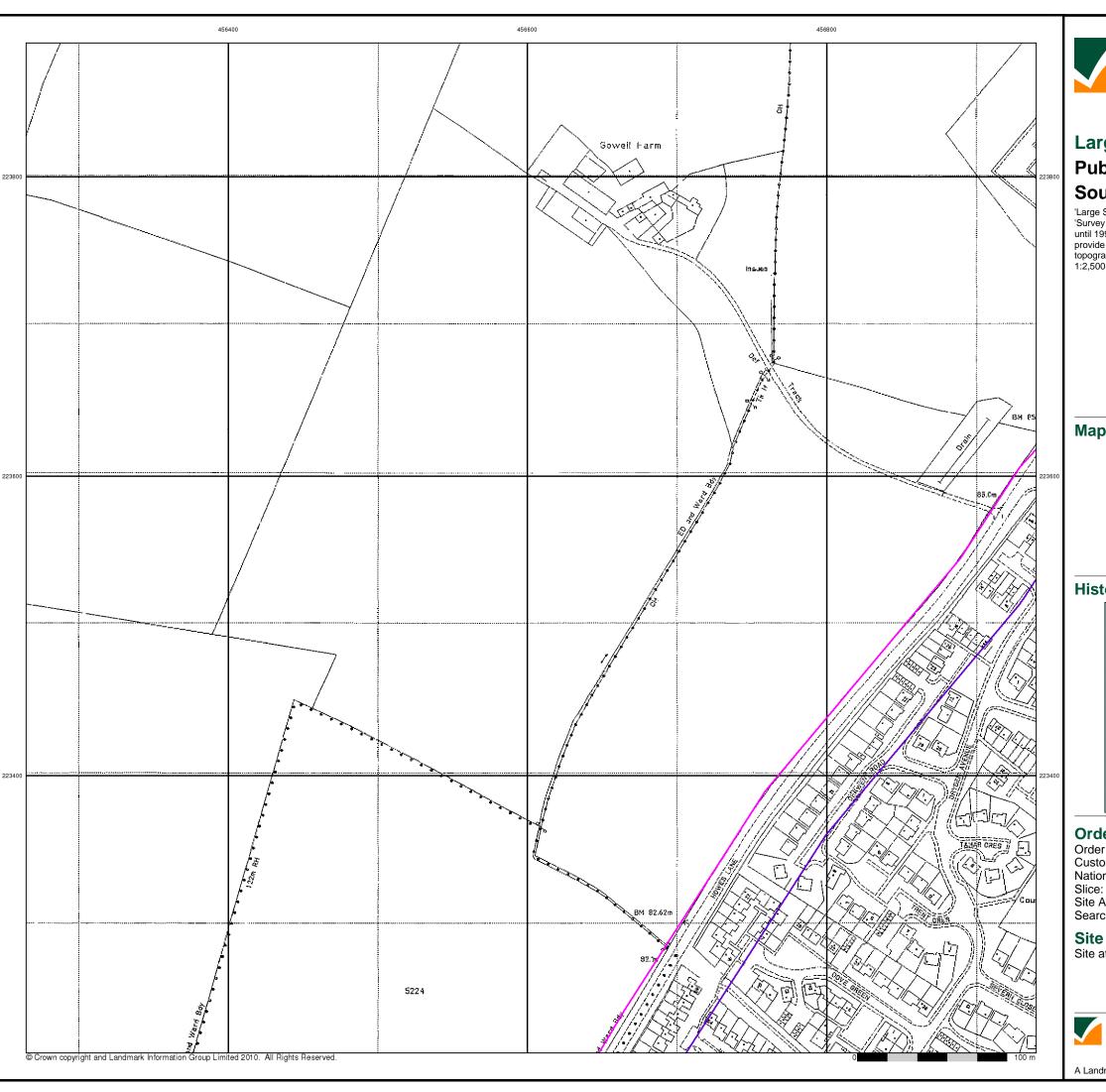
#### **Site Details**

Site at, Bicester, Oxfordshire



0844 844 9952 0844 844 9951

A Landmark Information Group Service v40.0 14-Jun-2010 Page 11 of 13






# **Large-Scale National Grid Data** Published 1995

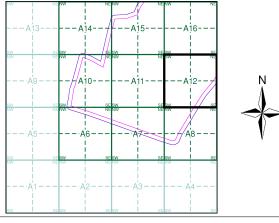
# Source map scale - 1:2,500

'Large Scale National Grid Data' superseded SIM cards (Ordnance Survey's 'Survey of Information on Microfilm') in 1992, and continued to be produced until 1999. These maps were the fore-runners of digital mapping and so provide detailed information on houses and roads, but tend to show less topographic features such as vegetation. These maps were produced at both 1:2,500 and 1:1,250 scales.

## Map Name(s) and Date(s)



#### **Historical Map - Segment A12**



#### **Order Details**

Order Number: 31544761\_1\_1 UA001881 Customer Ref: National Grid Reference: 455870, 223500

Site Area (Ha): Search Buffer (m): 395.55

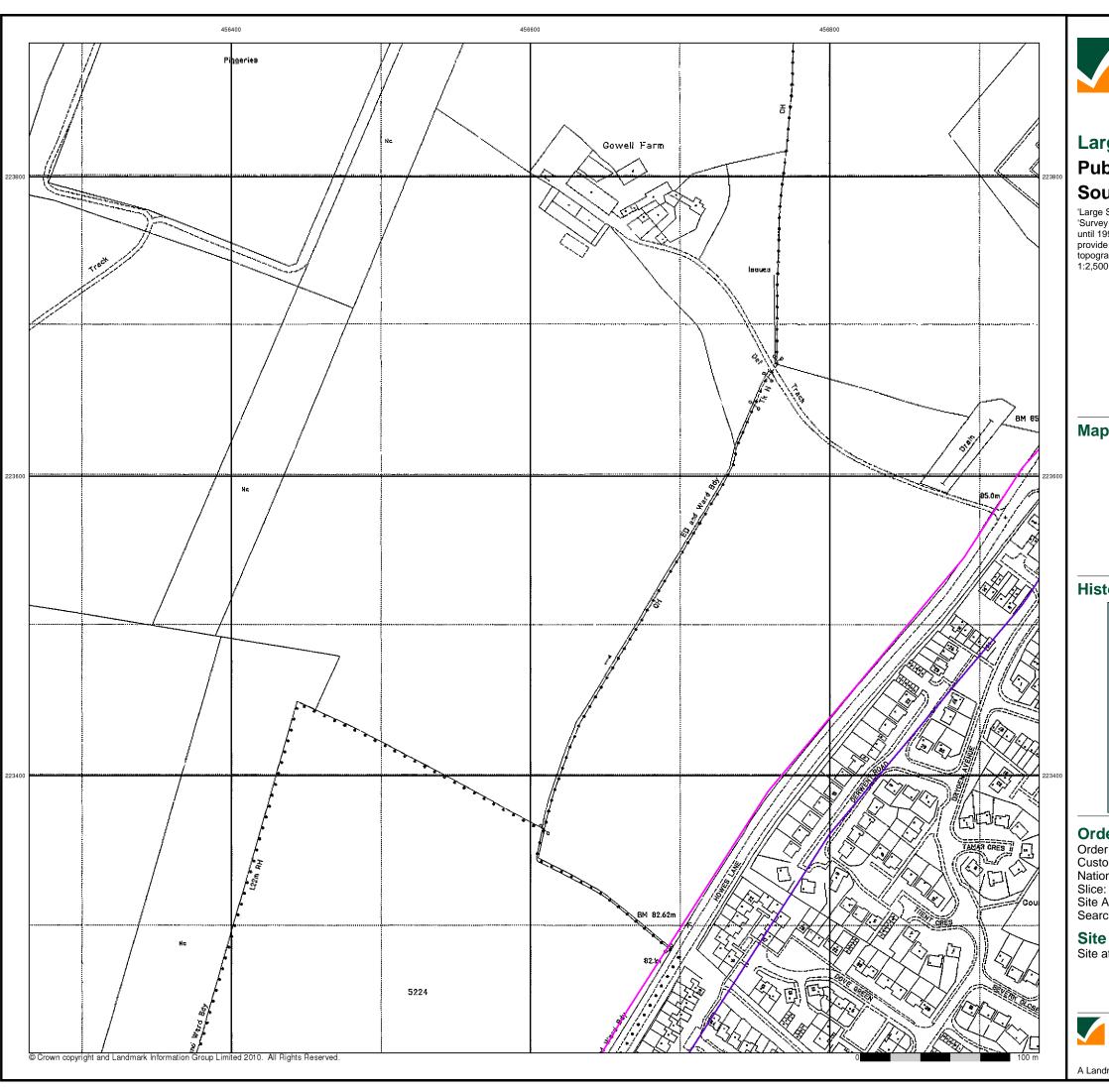
#### **Site Details**

Site at, Bicester, Oxfordshire



0844 844 9952 0844 844 9951

A Landmark Information Group Service v40.0 14-Jun-2010 Page 12 of 13






# **Large-Scale National Grid Data** Published 1996

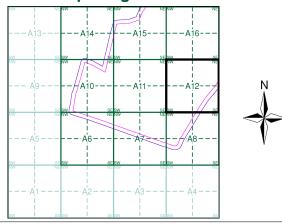
# Source map scale - 1:2,500

'Large Scale National Grid Data' superseded SIM cards (Ordnance Survey's 'Survey of Information on Microfilm') in 1992, and continued to be produced until 1999. These maps were the fore-runners of digital mapping and so provide detailed information on houses and roads, but tend to show less topographic features such as vegetation. These maps were produced at both 1:2,500 and 1:1,250 scales.

## Map Name(s) and Date(s)



#### **Historical Map - Segment A12**



### **Order Details**

Order Number: 31544761\_1\_1 UA001881 Customer Ref: National Grid Reference: 455870, 223500

Site Area (Ha): Search Buffer (m): 395.55

#### **Site Details**

Site at, Bicester, Oxfordshire

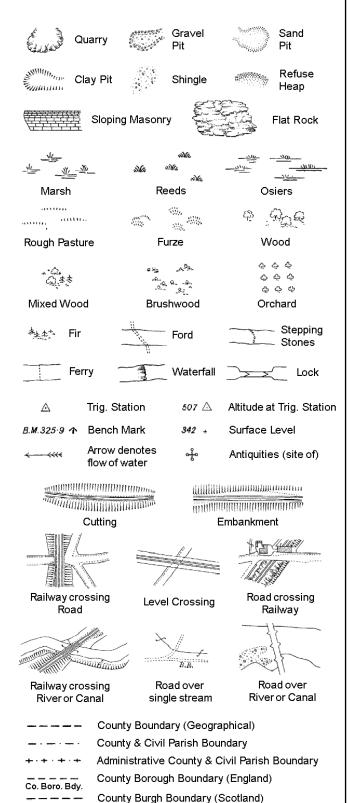


0844 844 9952 0844 844 9951

A Landmark Information Group Service v40.0 14-Jun-2010 Page 13 of 13

# **Historical Mapping Legends**

## **Ordnance Survey County Series and** Ordnance Survey Plan 1:2,500



Police Call Box

Telephone Call Box

Signal Post

Pump

Sluice

Spring

Trough Well

S.P

Sl.

Tr:

Co. Burgh Bdy.

Bridle Road

Foot Bridge

Mile Stone

M.P.M.R. Mooring Post or Ring

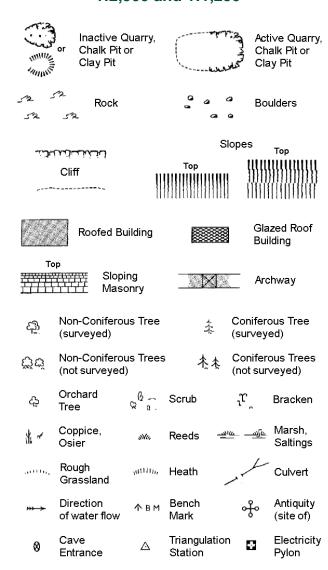
Electricity Pylor

B.R.

E.P

F.B.

### Ordnance Survey Plan, Additional SIMs and Large-Scale National Grid Data 1:2,500 and **Supply of Unpublished Survey Information** 1:2,500 and 1:1,250



**Electricity Transmission Line** 

	County Boundary (Geographical)
	County & Ci∨il Parish Boundary
	Civil Parish Boundary
• •	Admin. County or County Bor. Boundary
L B Bdy	London Borough Boundary
	Symbol marking point where boundary mereing changes

вн	Beer House	Р	Pillar, Pole or Post
BP, BS	Boundary Post or Stone	PO	Post Office
Cn, C	Capstan, Crane	PC	Public Convenience
Chy	Chimney	PH	Public House
D Fn	Drinking Fountain	Pp	Pump
EIP	Electricity Pillar or Post	SB, S Br	Signal Box or Bridge
FAP	Fire Alarm Pillar	SP, SL	Signal Post or Light
FB	Foot Bridge	Spr	Spring
GP	Guide Post	Tk	Tank or Track
Н	Hydrant or Hydraulic	TCB	Telephone Call Box
LC	Level Crossing	TCP	Telephone Call Post
MH	Manhole	Tr	Trough
MP	Mile Post or Mooring Post	WrPt,WrT	Water Point, Water Tap
MS	Mile Stone	W	Well
NTL	Normal Tidal Limit	Wd Pp	Wind Pump

# 1:1,250

Slones

~~~~			Slopes Top			
	 ئەكتىنىيىت		Тор	1111111	11111111111	
I	Cliff	1111	111111111111111111111111111111111111111		1111111111111	
P-11 Ph. 11		1111		111111		
523	Rock		7,3	Rock (se	cattered)	
$\triangle_{a}$	Boulders		₽	Boulders	s (scattered)	
$\Box$	Positioned	Boulder		Scree		
<u>දව</u>	Non-Conife (surveyed)	erous Tree	\$	Coniferd (survey)	ous Tree ed)	
ζţά	Non-Conife (not surve	erous Trees /ed)	***	Conifero (not sur	ous Trees veyed)	
ఢ	Orchard Tree	Q a.	Scrub	Jr,	Bracken	
* ~	Coppice, Osier	sNo.	Reeds 🛥	<u>ıœ —π]e</u>	Marsh, Saltings	
actities,	Rough Grassland	annin,	Heath	1	Culvert	
<del>&gt;&gt;&gt;</del>	Direction of water flo	Δ we	Triangulatior Station	) भ	Antiquity (site of)	
E <u>TL</u> _	_ Electric	ity Transmis	ssion Line	$\boxtimes$	Electricity Pylon	
\ }\BM	291.6ûm E	ench Mark			gs with g Seed	
	Roofe	ed Building		8	azed Roof uilding	
		Civil narish	/community b	oundary		
				ouriuur y		
— District boundary						
• County boundary						
٥	5					
_0	,		mereing symb ear in oppose			
Bks	Barracks		Р	Pillar. Po	le or Post	
Bty	Battery		PO	Post Offi		
Cemy	Cemetery		PC	Public C	onvenience	
Chy	Chimney		Pp	Pump		
Cis	Cistern		Ppg Sta	Pumping	-	
Dismtd R	•	lled Railway	PW -	Place of		
El Gen S	ta Electric Station	ity Generating	Sewage P		ewage umping Station	
EIP		Pole, Pillar	SB, S Br		ox or Bridge	
	ta Electricity		SP, SL	_	ost or Light	
FB	Filter Bed		Spr	Spring	-	

Fn / D Fn Fountain / Drinking Ftn.

Gas Governer

**Guide Post** 

Manhole

Gas Valve Compound

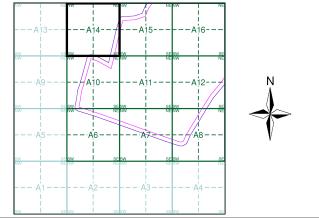
Mile Post or Mile Stone



#### **Historical Mapping & Photography included:**

Mapping Type	Scale	Date	Pg
Oxfordshire	1:2,500	1881	2
Oxfordshire	1:2,500	1899 - 1900	3
Oxfordshire	1:2,500	1922	4
Ordnance Survey Plan	1:2,500	1967	5
Additional SIMs	1:2,500	1985 - 1991	6
Additional SIMs	1:2,500	1992	7
Large-Scale National Grid Data	1:2,500	1994	8

### **Historical Map - Segment A14**



#### **Order Details**

Order Number: 31544761\_1\_1 UA001881 Customer Ref: National Grid Reference: 455870, 223500 Slice:

Tank or Track

Trough

Wind Pump

Wr Pt. Wr T Water Point, Water Tap

Works (building or area)

Tr

Wd Pp

Wks

Site Area (Ha): 395.55 Search Buffer (m):

#### **Site Details**

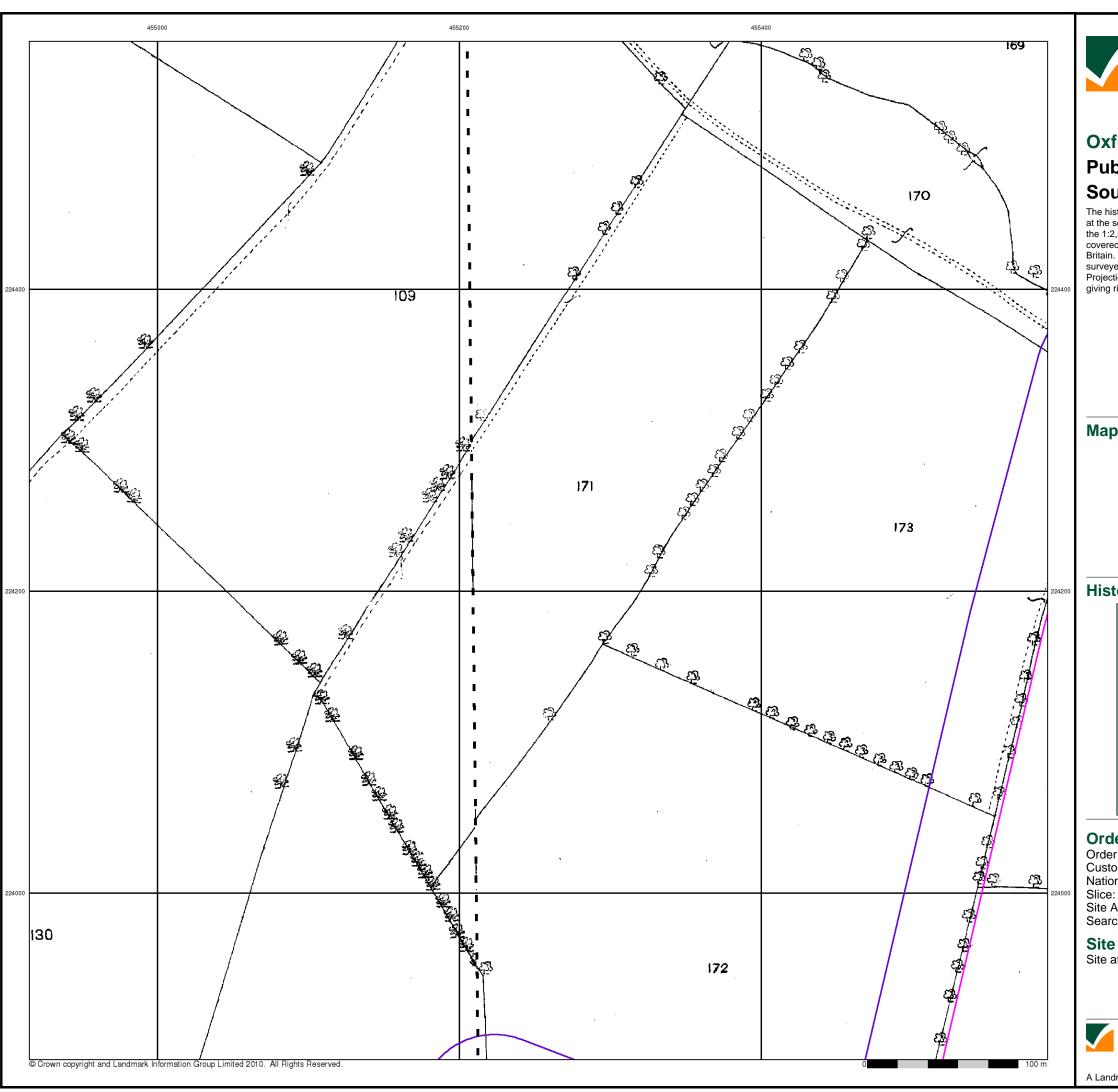
Site at, Bicester, Oxfordshire



0844 844 9952 Fax: 0844 844 9951

Page 1 of 8

A Landmark Information Group Service v40.0 14-Jun-2010

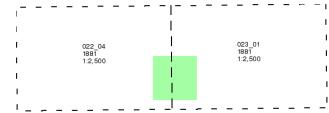




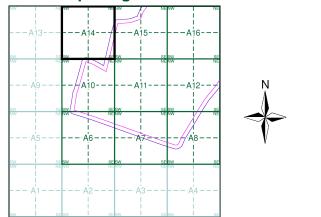
# **Published 1881** Source map scale - 1:2,500

The historical maps shown were reproduced from maps predominantly held at the scale adopted for England, Wales and Scotland in the 1840's. In 1854 the 1:2,500 scale was adopted for mapping urban areas and by 1896 it covered the whole of what were considered to be the cultivated parts of Great Britain. The published date given below is often some years later than the surveyed date. Before 1938, all OS maps were based on the Cassini Projection, with independent surveys of a single county or group of counties, giving rise to significant inaccuracies in outlying areas.

# Map Name(s) and Date(s)



## **Historical Map - Segment A14**



### **Order Details**

Order Number: 31544761\_1\_1 UA001881 Customer Ref: National Grid Reference: 455870, 223500

Site Area (Ha): Search Buffer (m): 395.55

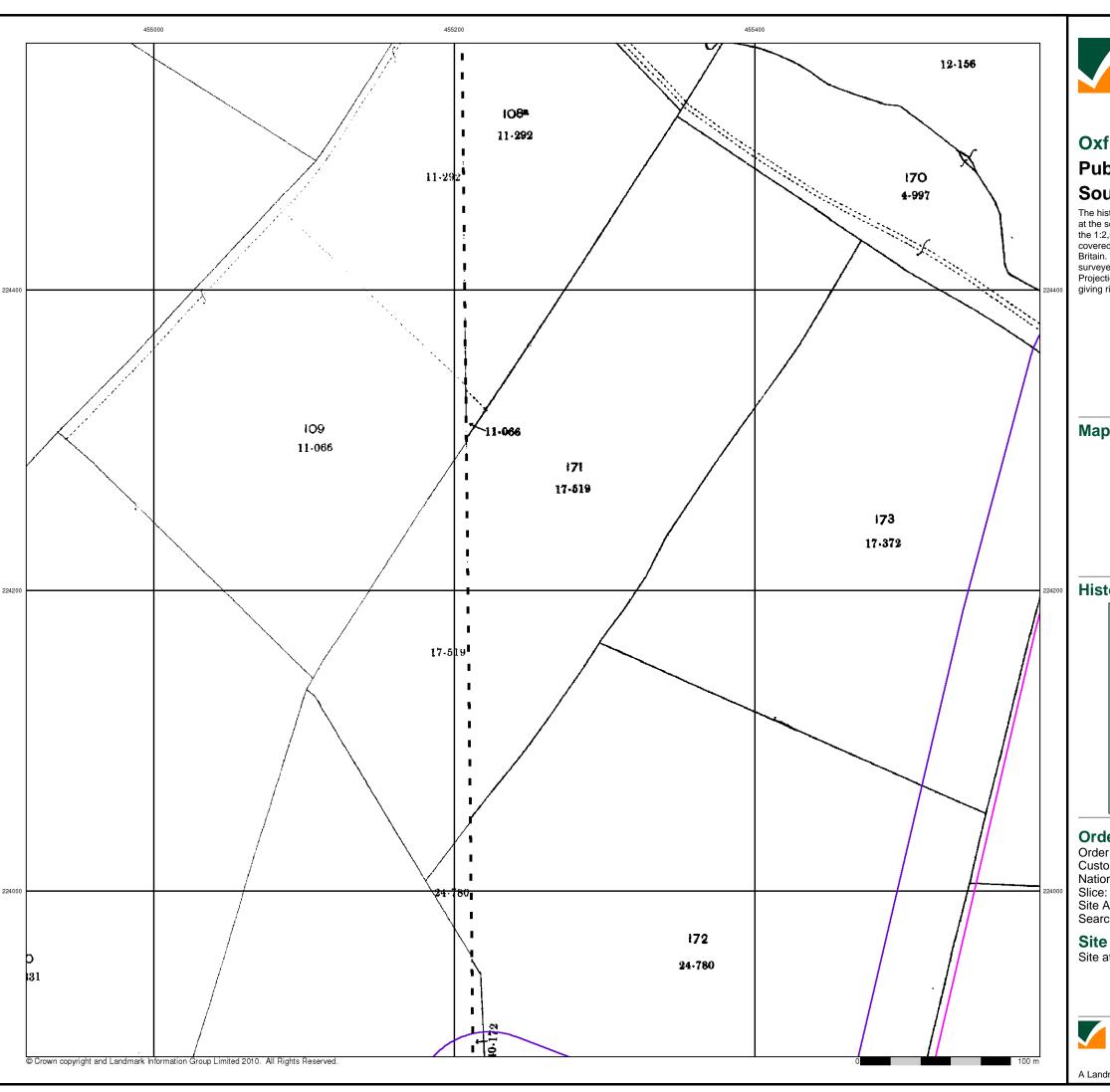
#### **Site Details**

Site at, Bicester, Oxfordshire



0844 844 9952 0844 844 9951

A Landmark Information Group Service v40.0 14-Jun-2010

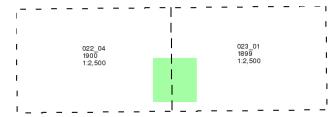




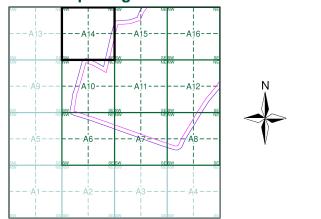
# Published 1899 - 1900 Source map scale - 1:2,500

The historical maps shown were reproduced from maps predominantly held at the scale adopted for England, Wales and Scotland in the 1840's. In 1854 the 1:2,500 scale was adopted for mapping urban areas and by 1896 it covered the whole of what were considered to be the cultivated parts of Great Britain. The published date given below is often some years later than the surveyed date. Before 1938, all OS maps were based on the Cassini Projection, with independent surveys of a single county or group of counties, giving rise to significant inaccuracies in outlying areas.

## Map Name(s) and Date(s)



## **Historical Map - Segment A14**



#### **Order Details**

Order Number: 31544761\_1\_1 Customer Ref: UA001881 National Grid Reference: 455870, 223500

Site Area (Ha): Search Buffer (m): 395.55

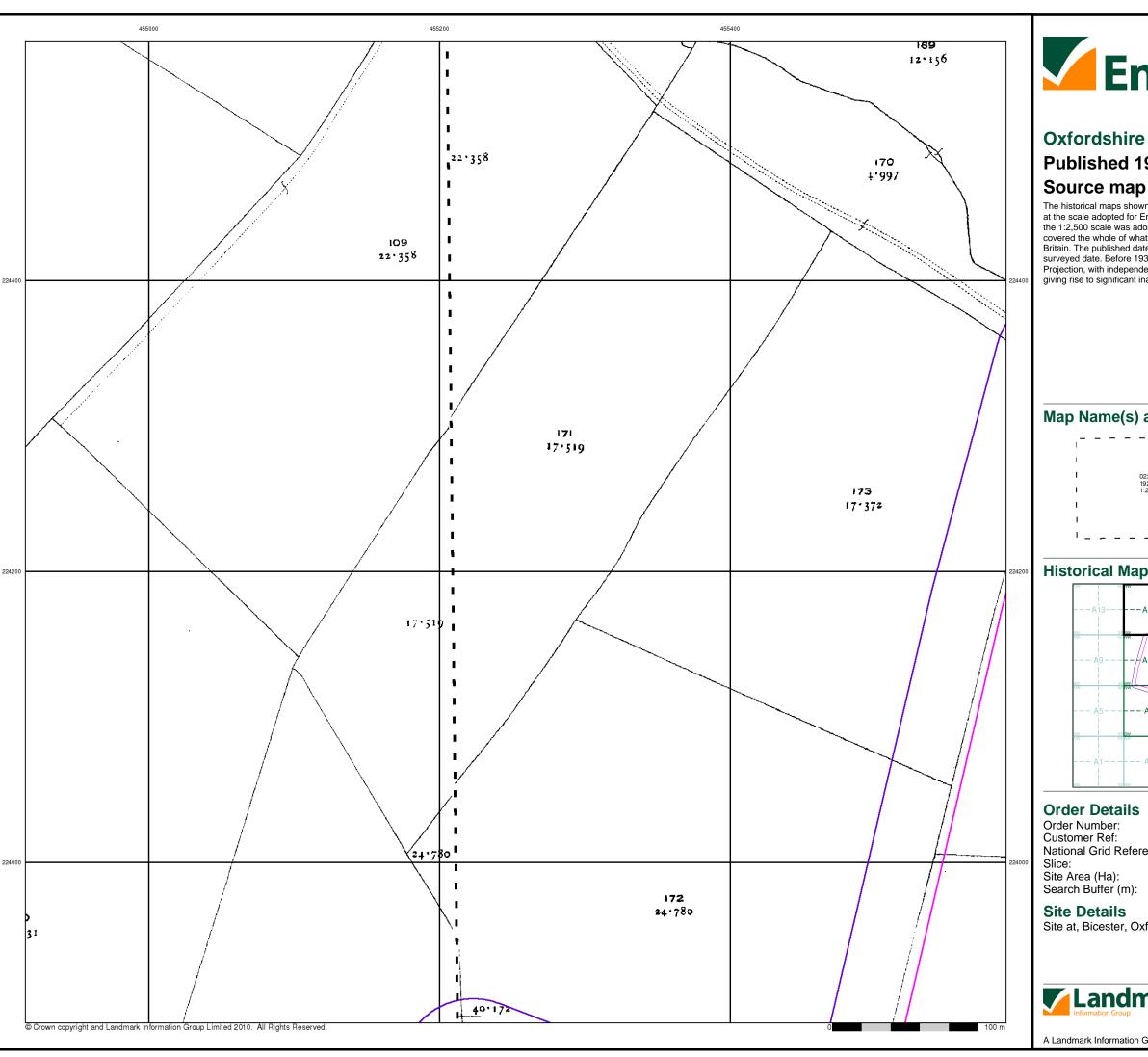
#### **Site Details**

Site at, Bicester, Oxfordshire



0844 844 9952 Tel: Fax: 0844 844 9951

A Landmark Information Group Service v40.0 14-Jun-2010 Page 3 of 8



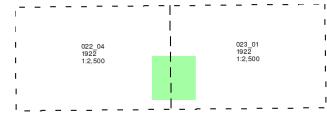


## **Published 1922**


## Source map scale - 1:2,500

The historical maps shown were reproduced from maps predominantly held at the scale adopted for England, Wales and Scotland in the 1840's. In 1854 the 1:2,500 scale was adopted for mapping urban areas and by 1896 it covered the whole of what were considered to be the cultivated parts of Great Britain. The published date given below is often some years later than the surveyed date. Before 1938, all OS maps were based on the Cassini Projection, with independent surveyes of a single county or group of counties, giving rise to significant inaccuracies in outlying areas.

### Map Name(s) and Date(s)



#### **Historical Map - Segment A14**



31544761\_1\_1 UA001881 National Grid Reference: 455870, 223500

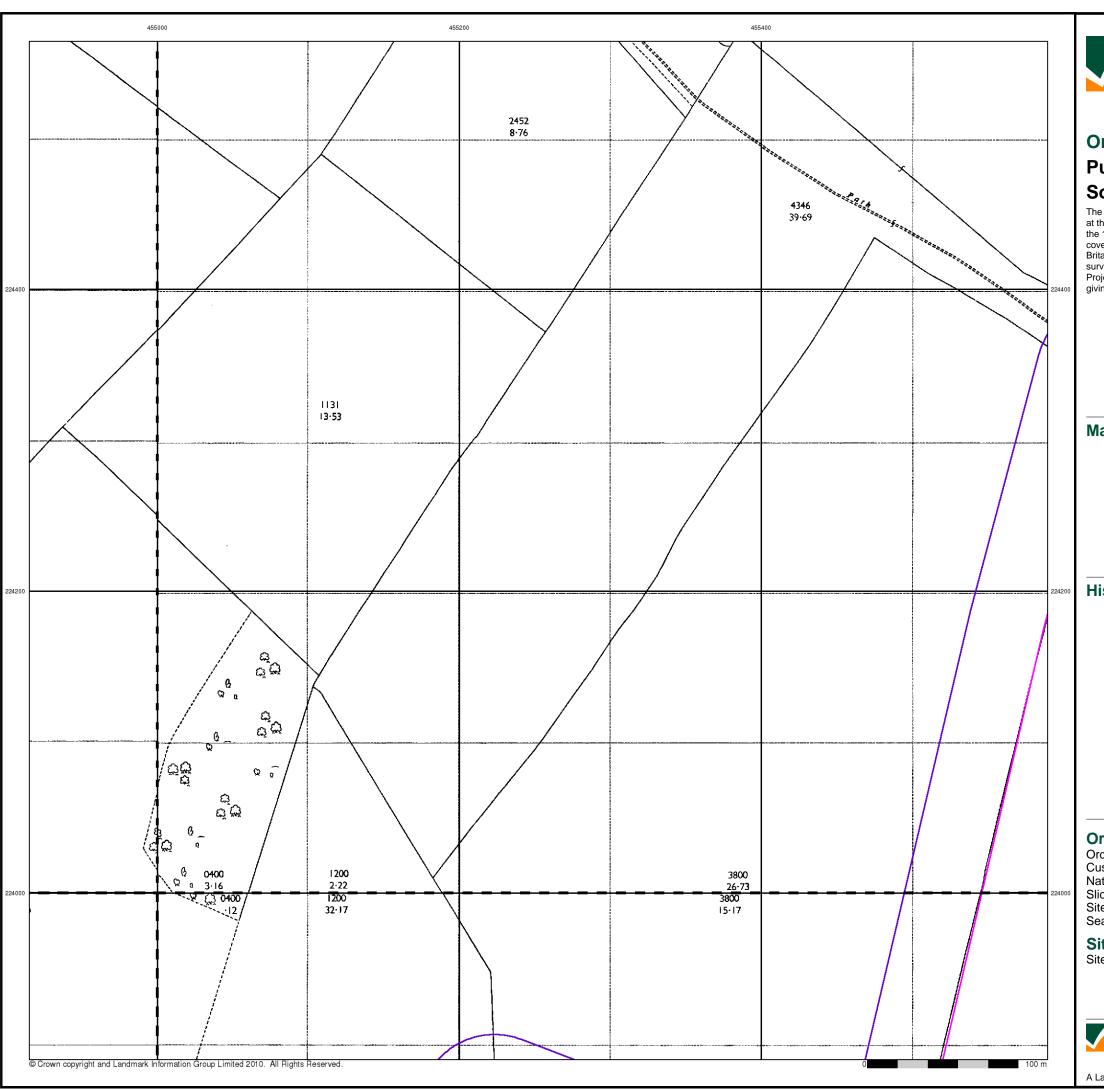
395.55

Site at, Bicester, Oxfordshire



Tel: Fax: 0844 844 9952 0844 844 9951

A Landmark Information Group Service v40.0 14-Jun-2010 Page 4 of 8






# Ordnance Survey Plan Published 1967

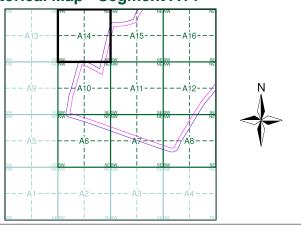
## Source map scale - 1:2,500

The historical maps shown were reproduced from maps predominantly held at the scale adopted for England, Wales and Scotland in the 1840's. In 1854 the 1:2,500 scale was adopted for mapping urban areas and by 1896 it covered the whole of what were considered to be the cultivated parts of Great Britain. The published date given below is often some years later than the surveyed date. Before 1938, all OS maps were based on the Cassini Projection, with independent surveys of a single county or group of counties, giving rise to significant inaccuracies in outlying areas.

#### Map Name(s) and Date(s)



#### **Historical Map - Segment A14**



#### **Order Details**

Order Number: 31544761\_1\_1
Customer Ref: UA001881
National Grid Reference: 455870, 223500
Slice: A
Site Area (Ha): 395.55

Site Area (Ha): Search Buffer (m):

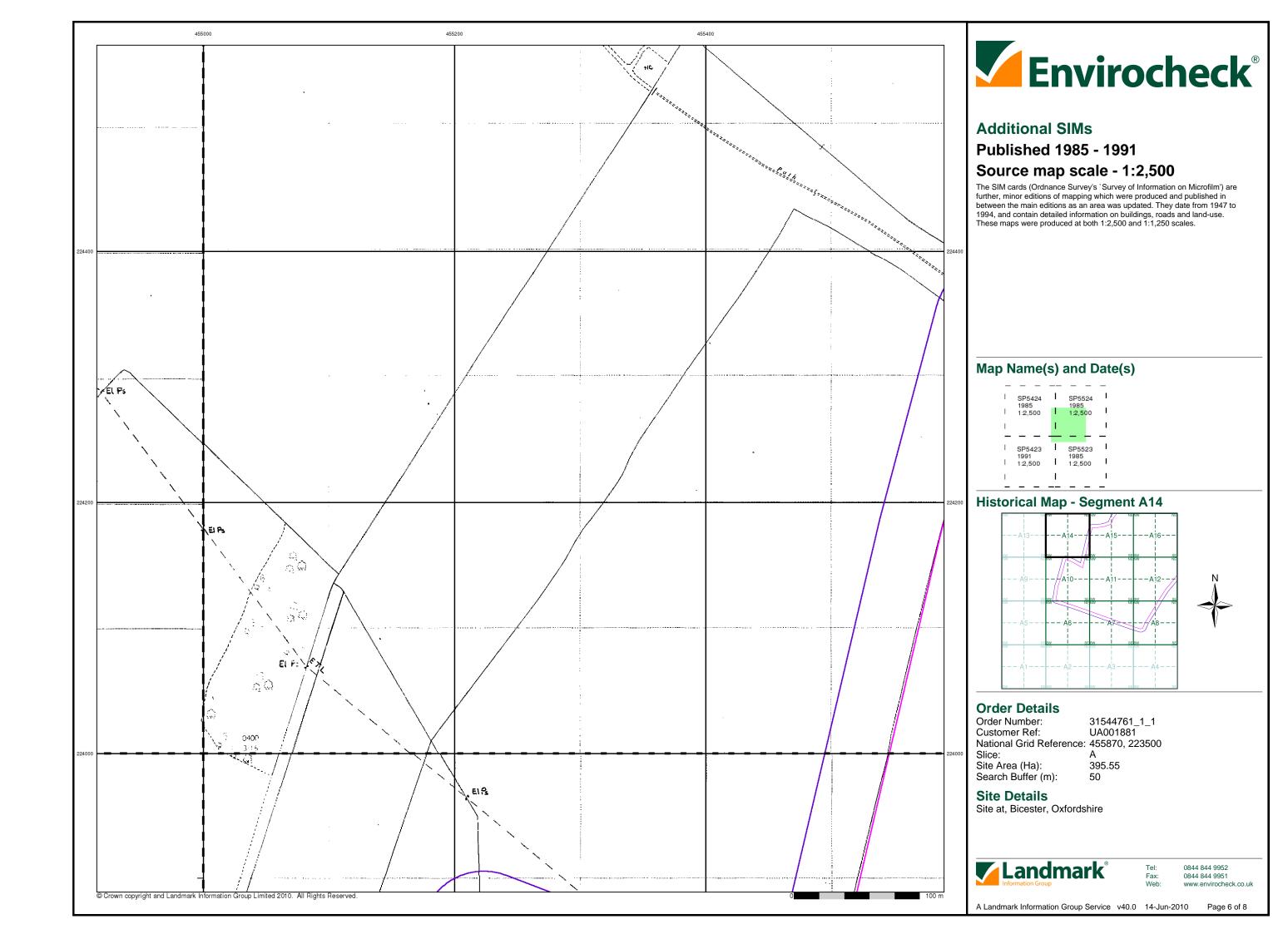
Site Details

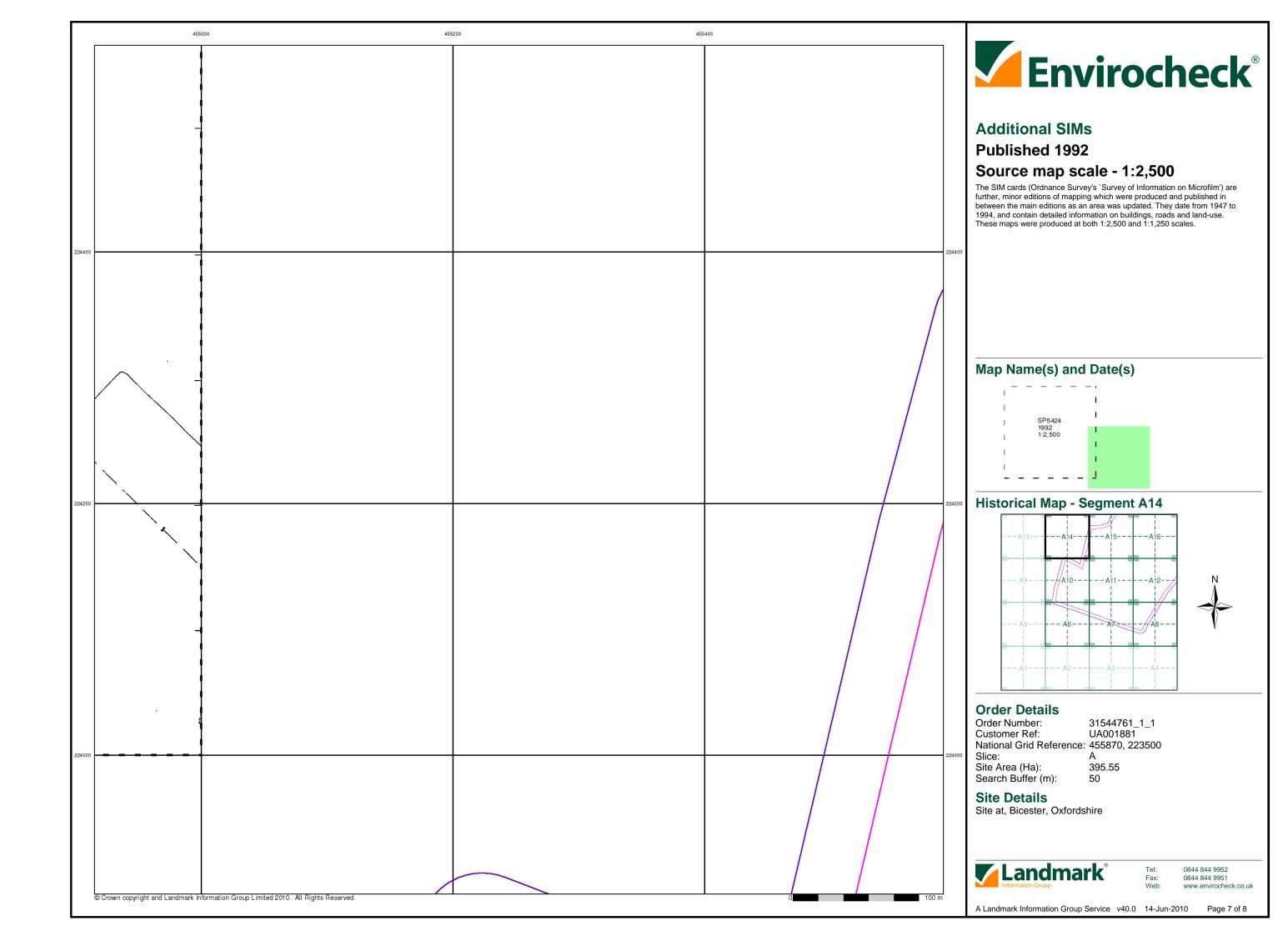
Site at, Bicester, Oxfordshire

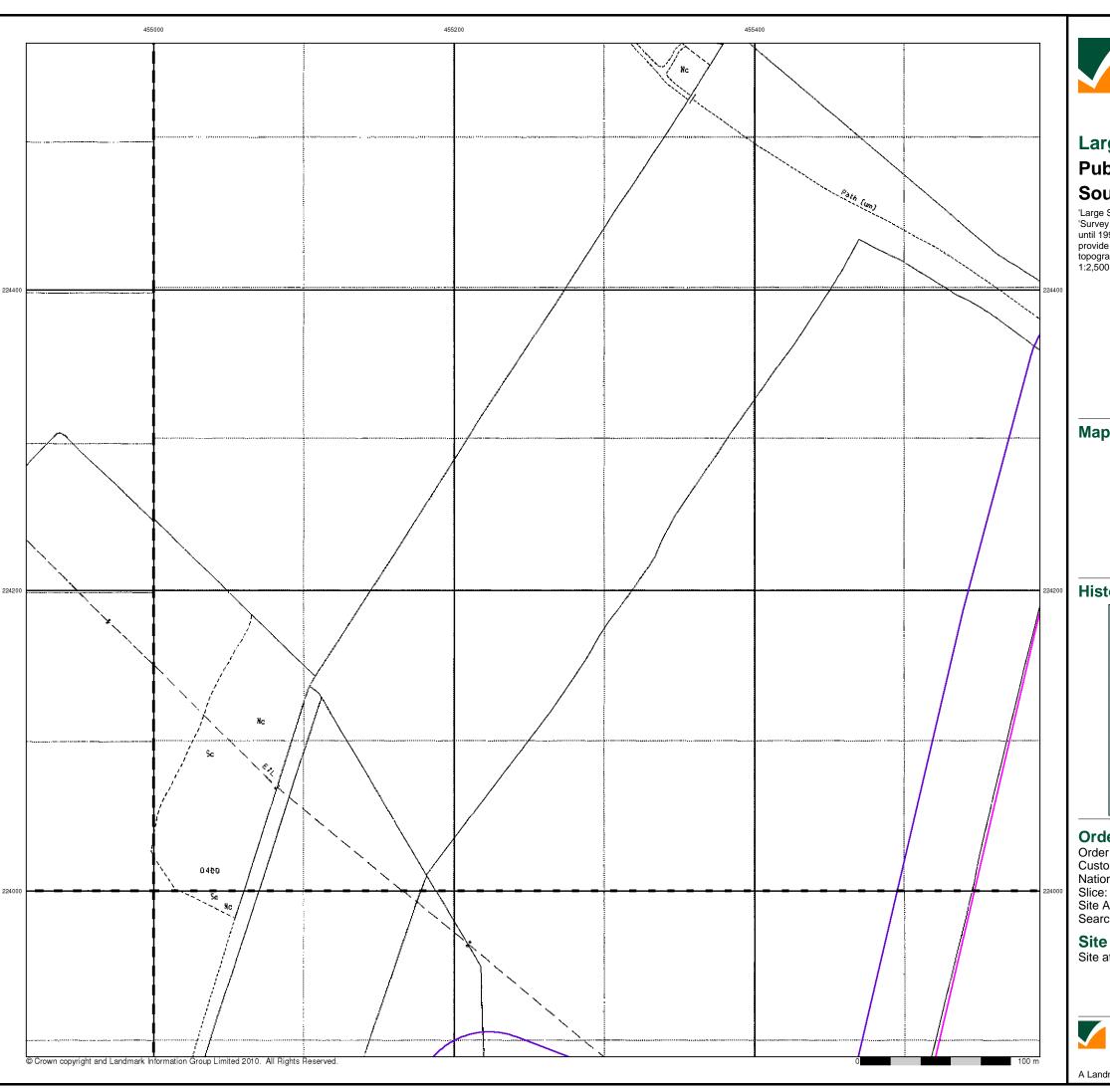


Tel: 0844 844 9952 Fax: 0844 844 9951 Web: www.envirochect

A Landmark Information Group Service v40.0 14-Jun-2010









## **Large-Scale National Grid Data**

## Published 1994

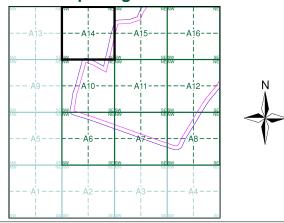
## Source map scale - 1:2,500

'Large Scale National Grid Data' superseded SIM cards (Ordnance Survey's 'Survey of Information on Microfilm') in 1992, and continued to be produced until 1999. These maps were the fore-runners of digital mapping and so provide detailed information on houses and roads, but tend to show less topographic features such as vegetation. These maps were produced at both 1:2,500 and 1:1,250 scales.

#### Map Name(s) and Date(s)

1 1	SP5424 1994 1:2,500	  -  -	SP5524 1994 1:2,500	
-     	SP5423 1994 1:2,500	     	SP5523 1994 1:2,500	

#### **Historical Map - Segment A14**





Order Number: 31544761\_1\_1 Customer Ref: UA001881 National Grid Reference: 455870, 223500

Site Area (Ha): Search Buffer (m):

395.55

#### **Site Details**

Site at, Bicester, Oxfordshire

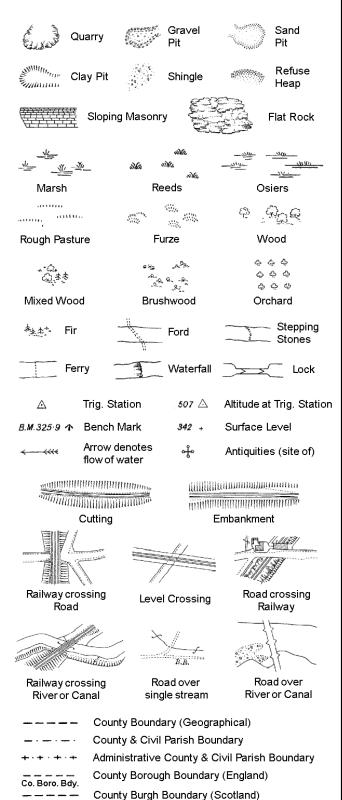


0844 844 9952 0844 844 9951

A Landmark Information Group Service v40.0 14-Jun-2010

## **Historical Mapping Legends**

#### **Ordnance Survey County Series and** Ordnance Survey Plan 1:2,500



Police Call Box

Telephone Call Box

Signal Post

Pump

Sluice

Spring

Trough Well

S.P

Sl.

Tr:

Co. Burgh Bdy.

Bridle Road

Foot Bridge

Mile Stone

M.P.M.R. Mooring Post or Ring


Electricity Pylor

B.R.

E.P

F.B.

#### Ordnance Survey Plan, Additional SIMs and **Supply of Unpublished Survey Information** 1:2,500 and 1:1,250



Electi	ricity Iransmission Line
	County Boundary (Geographical)
. — . — .	County & Ci∨il Parish Boundary
	Civil Parish Boundary
· <del></del>	Admin. County or County Bor. Boundary
L B Bdy	London Borough Boundary
N. S.	Symbol marking point where boundary mereing changes

ВН	Beer House	Р	Pillar, Pole or Post
BP, BS	Boundary Post or Stone	PO	Post Office
Cn, C	Capstan, Crane	PC	Public Convenience
Chy	Chimney	PH	Public House
D Fn	Drinking Fountain	Pp	Pump
EIP	Electricity Pillar or Post	SB, S Br	Signal Box or Bridge
FAP	Fire Alarm Pillar	SP, SL	Signal Post or Light
FB	Foot Bridge	Spr	Spring
GP	Guide Post	Tk	Tank or Track
Н	Hydrant or Hydraulic	TCB	Telephone Call Box
LC	Level Crossing	TCP	Telephone Call Post
MH	Manhole	Tr	Trough
MP	Mile Post or Mooring Post	WrPt,WrT	Water Point, Water Tap
MS	Mile Stone	W	Well
NTL	Normal Tidal Limit	Wd Pp	Wind Pump

GVC

Gas Governer

Mile Post or Mile Stone

**Guide Post** 

Manhole

Wd Pp

Wind Pump

Wr Pt. Wr T Water Point, Water Tap

Works (building or area)

#### Large-Scale National Grid Data 1:2,500 and 1:1,250

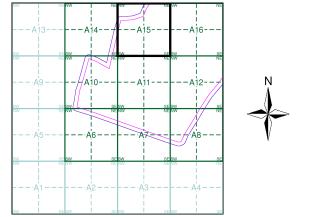
***************			Slopes <sub>Top</sub>			
	 Clitt DEAM		Top	<b>!!!!!!</b> !!!!!!!		
523	Rock		52	Rock (so	cattered)	
$\triangle_{\underline{a}}$	Boulders		<u> </u>	Boulders	s (scattered)	
$\triangle$	Positioned I	Boulder		Scree		
දුමු	Non-Conife (surveyed)	rous Tree	*	Conifero		
ඊ්ජ	Non-Conife (not survey		大大	Coniferd (not sur	ous Trees /eyed)	
දා	Orchard Tree	Q 0.	Scrub	'n,	Bracken	
* ~	Coppice, Osier	áHte	Reeds =	<u>ரிடி — சிடு</u>	Marsh, Saltings	
wille,	Rough Grassland	111111 <sub>11</sub> ,	Heath	1	Culvert	
<b>››→</b>	Direction of water flow	w A	Triangulatio Station	n 🕂	Antiquity (site of)	
E <u>T</u> L	_ Electricit	y Transmis	ssion Line	$\boxtimes$	Electricity Pylon	
/ <del>/</del> / ВМ	231.60m Be	ench Mark	P	Building Building	gs with g Seed	
	Roofed	d Building		98	azed Roof iilding	
	(	Civil narish	/community I	ooundary		
		District boo	-	,		
_ •	(	County boo	ındary			
4		Boundary p	ost/stone			
×	•	-	mereing symb ear in oppos	,		
Bks	Barracks		Р	Pillar, Po	le or Post	
Bty	Battery		PO	Post Offi	ce	
Cemy	Cemetery		PC	Public C	onvenience	
Chy	Chimney		Pp	Pump	01-11-	
Cis Dismtd F	Cistern	ed Railway	Ppg Sta PW	Pumping Place of		
El Gen S	-	ed Railway y Generating	Sewage I	Ppg Sta Se	wage Imping Station	
EIP	Electricity P	ole, Pillar	SB, S Br		ox or Bridge	
	ta Electricity S		SP, SL	_	ost or Light	
FB	Filter Bed		Spr	Spring	-	
Fn / D Fr	n Fountain / D	rinking Ftn.	Tk	Tank or T	rack	
Gas Gov	Gas Valve C	ompound	Tr	Trough		



#### **Historical Mapping & Photography included:**

Mapping Type	Scale	Date	Pg
Oxfordshire	1:2,500	1881	2
Oxfordshire	1:2,500	1899	3
Oxfordshire	1:2,500	1922	4
Ordnance Survey Plan	1:2,500	1967 - 1968	5
Ordnance Survey Plan	1:2,500	1971	6
Additional SIMs	1:2,500	1980 - 1985	7
Additional SIMs	1:2,500	1985	8
Additional SIMs	1:2,500	1988	9
Additional SIMs	1:2,500	1990	10
Large-Scale National Grid Data	1:2,500	1994	11
Large-Scale National Grid Data	1:2,500	1995	12
Large-Scale National Grid Data	1:2,500	1996	13

#### **Historical Map - Segment A15**



#### **Order Details**

Order Number: 31544761\_1\_1 UA001881 Customer Ref: National Grid Reference: 455870, 223500 Slice:

Site Area (Ha): 395.55 Search Buffer (m):

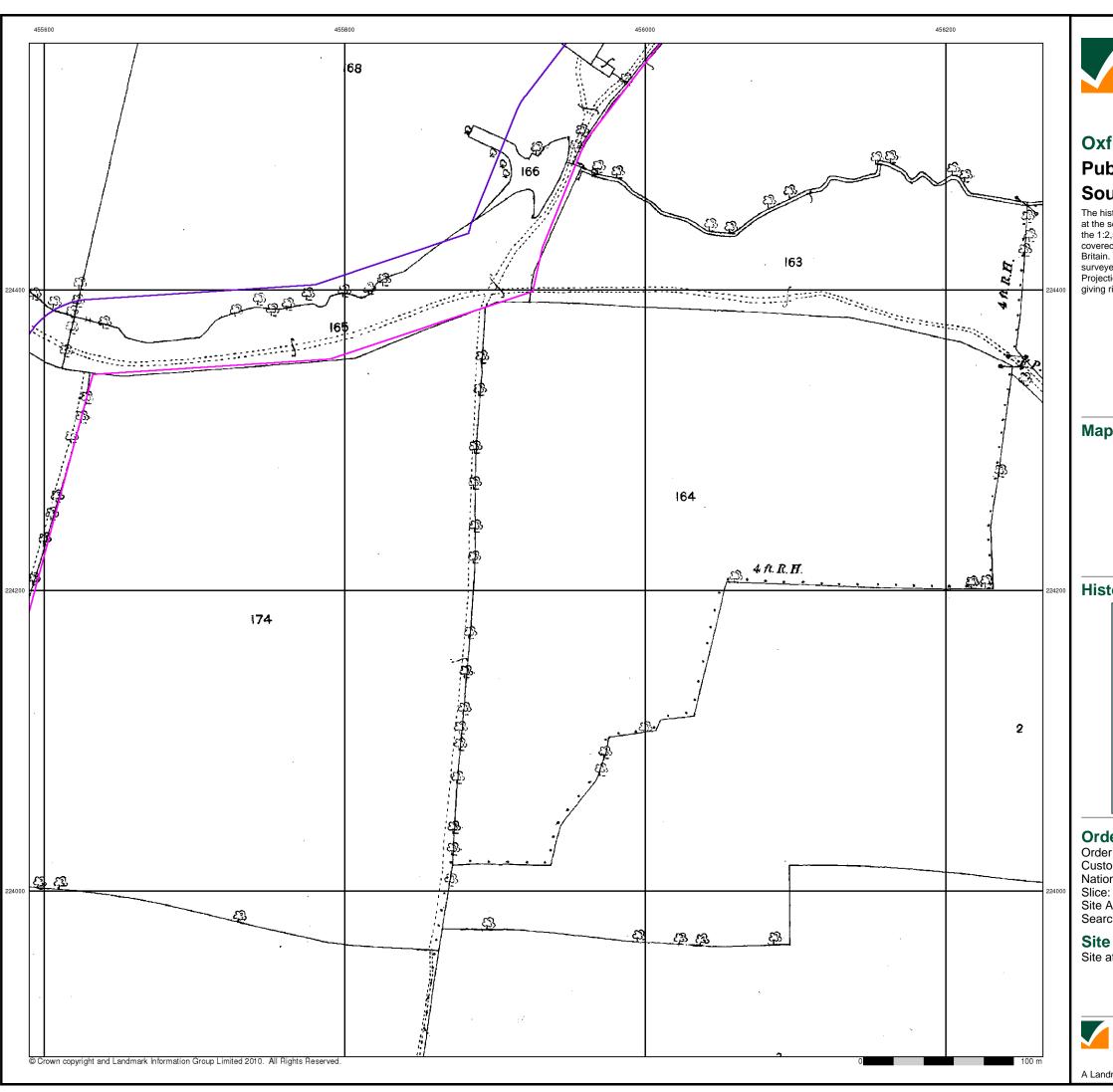
#### **Site Details**

Site at, Bicester, Oxfordshire



0844 844 9952 Fax: 0844 844 9951

A Landmark Information Group Service v40.0 14-Jun-2010 Page 1 of 13

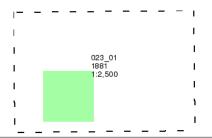




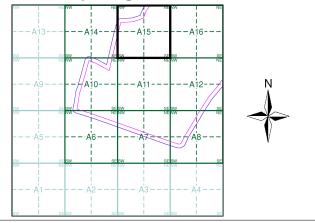
## **Published 1881** Source map scale - 1:2,500

The historical maps shown were reproduced from maps predominantly held at the scale adopted for England, Wales and Scotland in the 1840's. In 1854 the 1:2,500 scale was adopted for mapping urban areas and by 1896 it covered the whole of what were considered to be the cultivated parts of Great Britain. The published date given below is often some years later than the surveyed date. Before 1938, all OS maps were based on the Cassini Projection, with independent surveys of a single county or group of counties, giving rise to significant inaccuracies in outlying areas.

#### Map Name(s) and Date(s)



#### **Historical Map - Segment A15**



#### **Order Details**

31544761\_1\_1 UA001881 Order Number: Customer Ref: National Grid Reference: 455870, 223500

Site Area (Ha): Search Buffer (m): 395.55

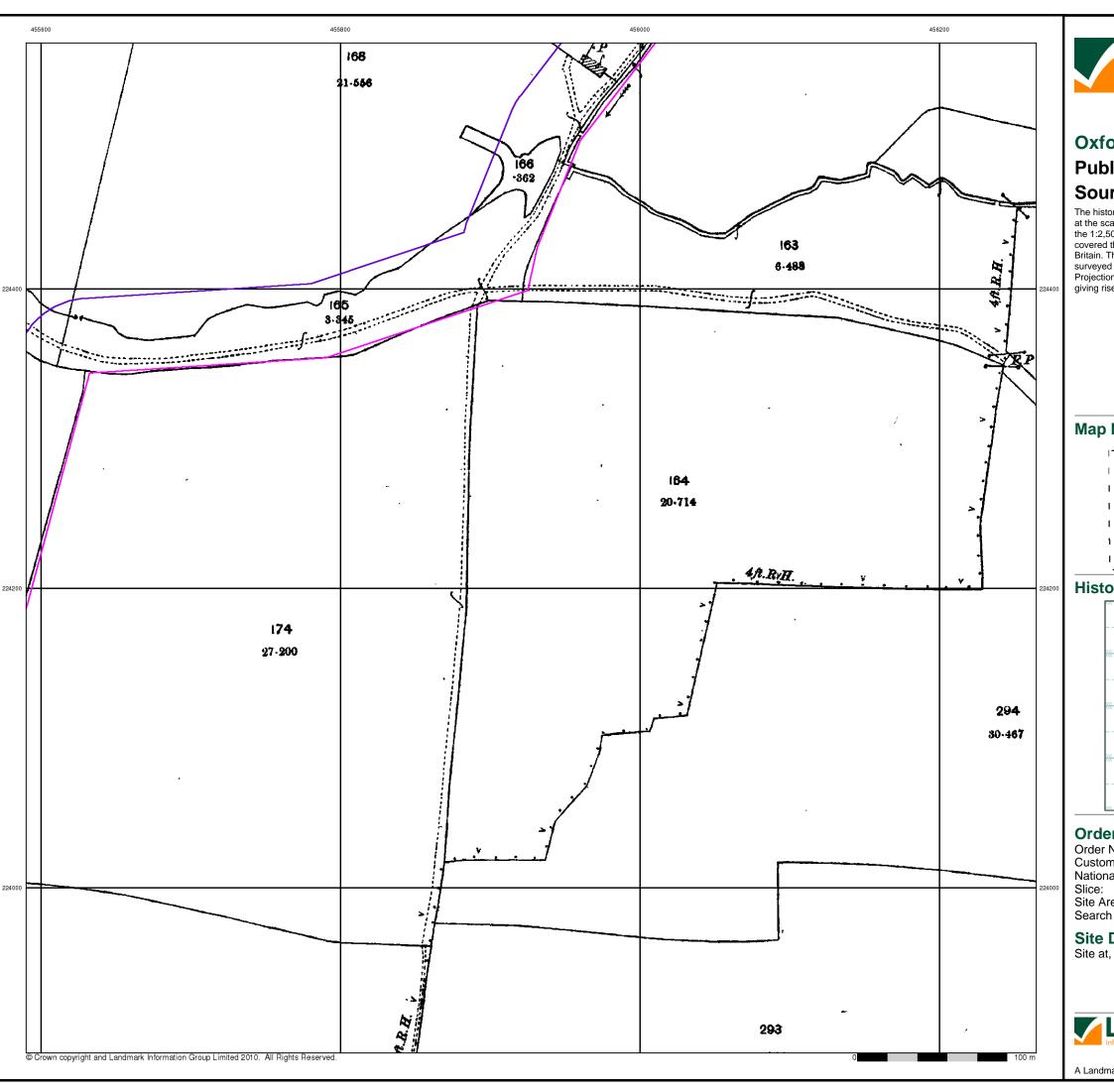
#### **Site Details**

Site at, Bicester, Oxfordshire



0844 844 9952 Tel: Fax: 0844 844 9951

A Landmark Information Group Service v40.0 14-Jun-2010 Page 2 of 13



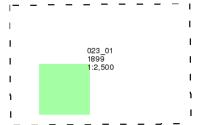


## Published 1899

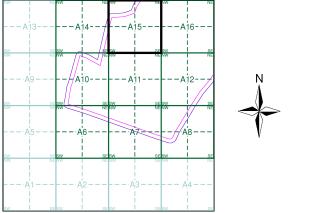
## Source map scale - 1:2,500

The historical maps shown were reproduced from maps predominantly held at the scale adopted for England, Wales and Scotland in the 1840's. In 1854 the 1:2,500 scale was adopted for mapping urban areas and by 1896 it covered the whole of what were considered to be the cultivated parts of Great Britain. The published date given below is often some years later than the surveyed date. Before 1938, all OS maps were based on the Cassini Projection, with independent surveys of a single county or group of counties, giving rise to significant inaccuracies in outlying areas.

#### Map Name(s) and Date(s)



#### **Historical Map - Segment A15**



#### **Order Details**

Order Number: 31544761\_1\_1 Customer Ref: UA001881 National Grid Reference: 455870, 223500

Site Area (Ha):

395.55 Search Buffer (m):

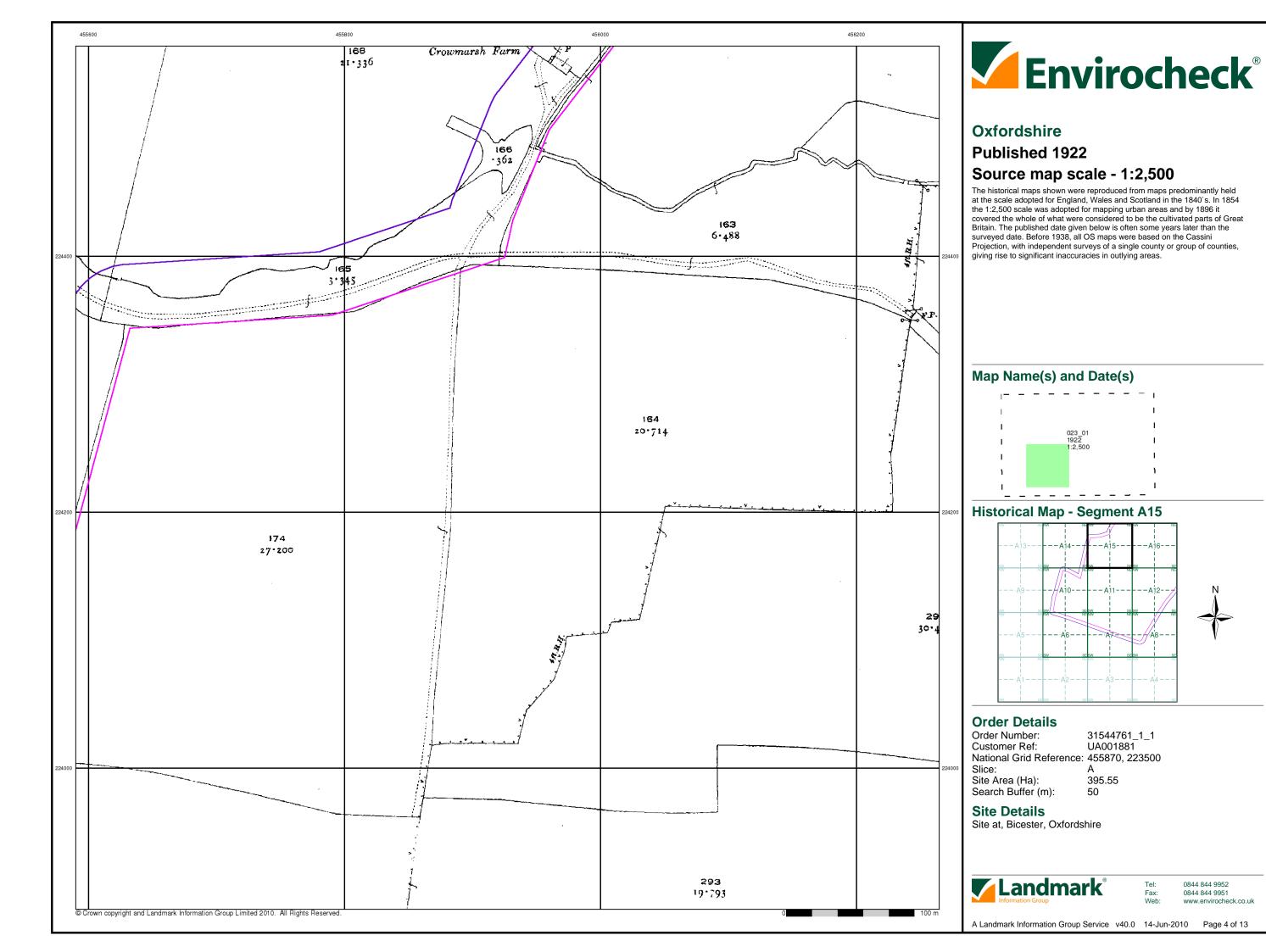
#### **Site Details**

Site at, Bicester, Oxfordshire



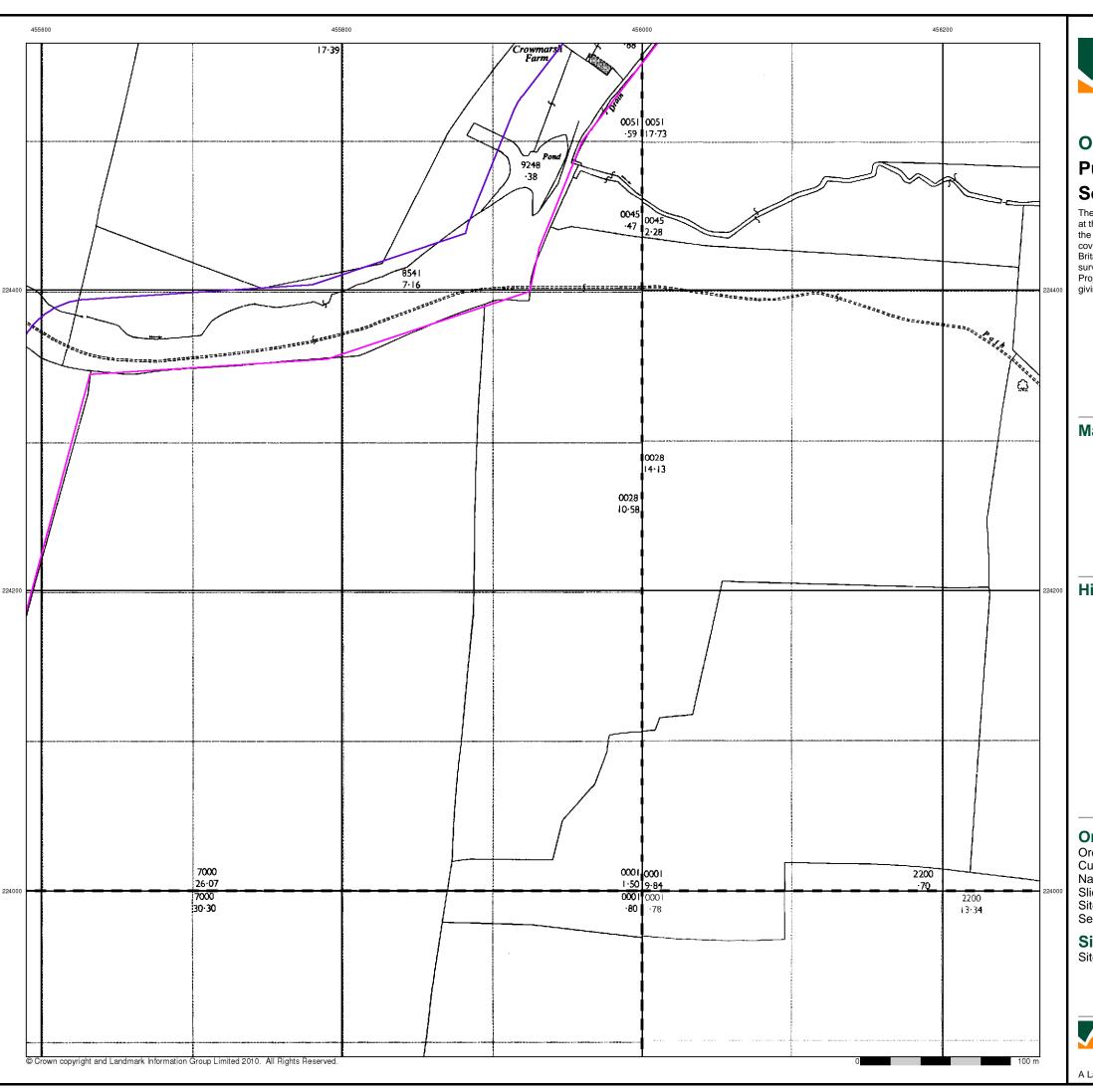
Tel: Fax: 0844 844 9952 0844 844 9951

A Landmark Information Group Service v40.0 14-Jun-2010 Page 3 of 13



0844 844 9952

0844 844 9951



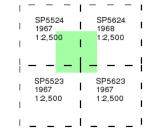


## **Ordnance Survey Plan Published 1967 - 1968**

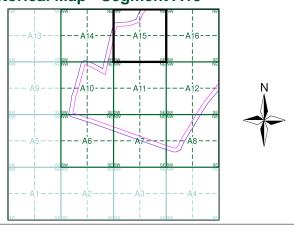
## Source map scale - 1:2,500

The historical maps shown were reproduced from maps predominantly held at the scale adopted for England, Wales and Scotland in the 1840's. In 1854 the 1:2,500 scale was adopted for mapping urban areas and by 1896 it covered the whole of what were considered to be the cultivated parts of Great Britain. The published date given below is often some years later than the surveyed date. Before 1938, all OS maps were based on the Cassini Projection, with independent surveys of a single county or group of counties, giving rise to significant inaccuracies in outlying areas.

#### Map Name(s) and Date(s)



#### **Historical Map - Segment A15**



#### **Order Details**

Order Number: 31544761\_1\_1 Customer Ref: UA001881 National Grid Reference: 455870, 223500 Slice:

Site Area (Ha):

395.55 Search Buffer (m):

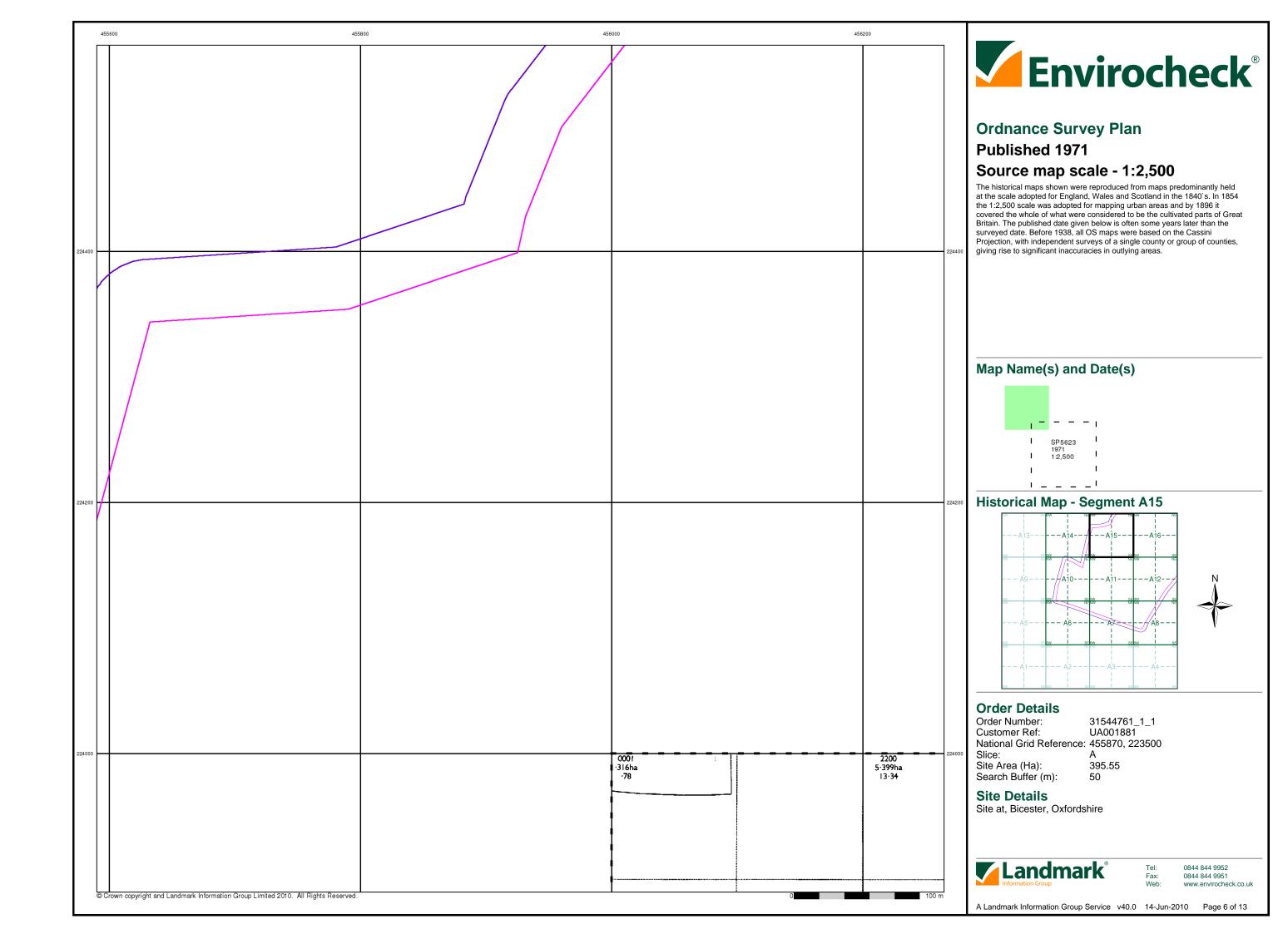
#### **Site Details**

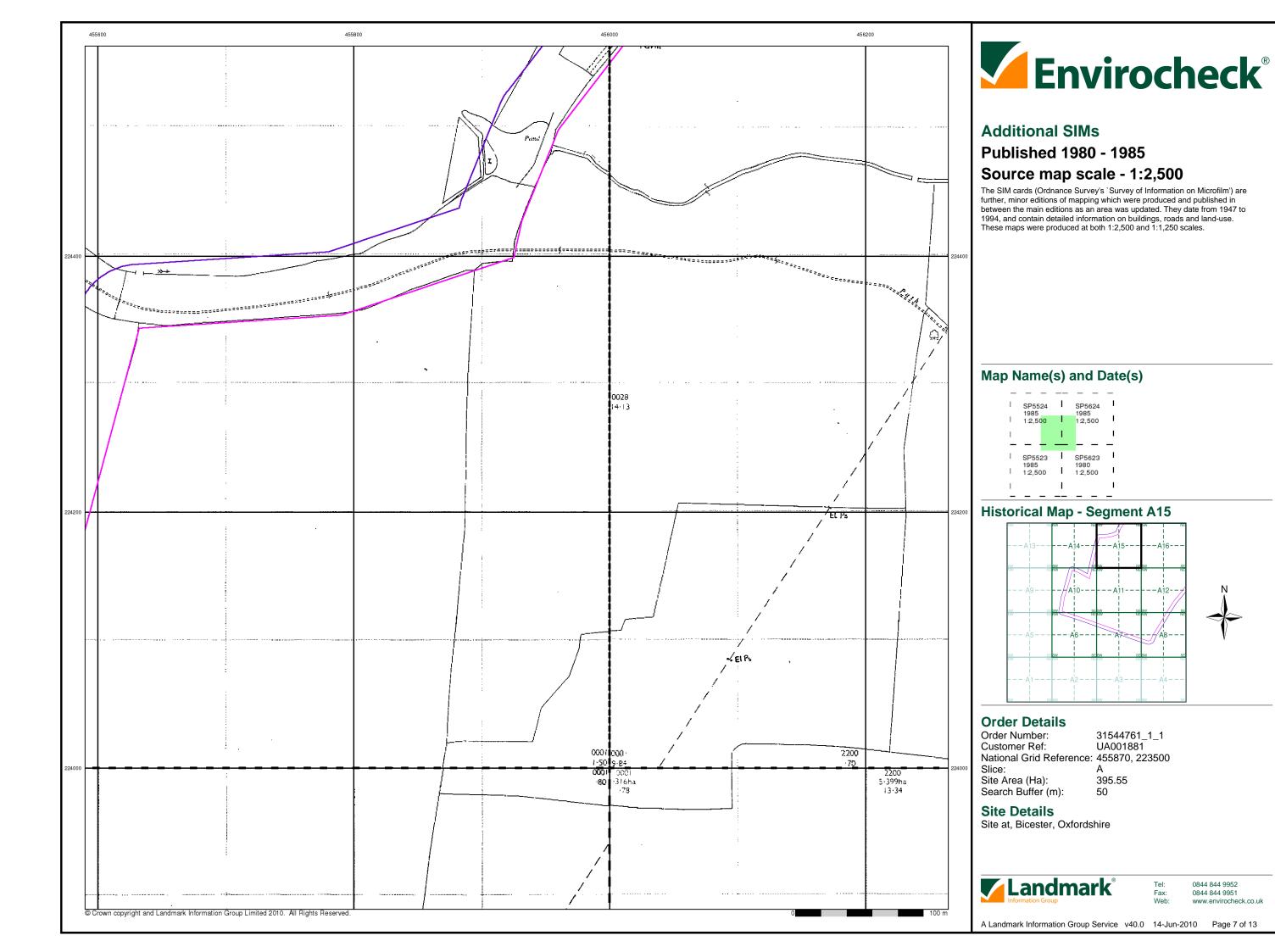
Site at, Bicester, Oxfordshire

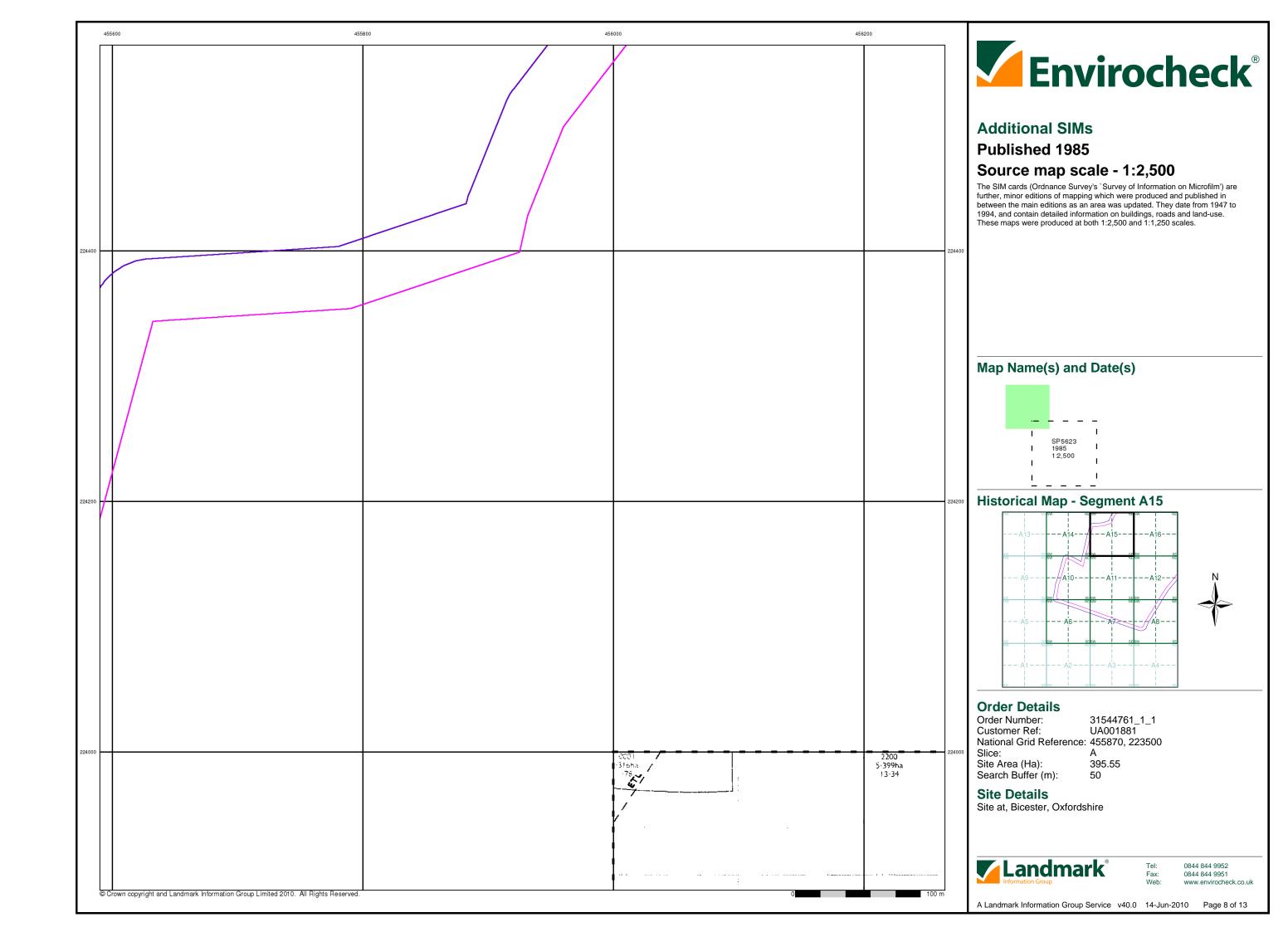


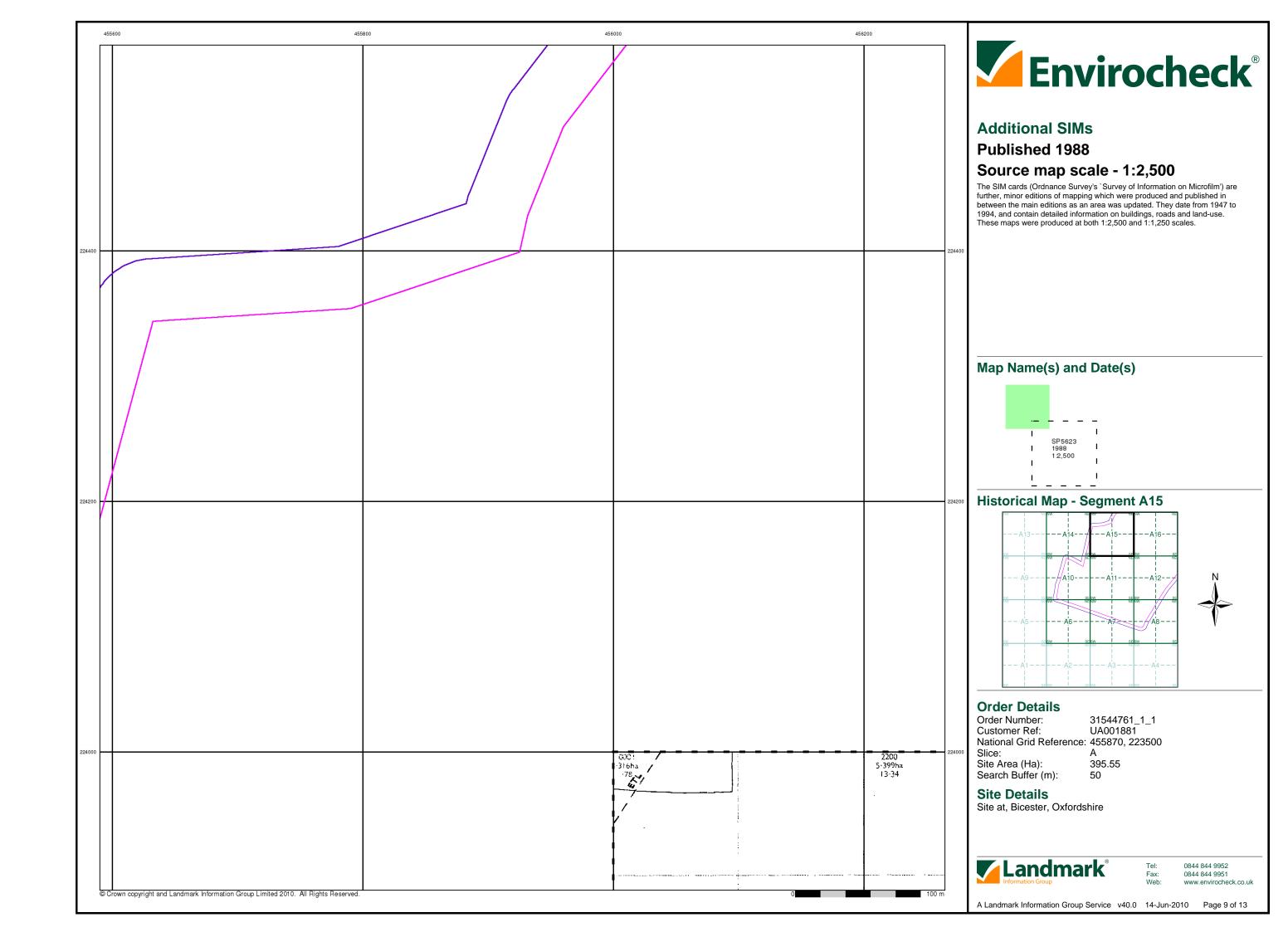
0844 844 9952 Tel: Fax: 0844 844 9951

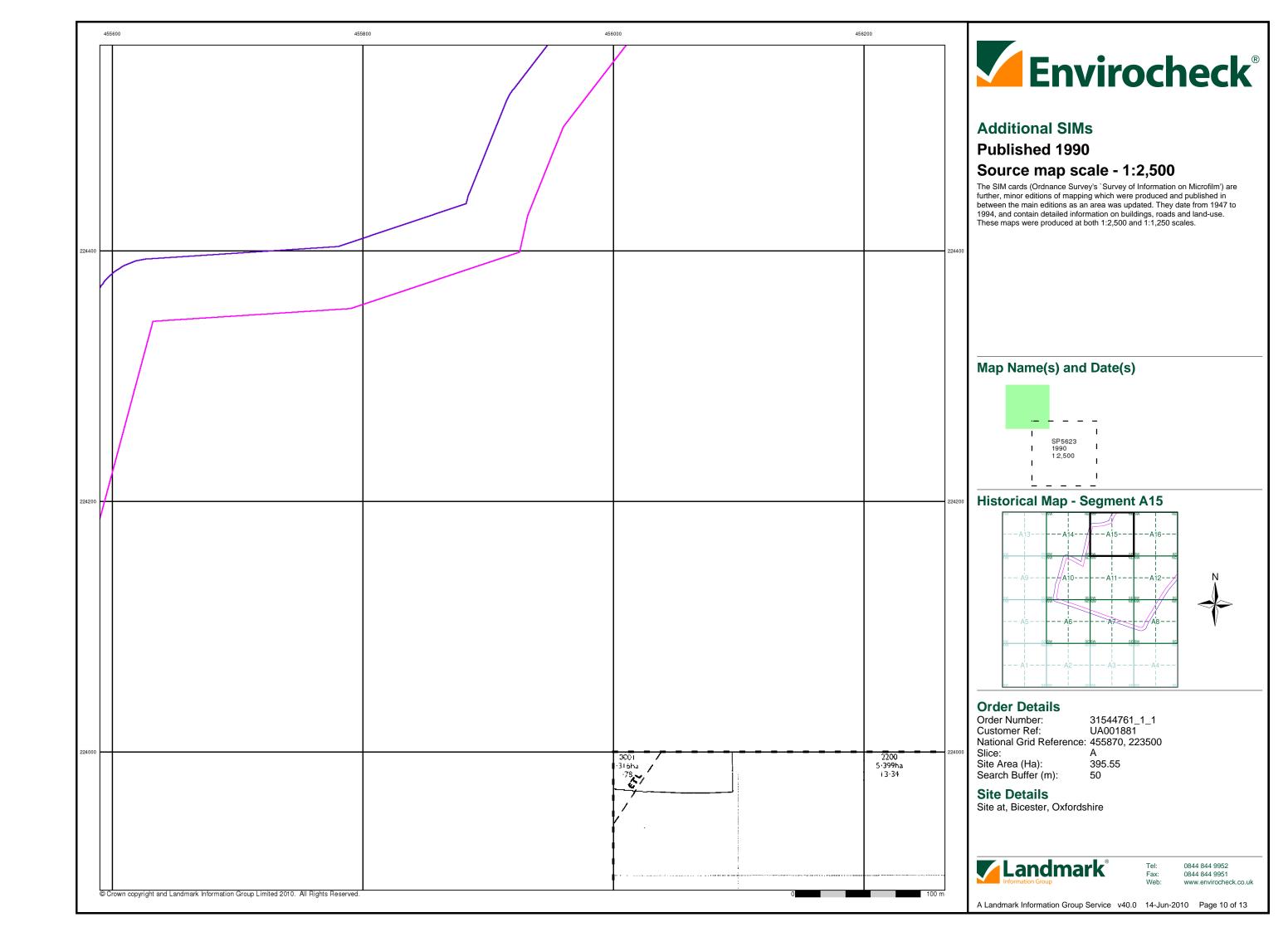
A Landmark Information Group Service v40.0 14-Jun-2010 Page 5 of 13

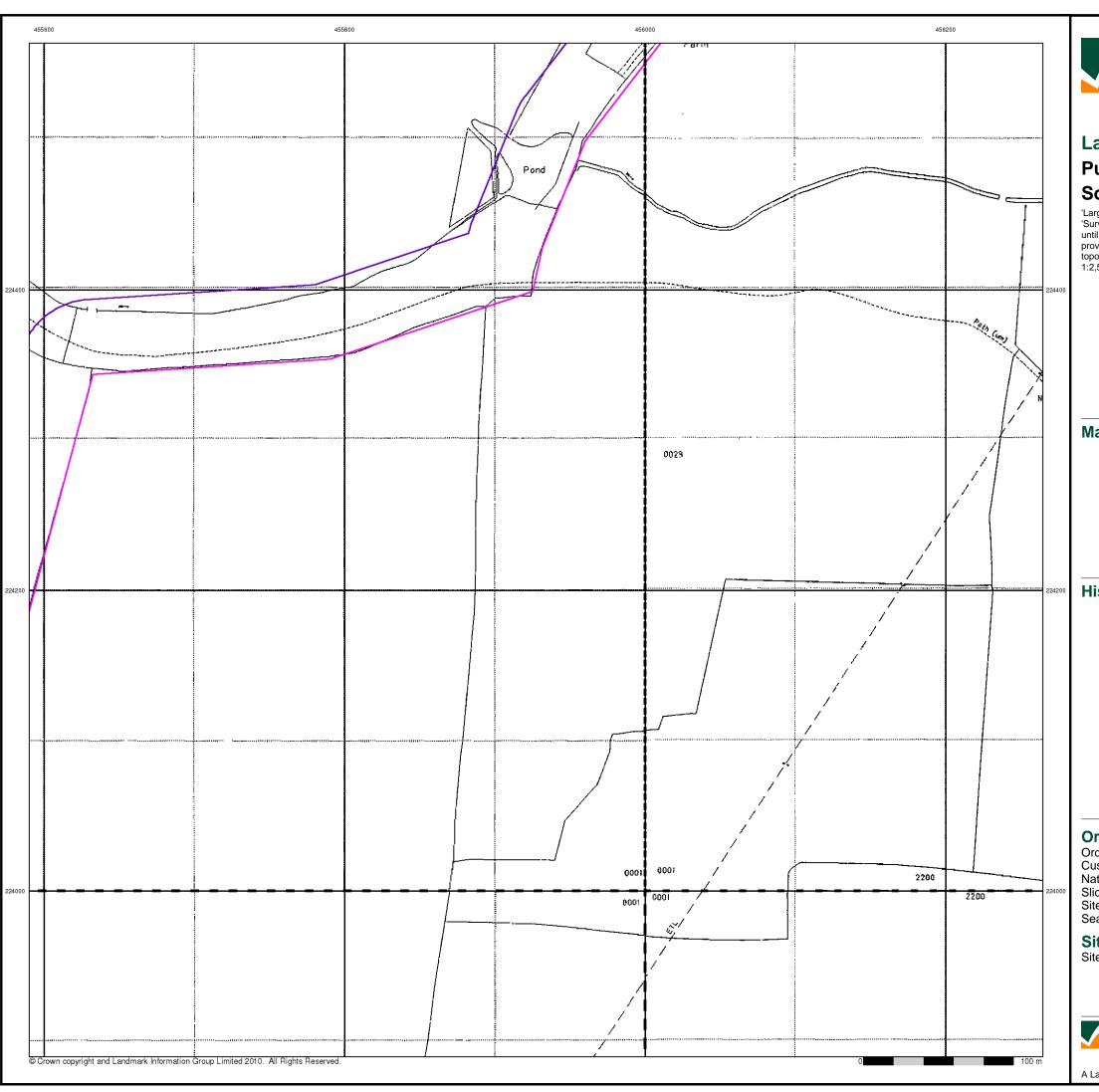














## **Large-Scale National Grid Data**

## **Published 1994**

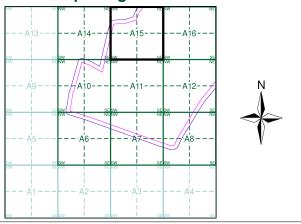
## Source map scale - 1:2,500

'Large Scale National Grid Data' superseded SIM cards (Ordnance Survey's 'Survey of Information on Microfilm') in 1992, and continued to be produced until 1999. These maps were the fore-runners of digital mapping and so provide detailed information on houses and roads, but tend to show less topographic features such as vegetation. These maps were produced at both 1:2,500 and 1:1,250 scales.

#### Map Name(s) and Date(s)

	SP5524 1994 1:2,500	1 1 1	SP5624 1994 1:2,500	
 	SP5523 1994 1:2,500	     	SP5623 1994 1:2,500	

#### **Historical Map - Segment A15**



#### **Order Details**

Order Number: 31544761\_1\_1 Customer Ref: UA001881 National Grid Reference: 455870, 223500 Slice:

Site Area (Ha): Search Buffer (m):

395.55

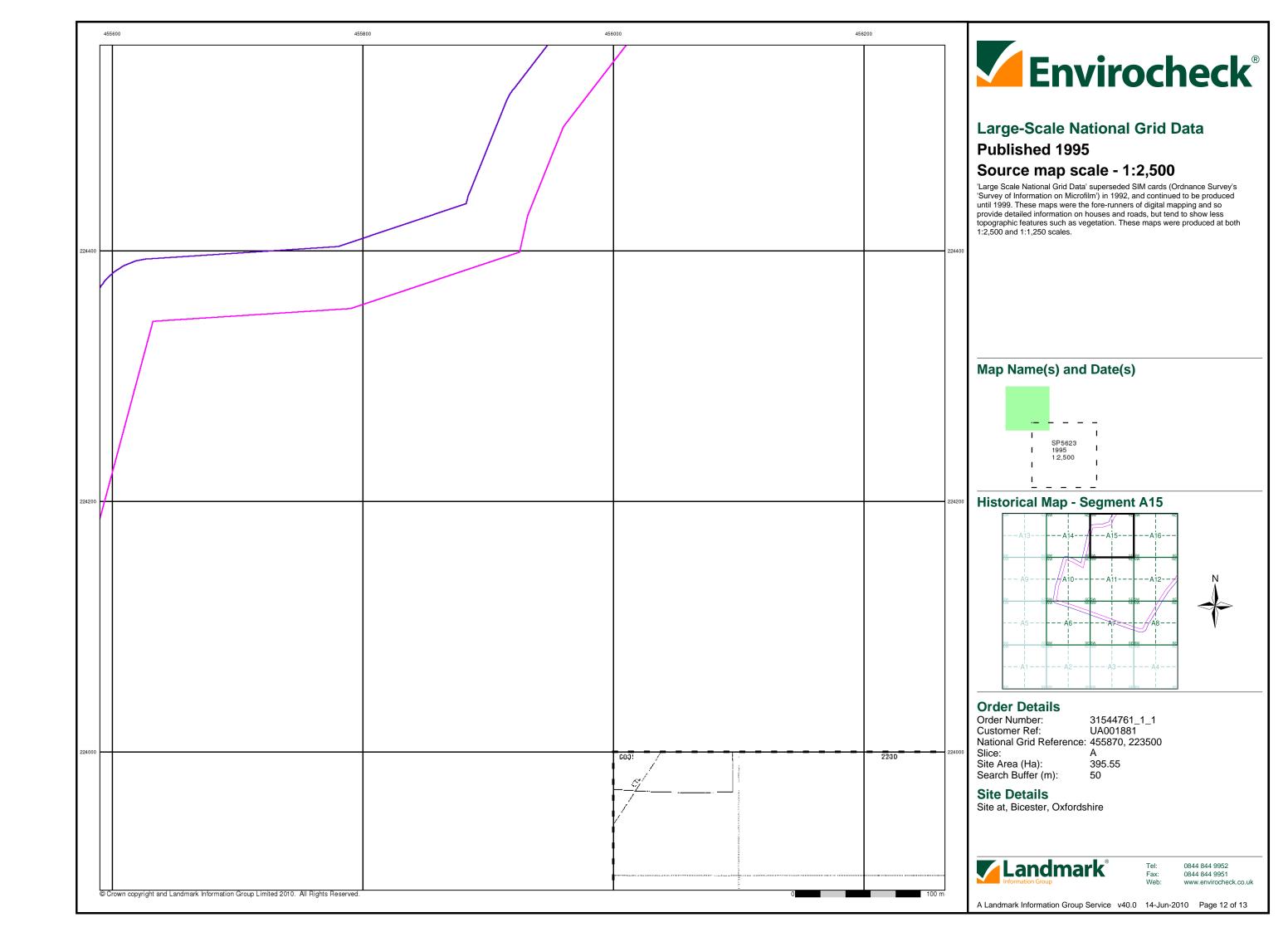
#### **Site Details**

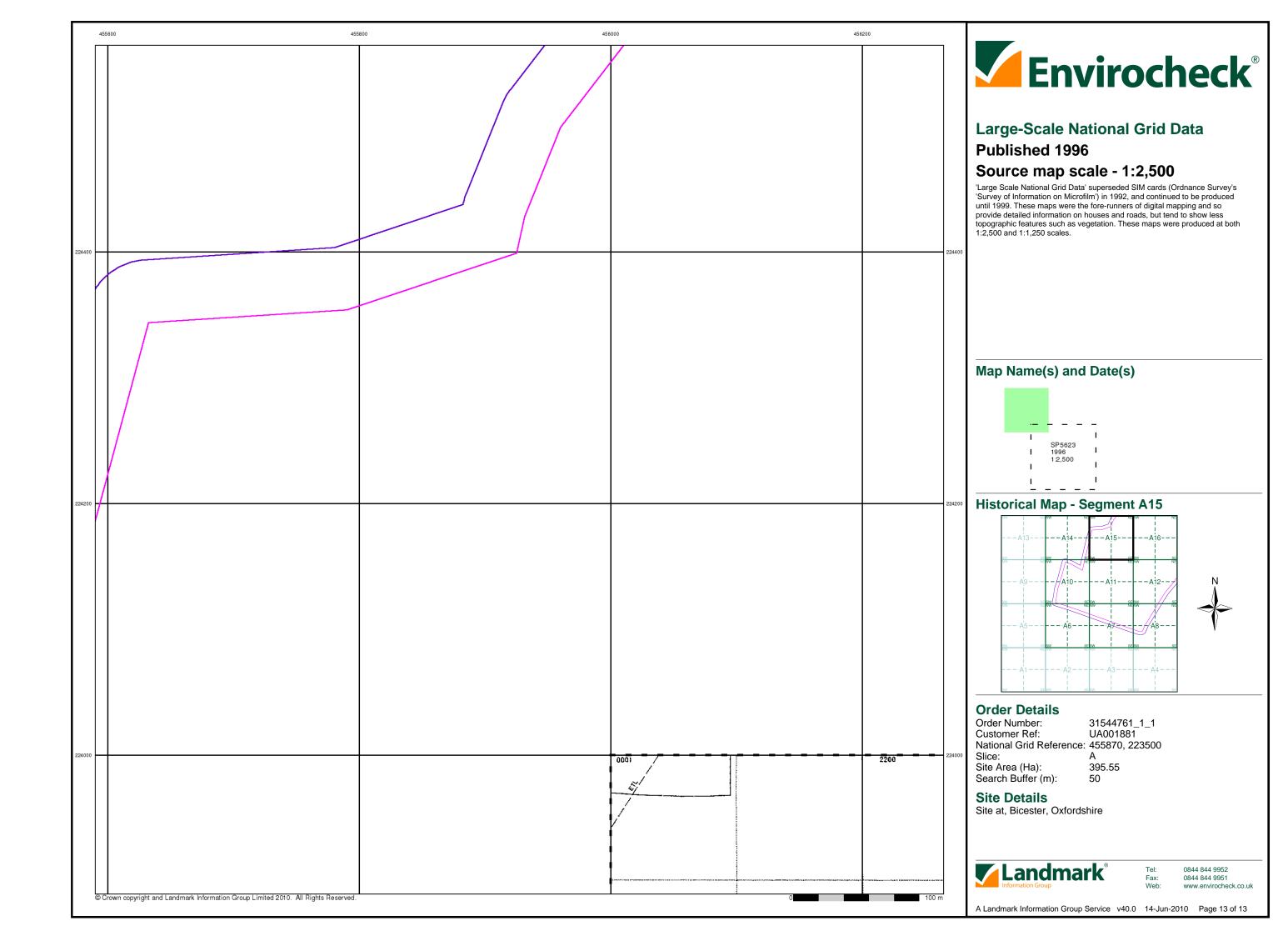
Site at, Bicester, Oxfordshire



0844 844 9952 0844 844 9951

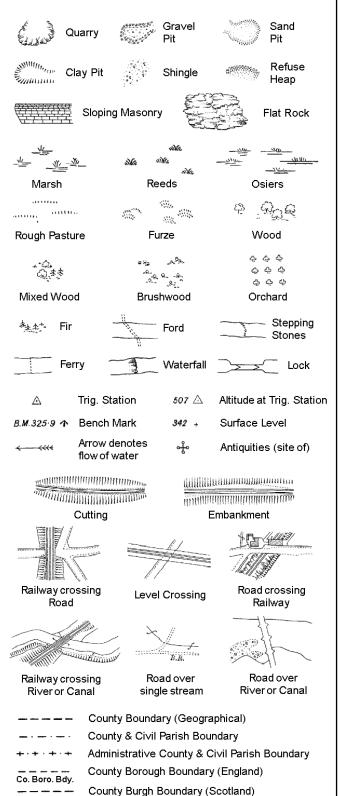
A Landmark Information Group Service v40.0 14-Jun-2010 Page 11 of 13





## **Historical Mapping Legends**

#### **Ordnance Survey County Series and** Ordnance Survey Plan 1:2,500



Police Call Box

Telephone Call Box

Signal Post

Pump

Sluice

Spring

Trough Well

S.P

Sl.

 $T_{T}$ 

Co. Burgh Bdy.

Bridle Road

Foot Bridge

Mile Stone

M.P.M.R. Mooring Post or Ring

Electricity Pylor

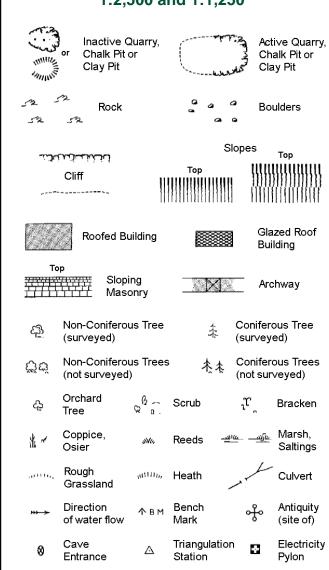
B.R.

E.P

F.B.

M.S

#### Ordnance Survey Plan, Additional SIMs and **Supply of Unpublished Survey Information** 1:2,500 and 1:1,250



**Electricity Transmission Line** 

County Boundary (Geographical) County & Civil Parish Boundary Civil Parish Boundary Admin. County or County Bor. Boundary L B Bdy London Borough Boundary Symbol marking point where boundary

·y •	,	-	
вн	Beer House	Р	Pillar, Pole or Post
BP, BS	Boundary Post or Stone	PO	Post Office
Cn, C	Capstan, Crane	PC	Public Convenience
Chy	Chimney	PH	Public House
D Fn	Drinking Fountain	Pp	Pump
EIP	Electricity Pillar or Post	SB, S Br	Signal Box or Bridge
FAP	Fire Alarm Pillar	SP, SL	Signal Post or Light
FB	Foot Bridge	Spr	Spring
GP	Guide Post	Tk	Tank or Track
Н	Hydrant or Hydraulic	TCB	Telephone Call Box
LC	Level Crossing	TCP	Telephone Call Post
MH	Manhole	Tr	Trough
MP	Mile Post or Mooring Post	WrPt,WrT	Water Point, Water Tap
MS	Mile Stone	W	Well
NTL	Normal Tidal Limit	Wd Pp	Wind Pump

mereing changes

#### Large-Scale National Grid Data 1:2,500 and 1:1,250

		Slo	pes <sub>Tom</sub>
لانابانان	т.	ор	Top
Cliff	11111111	iinnuunn	)))))))))))))
~~~~~~~~~~~~~~~~~~~~~~~~~~~~~~~~~~~~~~			
SZ Rock		7,3	Rock (scattered)
△ Boulders		<u>a</u>	Boulders (scattered)
Positioned	Boulder		Scree
المجابعة (Surveyed)		-1-	Coniferous Tree (surveyed)
රාූ බ Non-Conife (not surve)	erous Trees red)	<del></del> ላ	Coniferous Trees (not surveyed)
උං Orchard Tree	Q o Scr	ub	<sub>ໃ</sub> ເຼື Bracken
Coppice, Osier	w. Ree	eds 🗝	<u>س عهان</u> Marsh, Saltings
Rough Grassland	տուս, Hea	ath	Culvert
Direction of water flo		ingulation tion	Antiquity (site of)
ETL Electric	ity Transmissior	n Line	⊠ Electricity Pylon
 	ench Mark		Buildings with Building Seed
Roofe	ed Building		Glazed Roof Building
	Ci√il parish/con	amunity b	oundary
<del>_</del>	District bounda	-	odildaiy
. –		-	
_ •	County bounda		
٥	Boundary post/ Boundary mere		al (nata: thaca
,0			d pairs or groups
Bks Barracks		Р	Pillar, Pole or Post
Bty Battery		PO	Post Office
Cemy Cemetery		PC	Public Convenience
Chy Chimney		Pp Pp Sta	Pumping Station
Cis Cistern Dismtd Rly Dismant	led Railway	Ppg Sta PW	Pumping Station Place of Worship
El Gen Sta Electrici	ty Generating	Sewage P	og Sta Sewage
Station EIP Electricity	Pole, Pillar	SB, S Br	Pumping Station Signal Box or Bridge
El Sub Sta Electricity		SP, SL	Signal Post or Light
FB Filter Bed		Spr	Spring

Fn / D Fn Fountain / Drinking Ftn.

Gas Governer

**Guide Post** 

Manhole

Gas Valve Compound

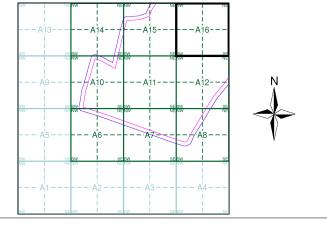
Mile Post or Mile Stone



#### **Historical Mapping & Photography included:**

Mapping Type	Scale	Date	Pg
Oxfordshire	1:2,500	1881	2
Oxfordshire	1:2,500	1899	3
Oxfordshire	1:2,500	1922	4
Ordnance Survey Plan	1:2,500	1967 - 1968	5
Ordnance Survey Plan	1:2,500	1971	6
Additional SIMs	1:2,500	1980 - 1985	7
Additional SIMs	1:2,500	1985	8
Additional SIMs	1:2,500	1988	9
Additional SIMs	1:2,500	1990	10
Large-Scale National Grid Data	1:2,500	1994	11
Large-Scale National Grid Data	1:2,500	1995	12
Large-Scale National Grid Data	1:2,500	1996	13

#### **Historical Map - Segment A16**



#### **Order Details**

Order Number: 31544761\_1\_1 UA001881 Customer Ref: National Grid Reference: 455870, 223500 Slice:

Tank or Track

Trough

Wind Pump

Wr Pt. Wr T Water Point, Water Tap

Works (building or area)

Tr

Wd Pp

Wks

Site Area (Ha): 395.55 Search Buffer (m): 50

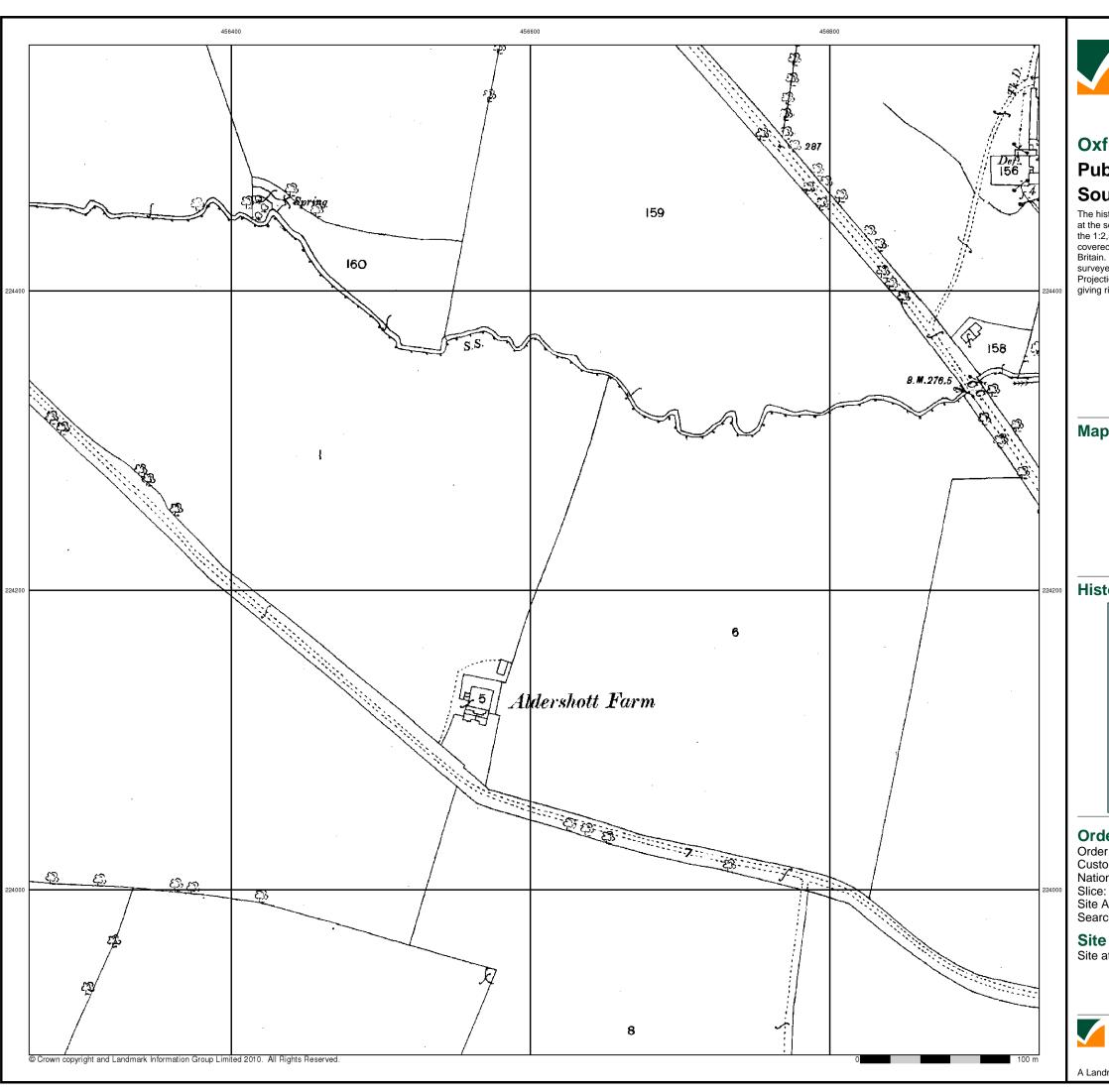
#### **Site Details**

Site at, Bicester, Oxfordshire



0844 844 9952 Fax: 0844 844 9951

A Landmark Information Group Service v40.0 14-Jun-2010 Page 1 of 13






## **Published 1881**

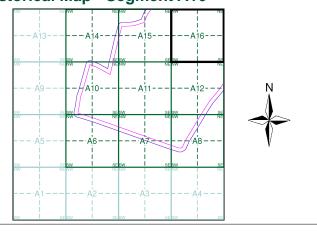
## Source map scale - 1:2,500

The historical maps shown were reproduced from maps predominantly held at the scale adopted for England, Wales and Scotland in the 1840's. In 1854 the 1:2,500 scale was adopted for mapping urban areas and by 1896 it covered the whole of what were considered to be the cultivated parts of Great Britain. The published date given below is often some years later than the surveyed date. Before 1938, all OS maps were based on the Cassini Projection, with independent surveyes of a single county or group of counties, giving rise to significant inaccuracies in outlying areas.

#### Map Name(s) and Date(s)



#### **Historical Map - Segment A16**



#### **Order Details**

Order Number: 31544761\_1\_1 UA001881 Customer Ref: National Grid Reference: 455870, 223500

Site Area (Ha): Search Buffer (m): 395.55

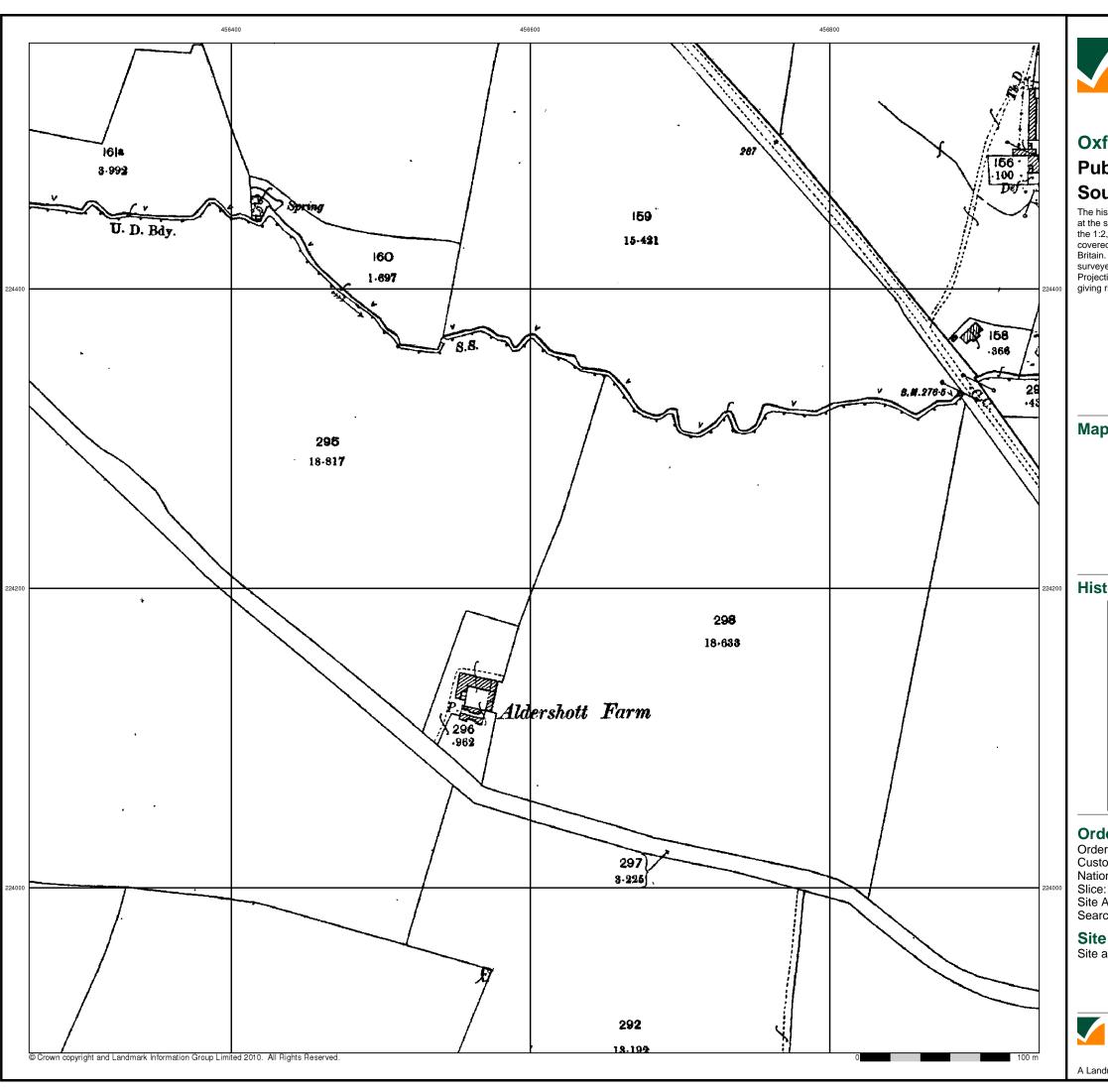
#### **Site Details**

Site at, Bicester, Oxfordshire



0844 844 9952 0844 844 9951

A Landmark Information Group Service v40.0 14-Jun-2010 Page 2 of 13






#### Published 1899

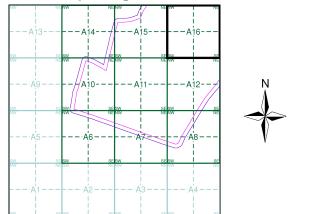
## Source map scale - 1:2,500

The historical maps shown were reproduced from maps predominantly held at the scale adopted for England, Wales and Scotland in the 1840's. In 1854 the 1:2,500 scale was adopted for mapping urban areas and by 1896 it covered the whole of what were considered to be the cultivated parts of Great Britain. The published date given below is often some years later than the surveyed date. Before 1938, all OS maps were based on the Cassini Projection, with independent surveyes of a single county or group of counties, giving rise to significant inaccuracies in outlying areas.

#### Map Name(s) and Date(s)



#### **Historical Map - Segment A16**



#### **Order Details**

31544761\_1\_1 UA001881 Order Number: Customer Ref: National Grid Reference: 455870, 223500

Site Area (Ha): Search Buffer (m): 395.55

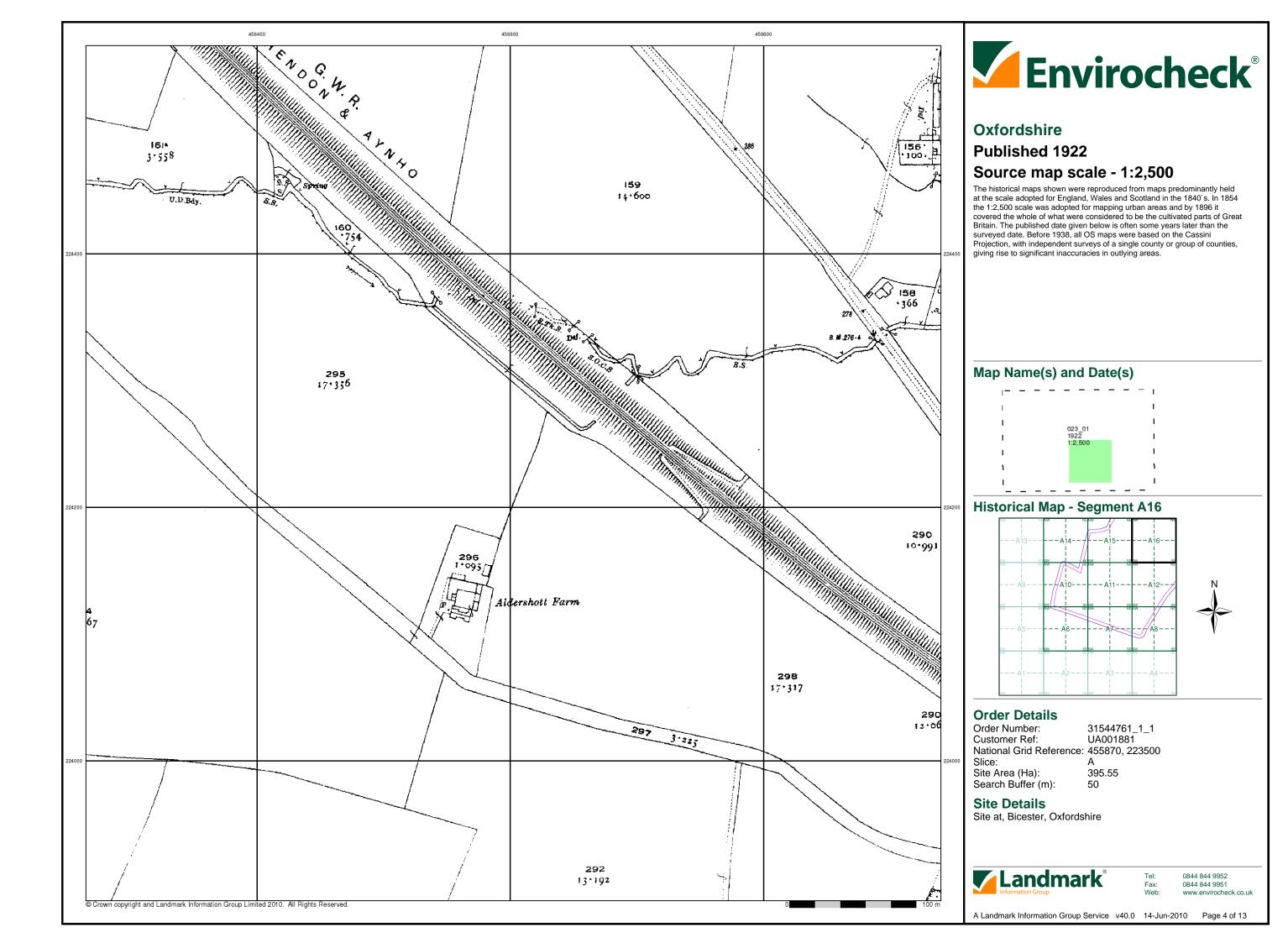
#### **Site Details**

Site at, Bicester, Oxfordshire



0844 844 9952 Tel: Fax: 0844 844 9951

A Landmark Information Group Service v40.0 14-Jun-2010 Page 3 of 13








## **Ordnance Survey Plan Published 1967 - 1968**

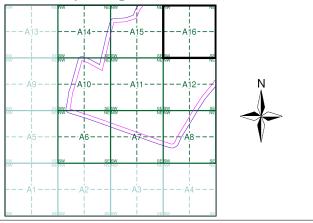
## Source map scale - 1:2,500

The historical maps shown were reproduced from maps predominantly held at the scale adopted for England, Wales and Scotland in the 1840's. In 1854 the 1:2,500 scale was adopted for mapping urban areas and by 1896 it covered the whole of what were considered to be the cultivated parts of Great Britain. The published date given below is often some years later than the surveyed date. Before 1938, all OS maps were based on the Cassini Projection, with independent surveys of a single county or group of counties, giving rise to significant inaccuracies in outlying areas.

#### Map Name(s) and Date(s)



#### **Historical Map - Segment A16**



#### **Order Details**

Order Number: 31544761\_1\_1 Customer Ref: UA001881 National Grid Reference: 455870, 223500

Site Area (Ha):

395.55 Search Buffer (m):


#### **Site Details**

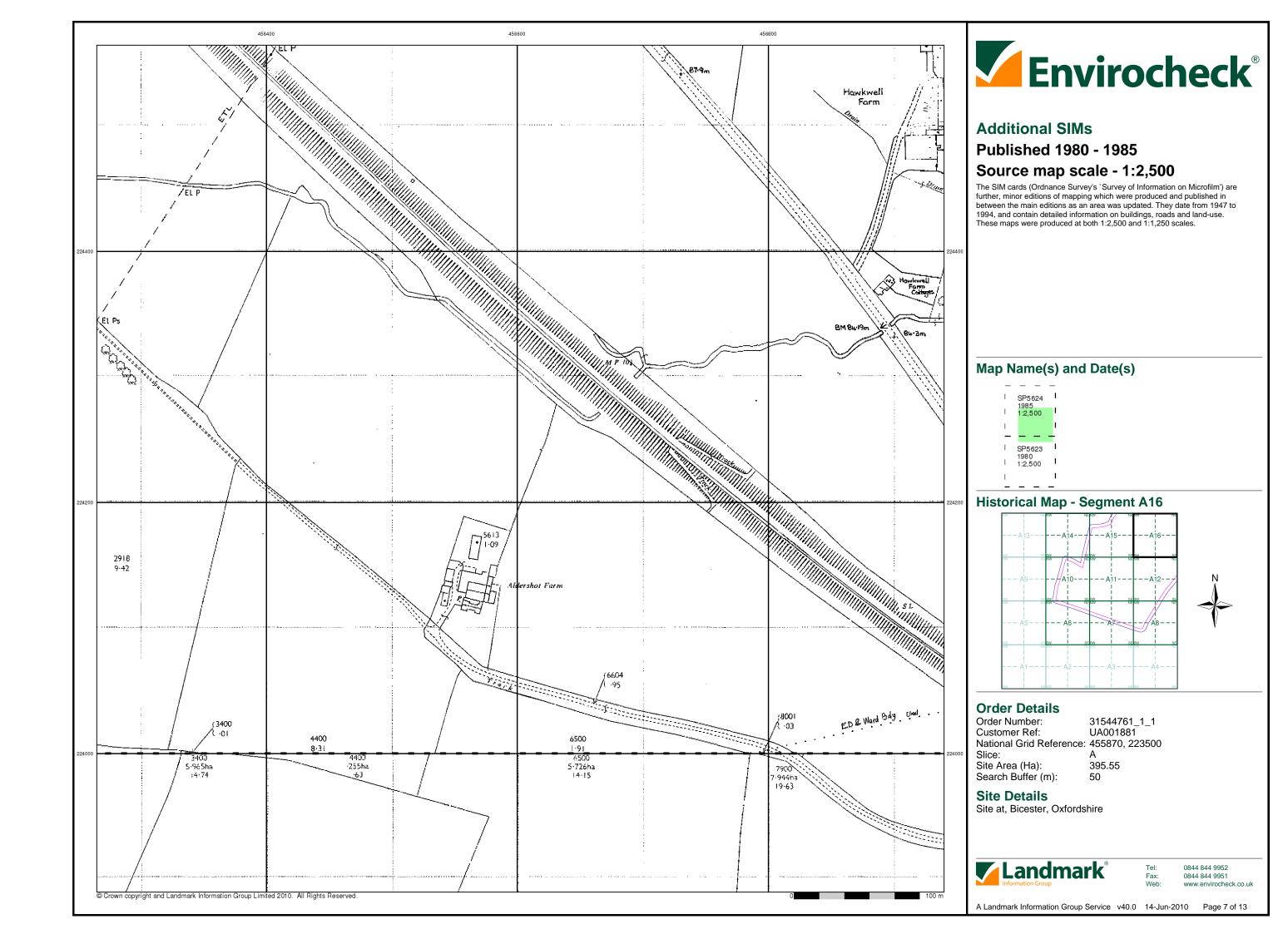
Site at, Bicester, Oxfordshire





Tel: Fax: 0844 844 9952 0844 844 9951


A Landmark Information Group Service v40.0 14-Jun-2010 Page 5 of 13

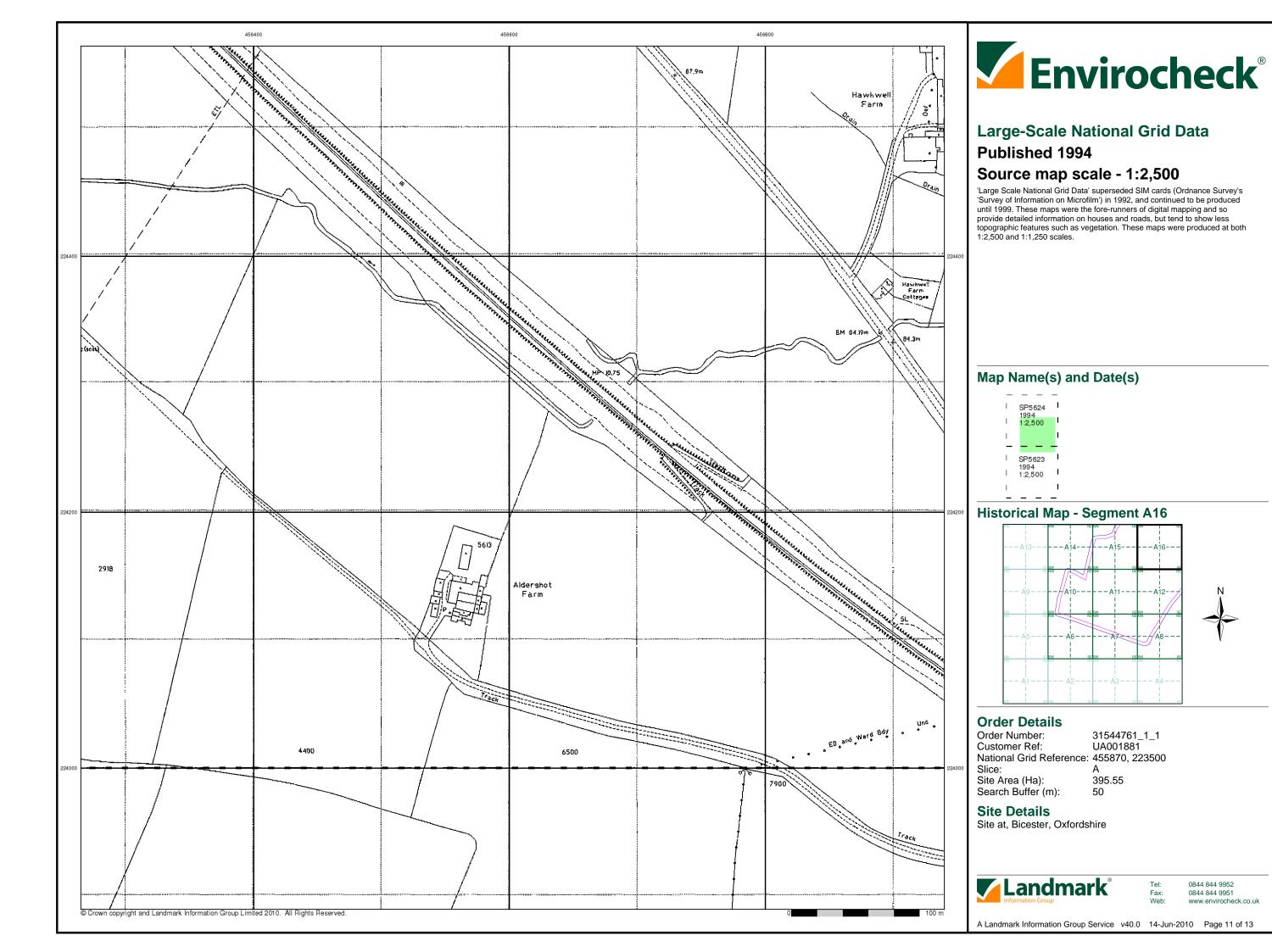



















## **Historical Mapping Legends**

#### **Ordnance Survey County Series and** Ordnance Survey Plan 1:2,500



Police Call Box

Telephone Call Box

Signal Post

Pump

Sluice

Spring

Trough Well

S.P

Sl.

Tr:

Co. Burgh Bdy.

Bridle Road

Foot Bridge

Mile Stone

M.P.M.R. Mooring Post or Ring


Electricity Pylor

B.R.

E.P

F.B.

#### Ordnance Survey Plan, Additional SIMs and Large-Scale National Grid Data 1:2,500 and **Supply of Unpublished Survey Information** 1:2,500 and 1:1,250



## **Electricity Transmission Line**

	County Boundary (Geographical)
	County & Civil Parish Boundary
	Civil Parish Boundary
· <del></del> · ·	Admin. County or County Bor. Boundary
L B Bdy	London Borough Boundary
***	Symbol marking point where boundary mereing changes

вн	Beer House	Р	Pillar, Pole or Post
BP, BS	Boundary Post or Stone	PO	Post Office
Cn, C	Capstan, Crane	PC	Public Convenience
Chy	Chimney	PH	Public House
D Fn	Drinking Fountain	Pp	Pump
EIP	Electricity Pillar or Post	SB, S Br	Signal Box or Bridge
FAP	Fire Alarm Pillar	SP, SL	Signal Post or Light
FB	Foot Bridge	Spr	Spring
GP	Guide Post	Tk	Tank or Track
Н	Hydrant or Hydraulic	TCB	Telephone Call Box
LC	Level Crossing	TCP	Telephone Call Post
MH	Manhole	Tr	Trough
MP	Mile Post or Mooring Post	WrPt,WrT	Water Point, Water Tap
MS	Mile Stone	W	Well
NTL	Normal Tidal Limit	Wd Pp	Wind Pump

# 1:1,250

Slopes				Ton	
	 ئەكىلىكى		Тор	111111	Top 
	Cliff	1111			]]]]]]]]])
,,,,		[[]]			11111111111
523	Rock		7,3	Rock (se	cattered)
$\Box$	Boulders		Δ	Boulders	s (scattered)
	Positioned	Boulder		Scree	
දුමු	Non-Conife (surveyed)		*	Conifero	ous Tree ed)
ඊ්ජ	Non-Conife (not sur∨ey	erous Trees red)	表表	Coniferon (not sur	ous Trees veyed)
දා	Orchard Tree	© a.	Scrub	'n,	Bracken
* ~	Coppice, Osier	sNu,	Reeds 🛥	<u> ம</u>	Marsh, Saltings
artte,	Rough Grassland	1111111 <sub>11</sub>	Heath	1	Culvert
<del>** &gt;</del>	Direction of water flo	Δ w	Triangulation Station	, ÷	Antiquity (site of)
E <u>T</u> L	_ Electrici	ty Transmis	sion Line	$\boxtimes$	Electricity Pylon
\ }\ BM	231.60m B	ench Mark			gs with g Seed
	Roofe	d Building		8	lazed Roof uilding
		Ci∨il parish	/community b	oundarv	
		District bou		•	
_ •		County bou	ındarv		
		Boundaryp	=		
			nereing symb	ol (note:	these
٨			ear in oppose	. ` .	
Bks	Barracks		Р	Pillar, Po	le or Post
Bty	Battery		PO	Post Off	
Cemy	Cemetery		PC Pn		onvenience
Chy Cis	Chimney Cistern		Pp Ppg Sta	Pump Pumping	s Station
Dismtd F		led Railway	PW	Place of	-
El Gen S	•	ty Generating	Sewage P	pg Sta S	ewage umping Station
EIP	Electricity I	Pole, Pillar	SB, S Br		on ping Station ox or Bridge
	ta Electricity :		SP, SL	_	ost or Light
FB	Filter Bed		Spr	Spring	-
Fn / D Fr	n Fountain / I	Drinking Ftn.	Tk	Tank or	Track
00	016-1		т.	Tuerrale	

Gas Valve Compound

Mile Post or Mile Stone

Gas Governer

**Guide Post** 

Manhole

Trough

Wind Pump

Wr Pt. Wr T Water Point, Water Tap

Works (building or area)

Wd Pp

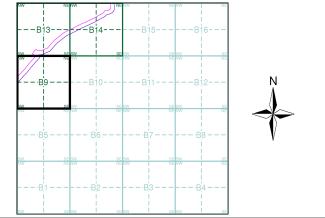
Wks



#### **Historical Mapping & Photography included:**

Mapping Type	Scale	Date	Pg
Oxfordshire	1:2,500	1881	2
Oxfordshire	1:2,500	1899	3
Oxfordshire	1:2,500	1922	4
Ordnance Survey Plan	1:2,500	1967	5
Ordnance Survey Plan	1:2,500	1971	6
Supply of Unpublished Survey Information	1:2,500	1973	7
Ordnance Survey Plan	1:2,500	1977	8
Additional SIMs	1:2,500	1980 - 1981	9
Additional SIMs	1:2,500	1985 - 1986	10
Additional SIMs	1:2,500	1988	11
Additional SIMs	1:2,500	1990	12
Large-Scale National Grid Data	1:2,500	1994	13
Large-Scale National Grid Data	1:2,500	1995	14
Large-Scale National Grid Data	1:2,500	1996 - 1997	15

#### **Historical Map - Segment B9**



#### **Order Details**

Order Number: 31544761\_1\_1 UA001881 Customer Ref: National Grid Reference: 457570, 224010 Slice:

Site Area (Ha):

395.55 Search Buffer (m):

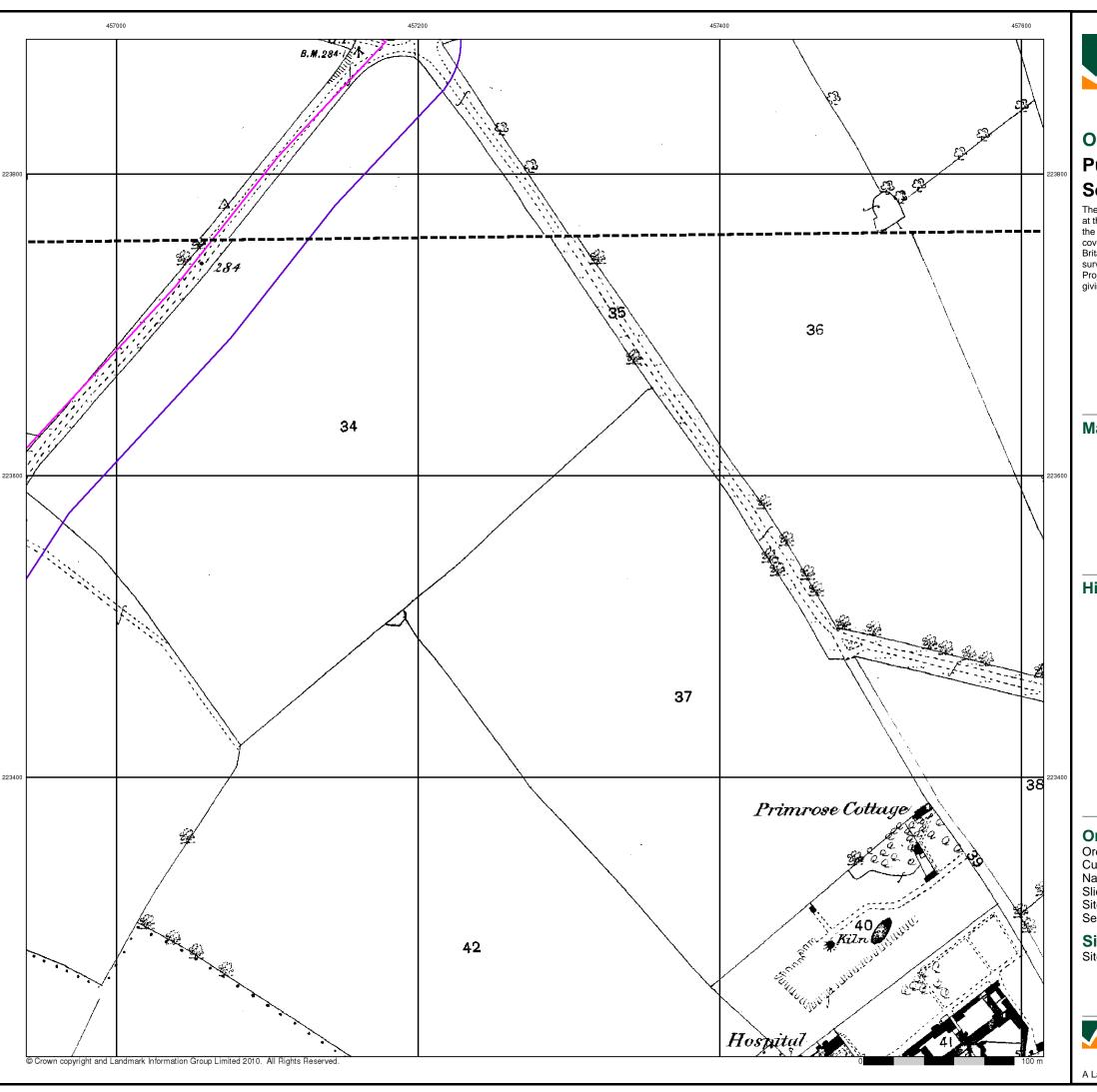
#### **Site Details**

Site at, Bicester, Oxfordshire



0844 844 9952 Fax: 0844 844 9951

A Landmark Information Group Service v40.0 14-Jun-2010 Page 1 of 15






#### **Published 1881**

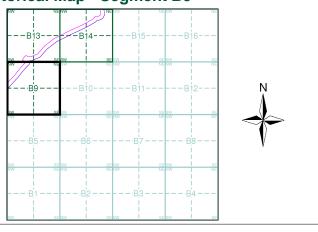
## Source map scale - 1:2,500

The historical maps shown were reproduced from maps predominantly held at the scale adopted for England, Wales and Scotland in the 1840's. In 1854 the 1:2,500 scale was adopted for mapping urban areas and by 1896 it covered the whole of what were considered to be the cultivated parts of Great Britain. The published date given below is often some years later than the surveyed date. Before 1938, all OS maps were based on the Cassini Projection, with independent surveyes of a single county or group of counties, giving rise to significant inaccuracies in outlying areas.

#### Map Name(s) and Date(s)



#### **Historical Map - Segment B9**



#### **Order Details**

Order Number: 31544761\_1\_1 UA001881 Customer Ref: National Grid Reference: 457570, 224010 Slice:

Site Area (Ha): Search Buffer (m): 395.55

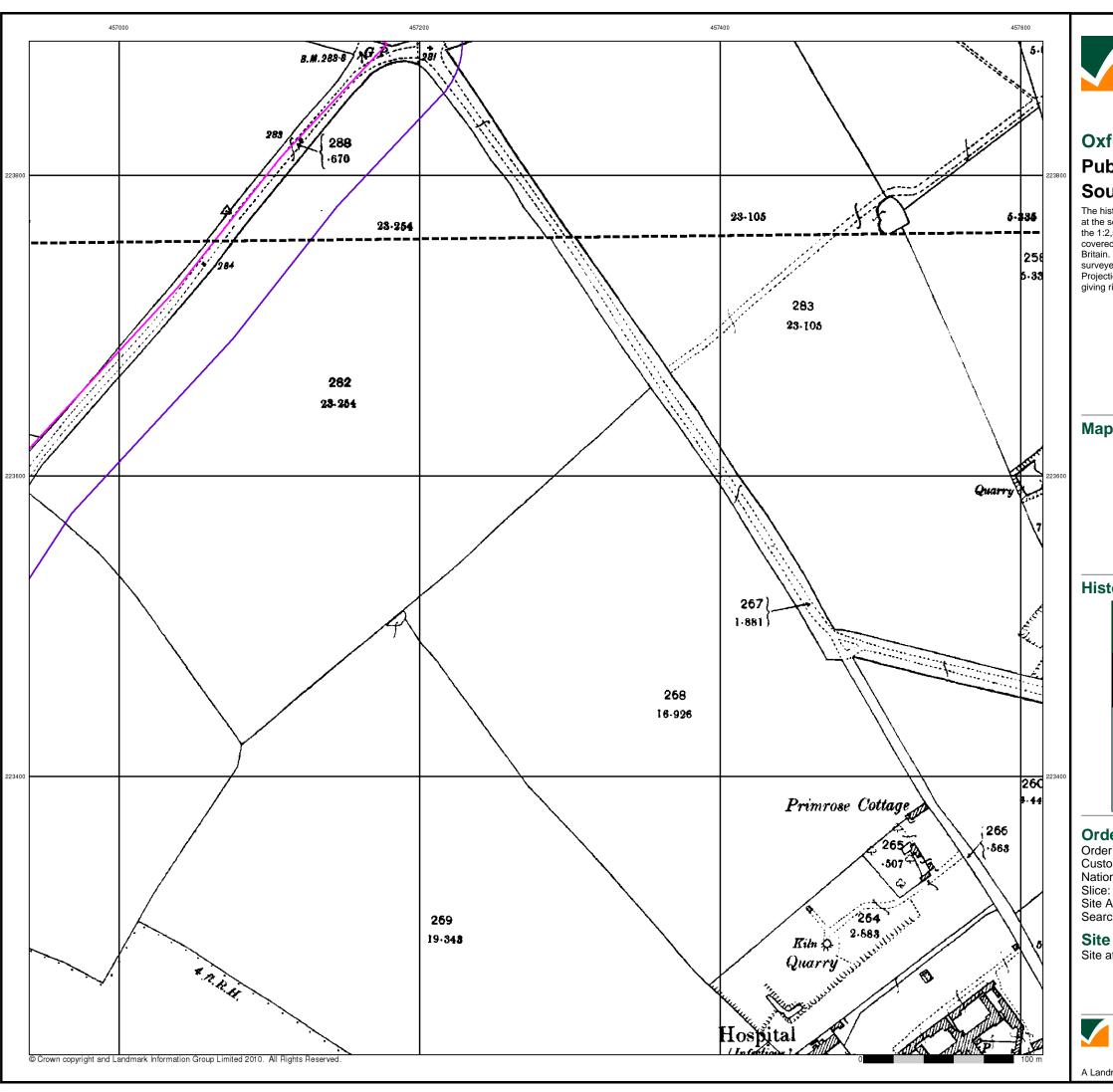
#### **Site Details**

Site at, Bicester, Oxfordshire



0844 844 9952 0844 844 9951

A Landmark Information Group Service v40.0 14-Jun-2010 Page 2 of 15



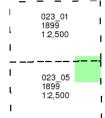


## Published 1899

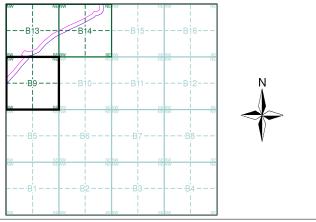
## Source map scale - 1:2,500

The historical maps shown were reproduced from maps predominantly held at the scale adopted for England, Wales and Scotland in the 1840's. In 1854 the 1:2,500 scale was adopted for mapping urban areas and by 1896 it covered the whole of what were considered to be the cultivated parts of Great Britain. The published date given below is often some years later than the surveyed date. Before 1938, all OS maps were based on the Cassini Projection, with independent surveys of a single county or group of counties, giving rise to significant inaccuracies in outlying areas.

#### Map Name(s) and Date(s)



#### **Historical Map - Segment B9**



#### **Order Details**

Order Number: 31544761\_1\_1 Customer Ref: UA001881 National Grid Reference: 457570, 224010

Site Area (Ha): Search Buffer (m): 395.55

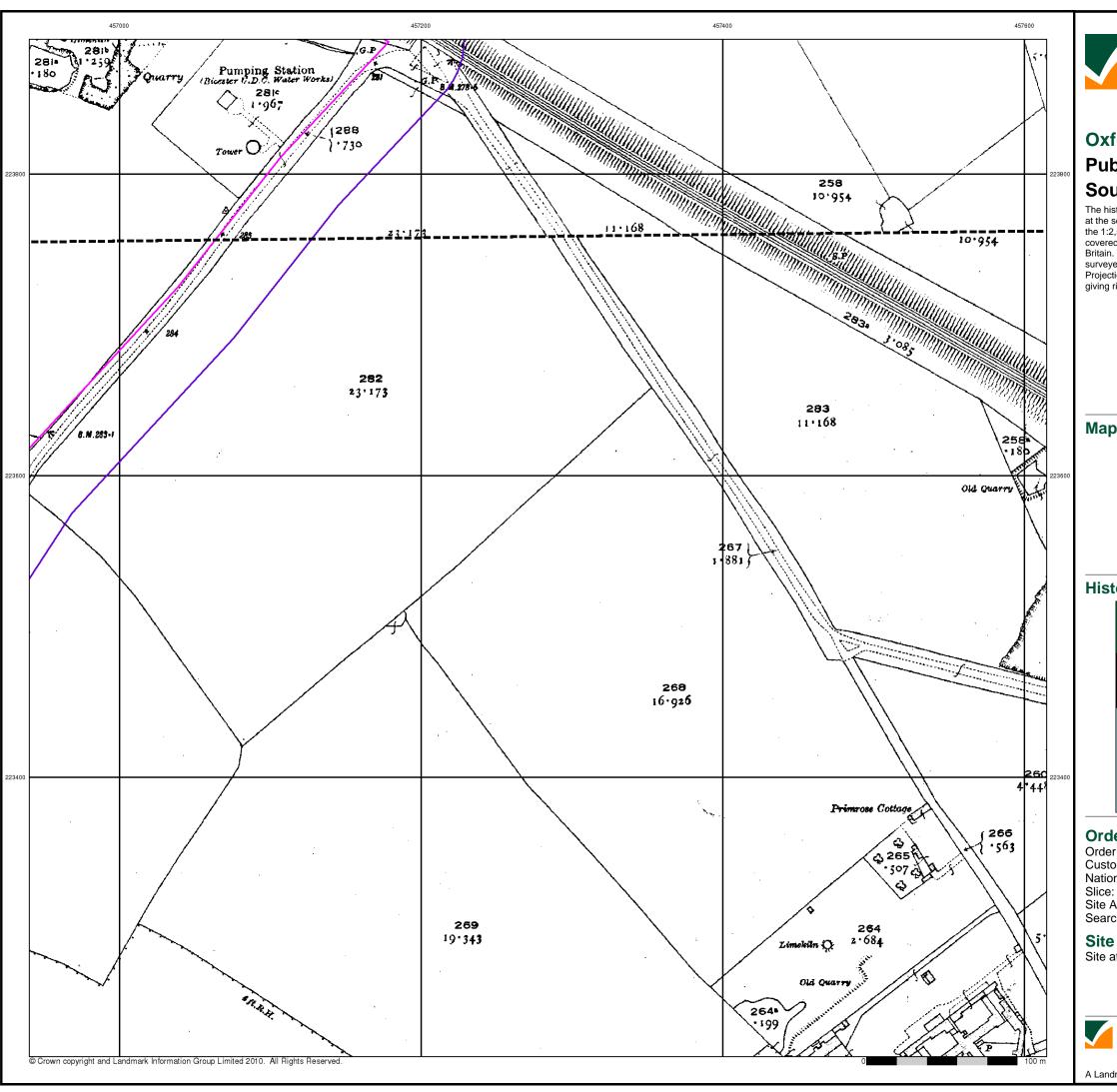
#### **Site Details**

Site at, Bicester, Oxfordshire



0844 844 9952 Tel: Fax: 0844 844 9951

A Landmark Information Group Service v40.0 14-Jun-2010 Page 3 of 15






#### **Published 1922**

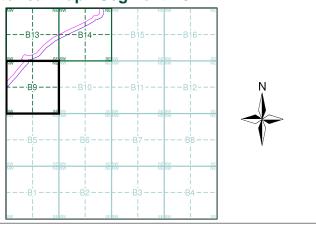
## Source map scale - 1:2,500

The historical maps shown were reproduced from maps predominantly held at the scale adopted for England, Wales and Scotland in the 1840's. In 1854 the 1:2,500 scale was adopted for mapping urban areas and by 1896 it covered the whole of what were considered to be the cultivated parts of Great Britain. The published date given below is often some years later than the surveyed date. Before 1938, all OS maps were based on the Cassini Projection, with independent surveys of a single county or group of counties, giving rise to significant inaccuracies in outlying areas.

#### Map Name(s) and Date(s)



#### **Historical Map - Segment B9**



#### **Order Details**

Order Number: 31544761\_1\_1 Customer Ref: UA001881 National Grid Reference: 457570, 224010 В

Site Area (Ha): 395.55 Search Buffer (m):

#### **Site Details**

Site at, Bicester, Oxfordshire



Tel: Fax: 0844 844 9952 0844 844 9951

A Landmark Information Group Service v40.0 14-Jun-2010 Page 4 of 15

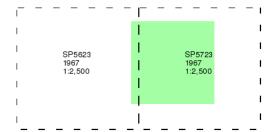




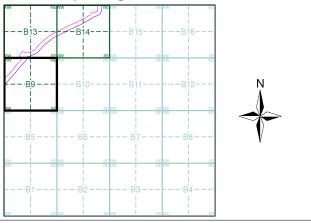
# Ordnance Survey Plan Published 1967 Source map scale - 1:2,500

The historical maps shown were reproduced from maps predominantly held at the scale adopted for England, Wales and Scotland in the 1840's. In 1854 the 1:2,500 scale was adopted for mapping urban areas and by 1896 it covered the whole of what were considered to be the cultivated parts of Great Britain. The published date given below is often some years later than the surveyed date. Before 1938, all OS maps were based on the Cassini Projection, with independent surveys of a single county or group of counties, giving rise to significant inaccuracies in outlying areas.

## Map Name(s) and Date(s)



#### **Historical Map - Segment B9**



#### **Order Details**

Order Number: 31544761\_1\_1
Customer Ref: UA001881
National Grid Reference: 457570, 224010

ice:

Site Area (Ha): 395.55 Search Buffer (m): 50

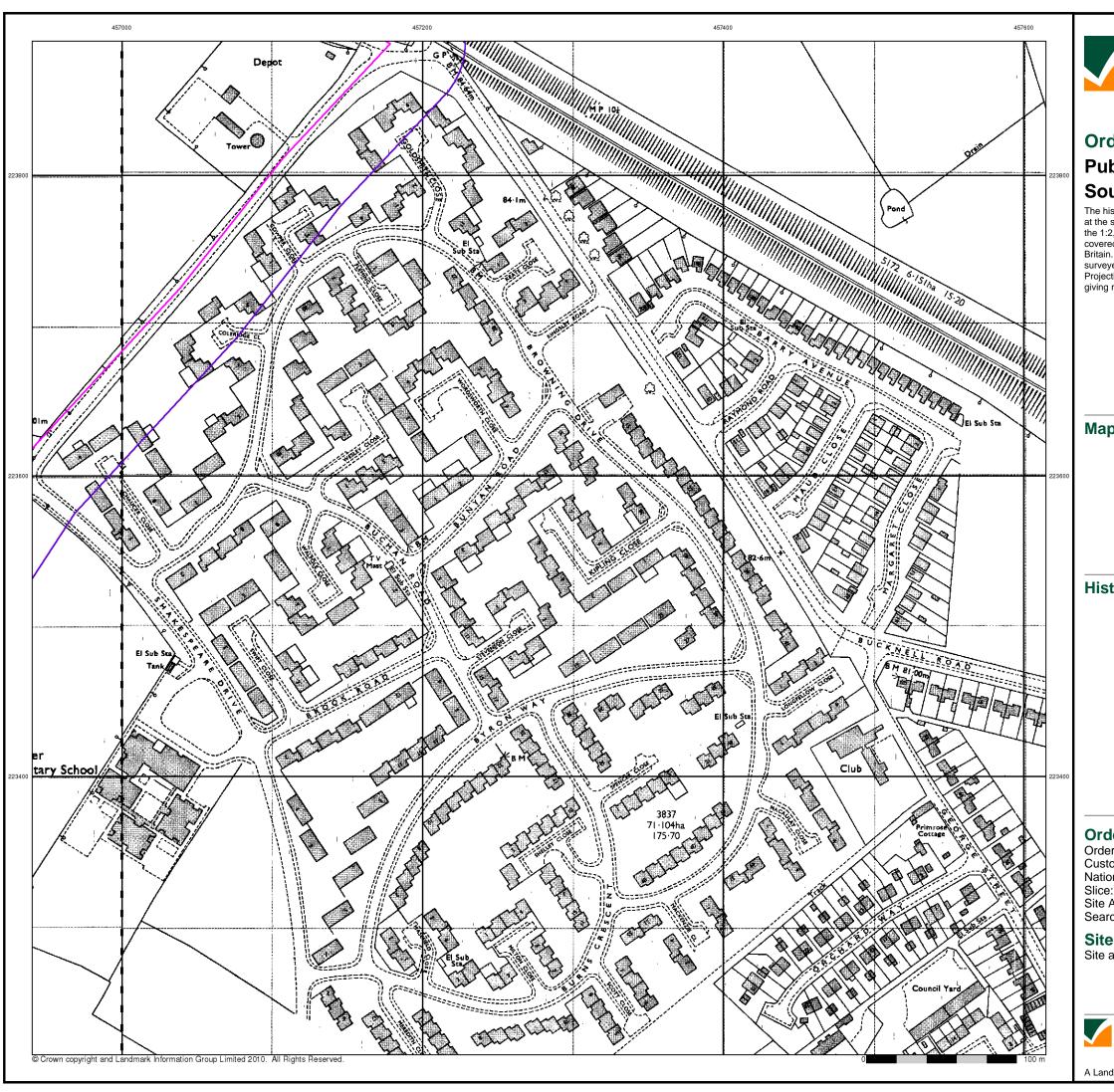
#### **Site Details**

Site at, Bicester, Oxfordshire



: 0844 844 9952 :: 0844 844 9951 h: www.envirocheck

A Landmark Information Group Service v40.0 14-Jun-2010 Page 5 of 15



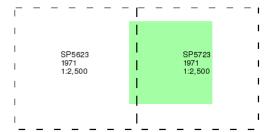


## **Ordnance Survey Plan Published 1971**

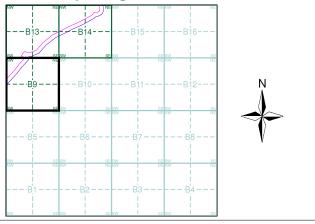
## Source map scale - 1:2,500

The historical maps shown were reproduced from maps predominantly held at the scale adopted for England, Wales and Scotland in the 1840's. In 1854 the 1:2,500 scale was adopted for mapping urban areas and by 1896 it covered the whole of what were considered to be the cultivated parts of Great Britain. The published date given below is often some years later than the surveyed date. Before 1938, all OS maps were based on the Cassini Projection, with independent surveys of a single county or group of counties, giving rise to significant inaccuracies in outlying areas.

## Map Name(s) and Date(s)



#### **Historical Map - Segment B9**



#### **Order Details**

Order Number: 31544761\_1\_1 UA001881 Customer Ref: National Grid Reference: 457570, 224010

Site Area (Ha): Search Buffer (m): 395.55

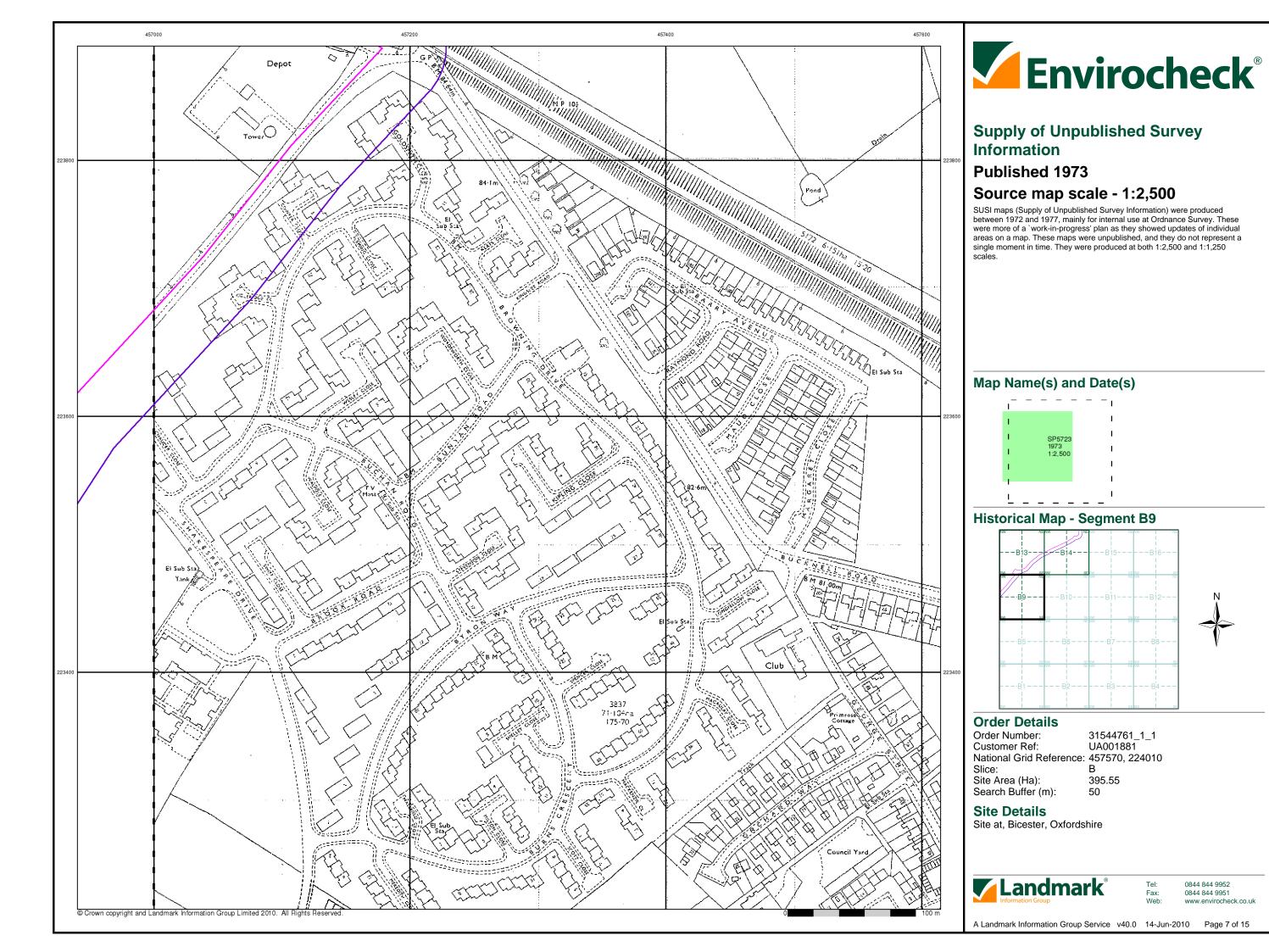
#### **Site Details**

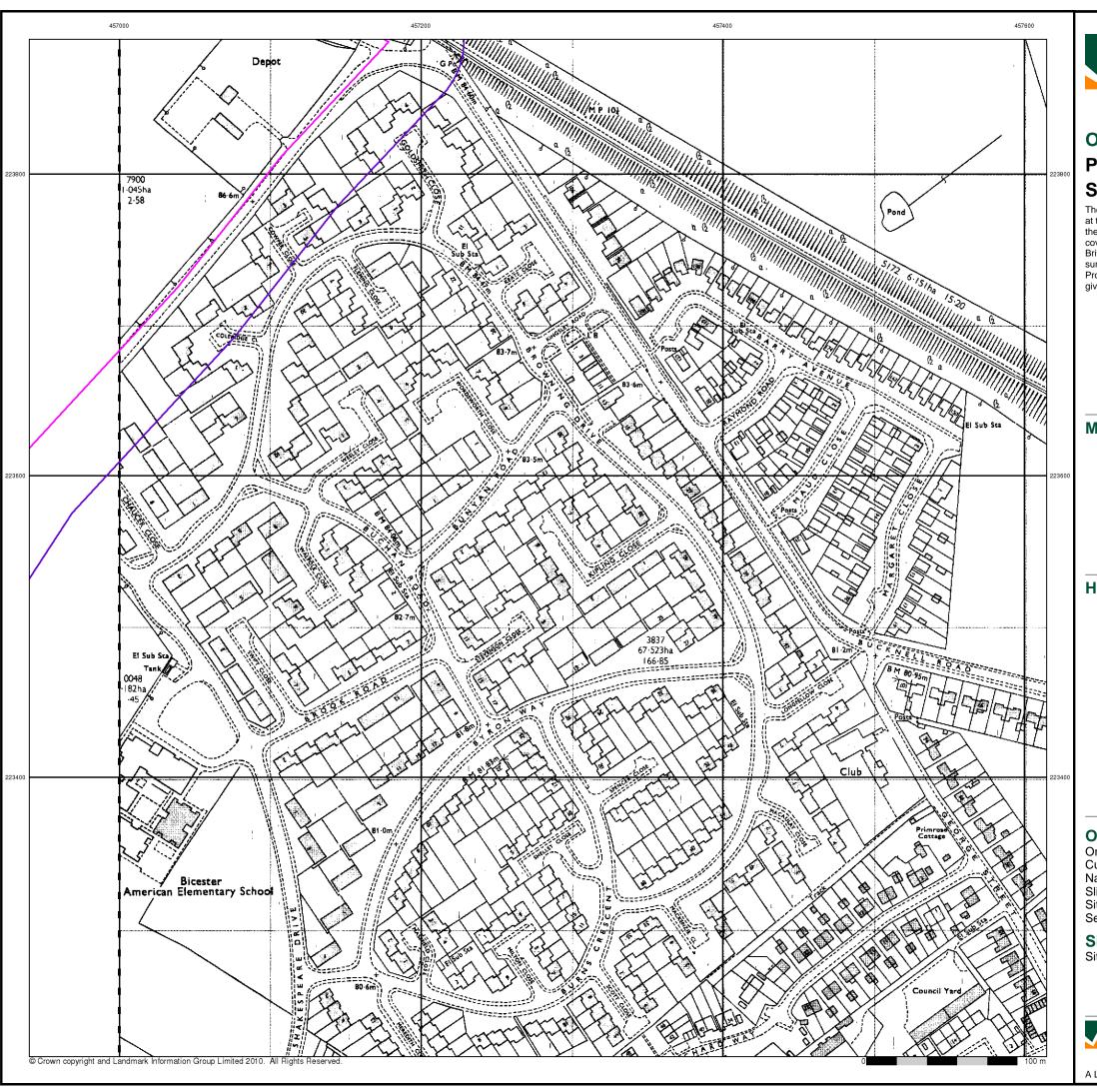
Site at, Bicester, Oxfordshire



0844 844 9952 0844 844 9951

A Landmark Information Group Service v40.0 14-Jun-2010 Page 6 of 15



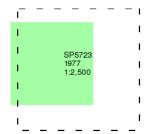




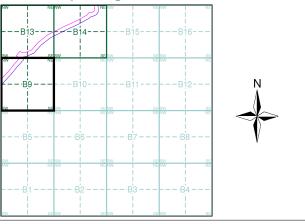
## **Ordnance Survey Plan Published 1977** Source map scale - 1:2,500

The historical maps shown were reproduced from maps predominantly held at the scale adopted for England, Wales and Scotland in the 1840's. In 1854 the 1:2,500 scale was adopted for mapping urban areas and by 1896 it covered the whole of what were considered to be the cultivated parts of Great Britain. The published date given below is often some years later than the surveyed date. Before 1938, all OS maps were based on the Cassini Projection, with independent surveys of a single county or group of counties, giving rise to significant inaccuracies in outlying areas.

#### Map Name(s) and Date(s)



#### **Historical Map - Segment B9**



#### **Order Details**

Order Number: 31544761\_1\_1 Customer Ref: UA001881 National Grid Reference: 457570, 224010 Slice:

Site Area (Ha): Search Buffer (m): 395.55

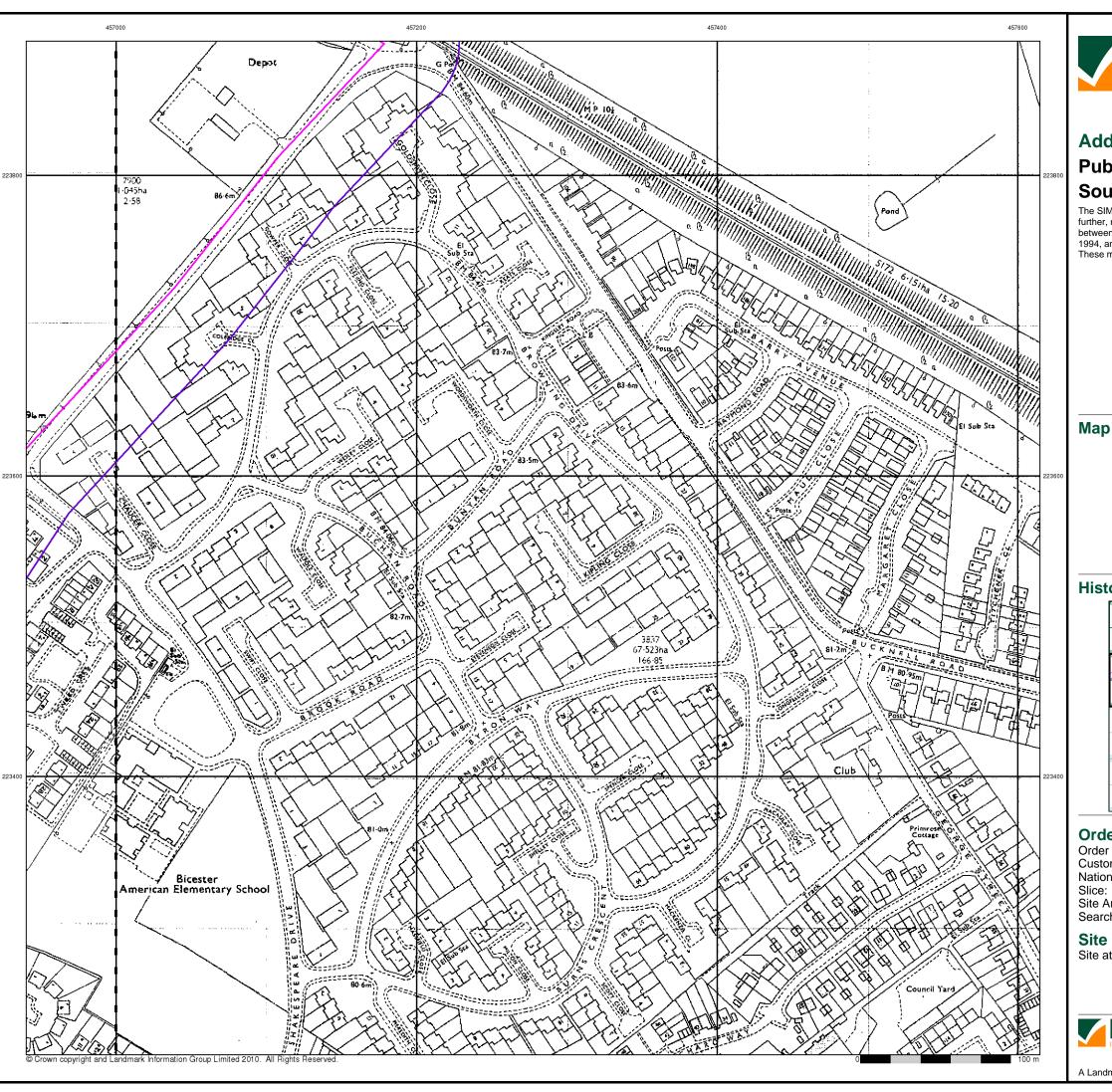
#### **Site Details**

Site at, Bicester, Oxfordshire



0844 844 9952 0844 844 9951

A Landmark Information Group Service v40.0 14-Jun-2010 Page 8 of 15



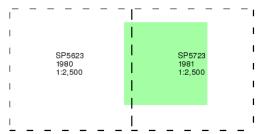


#### **Additional SIMs**

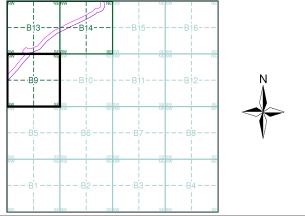
## Published 1980 - 1981 Source map scale - 1:2,500

The SIM cards (Ordnance Survey's `Survey of Information on Microfilm') are further, minor editions of mapping which were produced and published in between the main editions as an area was updated. They date from 1947 to 1994, and contain detailed information on buildings, roads and land-use. These maps were produced at both 1:2,500 and 1:1,250 scales.

#### Map Name(s) and Date(s)



#### **Historical Map - Segment B9**



#### **Order Details**

Order Number: 31544761\_1\_1 UA001881 Customer Ref: National Grid Reference: 457570, 224010

Site Area (Ha): Search Buffer (m): 395.55

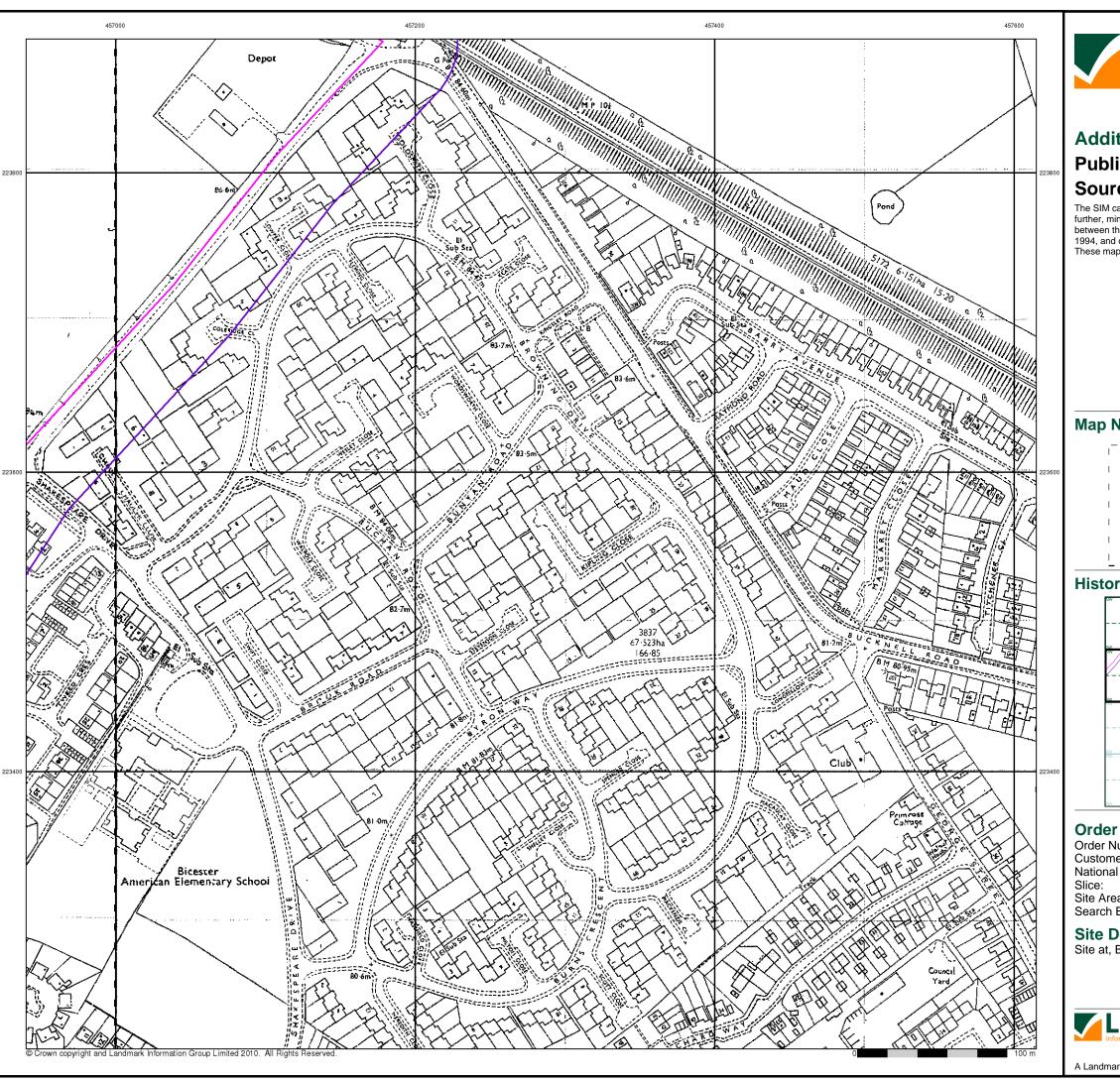
#### **Site Details**

Site at, Bicester, Oxfordshire



0844 844 9952 0844 844 9951

A Landmark Information Group Service v40.0 14-Jun-2010 Page 9 of 15



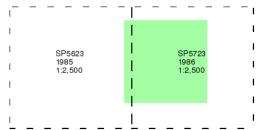


#### **Additional SIMs**

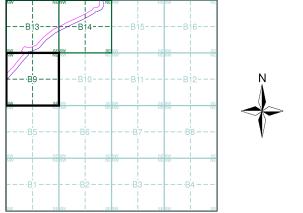
## Published 1985 - 1986 Source map scale - 1:2,500

The SIM cards (Ordnance Survey's `Survey of Information on Microfilm') are further, minor editions of mapping which were produced and published in between the main editions as an area was updated. They date from 1947 to 1994, and contain detailed information on buildings, roads and land-use. These maps were produced at both 1:2,500 and 1:1,250 scales.

#### Map Name(s) and Date(s)



#### **Historical Map - Segment B9**



#### **Order Details**

Order Number: 31544761\_1\_1 UA001881 Customer Ref: National Grid Reference: 457570, 224010

Site Area (Ha): Search Buffer (m): 395.55


#### **Site Details**


Site at, Bicester, Oxfordshire

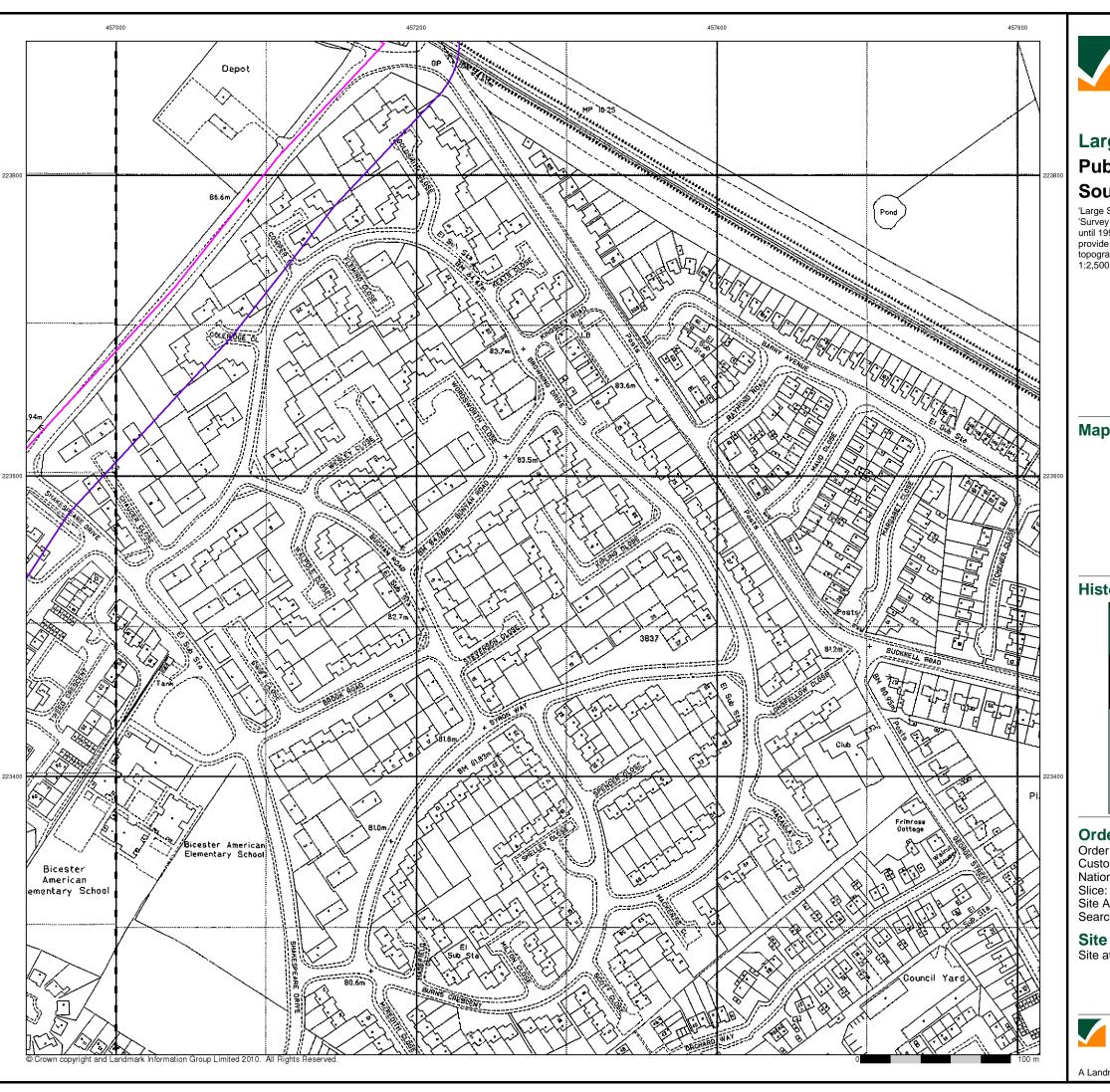


0844 844 9952 0844 844 9951

A Landmark Information Group Service v40.0 14-Jun-2010 Page 10 of 15







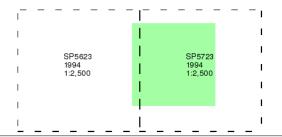


## **Large-Scale National Grid Data Published 1994**

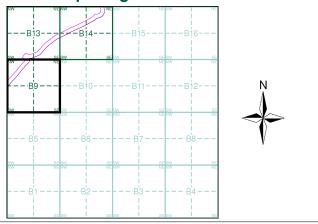
Source map scale - 1:2,500

'Large Scale National Grid Data' superseded SIM cards (Ordnance Survey's 'Survey of Information on Microfilm') in 1992, and continued to be produced until 1999. These maps were the fore-runners of digital mapping and so provide detailed information on houses and roads, but tend to show less topographic features such as vegetation. These maps were produced at both 1:2,500 and 1:1,250 scales.

### Map Name(s) and Date(s)



#### **Historical Map - Segment B9**



#### **Order Details**

Order Number: 31544761\_1\_1 UA001881 Customer Ref: National Grid Reference: 457570, 224010

Site Area (Ha): Search Buffer (m): 395.55

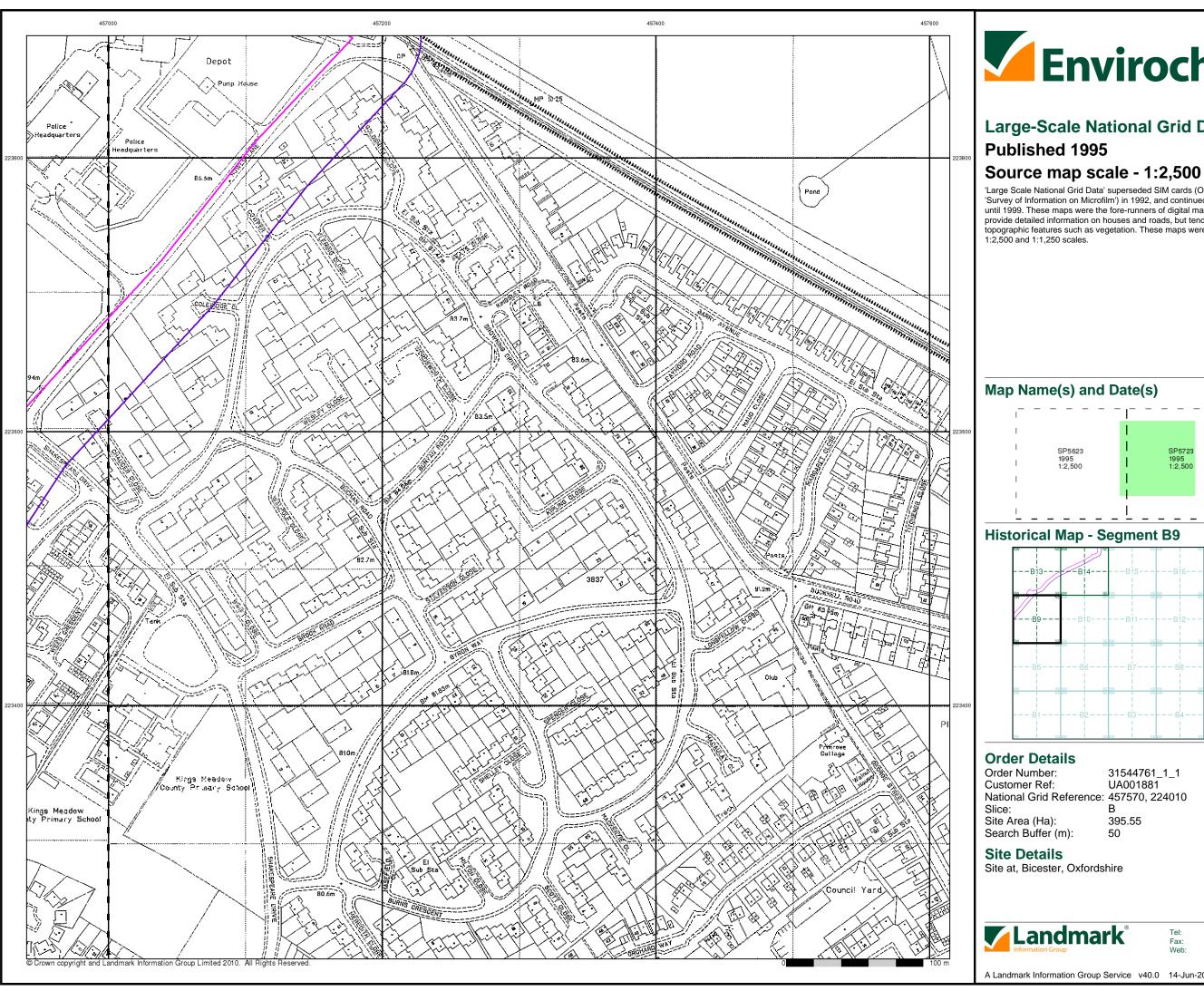
#### **Site Details**

Site at, Bicester, Oxfordshire



0844 844 9952 0844 844 9951

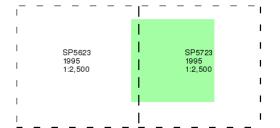
A Landmark Information Group Service v40.0 14-Jun-2010 Page 13 of 15



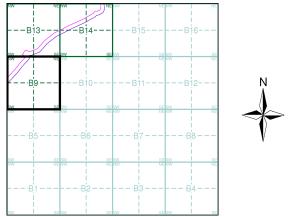


# **Large-Scale National Grid Data**

'Large Scale National Grid Data' superseded SIM cards (Ordnance Survey's 'Survey of Information on Microfilm') in 1992, and continued to be produced until 1999. These maps were the fore-runners of digital mapping and so provide detailed information on houses and roads, but tend to show less topographic features such as vegetation. These maps were produced at both 1:2,500 and 1:1,250 scales.



#### **Historical Map - Segment B9**



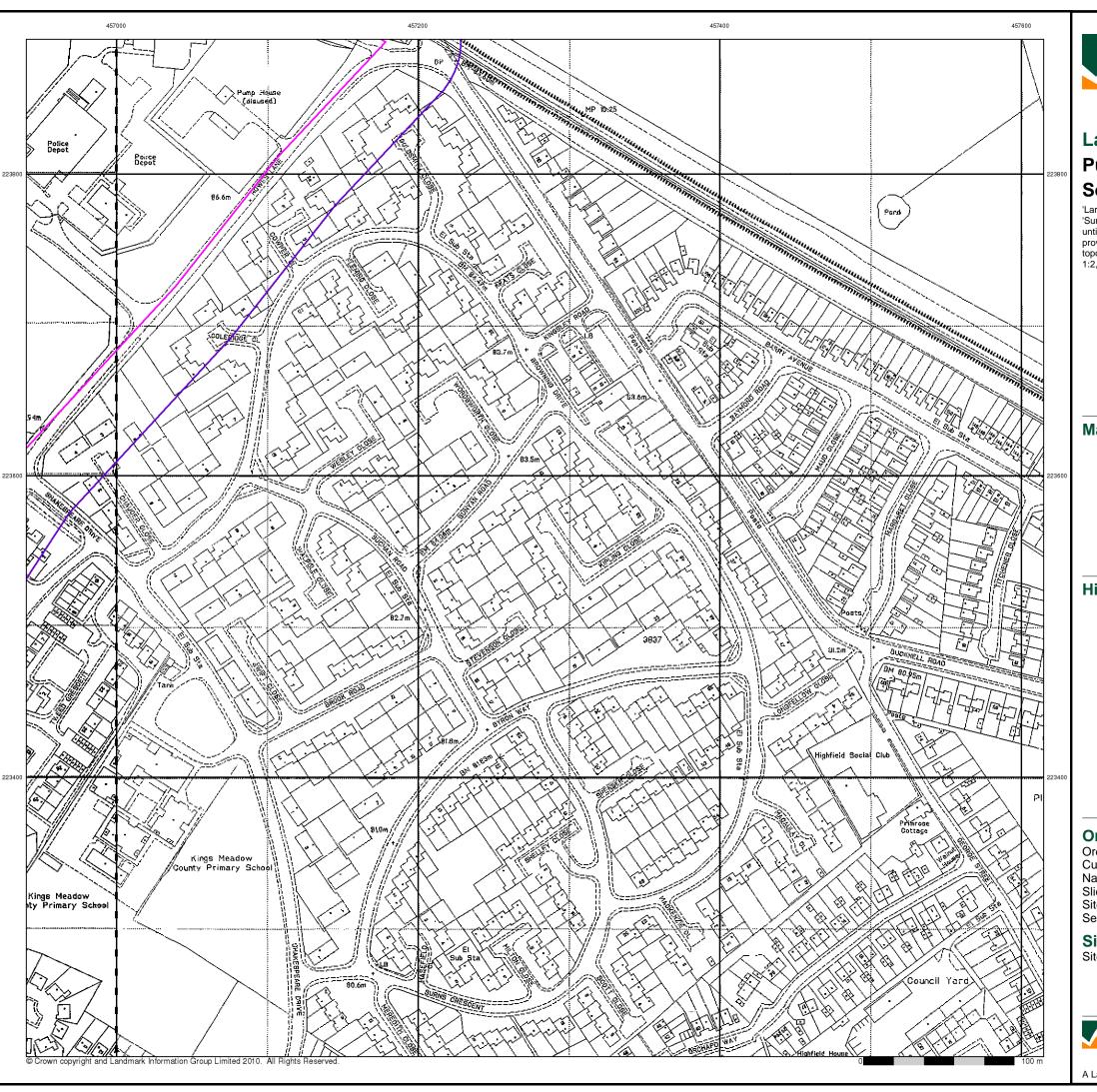
31544761\_1\_1 UA001881 National Grid Reference: 457570, 224010

395.55



0844 844 9952 0844 844 9951

A Landmark Information Group Service v40.0 14-Jun-2010 Page 14 of 15

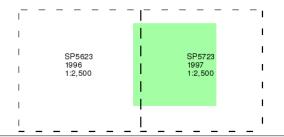




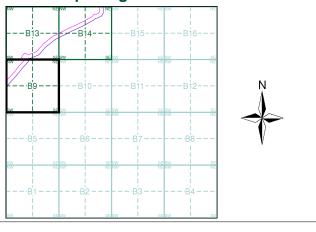
## **Large-Scale National Grid Data** Published 1996 - 1997 Source map scale - 1:2,500

'Large Scale National Grid Data' superseded SIM cards (Ordnance Survey's 'Survey of Information on Microfilm') in 1992, and continued to be produced until 1999. These maps were the fore-runners of digital mapping and so provide detailed information on houses and roads, but tend to show less topographic features such as vegetation. These maps were produced at both 1:2,500 and 1:1,250 scales.

### Map Name(s) and Date(s)



#### **Historical Map - Segment B9**



#### **Order Details**

Order Number: 31544761\_1\_1 UA001881 Customer Ref: National Grid Reference: 457570, 224010 Slice:

Site Area (Ha): Search Buffer (m): 395.55

#### **Site Details**

Site at, Bicester, Oxfordshire




0844 844 9952 0844 844 9951

A Landmark Information Group Service v40.0 14-Jun-2010 Page 15 of 15

## **Historical Mapping Legends**

#### **Ordnance Survey County Series and** Ordnance Survey Plan 1:2,500



Police Call Box

Telephone Call Box

Signal Post

Pump

Sluice

Spring

Trough Well

S.P

Sl.

 $T_{T}$ 

Co. Burgh Bdy.

Bridle Road

Foot Bridge

Mile Stone

M.P.M.R. Mooring Post or Ring

Electricity Pylor


B.R.

E.P

F.B.

M.S

Ordnance Survey Plan, Additional SIMs and Large-Scale National Grid Data 1:2,500 and **Supply of Unpublished Survey Information** 1:2,500 and 1:1,250



Rough Culvert யார் Heath Grassland Direction Bench Antiquity of water flow (site of) Electricity Cave Triangulation ÷

**Electricity Transmission Line** County Boundary (Geographical) County & Civil Parish Boundary Civil Parish Boundary Admin. County or County Bor. Boundary L B Bdy London Borough Boundary Symbol marking point where boundary mereing changes

вн	Beer House	Р	Pillar, Pole or Post
BP, BS	Boundary Post or Stone	PO	Post Office
Cn, C	Capstan, Crane	PC	Public Convenience
Chy	Chimney	PH	Public House
D Fn	Drinking Fountain	Pp	Pump
EIP	Electricity Pillar or Post	SB, S Br	Signal Box or Bridge
FAP	Fire Alarm Pillar	SP, SL	Signal Post or Light
FB	Foot Bridge	Spr	Spring
GP	Guide Post	Tk	Tank or Track
Н	Hydrant or Hydraulic	TCB	Telephone Call Box
LC	Level Crossing	TCP	Telephone Call Post
MH	Manhole	Tr	Trough
MP	Mile Post or Mooring Post	WrPt,WrT	Water Point, Water Tap
MS	Mile Stone	W	Well
NTL	Normal Tidal Limit	Wd Pp	Wind Pump

## 1:1,250

۵۱۱۲۰ <del>ایداریزیادید</del>		Slopes							
		Тор		Top					
	Cliff	1111111	HILLIAN	]]]]]]]	!!!!!!!!				
				111111111	11111111				
23	Rock		23	Rock (sc	attered)				
$\triangle_{a}$	Boulders		₽	Boulders	(scattered)				
	Positioned Bou	ılder		Scree					
ফ্টো	Non-Coniferou (surveyed)	s Tree	-1-	Conifero (surveye					
ඊ්ජ	Non-Coniferou (not surveyed)		A A	Conifero (not surv	us Trees eyed)				
දා	Orchard Tree	ွေးဖို့ ် So	erub	Jr,	Bracken				
* ~	Coppice, Osier	ww. R€	eeds <u></u>	<u> — — — — — — — — — — — — — — — — — — —</u>	Marsh, Saltings				
artite,	Rough Grassland	шинь Не	eath	1 to	Culvert				
<b>&gt;&gt;→</b>	Direction of water flow		iangulation ation	ઌ૾ૢૺ૰	Antiquity (site of)				
E_TL Electricity Transmission Line									
Pylon    BM 231.50m   Bench Mark   Buildings with Building Seed									
	Roofed B	uilding		4	zed Roof ilding				
	• • • Civ	il parish/co	mmunity bo	oundary					
		trict bound							
		unty bound	-						
		ındary pos	<del>-</del>						
			eing symbo	ıl (note: t	hese				
Å	∘ alw	-	r in oppose						
Bks	Barracks		Р	Pillar, Pole	e or Post				
Bty	Battery		PO	Post Offic					
Cemy	Cemetery		PC Pn		nvenience				
Chy Cis	Chimney Cistern		Pp Ppg Sta	Pump Pumping	Station				
Dismtd F		Railway	PW	Place of W					
El Gen S	-		Sewage Pp	g Sta Se	wage mping Station				
EIP	Electricity Pole,	Pillar	SB, S Br		x or Bridge				
	ta Electricity Sub		SP, SL	_	stor Light				
FB	Filter Bed		Spr	Spring	-				
Fn / D Fr	n Fountain / Drinl	ing Ftn.	Tk	Tank or Tr	rack				
C C			т.	Tuerrale					

Gas Valve Compound

Mile Post or Mile Stone

Gas Governer

**Guide Post** Manhole

GVC

Trough

Wind Pump

Wr Pt. Wr T Water Point, Water Tap

Works (building or area)

Wd Pp

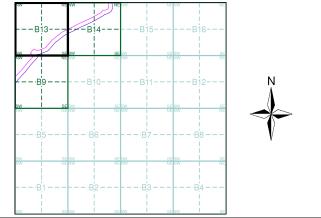
Wks



#### **Historical Mapping & Photography included:**

Mapping Type	Scale	Date	Pg
Oxfordshire	1:2,500	1881	2
Oxfordshire	1:2,500	1899	3
Oxfordshire	1:2,500	1922	4
Ordnance Survey Plan	1:2,500	1967 - 1968	5
Ordnance Survey Plan	1:2,500	1971	6
Supply of Unpublished Survey Information	1:2,500	1973	7
Ordnance Survey Plan	1:2,500	1977	8
Additional SIMs	1:2,500	1980 - 1985	9
Additional SIMs	1:2,500	1985 - 1986	10
Additional SIMs	1:2,500	1988	11
Additional SIMs	1:2,500	1990	12
Large-Scale National Grid Data	1:2,500	1994	13
Large-Scale National Grid Data	1:2,500	1995	14
Large-Scale National Grid Data	1:2,500	1996 - 1997	15

#### **Historical Map - Segment B13**



#### **Order Details**

Order Number: 31544761\_1\_1 UA001881 Customer Ref: National Grid Reference: 457570, 224010 Slice:

Site Area (Ha):

395.55 Search Buffer (m):

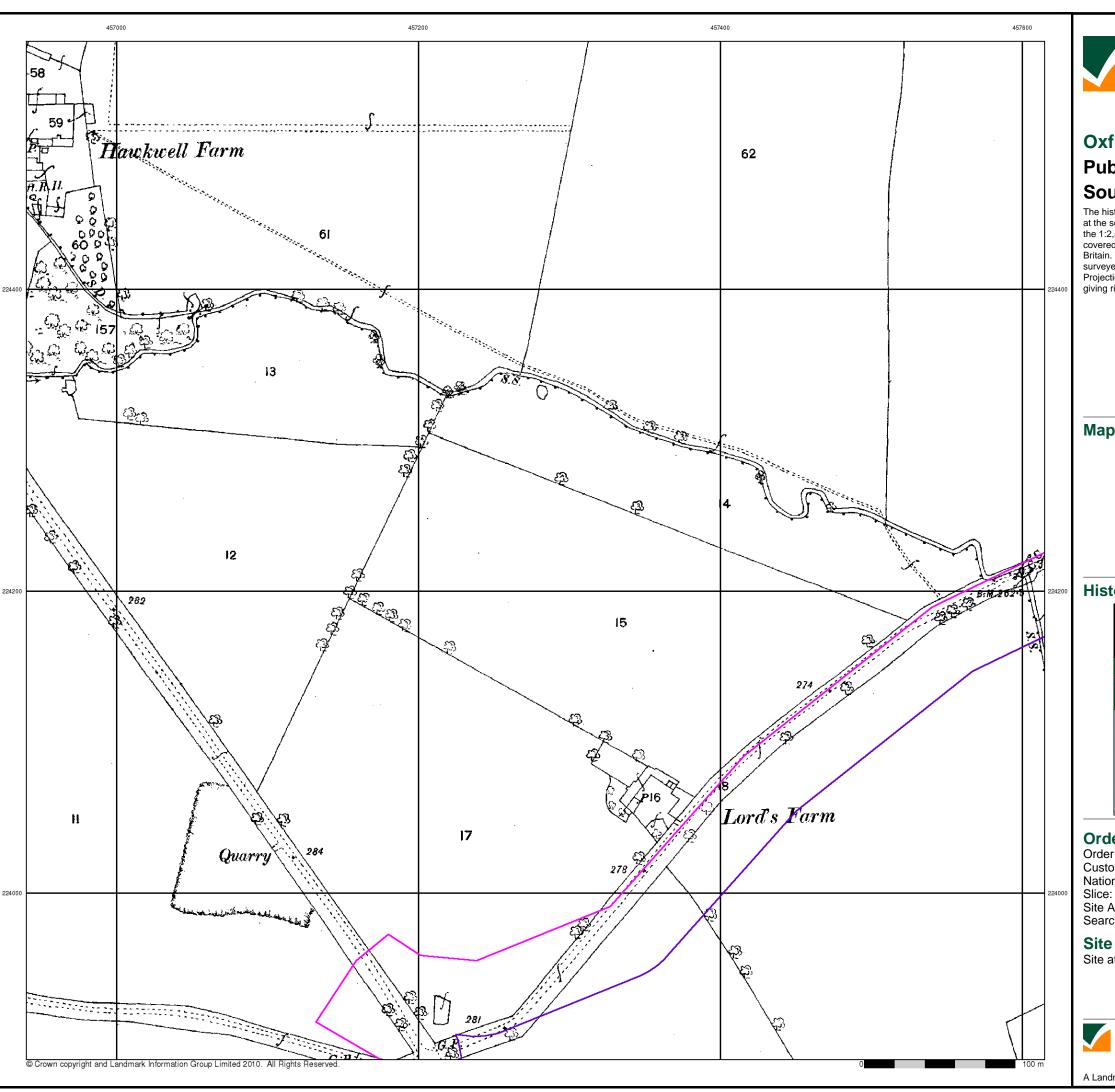
#### **Site Details**

Site at, Bicester, Oxfordshire



0844 844 9952

A Landmark Information Group Service v40.0 14-Jun-2010 Page 1 of 15






#### **Oxfordshire**

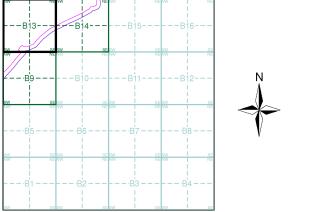
## Published 1881 Source map scale - 1:2,500

The historical maps shown were reproduced from maps predominantly held at the scale adopted for England, Wales and Scotland in the 1840's. In 1854 the 1:2,500 scale was adopted for mapping urban areas and by 1896 it covered the whole of what were considered to be the cultivated parts of Great Britain. The published date given below is often some years later than the surveyed date. Before 1938, all OS maps were based on the Cassini Projection, with independent surveys of a single county or group of counties, giving rise to significant inaccuracies in outlying areas.

#### Map Name(s) and Date(s)



#### **Historical Map - Segment B13**



#### **Order Details**

Order Number: 31544761\_1\_1
Customer Ref: UA001881
National Grid Reference: 457570, 224010

Site Area (Ha): 395.55 Search Buffer (m): 50

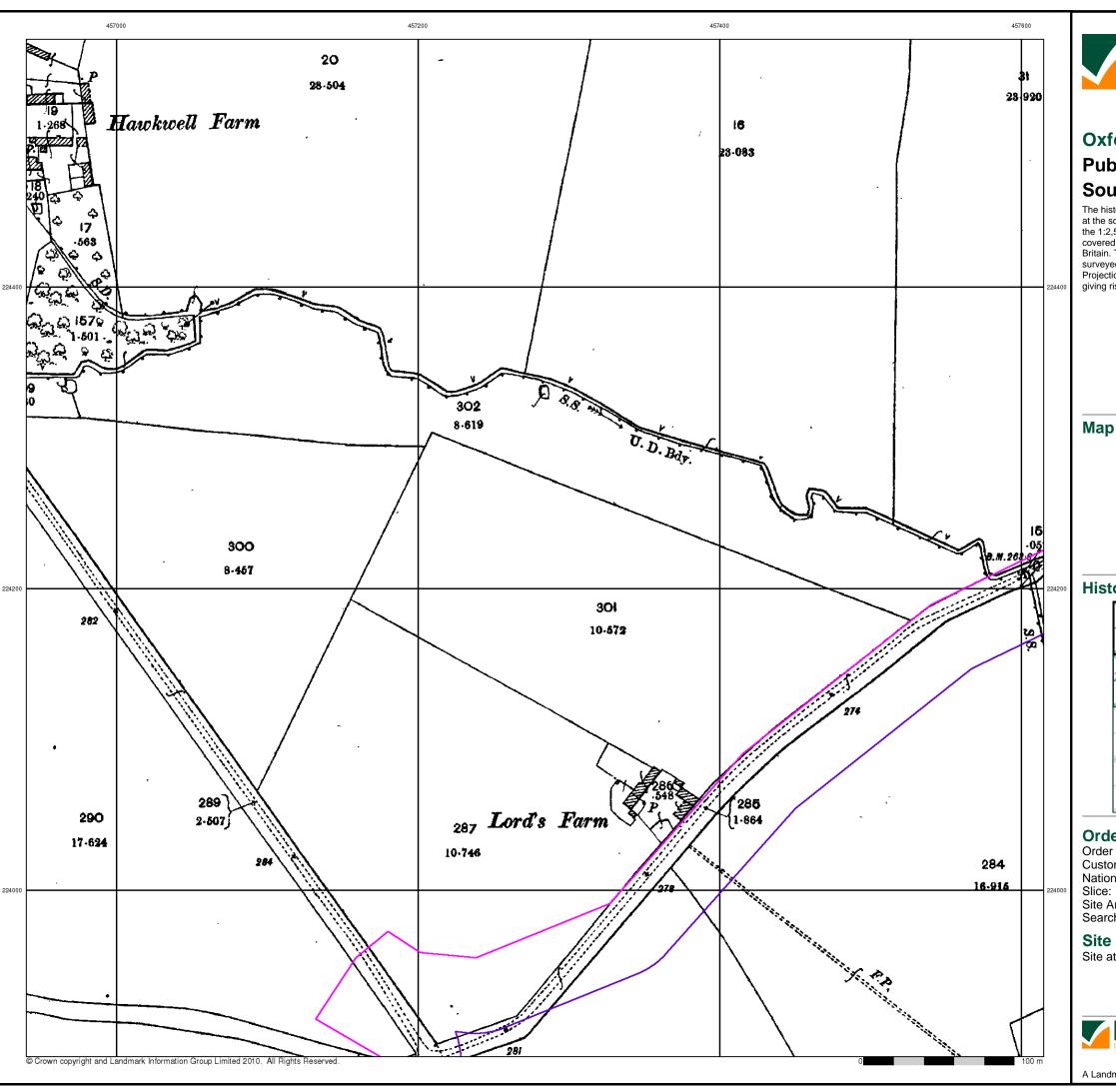
#### **Site Details**

Site at, Bicester, Oxfordshire



el: 0844 844 9952 ax: 0844 844 9951 eb: www.envirocheck.

A Landmark Information Group Service v40.0 14-Jun-2010 Page 2 of 15






#### **Oxfordshire**

#### **Published 1899**

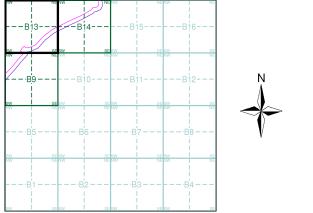
## Source map scale - 1:2,500

The historical maps shown were reproduced from maps predominantly held at the scale adopted for England, Wales and Scotland in the 1840's. In 1854 the 1:2,500 scale was adopted for mapping urban areas and by 1896 it covered the whole of what were considered to be the cultivated parts of Great Britain. The published date given below is often some years later than the surveyed date. Before 1938, all OS maps were based on the Cassini Projection, with independent surveys of a single county or group of counties, giving rise to significant inaccuracies in outlying areas.

#### Map Name(s) and Date(s)



#### **Historical Map - Segment B13**



#### **Order Details**

Order Number: 31544761\_1\_1 Customer Ref: UA001881 National Grid Reference: 457570, 224010

Site Area (Ha): Search Buffer (m): 395.55

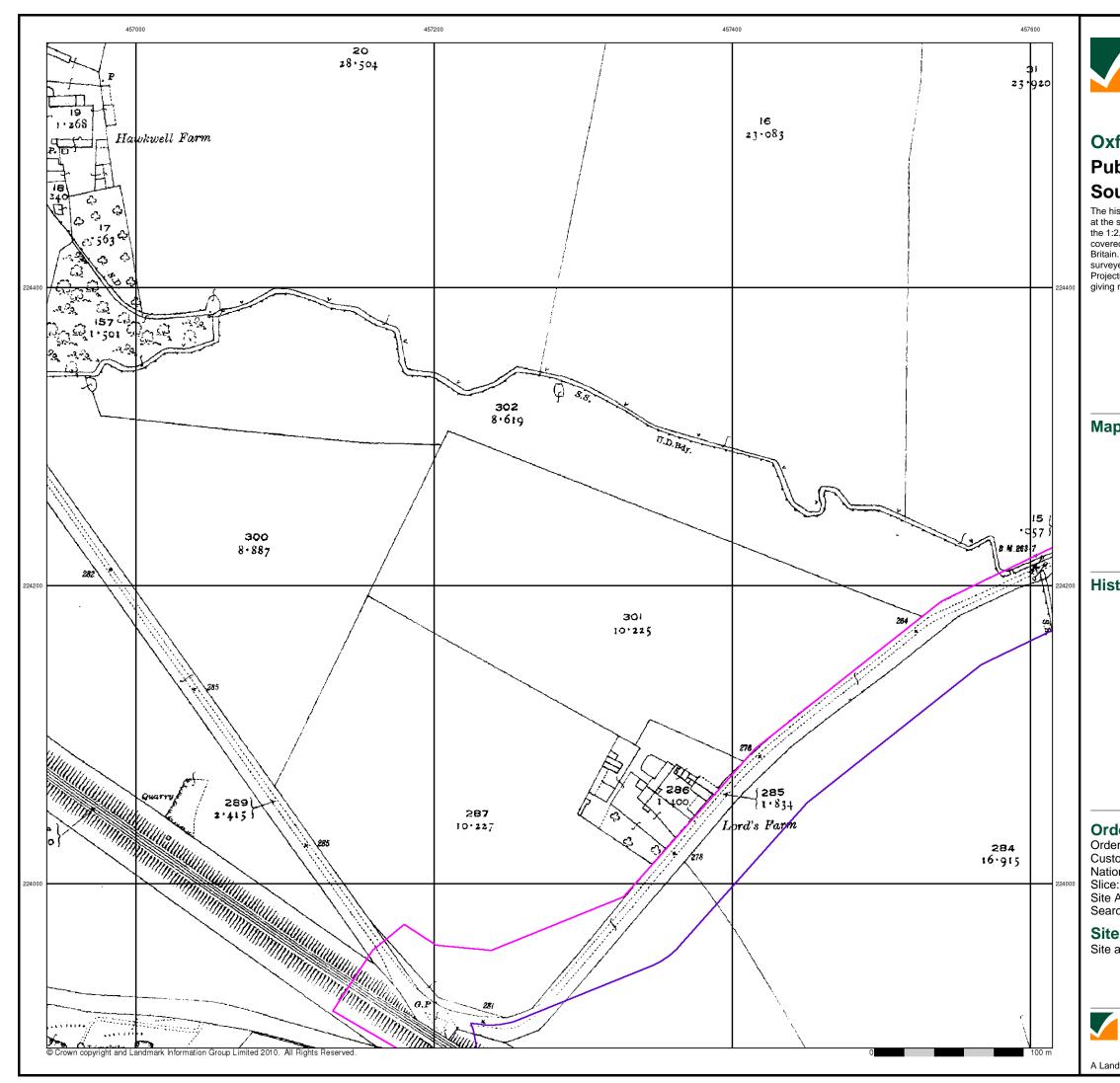
#### **Site Details**

Site at, Bicester, Oxfordshire



0844 844 9952

A Landmark Information Group Service v40.0 14-Jun-2010 Page 3 of 15





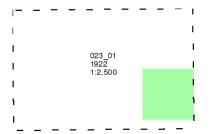
#### **Oxfordshire**

#### **Published 1922**

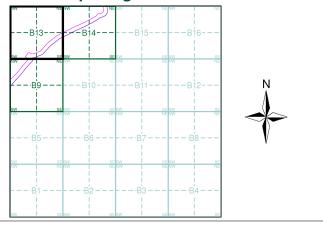
## Source map scale - 1:2,500

The historical maps shown were reproduced from maps predominantly held at the scale adopted for England, Wales and Scotland in the 1840's. In 1854 the 1:2,500 scale was adopted for mapping urban areas and by 1896 it covered the whole of what were considered to be the cultivated parts of Great Britain. The published date given below is often some years later than the surveyed date. Before 1938, all OS maps were based on the Cassini Projection, with independent surveys of a single county or group of counties, giving rise to significant inaccuracies in outlying areas.

#### Map Name(s) and Date(s)



#### **Historical Map - Segment B13**



#### **Order Details**

Order Number: 31544761\_1\_1 Customer Ref: UA001881 National Grid Reference: 457570, 224010

Site Area (Ha): Search Buffer (m):

395.55

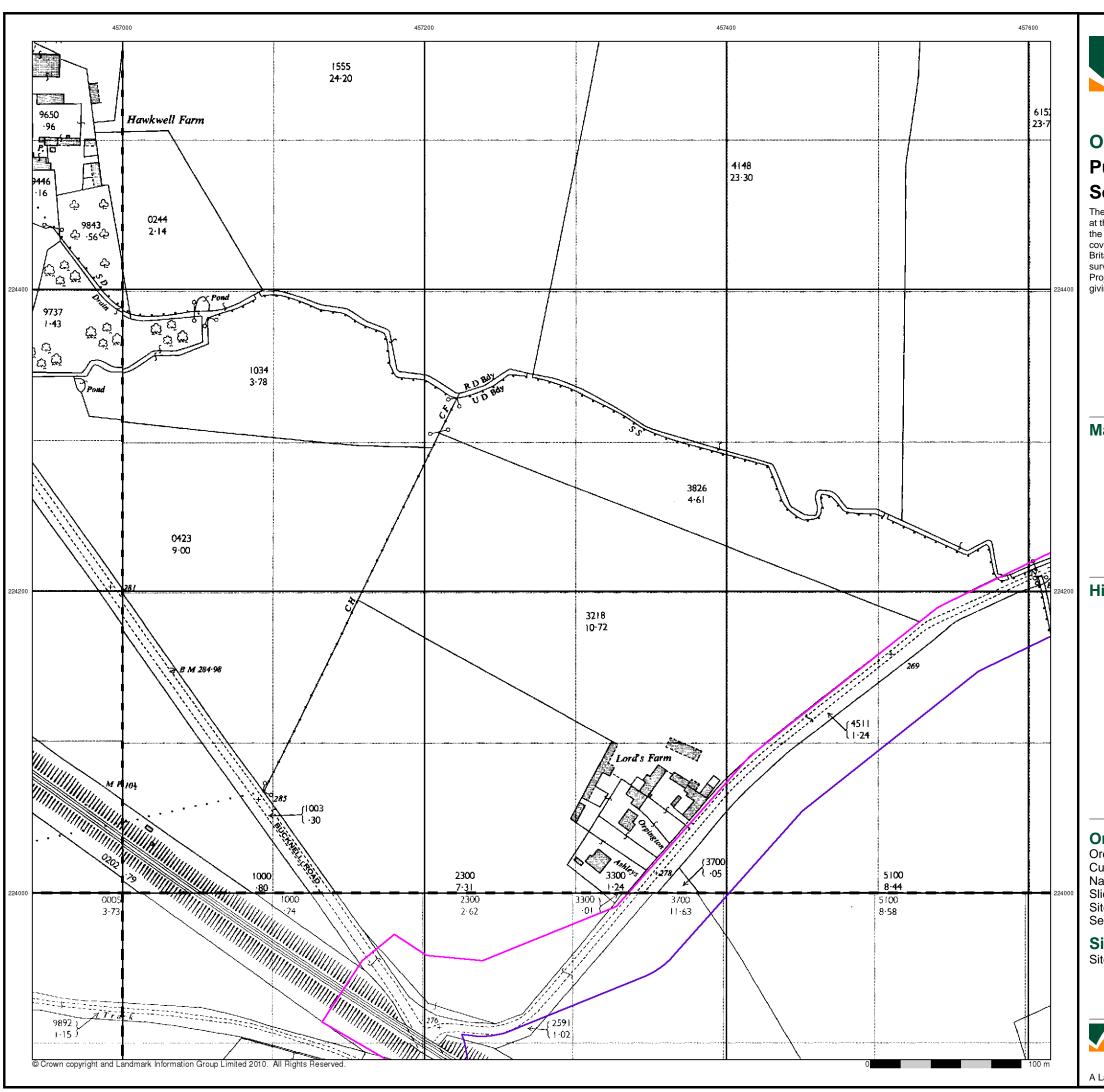
#### **Site Details**

Site at, Bicester, Oxfordshire



0844 844 9952

A Landmark Information Group Service v40.0 14-Jun-2010 Page 4 of 15






## Ordnance Survey Plan Published 1967 - 1968

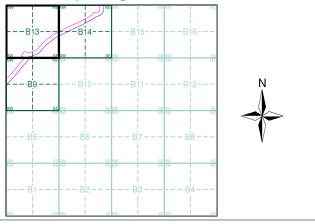
Source map scale - 1:2,500

The historical maps shown were reproduced from maps predominantly held at the scale adopted for England, Wales and Scotland in the 1840's. In 1854 the 1:2,500 scale was adopted for mapping urban areas and by 1896 it covered the whole of what were considered to be the cultivated parts of Great Britain. The published date given below is often some years later than the surveyed date. Before 1938, all OS maps were based on the Cassini Projection, with independent surveys of a single county or group of counties, giving rise to significant inaccuracies in outlying areas.

#### Map Name(s) and Date(s)



#### **Historical Map - Segment B13**



#### **Order Details**

Order Number: 31544761\_1\_1
Customer Ref: UA001881
National Grid Reference: 457570, 224010
Slice: B

Site Area (Ha): 395.55 Search Buffer (m): 50

#### **Site Details**

Site at, Bicester, Oxfordshire



el: 0844 844 9952 x: 0844 844 9951 eb: www.envirocheck.

A Landmark Information Group Service v40.0 14-Jun-2010 Page 5 of 15

