

Viewpoint 1A: From Berry Hill Road, opposite site entrance, looking north-east

Berry Hill Road Adderbury, Oxfordshire

**Appendix A: Viewpoint Photographs** 


Viewpoint 1A

Date: 05/02/2018 Drawn: PS
Revision: A/1 Checked: LE

VICIONA

LANDSCAPE PLANNING

viridianlandscape.co.uk



Viewpoint 2A: From gateway on Berry Hill Road looking north along access track on site


Berry Hill Road Adderbury, Oxfordshire

**Appendix A: Viewpoint Photographs** 

Viewpoint 2A

Date: 05/02/2018 Drawn: PS
Revision: A/2 Checked: LE

VICIOIAN
LANDSCAPE PLANNING



Viewpoint 3A: From Berry Hill Road, opposite entrance to public right of way to the east of the site, looking north



Berry Hill Road Adderbury, Oxfordshire

**Appendix A: Viewpoint Photographs** 

Viewpoint 3A

Date: 05/02/2018 Drawn: PS
Revision: A/3 Checked: LE

VICIONA

LANDSCAPE PLANNING

viridianlandscape.co.uk



Viewpoint 4A: From public footpath 101/13 to the east of the site, looking west

Berry Hill Road Adderbury, Oxfordshire

**Appendix A: Viewpoint Photographs** 

Viewpoint 4A

Date: 05/02/2018 Drawn: PS
Revision: A/4 Checked: LE


VICIONA

LANDSCAPE PLANNING

viridianlandscape.co.uk



Viewpoint 5A: From public right of way 101/6 along northern boundary of the site, looking south



Berry Hill Road Adderbury, Oxfordshire

**Appendix A: Viewpoint Photographs** 

Viewpoint 5A

 Date :
 05/02/2018
 Drawn :
 PS

 Revision :
 A/5
 Checked :
 LE



VITICIAN LANDSCAPE PLANNING viridianlandscape.co.uk



Viewpoint 6A: From Berry Hill Road, to west of the site, looking north-east

Berry Hill Road Adderbury, Oxfordshire

**Appendix A: Viewpoint Photographs** 

**Viewpoint 6A** 

Date: 05/02/2018 Drawn: PS
Revision: A/6 Checked: LE

VICIONA

LANDSCAPE PLANNING

viridianlandscape.co.uk



Viewpoint 7: From footpath 101/24 looking south-east

Berry Hill Road Adderbury, Oxfordshire

**Appendix A: Viewpoint Photographs** 

Viewpoint 7

Date: 05/02/2018 Drawn: PS
Revision: A/7 Checked: LE

VICIOIAN
LANDSCAPE PLANNING



Viewpoint 8: From footpath 101/13 looking west across site

Berry Hill Road Adderbury, Oxfordshire

**Appendix A: Viewpoint Photographs** 


Viewpoint 8

Date: 05/02/2018 Drawn: PS
Revision: A/8 Checked: LE

VICIONA

LANDSCAPE PLANNING

viridianlandscape.co.uk



Viewpoint 9: From Berry Hill Road looking north-east

Berry Hill Road Adderbury, Oxfordshire

**Appendix A: Viewpoint Photographs** 

Viewpoint 9

Date: 05/02/2018 Drawn: PS
Revision: A/9 Checked: LE





Viewpoint 10: From site looking north-east

## Berry Hill Road Adderbury, Oxfordshire

**Appendix A: Viewpoint Photographs** 

Viewpoint 10

Drawn: Date : 05/02/2018 Checked: LE Revision: A/10



© Viridian Landscape Planning Ltd 2018



Viewpoint 11: From junction of bridleway 101/9 with A4260 Oxford Road looking north-west


Berry Hill Road Adderbury, Oxfordshire

**Appendix A: Viewpoint Photographs** 

Viewpoint 11

Date: 05/02/2018 Drawn: PS
Revision: A/11 Checked: LE

VICIONA
LANDSCAPE PLANNING



Viewpoint 12: From footpath 101/13 looking south

Berry Hill Road Adderbury, Oxfordshire

**Appendix A: Viewpoint Photographs** 

Viewpoint 12

Date: 05/02/2018 Drawn: PS
Revision: A/12 Checked: LE

VICIOIA

LANDSCAPE PLANNING



Viewpoint 13: From junction of footpath 101/11 and 101/14 north of Adderbury, looking south

Berry Hill Road Adderbury, Oxfordshire

**Appendix A: Viewpoint Photographs** 

Viewpoint 13

Date: 05/02/2018 Drawn: PS
Revision: A/13 Checked: LE

VICIOIA

LANDSCAPE PLANNING

viridianlandscape.co.uk

Hedgerow along either side of footpath 101/13 - site lies beyond



Viewpoint 14: From Oxford Road A4260 looking west towards site

Photographs taken on 28th January 2018

Berry Hill Road Adderbury, Oxfordshire

**Appendix A: Viewpoint Photographs** 

Viewpoint 14

Drawn: Date : 05/02/2018 Revision: A/14 Checked: LE



LANDSCAPE PLANNING viridianlandscape.co.uk

Properties off St Mary's Road

Site les beyond field boundaries and road-side vegetation

Site les beyond field boundaries and road-side vegetation

The side of t

Viewpoint 15: From footpath 101/26, south of Adderbury, looking north-east

Photographs taken on 28th January 2018

Berry Hill Road Adderbury, Oxfordshire

**Appendix A: Viewpoint Photographs** 


Viewpoint 15

 Date :
 05/02/2018
 Drawn :
 PS

 Revision :
 A/15
 Checked :
 LE



VIRIGIAN
LANDSCAPE PLANNING
viridianlandscape.co.uk



Viewpoint 16: From footpath 300/5, west of Adderbury, looking east

## Berry Hill Road Adderbury, Oxfordshire

**Appendix A: Viewpoint Photographs** 

Viewpoint 16

 Date :
 05/02/2018
 Drawn :
 PS

 Revision :
 A/16
 Checked :
 LE

