











Project Details

Figure Title

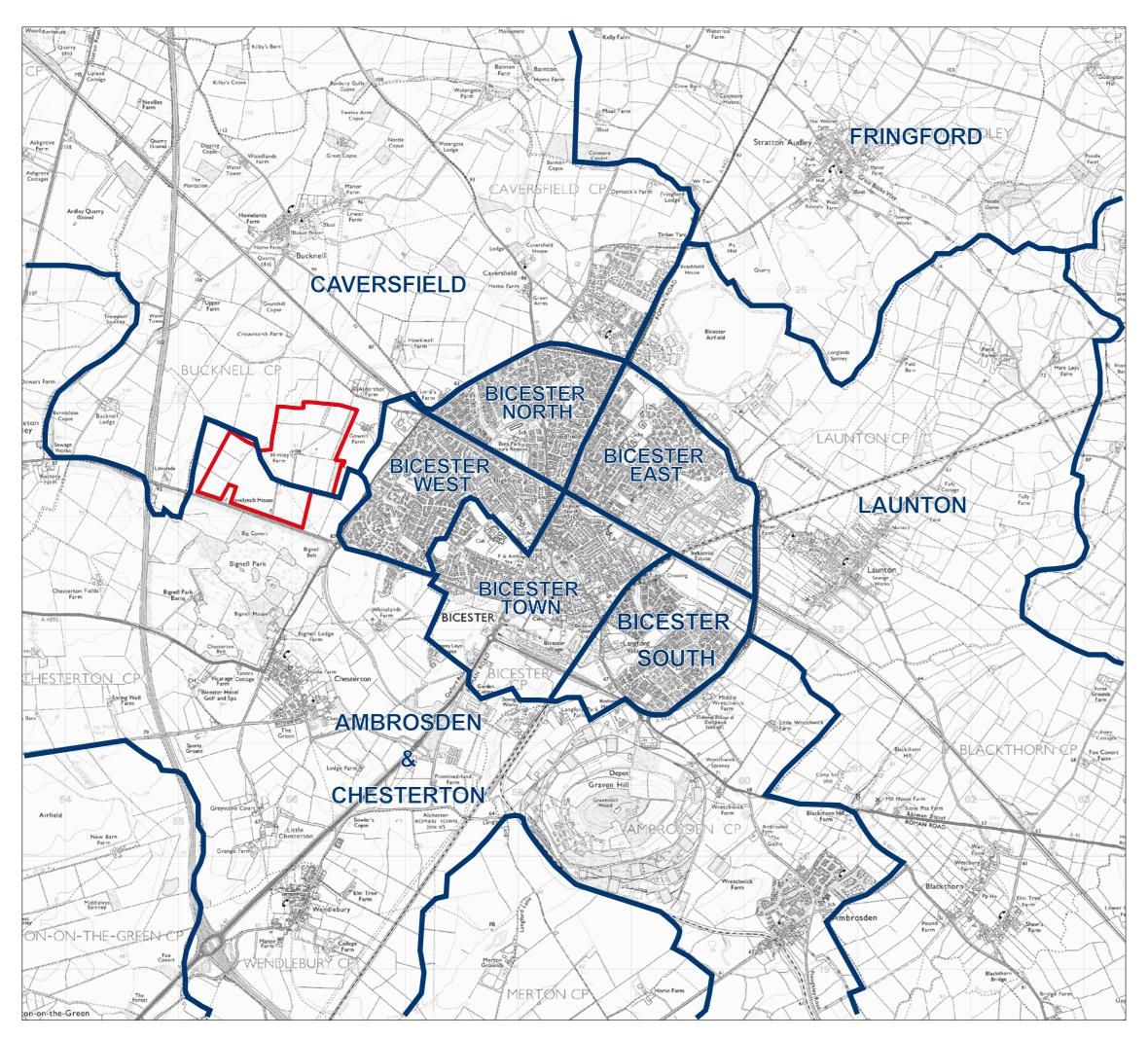
Figure 15.2: Nationally Designated Heritage Assets

Figure Ref Date

f EED14995-100_GR_DBA_15.2A 2014

EED14995-100: Himley Village

File Location \nt-lncs\weedl\projects\eed14995\100\graphics\dba\issued figures





Planning Application Boundary

Ward Boundaries

OXFORDSHIRE COUNTY



Project Details

EED14995-100: Himley Village

Figure Title

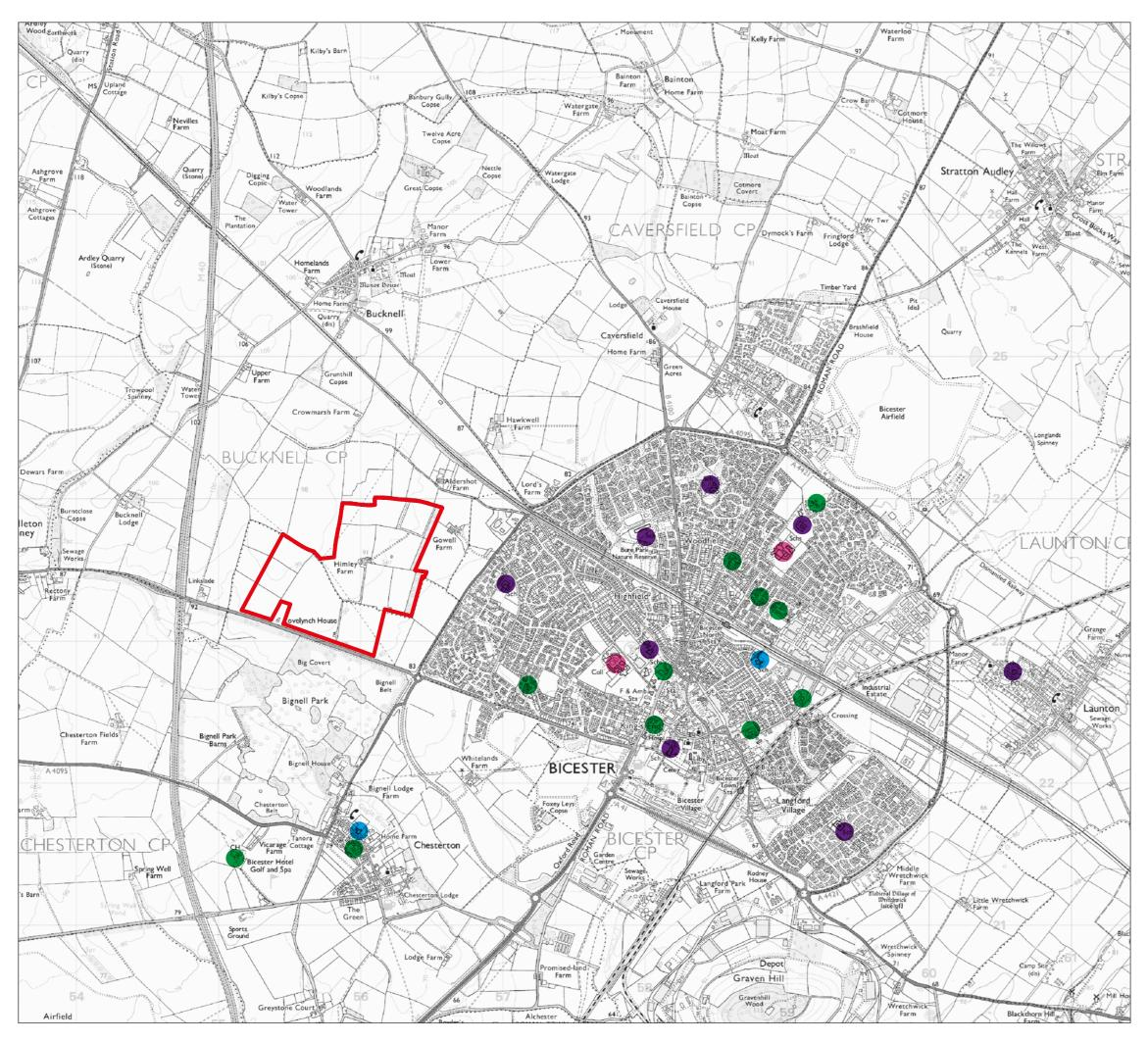
Figure 16.1: Site Location and Surrounding Wards

Figure Ref
Date
File Location

EED14995-100_GR_ES_16.1A

 $\label{thm:lncsweedl} $$ \prod_{e=0.1995\100\graphics\es\sued\figures } $$ \noindent $(0,0)$ is the sum of the s$

www.watermangroup.com















Project Details

Figure Title

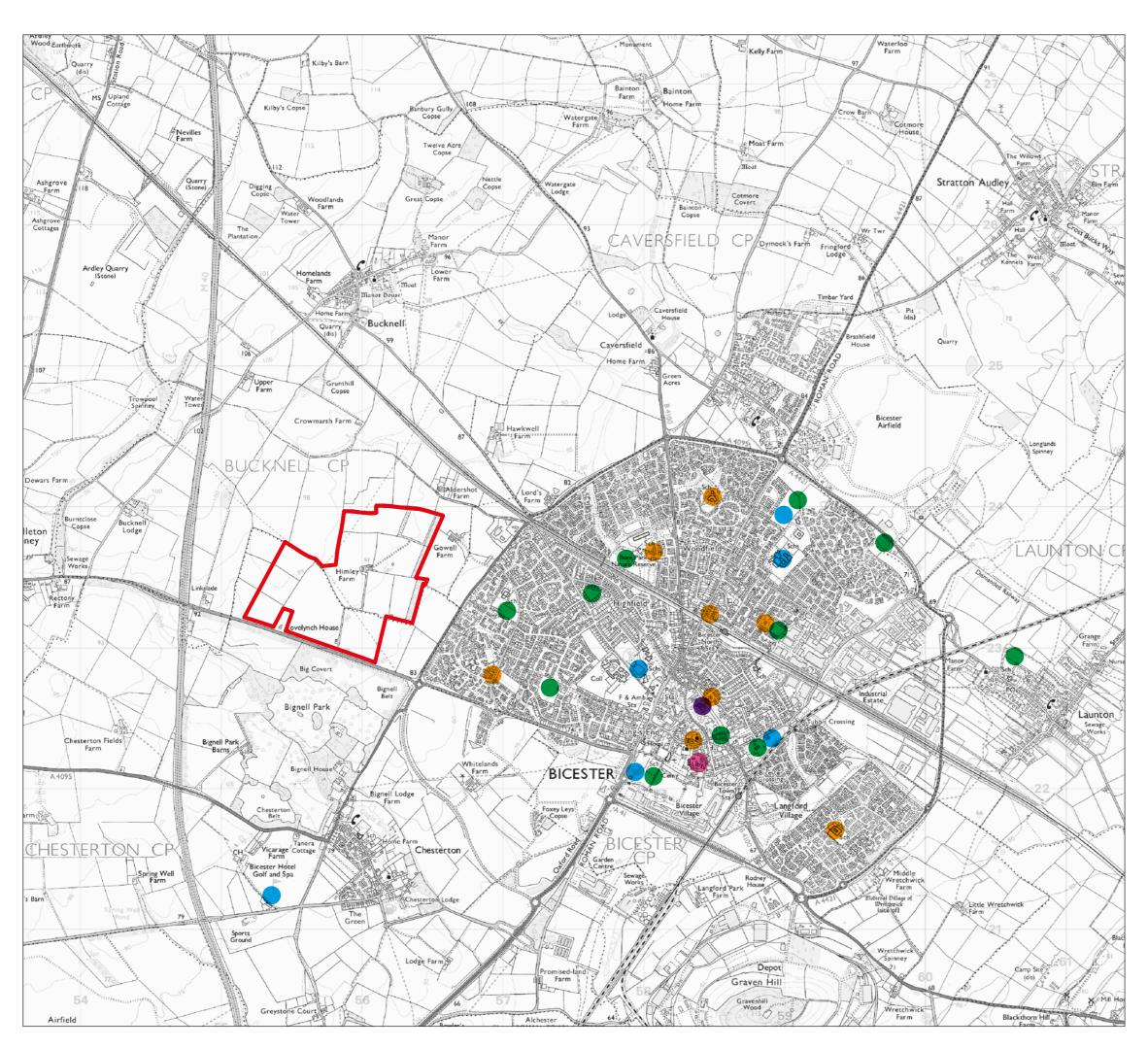
Figure Ref

Date File Location Figure 16.2: Education and Childcare Facilities within Bicester Town and the Immediate Surrounding Area

EED14995-100_GR_ES_16.2A 2014

EED14995-100: Himley Village

\\nt-lncs\\weedl\\projects\\eed14995\\100\\graphics\\es\\issued figures





Site Boundary

Open Spaces

Sports Provision

Cinema

Library

Community Centres

Project Details

Figure Title

Figure 16.3: Significant Open Spaces, Sports Recreation Provision and Community Facilities within Bicester Town and the immediate surrounding area.

Figure Ref Date

File Location

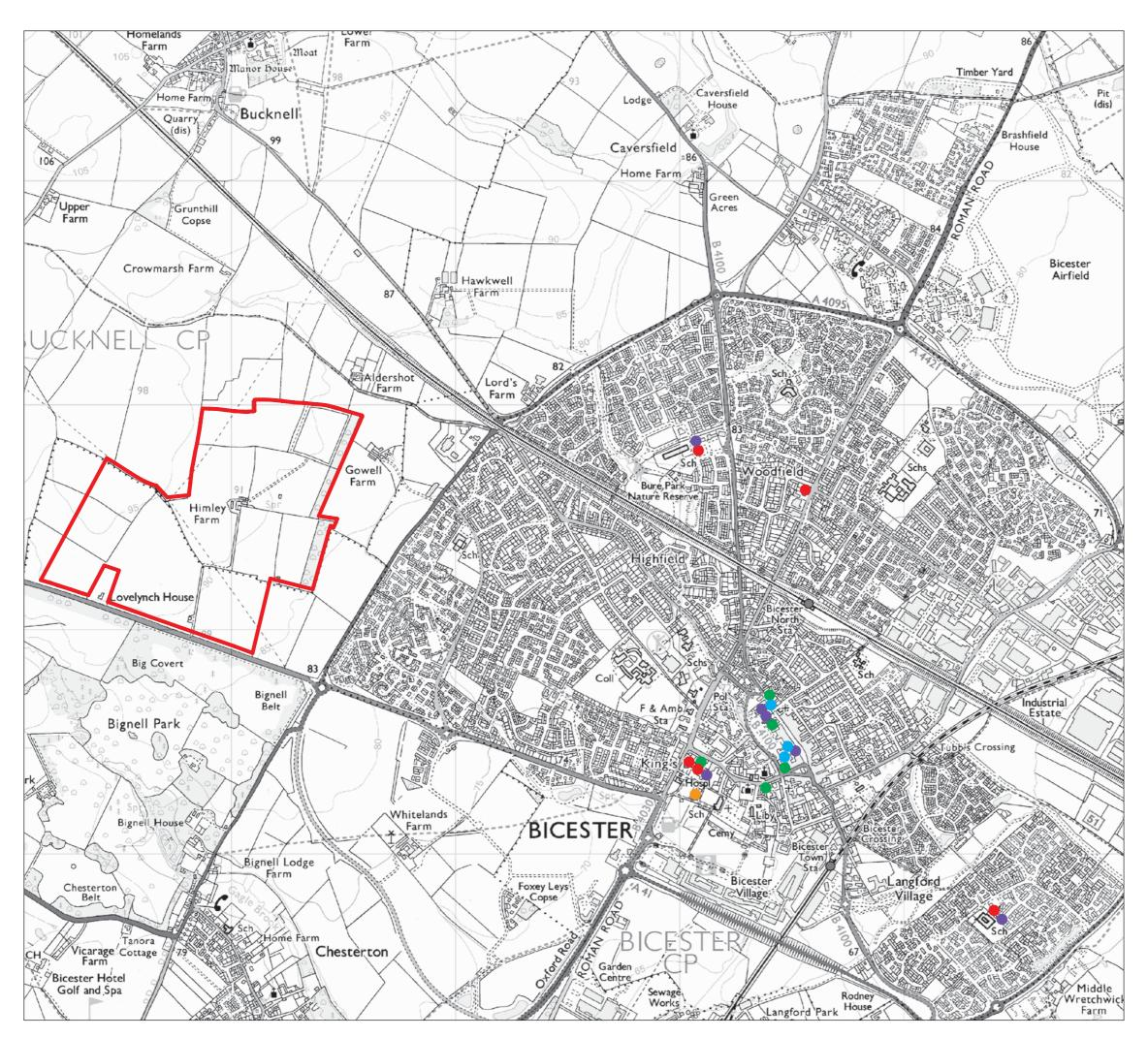
EED14995-100_GR_ES_16.3A

EED14995-100: Himley Village

2014

\\nt-Incs\\weedl\\projects\\eed14995\\100\\graphics\\es\\issued figures

www.watermangroup.com



















Project Details

Figure Title

Date

Figure 17.1: Location of Health Facilities

EED14995-100: Himley Village

EED14995-100_GR_ES_17.1A Figure Ref

File Location